
Freshwater Aquatic Invasive Species in Rhode Island

Species-specific Statewide Distributions

November 2023











Rhode Island Department of Environmental Management
Office of Water Resources
235 Promenade Street – Room 200
Providence, RI 02908

i

Acknowledgements

The Rhode Island Department of Environmental Management's aquatic invasive species (AIS) monitoring activities are supported in part with federal funding provided by the US Environmental Protection Agency under Section 106 of the Clean Water Act and in coordination with the Rhode Island Coastal Resources Management Council provided by the United States Fish and Wildlife Service under The Aquatic Nuisance Species Task Force as authorized under Section 1204 of the Aquatic Nuisance Species Prevention and Control Act. The monitoring activities are supported with technical assistance from the New England Interstate Water Pollution Control Commission. Many thanks to over thirty Seasonal Technical Support Interns, and other staff in the RIDEM Office of Water Resources who have contributed (in fieldwork or office capacities) to documenting these invasives each year since 2007. For specific questions about this document, please contact Katie DeGoosh-DiMarzio at (401) 222-4700 x 7211 or email katie.degoosh@dem.ri.gov.

Photo Documentation*

Cover photos by RIDEM: Water Chestnut in Central Pond, East Providence (2022); Asian Clam in Lake Mishcnock, Coventry (2015); Sacred Lotus in Meshanticut Pond, Cranston (2018); Variable Milfoil in Alton Pond, Richmond (2018).

Photo of variable milfoil (pages 1-7) by RIDEM, taken at Locustville Pond, Hopkinton, 2015

Photo of fanwort (pages 8-14) by RIDEM, taken from Johnson's Pond (Flat Riv. Res.), Coventry, 2008

Photo of water chestnut (pages 15-17) by RIDEM, taken at Chapman Pond, Westerly, 2009

Photo of Curly-leaf pondweed (pages 18-20) by RIDEM, taken from Pawtuxet River (mainstem), 2009

Photo of mudmat (pages 21 &22) by RIDEM, taken from Yawgoo Pond, South Kingstown, 2010

Photo of Eurasian milfoil (pages 23-25) by RIDEM, taken from Blackstone River, 2009

Photo of spiny naiad (pages 26 & 27) by RIDEM, taken at Chapman Pond, Westerly, 2010

Photo of inflated bladderwort (pages 28 & 29) by RIDEM, taken from Spring Lake, Burrillville, 2010

Photo of water hyacinth (page 30 & 31) by RIDEM, taken at Pawcatuck River, White Rock Dam, 2012

Photo of Brazilian elodea (page 32 & 33) by RIDEM, taken from Arnold Pond, Coventry, 2009

Photo of yellow floating heart (page 34 & 35) by RIDEM, taken at Dexter Pond, Scituate, 2010

Photo of Hydrilla (page 36 & 37) by RIDEM, taken from Indian Lake, South Kingstown, 2023

Photo of American lotus (page 38 & 39) by RIDEM, taken at Chapman Pond, Westerly, 2010

Photo of parrot feather (page 40 & 41) by RIDEM, at Pocasset Pond (Memorial Park Pond), Johnston, 2014

Photo of sacred lotus (page 42 & 43) by RIDEM, taken at Meshanticut Pond, Cranston, 2018

Photo of Chinese mystery snail (page 44) by RIDEM, taken at Oak Swamp Reservoir, Johnston, 2009

Photo of Chinese mystery snail (pages 45 & 46) by RIDEM, taken at Turner Reservoir, E. Providence, 2011

Photo of Asian clam (pages 47-49) by RIDEM, taken from Lake Mishnock, West Greenwich, 2009

Overview and Contents

Between 2007 and 2023 the Rhode Island Department of Environmental Management, Office of Water Resources (OWR) has been documenting the presence of aquatic invasive species (AIS) in lakes, ponds and rivers, statewide. RIDEM OWR monitors approximately 20 lakes or ponds during the summer by visually surveying for invasives, and as resources allow, may visit additional ponds in response to public concerns. To date, RIDEM has visited 171 lakes or ponds, and visited hundreds of sites on streams.

As of November 2023, at least one invasive species was documented by RIDEM staff at 112 lakes or ponds (66% of the visited locations) in addition to invasives found at sites along 29 distinct rivers. A map of this data and list of each location by town, with the invasives species that were identified can be downloaded here: http://www.dem.ri.gov/programs/benviron/water/wetlands/pdfs/invasive.pdf. Provided herein are maps showing the species-specific statewide distribution of 17 different invasive species (see page number below) accompanied by a list of locations where the species was documented (plants in order below from least to most common).

Number of Documented Freshwaters with Invasive Species (as of November 14, 2023) (listed most common to least common)					
Invasive Species	Scientific Name	Rivers	Lakes/Ponds	Total	Page Number
1. Variable milfoil	Myriophyllum heterophyllum	19	72	91	(1)
2. Fanwort	Cabomba caroliniana	16	63	79	(8)
3. Water chestnut	Trapa natans	4	19	23	(15)
4. Curly-leaf pondweed	Potamogeton crispus	7	14	21	(18)
5. Mudmat	Glossostigma cleistanthum	0	13	13	(21)
6. Eurasian milfoil	Myriophyllum spicatum	2	11	13	(23)
7. Spiny naiad	Najas minor	0	11	11	(26)
8. Inflated bladderwort	Utricularia inflata	0	10	10	(28)
9. Water hyacinth	Eichhornia crassipes	1	4	5	(30)
10. Brazilian elodea	Egeria densa	0	5	5	(32)
11. Yellow floating heart	Nymphoides peltata	0	3	3	(34)
12. Hydrilla	Hydrilla verticillata	0	3	3	(36)
13. American lotus	Nelumbo lutea	0	2	2	(38)
14. Parrot feather	Myriophyllum aquaticum	0	1	1	(40)
15. Sacred lotus	Nelumbo nucifera	0	1	1	(42)
16. Chinese mystery snail	Cipangopadula chinensis	3	29	32	(44)
17. Asian clam	Corbicula fluminea	8	20	28	(47)
wi	Total waterbodies th at least one invasive*	29	112	more t specie	waterbodies have han one invasive s; therefore, total distinct waterbodies

Fact Sheets

For more information on the specific invasive species, fact sheets are also available on the RIDEM website:

American Lotus

http://www.dem.ri.gov/programs/benviron/water/quality/surfwq/aisfs/lotus-fs.pdf

Asian Clam

http://www.dem.ri.gov/programs/benviron/water/quality/surfwq/aisfs/corflu-fs.pdf

Brazilian Elodea

http://www.dem.ri.gov/programs/benviron/water/quality/surfwq/aisfs/egeden-fs.pdf

Chinese Mystery Snail

http://www.dem.ri.gov/programs/benviron/water/quality/surfwq/aisfs/cipchi-fs.pdf

Curly-leaf Pondweed

http://www.dem.ri.gov/programs/benviron/water/quality/surfwq/aisfs/potcri-fs.pdf

Eurasian milfoil

http://www.dem.ri.gov/programs/benviron/water/quality/surfwq/aisfs/myrspi-fs.pdf

Fanwort

http://www.dem.ri.gov/programs/benviron/water/quality/surfwg/aisfs/cabcar-fanwort-fs.pdf

Inflated Bladderwort

http://www.dem.ri.gov/programs/benviron/water/quality/surfwq/aisfs/bladderwort-fs.pdf

Mudmat

http://www.dem.ri.gov/programs/benviron/water/quality/surfwq/aisfs/glocle-fs.pdf

Parrot Feather

http://www.dem.ri.gov/programs/benviron/water/quality/surfwq/aisfs/myraqu-fs.pdf

Spiny Naiad

http://www.dem.ri.gov/programs/benviron/water/quality/surfwq/aisfs/najmin-fs.pdf

Variable Milfoil

http://www.dem.ri.gov/programs/benviron/water/quality/surfwg/aisfs/variable-milfoil-fs.pdf

Water Chestnut

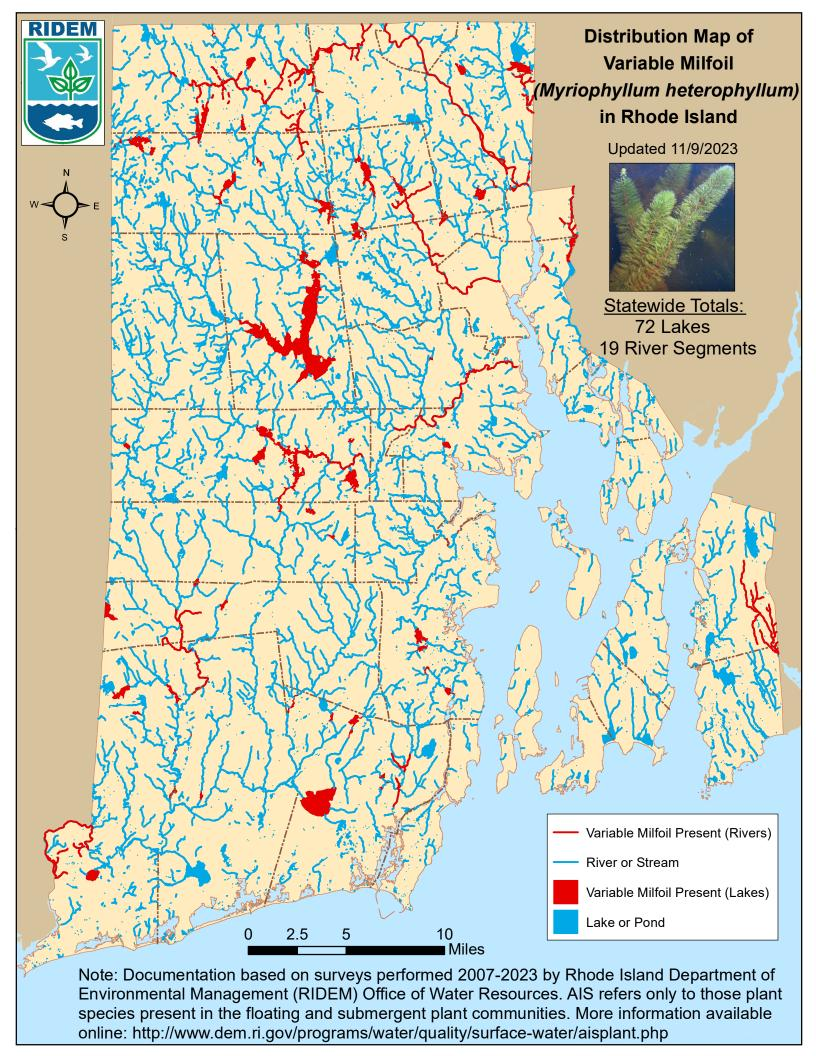
http://www.dem.ri.gov/programs/benviron/water/quality/surfwq/aisfs/tranat-fs.pdf

Water Hyacinth

http://www.dem.ri.gov/programs/benviron/water/quality/surfwg/aisfs/eiccra-fs.pdf

Yellow Floating Heart

http://www.dem.ri.gov/programs/benviron/water/quality/surfwg/aisfs/nympel-fs.pdf





First documented	Last Surveyed
7/7/2009	6/22/2022
9/7/2012	9/7/2012
7/22/2009	6/20/2023
7/15/2009	7/20/2009
7/15/2009	7/15/2009
8/1/2007	10/12/2023
8/1/2007	8/1/200
8/6/2009	9/8/2020
6/28/2010	9/9/2020
6/27/2018	6/27/2018
7/20/2010	7/20/2010
7/20/2009	7/20/2009
5/20/2009	7/20/2009
8/10/2007	8/1/2023
7/9/2009	7/10/2009
9/30/2008	8/16/2012
6/1/2009	6/28/201
6/1/2009	6/4/2019
6/17/2009	6/28/2019
	9/7/2012 7/22/2009 7/15/2009 7/15/2009 8/1/2007 8/1/2007 8/6/2009 6/28/2010 6/27/2018 7/20/2010 7/20/2009 5/20/2009 8/10/2007 7/9/2009 9/30/2008 8) 6/1/2009



Town Waterbody Name	First documented	Last Surveyed
Burrillville Burrillville		W. W. W.
Echo Lake (Pascoag Reservoir)	9/12/2008	9/13/2012
21 Round Top State Pond	6/11/2010	6/26/2019
Spring Lake (Herring Pond)	6/3/2010	8/24/2023
Sucker Pond	8/20/2018	8/20/2018
Central Falls	W TOWNSHIP IN	
Valley Falls Pond Coventry	8/9/2017	9/16/2022
25 Carbuncle Pond	6/15/2009	8/31/2020
26 Coventry Reservoir (Stump Pond)	9/4/2008	9/27/2023
27 Flat River Reservoir (Johnson Pond)	8/22/2008	10/13/2023
	10/13/2023	10/13/2023
Johnson's Pond	8/22/2008	10/13/2023
	10/13/2023	10/13/2023
Tiogue Lake	9/5/2007	9/9/2020
Upper Dam Pond	8/28/2020	8/28/2020
Cranston		
31 Meshanticut Pond Cumberland	8/6/2018	9/20/2023
32 Arnold Mills Reservoir (Pawtucket Reservoi	r) 6/24/2011	6/24/2011
33 Carls Pond	9/1/2020	8/17/2023
34 Happy Hollow Pond	8/18/2010	8/18/2010
35 Robin Hollow Pond	8/18/2010	8/18/2010
RI lakes and river segments with variable milfoil as	s of 11/3/2023	3 of 49



Town Waterbody Name	First documented	Last Surveyed
<u>Cumberland</u>		WALL WILLIAM
Sneech Pond	6/3/2010	9/24/2018
Sylvn's Pond (Sylvn's Brook Pond) East Providence	8/7/2014	10/4/2017
38 Central Pond	9/30/2009	8/13/2020
Omega Pond	6/17/2022	7/5/2023
Willet Pond Exeter	9/11/2012	8/1/2022
41		
Beach Pond	6/19/2019	6/19/2019
Boone Lake	8/25/2011	8/25/2011
Breakheart Pond	9/5/2007	8/19/2020
44		
Shippee Saw Mill Pond	9/26/2007	8/15/2017
Glocester 45		
Bowdish Reservoir	9/25/2007	6/15/2018
46 Clarksville Pond	6/30/2010	8/24/2018
47 Hawkins Pond (Glocester)	9/28/2016	9/28/2016
Keech Pond	9/26/2007	8/1/2017
49 Lake Washington	8/2/2007	6/10/2019
50 Sawmill Pond	6/30/2010	9/5/2018
51 Smith & Sayles Reservoir	9/26/2007	8/30/2021
52 Spring Grove Pond	10/5/2009	6/8/2018
53 RI lakes and river segments with variable milfo	oil as of 11/3/2023	4 of 49



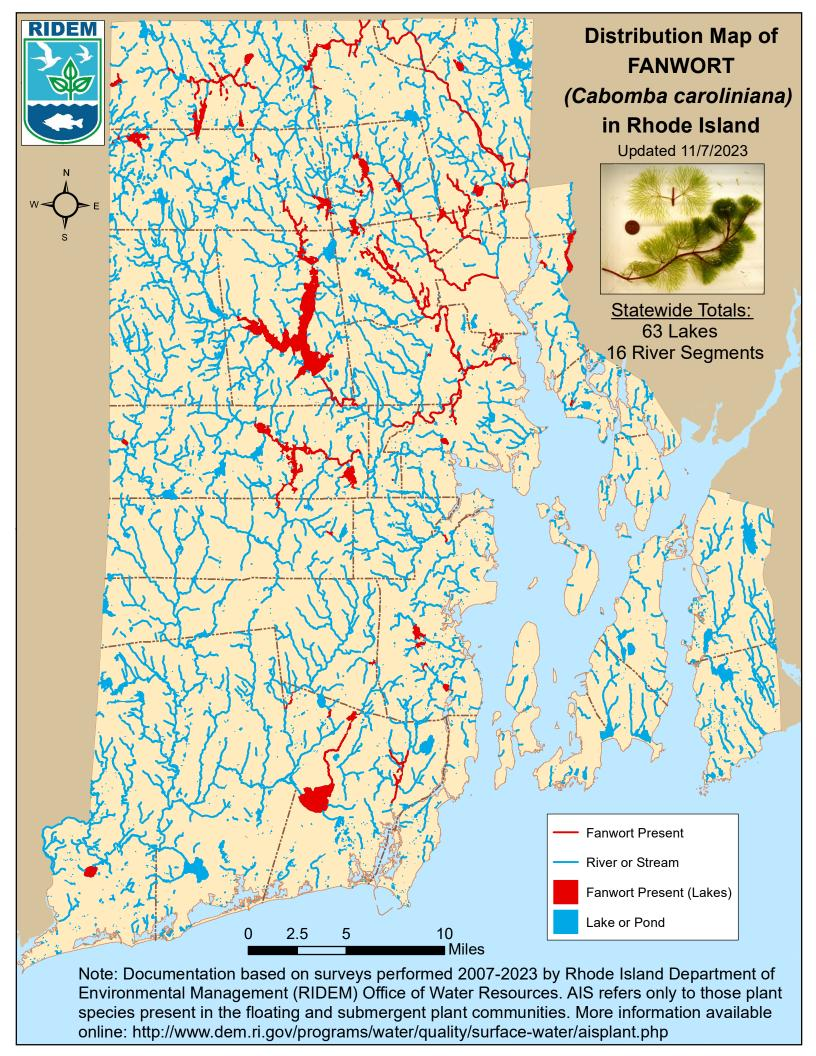
Town Waterbody Name	First documented	Last Surveyed
<u>Glocester</u>		WALLEY WALLEY
53 Waterman Reservoir	7/17/2009	7/27/2016
Hopkinton	7/17/2009	112112016
54		
Alton Pond	9/5/2007	9/28/2023
Ashville Pond	9/5/2007	7/5/2019
56 Locustville Pond	9/3/2008	9/14/2023
57 Wincheck Pond	6/2/2011	6/2/2011
58 Wyoming Pond	9/30/2008	9/26/2023
Johnston, Smithfield		
59 Slack Reservoir	7/13/2009	10/19/2011
incoln		
Barney Pond	6/29/2022	7/26/2023
Olney Pond	5/27/2010	8/3/2023
North Kingstown		
62 Belleville Ponds	9/10/2007	7/20/2023
Carr Pond (N. Kingstown)	9/28/2009	6/16/2016
64 Mill Pond (NK)	8/2/2018	8/2/2018
Potowomut Pond	8/29/2008	8/17/2021
66 Secret Lake	7/3/2009	6/18/2010
67	0/07/0000	0/04/0000
Silver Spring Lake North Providence	8/27/2009	9/21/2023
68 Wenscott Reservoir (Twin Rivers)	6/10/2009	8/3/2022
North Smithfield		
		5 of 49



own Waterbody Name	First documented	Last Surveye
orth Smithfield		WAR WALL
69 Slatersville Reservoir	9/25/2007	8/23/2023
70 Tarkiln Pond	6/25/2009	8/30/2018
chmond	0/25/2009	6/30/2016
71	· FILEFIELD	
Carolina Trout Pond	7/9/2009	8/28/2017
Meadowbrook Pond (Sandy Pond)	10/6/2009	8/21/2017
cituate		
Peeptoad Pond	8/23/2012	8/23/2012
74 Regulating Reservoir	6/17/2010	7/11/2012
75 Scituate Reservoir	8/2/2011	8/3/201
mithfield		0.0.20
76		
Georgiaville Pond	8/7/2007	6/28/2019
Hawkins Pond	6/23/2015	9/14/2018
78 Woonasquatucket Reservoir (Stump Pond)	7/13/2009	7/31/2018
outh Kingstown		
79 Asa Pond	7/2/2019	7/2/2019
80	172/2010	1/2/2010
Barber Pond	8/29/2007	7/27/2017
6len Rock Reservoir	7/1/2010	9/6/2018
82 Hundred Acre Pond	9/3/2009	9/3/2009
83		
Peace Dale Reservoir	7/12/2012	8/10/201
Rocky Brook Reservoir	6/14/2010	8/2/2018
Thirty Acre Pond	9/3/2009	9/3/200
86		



Town Waterbody Name	First documented	Last Surveyed
South Kingstown		WIND THE STATE OF
86		
Worden Pond	10/2/2009	10/2/2009
Warwick		Marie
87 Corton Bond	9/2/2022	9/22/2022
Gorton Pond	8/2/2022	8/22/2023
West Greenwich		W. Also
88 Mishnock Lake	9/4/2008	9/27/2023
89	37-72000	SIZITZOZO
Reynolds Pond	9/5/2007	7/20/2023
90		
Tarbox Pond	9/5/2007	5/22/2021
Westerly		
91	7/1/10000	0/4.0/0000
Chapman Pond	7/14/2020	8/10/2022
Woonsocket		
92 Subsective Daniel	E/27/204 F	7/42/2022
Sylvestre Pond	5/27/2015	7/13/2023





<u>Distribution of fanwort (Cabomba caroliniana) in RI</u> river segments listed first alphabetically; then lakes listed by city or town

Town	Waterbody Name	First documented	Last Surveyed
RIVERS			
BI	ackstone River (Seg A)	7/29/2008	6/20/2023
Br	ranch River & Tribs (Seg B)	7/15/2009	7/15/2009
CI	n <mark>ipuxet River (Seg C)</mark>	10/2/2009	10/2/2009
CI	ear River & Tribs (Seg C)	6/25/2009	10/12/2023
M	oshassuck River & Tribs (Seg B)	8/17/2009	8/17/2009
Pa	awtuxet River (Main Stem)	7/30/2008	9/9/2020
Pa	awtuxet River (North Branch Seg B)	6/17/2019	6/17/2019
Pa	awtuxet River (South Branch Seg A)	6/27/2018	6/27/2018
	eeptoad Brook & Tribs	7/1/2008	7/1/2008
Po	ocasset River & Tribs (Seg A)	7/1/2019	7/1/2019
Po	ocasset River & Tribs (Seg B)	8/8/2018	9/5/2018
	augatucket River & Tribs	7/20/2010	7/20/2010
	nree Pond Brook	6/19/2012	6/19/2012
W	est River & Tribs (Seg B)	7/14/2009	7/14/2009
	oonasquatucket River & Tribs (Seg C)	8/25/2009	6/4/2019
	oonasquatucket River (Seg D)	6/17/2009	6/28/2019
	<u>on</u>		Contract of the second
	cho Lake	9/11/2012	9/17/2020



Distribution of fanwort (Cabomba caroliniana) in RI river segments listed first alphabetically; then lakes listed by city or town

<u>Fown</u> <u>Waterbody Name</u>	First documented	Last Surveyed
<u>Burrillville</u>		
18	9/25/2007	9/13/2012
19	0/20/2001	0,10,2012
Spring Lake (Herring Pond)	9/25/2007	8/24/2023
20Sucker Pond	10/9/2009	8/20/2018
21	10/3/2003	0/20/2010
Wakefield Pond	9/10/2007	8/22/2017
Central Falls		
22Valloy Falls Pond	8/9/2017	9/16/2022
Valley Falls Pond Coventry	0/9/2017	9/16/2022
23		A NOT ALL
Carbuncle Pond	9/5/2007	8/31/2020
24	Marie Carlot	
Flat River Reservoir (Johnson Pond)	9/5/2007	
-766	10/13/2023	10/13/2023
Johnson's Pond	9/5/2007	10/13/2023
Confiscing 1 one	10/13/2023	
26		
Maple Root Pond	7/27/2016	7/27/2016
27		
Tiogue Lake	9/5/2007	9/9/2020
Cranston 28		
Meshanticut Pond	8/6/2018	9/20/2023
29	17/2/3/2/3/2/2	
Print Works Pond	8/7/2009	8/7/2009
30————————————————————————————————————	7/13/2011	7/19/2017
Cumberland	1/13/2011	111312011
31	*	The state of the s
Happy Hollow Pond	8/18/2010	8/18/2010



<u>Distribution of fanwort (Cabomba caroliniana) in RI</u> river segments listed first alphabetically; then lakes listed by city or town

Town Waterbody Name	First documented	Last Surveyed
32		
Robin Hollow Pond	8/18/2010	8/18/2010
33		
Sneech Pond	6/3/2010	9/24/2018
Sub-min Road (Sub-min Brook Road)	0/7/004.4	40/4/0047
Sylvn's Pond (Sylvn's Brook Pond)	8/7/2014	10/4/2017
East Providence 35		
Central Pond	9/30/2009	8/13/2020
36	3/00/2003	0/10/2020
Omega Pond	6/17/2022	7/5/2023
37		
Turner Reservoir	8/12/2020	7/15/2023
38		30
Willet Pond	9/11/2012	8/1/2022
<u>Exeter</u>		
39		
The Reservoir	7/29/2009	7/29/2009
40	40/44/0040	0/04/0040
Warwick Sportsman's Association Pond	10/14/2016	9/24/2018
Glocester 41		
Bowdish Reservoir	9/20/2010	6/15/2018
42	3/20/2010	0/10/2010
Clarksville Pond	6/30/2010	8/24/2018
43		
Hawkins Pond (Glocester)	9/28/2016	9/28/2016
44		
Sawmill Pond	6/30/2010	9/5/2018
45	/ /////	
Spring Grove Pond	10/5/2009	6/8/2018
46		
Waterman Reservoir	7/17/2009	7/27/2016
Johnston, Smithfield		
Clask Becomein	7/40/0000	40/40/0044
Slack Reservoir	7/13/2009	10/19/2011



Distribution of fanwort (Cabomba caroliniana) in RI

Town	Waterbody Name	First documented	Last Surveyed
Lincoln	100		
48			
	Diney Pond	9/6/2007	8/3/2023
	one steele Dand (Lincoln)	C/02/0000	7/4 4/2022
	Spectacle Pond (Lincoln)	6/23/2022	7/14/2022
	<u>Cingstown</u>		
	Belleville Ponds	9/10/2007	7/20/2023
51_	MY SELVE TO THE SELVE TO SELVE		
C	carr Pond (N. Kingstown)	9/28/2009	6/16/2016
52_			
	Potowomut Pond	8/29/2008	8/17/2021
	V	7/0/0000	0/40/0040
	Secret Lake	7/3/2009	6/18/2010
	Silver Spring Lake	9/10/2007	9/21/2023
	rovidence	0/10/2007	0/2 1/2020
	101100		
G	Seneva Pond	7/17/2009	5/27/2010
56—			
V	Venscott Reservoir (Twin Rivers)	6/10/2009	8/3/2022
	<u>mithfield</u>		
		101010000	
	Slatersville Reservoir	10/9/2009	8/23/2023
	arkiln Pond	6/25/2009	8/30/2018
Provide		0/23/2003	0/30/2010
	oger Williams Park Ponds	9/14/2009	7/21/2023
Scituate	Total Control of the		
60—	MI LILAMIN	116/19/2017	
P	eeptoad Pond	8/23/2012	8/23/2012
61—			
	Regulating Reservoir	6/17/2010	7/11/2012
62—			100



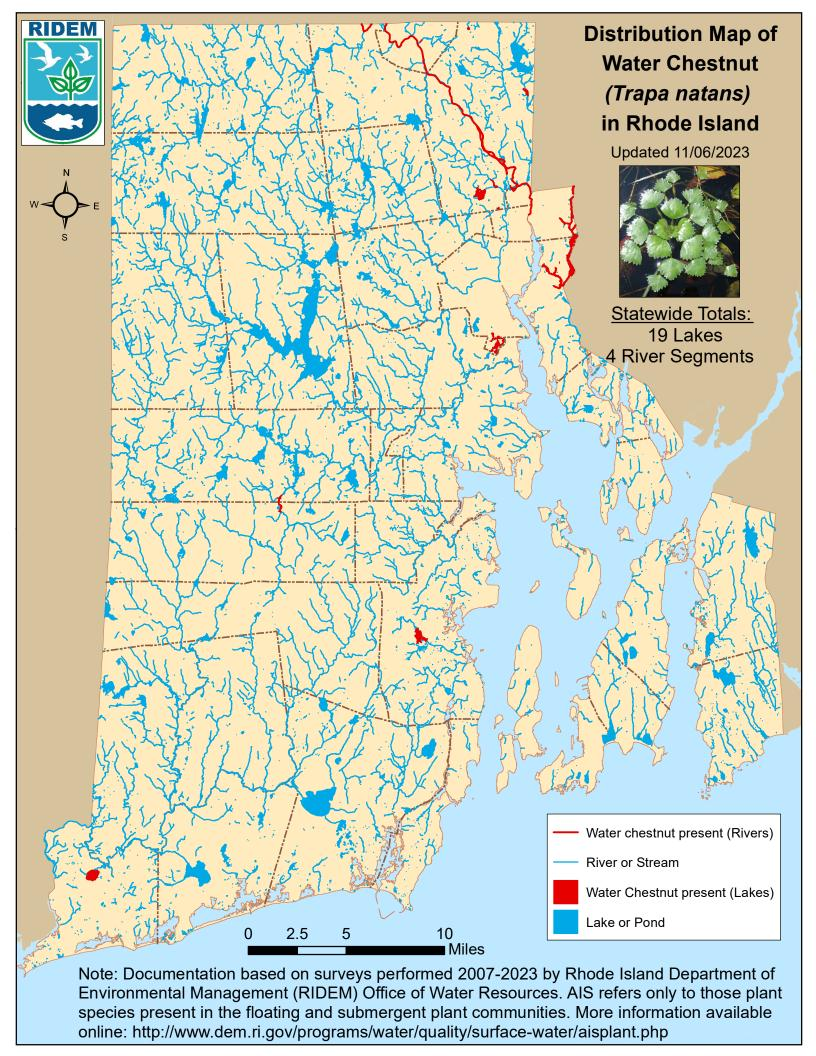
Distribution of fanwort (Cabomba caroliniana) in RI river segments listed first alphabetically; then lakes listed by city or town

Town	Waterbody Name	First documented	Last Surveyed
S	cituate Reservoir	8/2/2011	8/3/2011
Smithfie	eld .		
63—		27// // //	AVE TO A SECOND
	eorgiaville Pond	9/15/2007	6/28/2019
	awkins Pond	6/20/2014	0/4.4/204.9
	awkins Pond	6/20/2011	9/14/2018
	ower Sprague Reservoir	8/13/2020	8/3/2021
V	<mark>/oonasquatucket Reservoir (Stump Pond</mark>	9/26/2007	7/31/2018
South K	<u> </u>		
	arber Pond	8/29/2007	7/27/2017
	len Rock Reservoir	9/6/2018	9/6/2018
	TOOK RESERVOII	3/0/2010	3/0/2010
	undred Acre Pond	9/3/2009	9/3/2009
70—			
	augatucket Pond	6/22/2016	6/22/2016
	Links Asso David	0/0/0000	0/0/000
	hirty Acre Pond	9/3/2009	9/3/2009
_	/orden Pond	10/2/2009	10/2/2009
Warwic			
G	orton Pond	6/15/2010	8/22/2023
	The state of the s		
	hree Ponds	9/4/2008	9/4/2008
	hree Ponds (northern basin)	10/4/2017	10/4/2017
	reenwich	10/4/2017	10/4/2017
	CENTROL	CF309009	1 44
	eynolds Pond	9/5/2007	7/20/2023
		• 4	4
T	arbox Pond	9/5/2007	5/22/2021



Distribution of fanwort (Cabomba caroliniana) in RI river segments listed first alphabetically; then lakes listed by city or town

<u>Town</u>	Waterbody Name	First documented	Last Surveyed
West Wa	<u>rrwick</u>		
78			
Ju	niper Drive Pond	9/24/2020	9/24/2020
Westerly			
79			A District Control
CI	na <mark>pma</mark> n Pond	6/23/2016	8/10/2022
Woonso	<u>cket</u>		
80—			200.00
Sy	<mark>rlvestre Pond</mark>	10/4/2012	7/13/2023





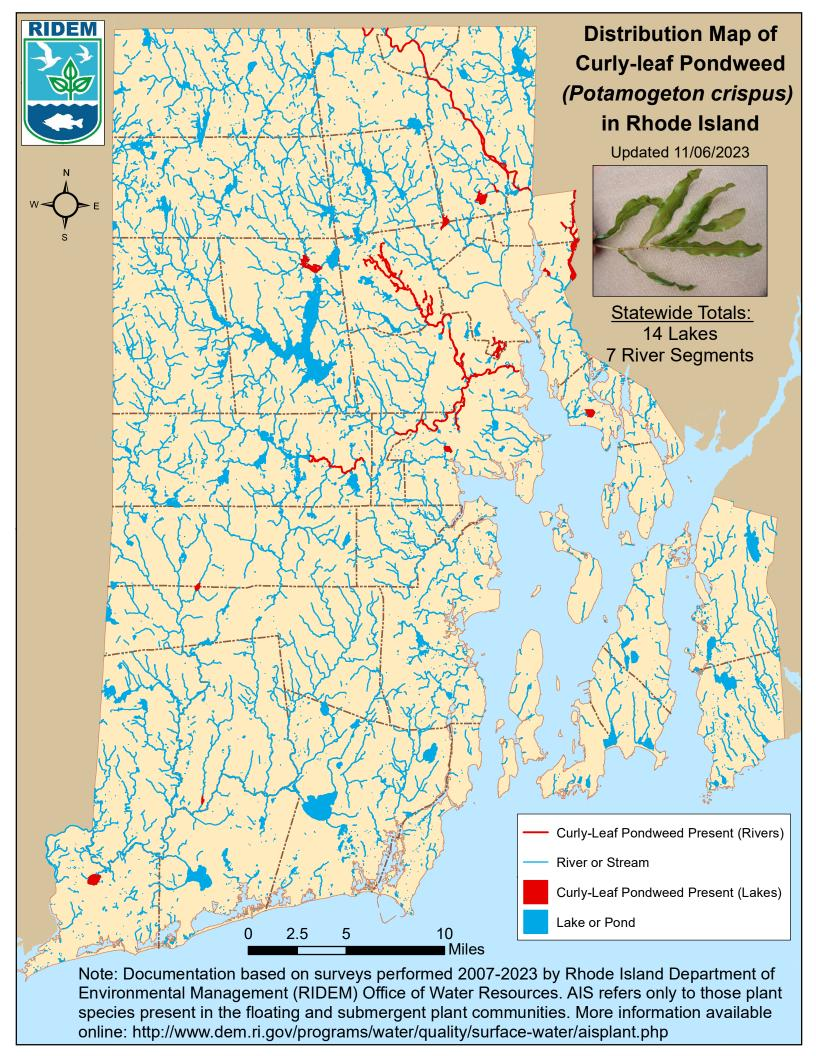
Distribution of water chestnut (Trapa natans) in RI

- D			
<u>Town</u>	Waterbody Name	First documented	Last Surveye
RIVERS			
1 Bla	ackstone River (Seg A)	8/11/2020	6/20/2023
2 Bla	ackstone River (Seg B)	6/14/2022	6/14/2022
3 Te	n Mile River & Tribs (Seg A)	6/5/2021	8/1/2023
4 Te Central F	n Mile River & Tribs (Seg B)	6/30/2021	6/30/2021
5—			
	illey Falls Pond	8/9/2017	9/16/2022
<u>Cumberl</u>	<u>and</u>		
/// <u> </u>	arls Pond	9/1/2020	8/17/2023
7 Ra	wson Pond	7/29/2022	7/29/2022
East Pro	vidence		
8 Ce	entral Pond	9/30/2009	8/13/2020
	keside Cemetery Pond	7/3/2020	7/3/2020
10 Or	mega Pond	6/10/2021	7/5/2023
11 Tu	rner Reservoir	7/30/2009	7/15/2023
<u>Foster</u>			
12 Gr	een Acres Recreation Pond	9/19/2023	9/19/2023
13 Pc	orters Pond	10/1/2008	10/1/2008
<u> lopkinto</u>	on Alexander		
14 Sc	olitude Springs Farm Ponds	6/11/2016	7/10/2017
Lincoln			
15			



Distribution of water chestnut (Trapa natans) in RI

Town Waterbody Name	First documented	Last Surveyed
Lincoln	i A Maria	
15 Barney Pond	6/12/2019	7/26/2023
16 Olney Pond	6/27/2019	8/3/2023
17 Spectacle Pond (Lincoln)	7/29/2021	7/14/2022
North Kingstown		
18 Belleville Ponds	7/25/2008	7/20/2023
<u>Pawtucket</u>	A Constant of the Constant of	8
19 Slater Park Pond	8/1/2022	8/1/2022
<u>Providence</u>	A STATE OF THE PARTY OF THE PAR	
20 Roger Williams Park Ponds	7/27/2018	7/21/2023
West Greenwich		
21 Reynolds Pond	8/25/2021	7/20/2023
Westerly		
22 Chapman Pond	7/10/2009	8/10/2022
Woonsocket	7/10/2009	0/10/2022
23 Sylvestre Pond	10/4/2012	7/13/2023





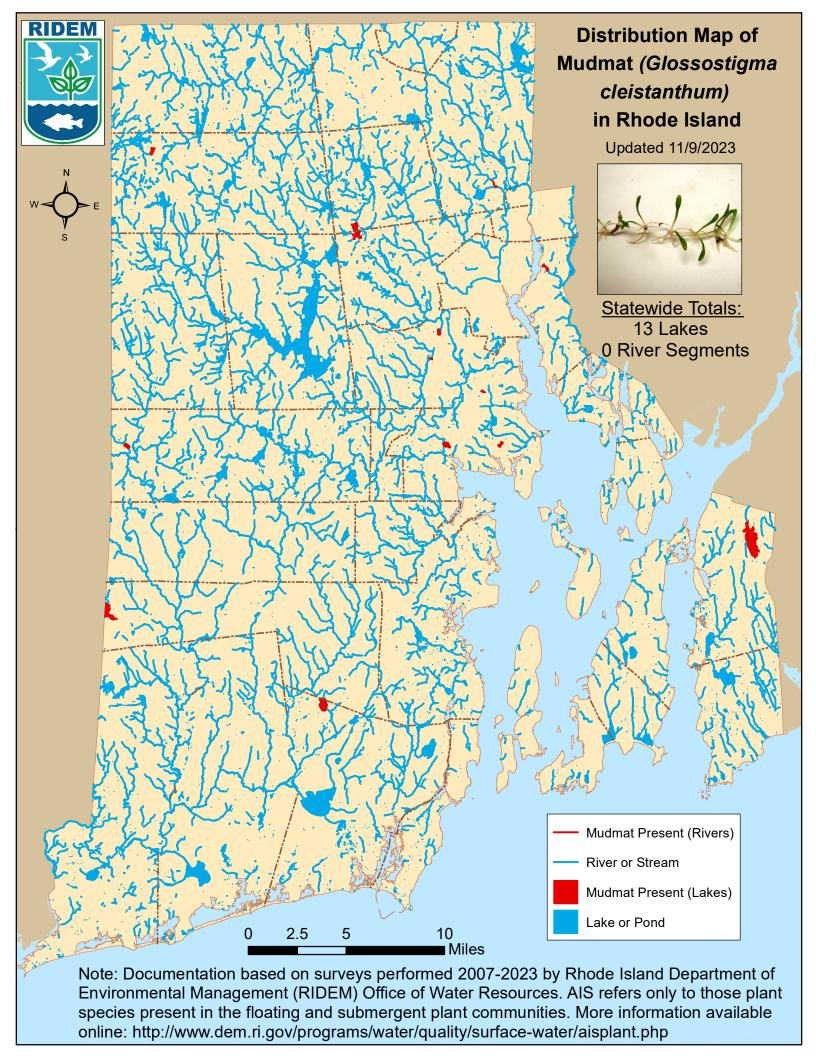
Distribution of curly-leaf pondweed (P. crispus) in RI

Town Waterbody Name	First documented	Last Surveyed
RIVERS		
Blackstone River (Seg A)	8/13/2010	6/20/2023
Pawtuxet River (Main Stem)	8/11/2009	9/9/2020
Pawtuxet River (South Branch Seg A)	7/30/2012	6/27/2018
Pocasset River & Tribs (Seg A)	7/1/2019	7/1/2019
Pocasset River & Tribs (Seg B)	9/5/2018	9/5/2018
Ten Mile River & Tribs (Seg A)	7/3/2009	8/1/2023
7 Three Pond Brook arrington	6/19/2012	6/19/2012
8 Brickyard Pond ranston	9/10/2007	9/14/2020
9 Blackamore Pond ast Providence	7/25/2017	7/25/2017
10 Central Pond	9/30/2009	8/13/2020
11 Omega Pond	6/10/2021	7/5/2023
12 Turner Reservoir <u>keter</u>	6/9/2010	7/15/2023
13 Breakheart Pond	8/19/2020	8/19/2020
<u>incoln</u>		
14 Barney Pond	9/30/2009	7/26/2023
15 Olney Pond	5/27/2010	8/3/2023
orth Providence		
16 Wenscott Reservoir (Twin Rivers)	6/10/2009	8/3/2022
I lakes and river segments with curly-leaf pondweed as of 11/3/2023		19 of 49



Distribution of curly-leaf pondweed (P. crispus) in RI

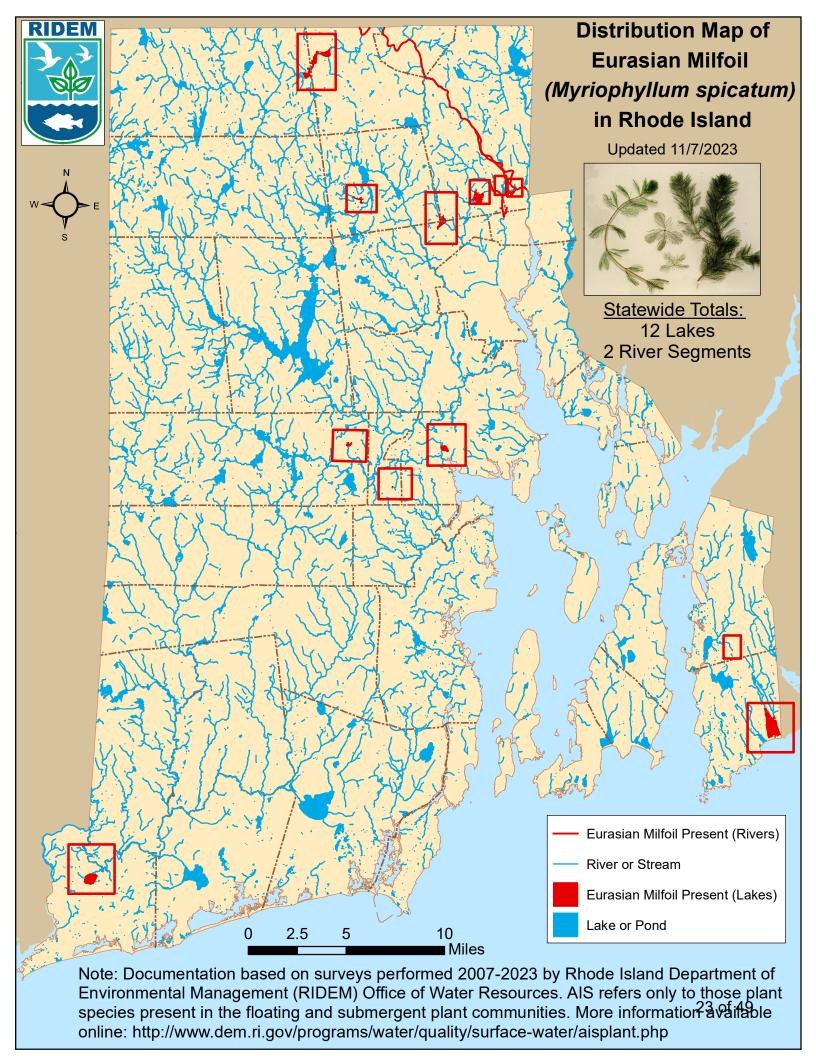
Town Waterbody Name	First documented	Last Surveyed
<u>Providence</u>		
17		
Roger Williams Park Ponds	4/26/2010	7/21/2023
Richmond		
18		
Meadowbrook Pond (Sandy Pond)	8/21/2017	8/21/2017
Scituate		
19 Beginsting Recognisis	7/44/2042	7/44/2042
Regulating Reservoir	7/11/2012	7/11/2012
Warwick		
Gorton Pond	6/5/2015	8/22/2023
Westerly		
21	1000 AUGUST AUGUST	
Chapman Pond	7/9/2012	8/10/2022





Distribution of mudmat (G. cleistanthum) in RI

Town Waterbody Name	First documented	Last Surveyed
Coventry		
1 Carbuncle Pond	10/11/2011	8/31/2020
Cranston		
Meshanticut Pond	9/11/2020	9/20/2023
Randall Pond	10/13/2011	7/19/2017
East Providence		
Omega Pond	8/12/2022	7/5/2023
<u>Exeter</u>		
Beach Pond	6/19/2019	6/19/2019
Glocester		
Lake Washington	8/19/2010	6/10/2019
Johnston, Smithfield 7		
Slack Reservoir	10/19/2011	10/19/2011
Lincoln	AT	
8 Barney Pond	6/12/2019	7/26/2023
South Kingstown		
9 Yawgoo Pond	7/1/2010	7/1/2010
<u>Tiverton</u>		
10 Stafford Pond	9/9/2010	9/9/2010
Warwick		
Gorton Pond	6/15/2010	8/22/2023
Sand Pond (N. of Airport)	6/22/2011	9/2/2023
Sandy Pond (S. of Airport) (Little Pond)	7/23/2010	8/7/2018





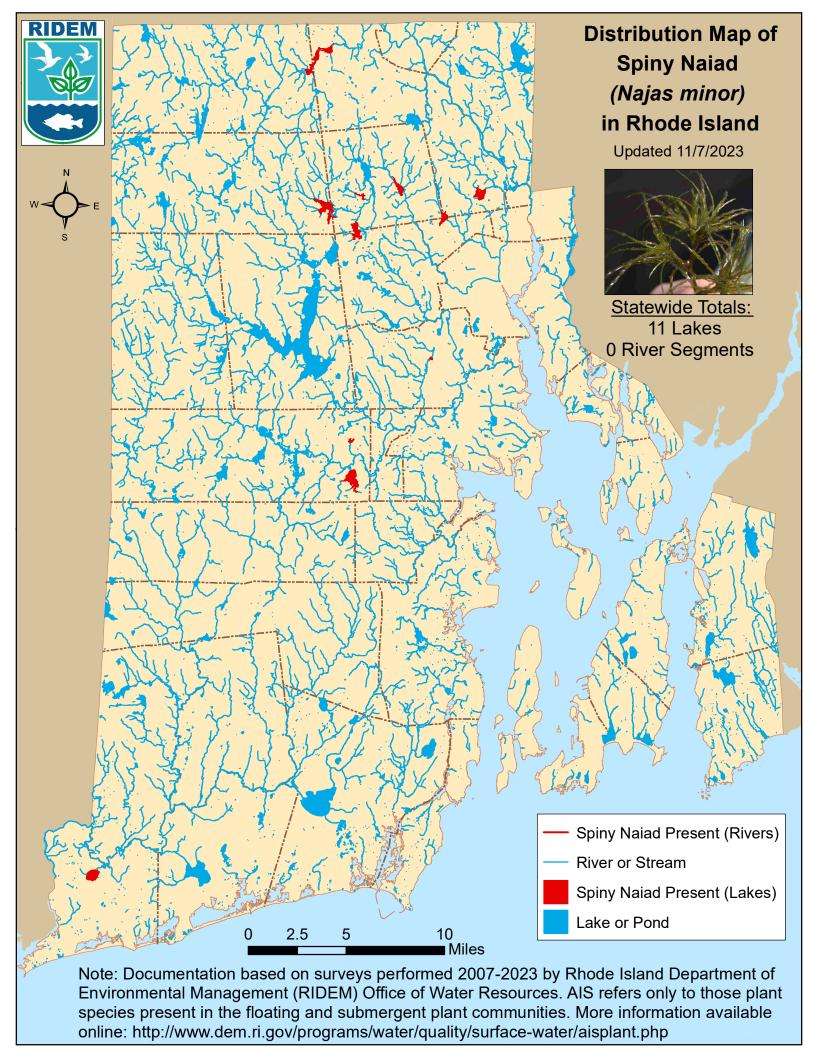
Distribution of Eurasian milfoil (M. spicatum) in RI

Town Waterbody Name RIVERS	First documented	Last Surveyed
Blackstone River (Seg A)	7/22/2009	6/20/2023
Moshassuck River & Tribs (Seg B) Central Falls	8/17/2009	8/17/2009
Valley Falls Pond Coventry	8/9/2017	9/16/2022
Upper Dam Pond Lincoln	8/28/2020	8/28/2020
5 Barney Pond	9/30/2009	7/26/2023
Olney Pond Little Compton	9/6/2007	8/3/2023
7 Quicksand Pond North Providence	9/11/2020	9/11/2020
Wenscott Reservoir (Twin Rivers) North Smithfield	7/28/2016	8/3/2022
Slatersville Reservoir Smithfield	6/17/2012	8/23/2023
Lower Sprague Reservoir <u>Tiverton</u>	8/3/2021	8/3/2021
11 Eight Rod Farm Pond Warwick	9/7/2012	9/25/2020
Gorton Pond West Warwick	6/15/2010	8/22/2023
Juniper Drive Pond Westerly	8/15/2012	9/24/2020



Distribution of Eurasian milfoil (M. spicatum) in RI

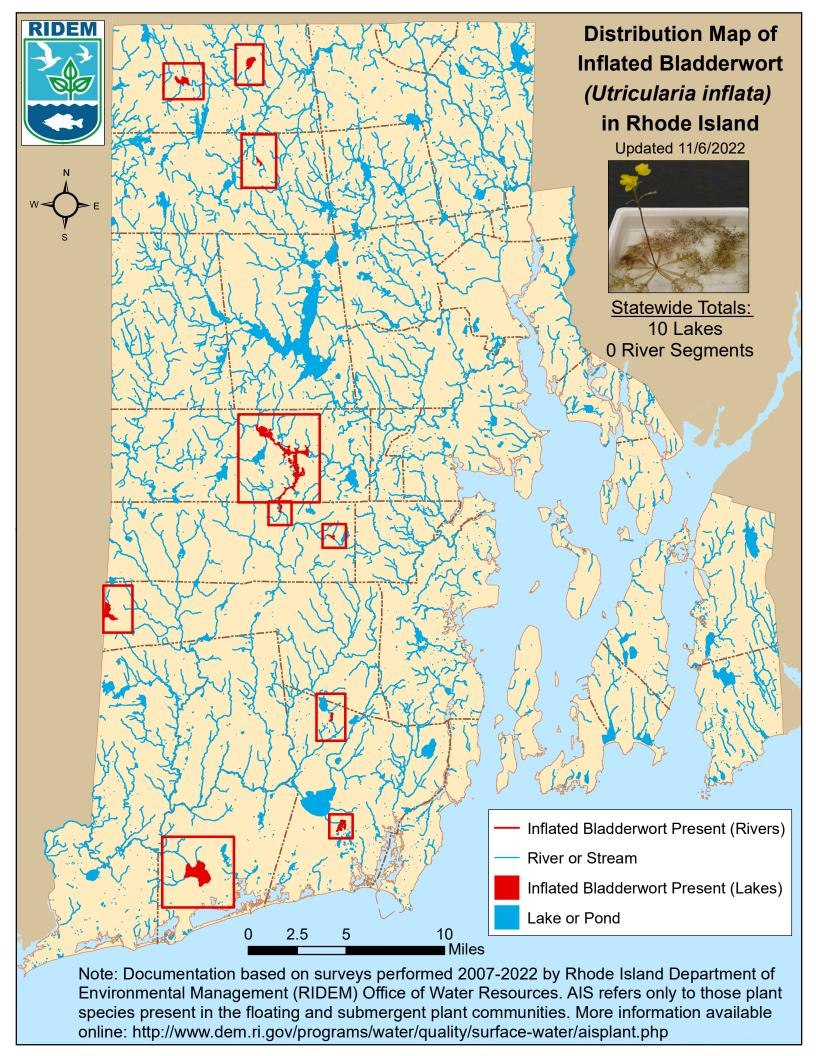
First documented	Last Surveye
9/5/2007	8/10/2022
	W
	11/1/1/





Distribution of spiny naiad (Najas minor) in RI

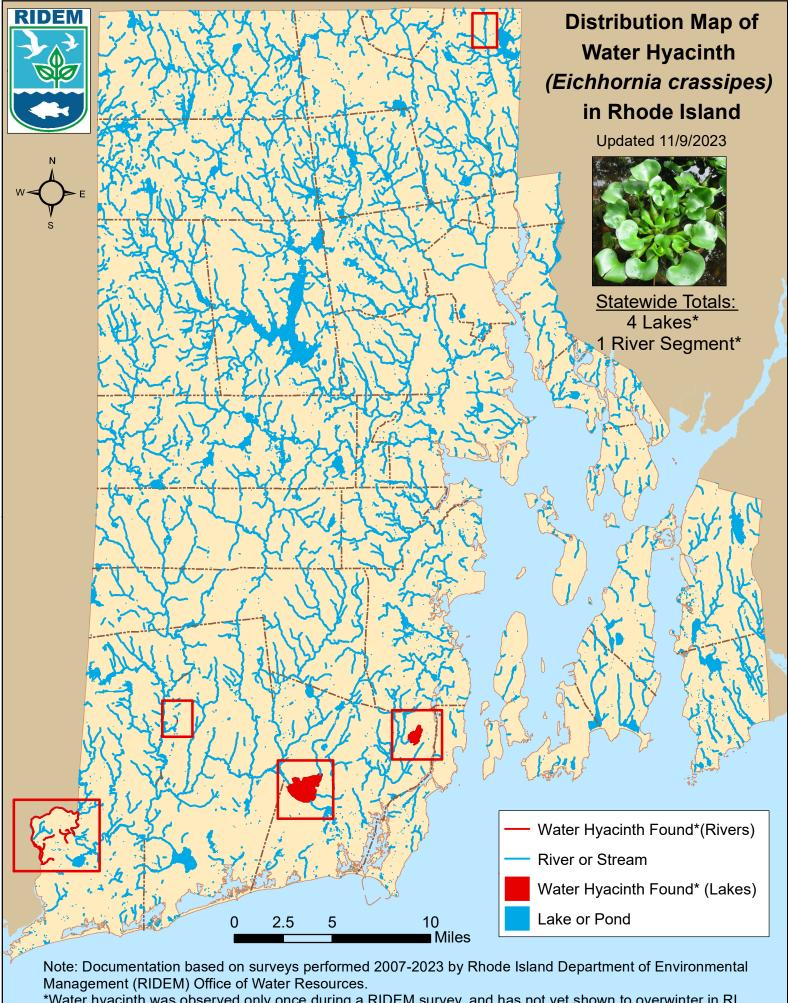
Town Waterbody Name Coventry	First documented	Last Surveyed
1 Tiogue Lake	8/10/2016	9/9/2020
Upper Dam Pond	7/23/2010	8/28/2020
<u>Cranston</u>		h 3 /5
Meshanticut Pond	8/20/2021	9/20/2023
Glocester		
4 Waterman Reservoir	6/21/2011	7/27/2016
Johnston, Smithfield		
5 Slack Reservoir	7/13/2009	10/19/2011
<u>Lincoln</u>		
Olney Pond	7/14/2011	8/3/2023
North Providence		
7 Wenscott Reservoir (Twin Rivers)	7/1/2014	8/3/2022
North Smithfield		
8 Slatersville Reservoir	6/17/2012	8/23/2023
<u>Smithfield</u>		
Georgiaville Pond	6/21/2011	6/28/2019
10 Lower Sprague Reservoir	8/3/2021	8/3/2021
Westerly		0,0,202
11	0//0/2010	0/40/0022
Chapman Pond	8/10/2010	8/10/2022





Distribution of inflated bladderwort (U. inflata) in RI

Town Waterbody Name	First documented	Last Surveyed
Burrillville	A A A A A A A A A A A A A A A A A A A	
Spring Lake (Herring Pond)	6/3/2010	8/24/2023
Wilson Reservoir	6/15/2012	8/26/2020
Charlestown		
3		
Watchaug Pond	8/31/2012	6/2/2016
Coventry		
Flat River Reservoir (Johnson Pond)	7/18/2012	10/13/2023
Exeter	NA TON	
5		
Beach Pond	6/19/2019	6/19/2019
Glocester	1 1 2 1 1 1 1 1 1 1 1 1 1 1 1 1 1 1 1 1	The state of
6 Spring Grove Pond	6/1/2016	6/8/2018
South Kingstown		4.5
7		1 11/1/16
Barber Pond	6/2/2016	7/27/2017
8 Tucker Pond	6/2/2021	8/31/2023
West Greenwich	当人(人类:) //	
9		
Reynolds Pond	8/25/2021	7/20/2023
10 Tarbox Pond	5/22/2021	5/22/2021



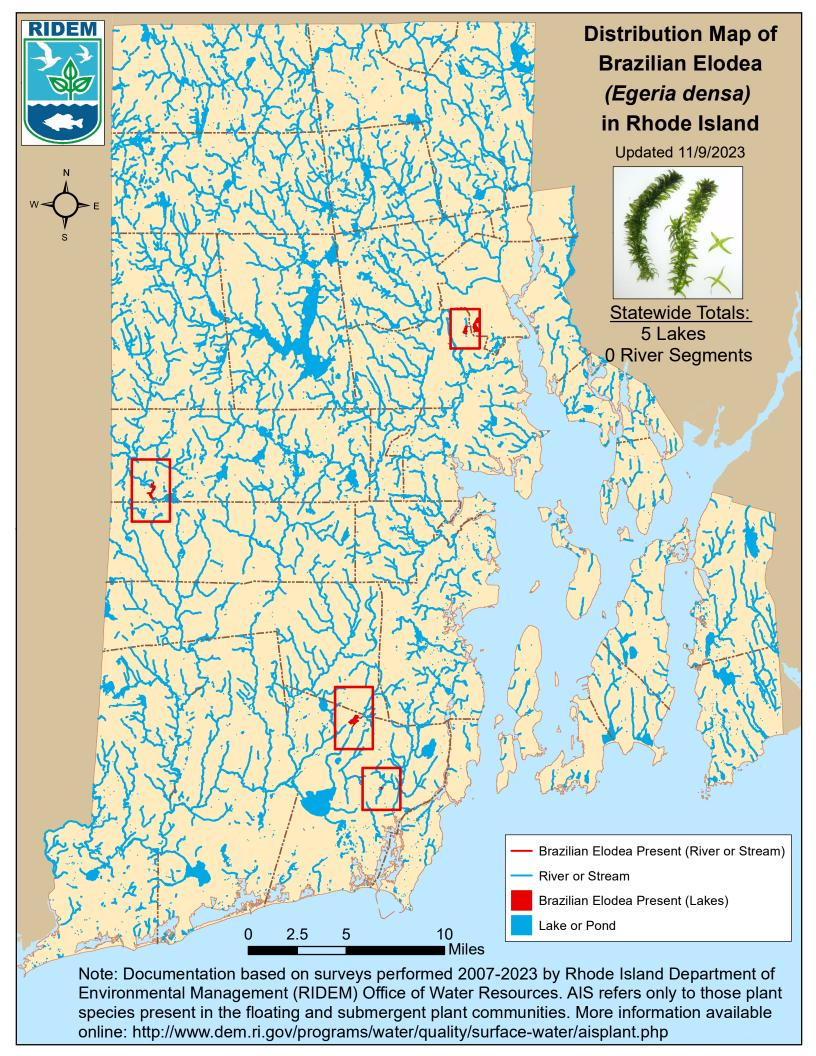
*Water hyacinth was observed only once during a RIDEM survey, and has not yet shown to overwinter in RI. More information available online: http://www.dem.ri.gov/programs/water/quality/surface-water/aisplant.php



Distribution of water hyacinth (E. crassipes) in RI

Town Waterbody Name	First documented La	st Surveyed
Pawcatuck River & Tribs Cumberland	9/6/2012	9/8/2020
Sylvn's Pond (Sylvn's Brook Pond) Richmond	8/7/2014	10/4/2017
Carolina Trout Pond South Kingstown	10/7/2008	8/28/2017
Indian Lake	7/29/2009	8/9/2023
5 Worden Pond	9/4/2009	10/2/2009

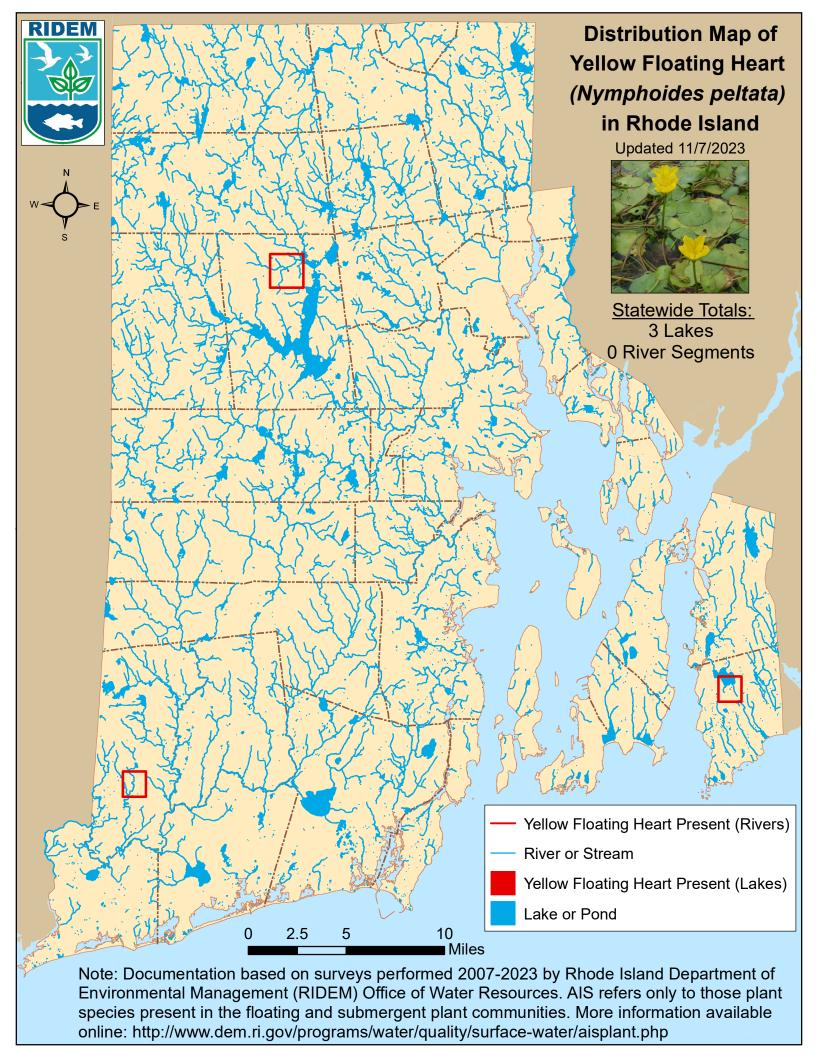
^{*}Note: water hyacinth was found only on date first documented, and has not been found to overwinter yet in Rhode Island*





Distribution of Brazilian elodea (Egeria densa) in RI

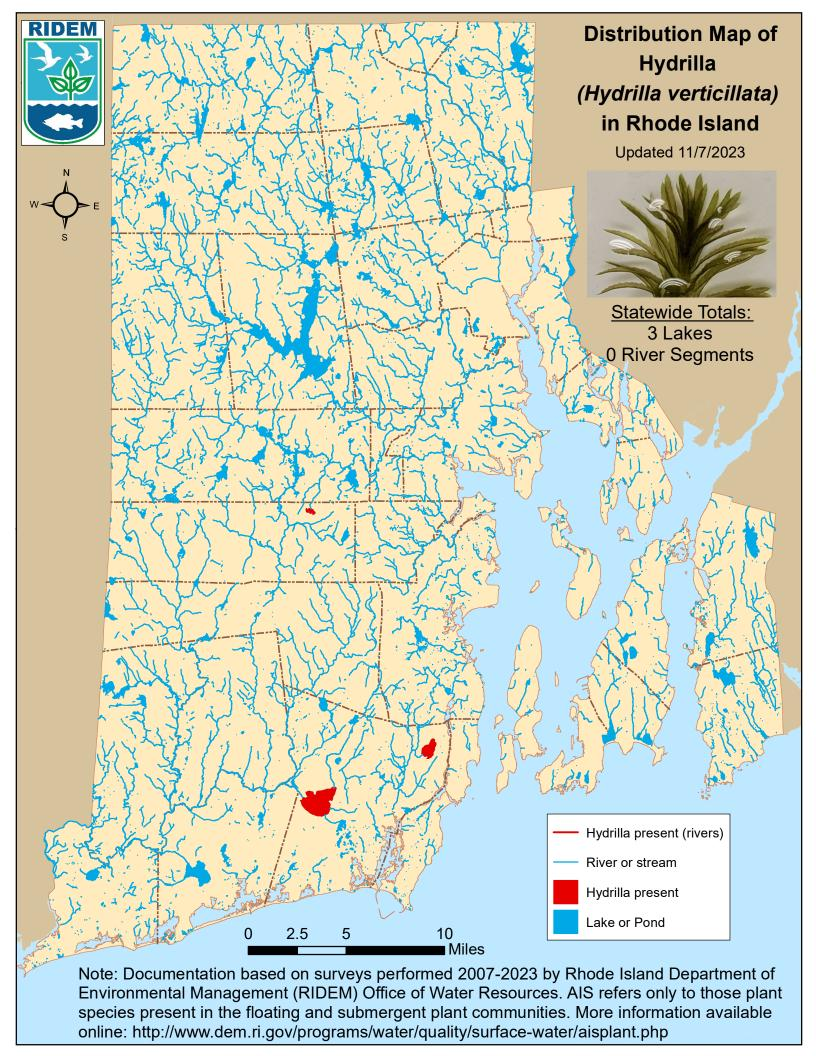
Town Waterbody Name	First documented L	ast Surveyed
Coventry		
Arnold Pond Cranston	9/2/2009	9/2/2009
Spectacle Pond Providence	9/26/2012	9/26/2012
3 Mashapaug Pond	8/8/2019	8/8/2019
South Kingstown 4 Hundred Acre Pond	9/3/2009	9/3/2009
5 Peace Dale Reservoir	7/6/2017	8/10/2017





Distribution of yellow floating heart (N. peltata) in RI

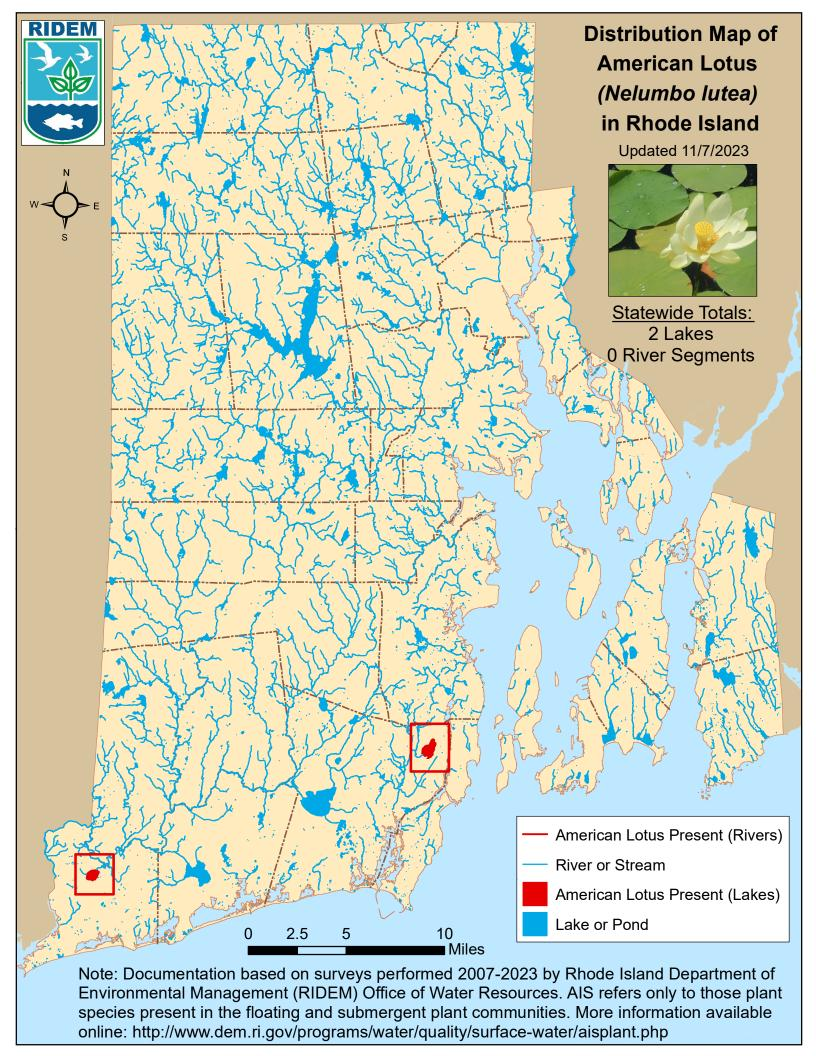
Town Waterbody Name	First documented	Last Surveyed
<u>Hopkinton</u>		
1 Solitude Springs Farm Ponds	7/10/2017	7/10/2017
Little Compton		
Peckham Rd. Pond	7/23/2010	7/30/2021
Scituate		
Dexter Road Pond	7/14/2010	8/4/2022





Distribution of Hydrilla (Hydrilla verticillata) in RI

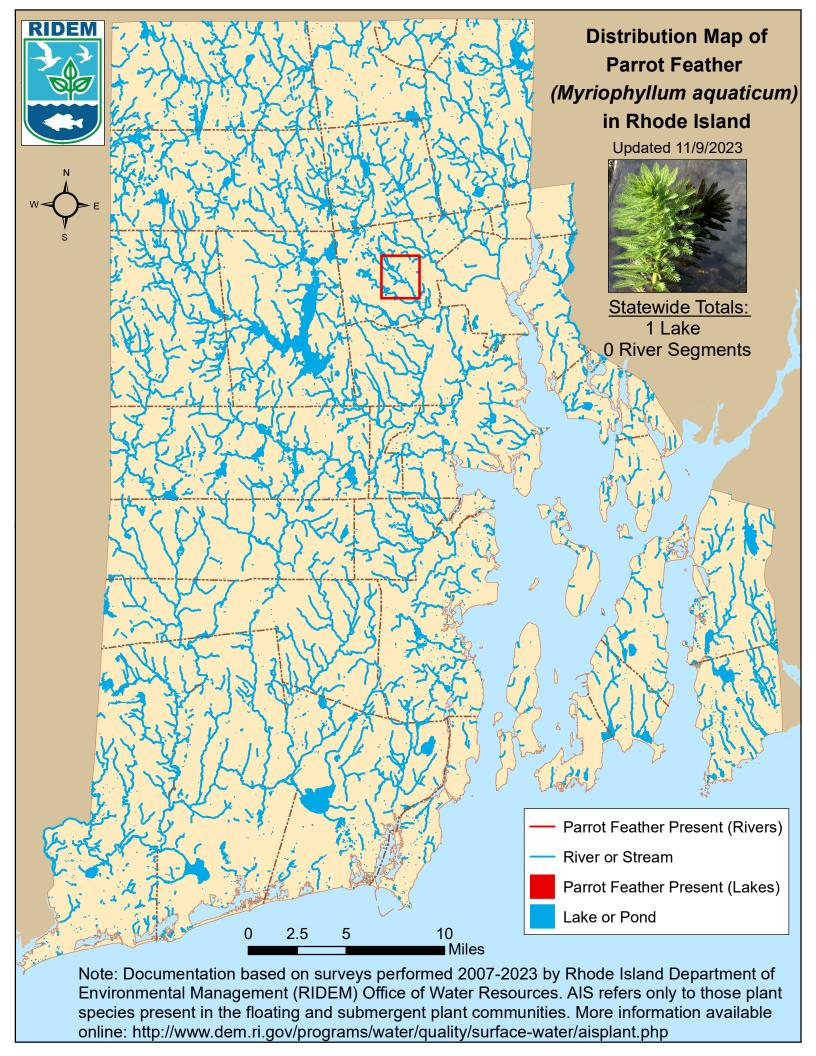
Town Waterbody Name	First documented Last	Surveyed
South Kingstown		
1 Indian Lake	8/9/2023	8/9/2023
Worden Pond	11/7/2023	11/7/2023
West Greenwich		
3 Mishnock Lake	9/27/2023	9/27/2023





Distribution of American lotus (Nelumbo lutea) in RI

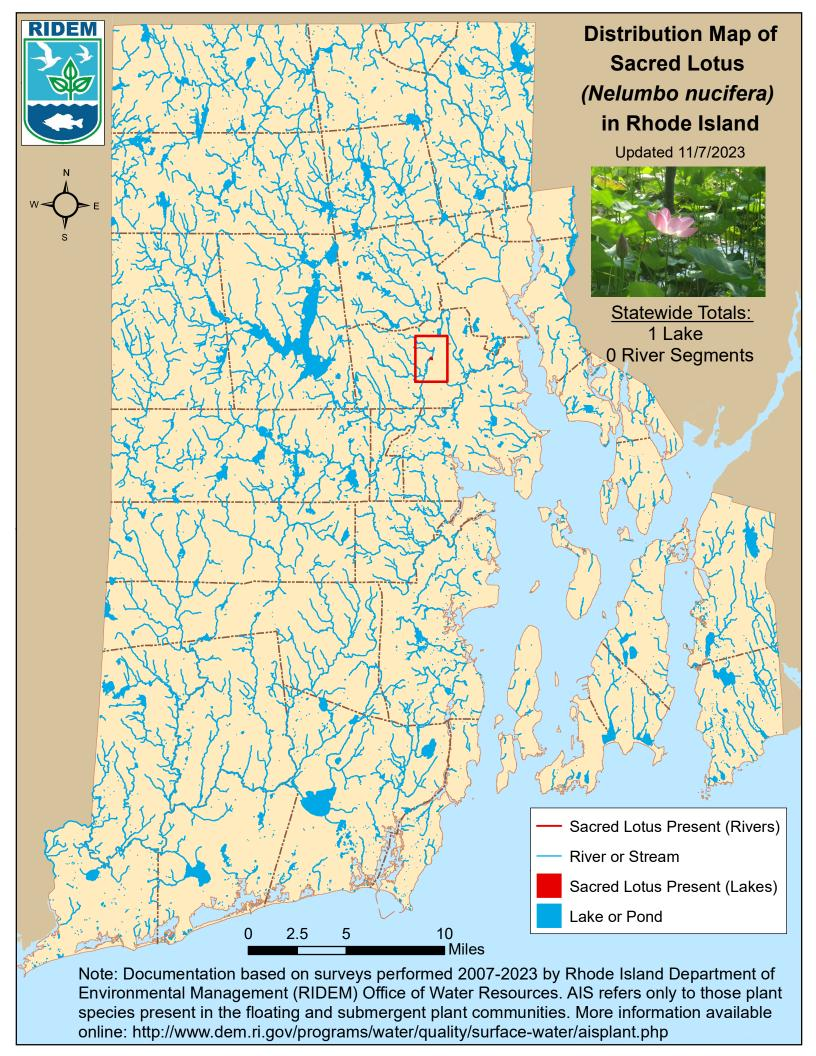
Town Waterbody Name	First documented	Last Surveyed
South Kingstown		
1 Indian Lake	7/24/2009	8/9/2023
Westerly		
2 Chapman Pond	8/10/2010	8/10/2022





Distribution of parrot feather (M. aquaticum) in RI

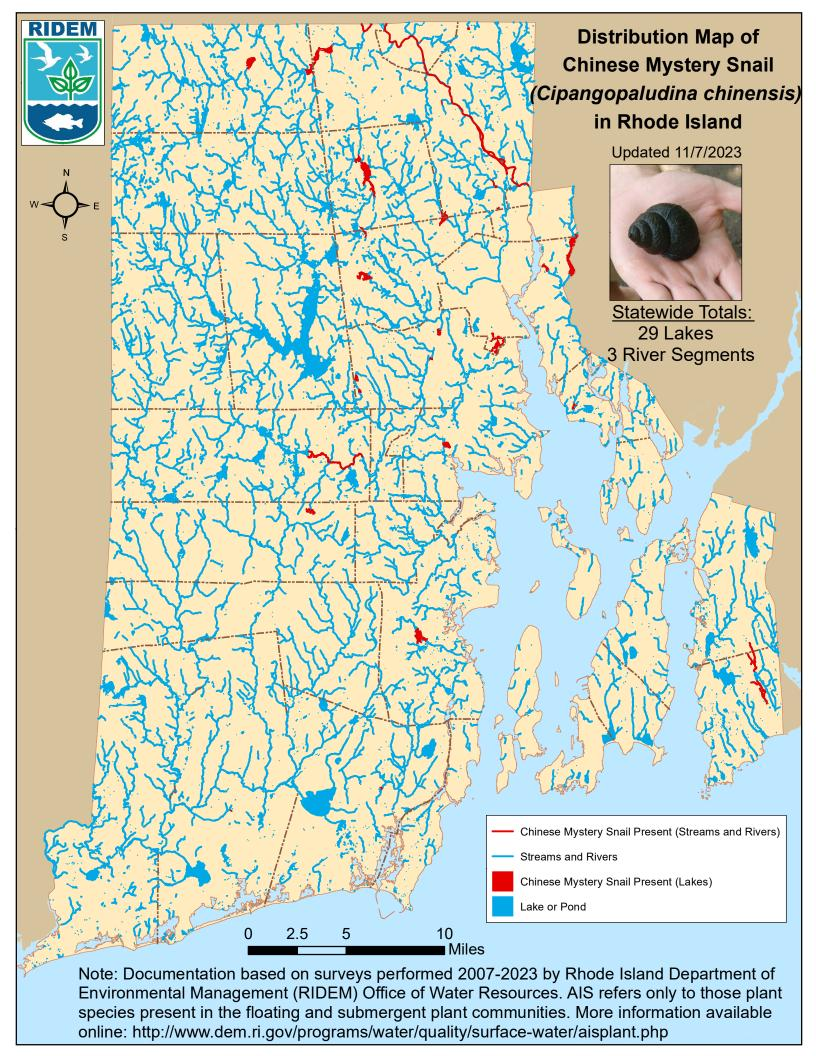
Town Waterbody Name	First documented	Last Surveyed
<u>Johnston</u>		MILL
Pocasset Pond (Johnson Mem Park Pond	d) 8/20/2009	6/26/2019





Distribution of sacred lotus (Nelumbo nucifera) in RI

Town Waterbody Name	First documented	Last Surveyed
Cranston		
1 Meshanticut Pond	7/27/2018	9/20/2023





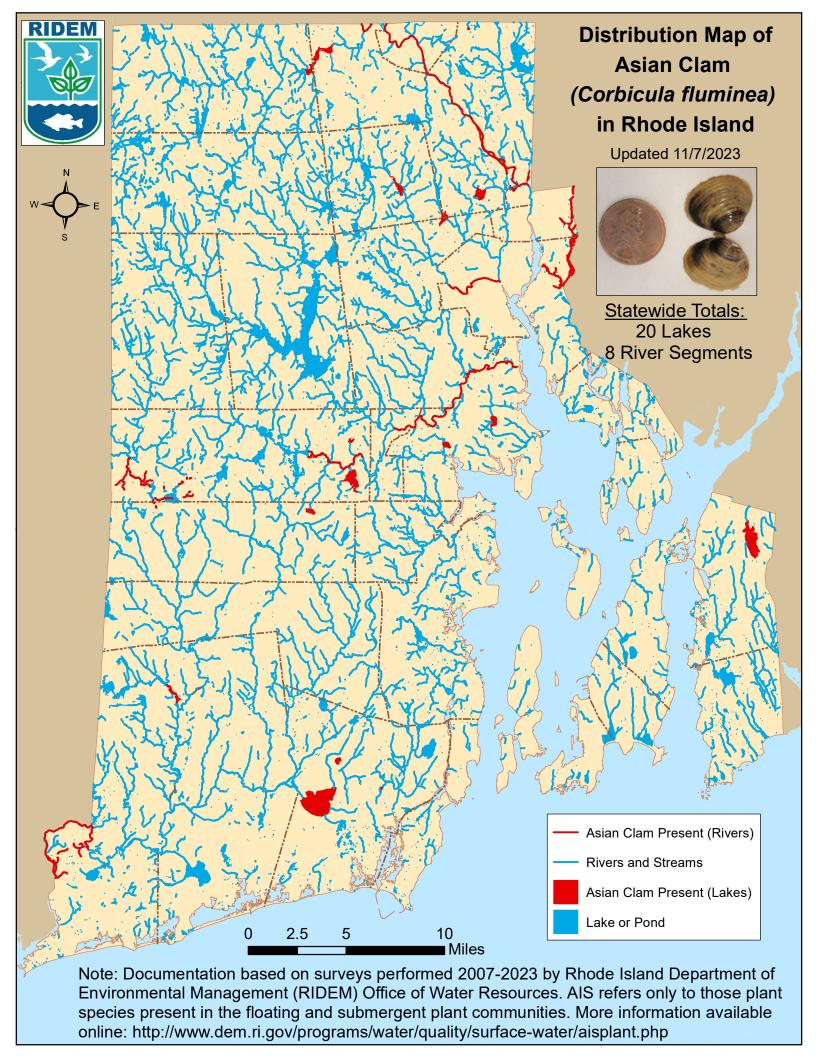
Distribution of mystery snail (C. chinensis) in RI

Town Waterbody Name RIVERS	First documented	Last Surveyed
Blackstone River (Seg A)	8/2/2017	6/20/2023
Cold (Cole) Brook & Tribs	8/14/2019	8/14/2019
Pawtuxet River (South Branch Seg A)	6/27/2018	6/27/2018
Barrington	0,21,2010	0,2,,,,,,
4		
Echo Lake	9/17/2020	9/17/2020
<u>Burrillville</u>		
5 Spring Lake (Herring Pond)	6/8/2018	8/24/2023
Charlestown	0/0/2016	0/24/2023
6-		
Saw Mill Pond	7/28/2020	7/28/2020
<u>Cranston</u>		
7	-1.)	0/40/0000
J.L. Curran Reservoir (Fiskeville Reservo	oir) 6/15/2010	8/19/2022
Meshanticut Pond	7/24/2019	9/20/2023
9 Randall Pond	7/19/2017	7/19/2017
Cumberland		
10 Carls Pond	9/29/2015	8/17/2023
11 Sylvn's Pond (Sylvn's Brook Pond) East Providence	10/4/2017	10/4/2017
12 Central Pond	6/17/2016	8/13/2020
13 Omega Pond	6/10/2021	7/5/2023
14 Turner Reservoir Johnston	6/16/2022	7/15/2023
15 Oak Swamp Reservoir	7/13/2009	9/27/2012
Pocasset Pond (Johnson Mem Park Pon	nd) 7/10/2014	6/26/2019



Distribution of mystery snail (C. chinensis) in RI

Town Waterbody Name	First documented	Last Surveyed
Lincoln		
17 Barney Pond	6/12/2019	7/26/2023
18 Butterfly Pond	7/25/2019	7/25/2019
19 Handy Pond (Upper Rochambeau Pon	d) 9/1/2020	9/1/2020
Spectacle Pond (Lincoln)	6/23/2022	7/14/2022
North Kingstown	0/20/2022	171-7/2022
21 Belleville Ponds North Providence	6/8/2016	7/20/2023
Wenscott Reservoir (Twin Rivers) North Smithfield	7/1/2014	8/3/2022
23 Slatersville Reservoir Providence	7/20/2017	8/23/2023
24 Roger Williams Park Ponds Smithfield	6/22/2023	7/21/2023
25 Hawkins Pond	6/23/2015	9/14/2018
26 Woonasquatucket Reservoir (Stump P South Kingstown	ond) 7/27/2016	7/31/2018
27 Peace Dale Reservoir Warwick	8/10/2017	8/10/2017
28 Gorton Pond West Greenwich	6/5/2015	8/22/2023
29 Mishnock Lake Woonsocket	9/17/2015	9/27/2023
Cass Pond	9/1/2020	9/1/2020
31 Sylvestre Pond	5/27/2015	7/13/2023





Distribution of Asian clam (C. fluminea) in RI

Town	Waterbody Name	First documented	Last Surveyed
RIVERS	111111111		
1—Bl	ackstone Ri <mark>ver (Seg A)</mark>	8/2/2017	6/20/2023
2—Pa	awcatuck Ri <mark>ver & Tribs (Seg E)</mark>	8/3/2020	9/8/2020
3—Pa	awtuxet River (Main Stem)	9/18/2015	9/9/2020
4—Pa	awtuxet River (South Branch Seg A)	7/30/2012	6/27/2018
5 Ro	paring Brook & Tribs	8/25/2016	8/25/2016
6 Te	en Mile River & Tribs (Seg A)	6/5/2019	8/1/2023
7 Te	en Mile River & Tribs (Seg B)	6/5/2019	6/30/2021
8 W Central I	oonasquatucket River (Seg D)	6/28/2019	6/28/2019
9—	-diis		1984
	alley Falls Pond	9/16/2022	9/16/2022
Coventry 10			
Tie	ogue Lake	9/5/2007	9/9/2020
11— U	oper Dam Pond	7/23/2010	8/28/2020
Cumberl	and		
12 Ca	arls Pond	6/21/2022	8/17/2023
13 Ha	appy Hollow Pond	8/18/2010	8/18/2010
14 C	entral Pond	6/9/2 <mark>010</mark>	8/13/2020
15 Oı	mega Pond	6/10/2021	7/5/2023
16 Tu	ırner Reservoir	8/12/2020	7/15/2023
Hopkinto	<u>on</u>		
17			



Distribution of Asian clam (C. fluminea) in RI

Town Waterbody Name	First documented	Last Surveyed
Locustville Pond	9/9/2020	9/14/2023
Lincoln		
Olney Pond	6/12/2019	8/3/2023
North Providence	0/12/2019	0/3/2023
19		
Wenscott Reservoir (Twin Rivers)	7/1/2014	8/3/2022
North Smithfield		
20 Slatersville Reservoir	8/23/2023	8/23/2023
Smithfield		
21 Coordinaille Dond	C/20/2040	6/28/2040
Georgiaville Pond South Kingstown	6/28/2019	6/28/2019
22		
Larkin Pond	8/21/2019	8/21/2019
Peace Dale Reservoir	7/12/2012	8/10/2017
Worden Pond	9/21/2007	10/2/2009
Tiverton		
25 Stafford Pond	9/9/2010	9/9/2010
Warwick	3/3/2010	3/3/2010
26		
Gorton Pond	6/5/2015	8/22/2023
27 Warwick Pond	7/2/2014	7/2/2014
West Greenwich		
28		
Mishnock Lake	7/30/2009	9/27/2023