

Proactive by Design

GEOTECHNICAL

ENVIRONMENTAL

ECOLOGICAL

WATER

CONSTRUCTION MANAGEMENT



MEMORANDUM

To: Joseph Martella, RIDEM

From: Dave Rusczyk, GZA

Cc: Kenneth Lento, Rhode Island Energy

Date: February 21, 2023

Re: Site Response Action Report

Period January 22, 2023 through February 4, 2023

Former Tidewater Facility Pawtucket, Rhode Island

RIDEM Case No. 95-022 / Site Remediation File No. SR-26-0934

SITE ACTIVITIES PERFORMED

- During the reporting period covered by this report, Site activities were associated with the following:
 - On-going work associated with relocation of the existing combined sewer outfall (CSO) by the Narragansett Bay Commission (NBC);
 - On-going installation of electrical equipment in the newly constructed control house by Rhode Island Energy (RI Energy); and
 - Continued stadium construction activities primarily on the south side of the stadium by Fortuitous Partners.
- Perimeter air monitoring was performed during this reporting period with 4 electrically powered air monitoring stations located around the work activities with the potential to disturb impacted Site materials which were limited to NBC's work area. These stations measured and recorded respirable dust and total volatile organic compounds (TVOC) concentrations continuously 24 hours per day/7 days per week except during the period of January 26, 2023 to February 2, 2023. During this 8-day period, the electrical power to the air monitoring system central control system was disconnected and the control system was not recording/logging TVOC and dust concentrations. In addition, the air monitoring data between January 22, and January 25, 2023 was lost when the electrical power to the control system was disconnected. Air monitoring for TVOCs and respirable dust was performed during this period with hand-held portable equipment and elevated readings above the work zone action levels were not detected during this period. As indicated in the attached weekly perimeter air monitoring graphs, no exceedances of the total volatile organic compound (0.5 ppmv) and respirable dust (150 μg/m³) perimeter threshold levels were observed during the rest of the monitoring period.



 GZA collected ambient air samples from upwind and downwind locations on January 26 and 31, 2023 for laboratory analysis for benzene, toluene, ethylbenzene, xylenes, and naphthalene. The analytical results indicated there were no exceedances of the project action levels. The analytical results were posted to the project website and the bulletin boards at the ends of Tidewater Street and Bowles Court and are also attached to this report.

ANTICIPATED SITE ACTIVITIES TO BE PERFORMED WITHIN NEXT 2 WEEKS

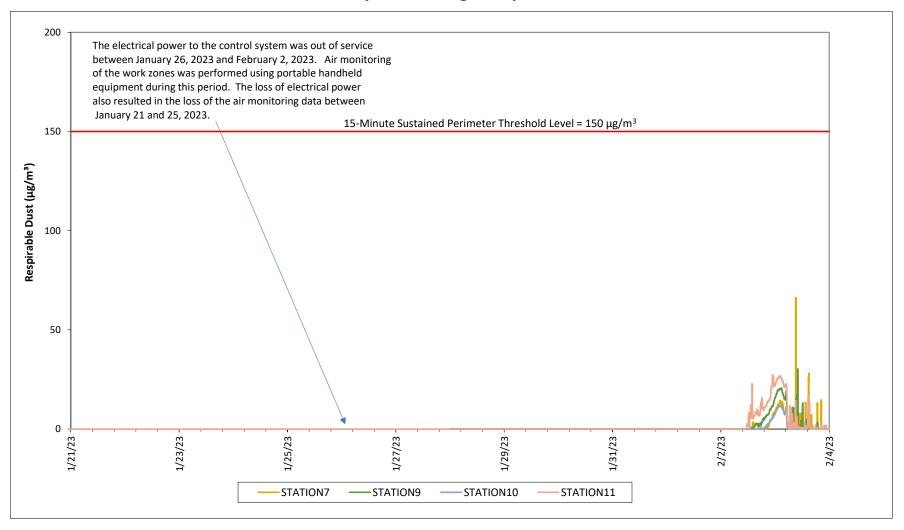
- On-going CSO relocation work by NBC's contractor.
- On-going installation of electrical equipment within the new control house building by RI Energy.
- On-going stadium construction activities by Fortuitous Partners.

Please contact Kenneth Lento at 401-784-4250 if you have any questions or comments.

Attachments:

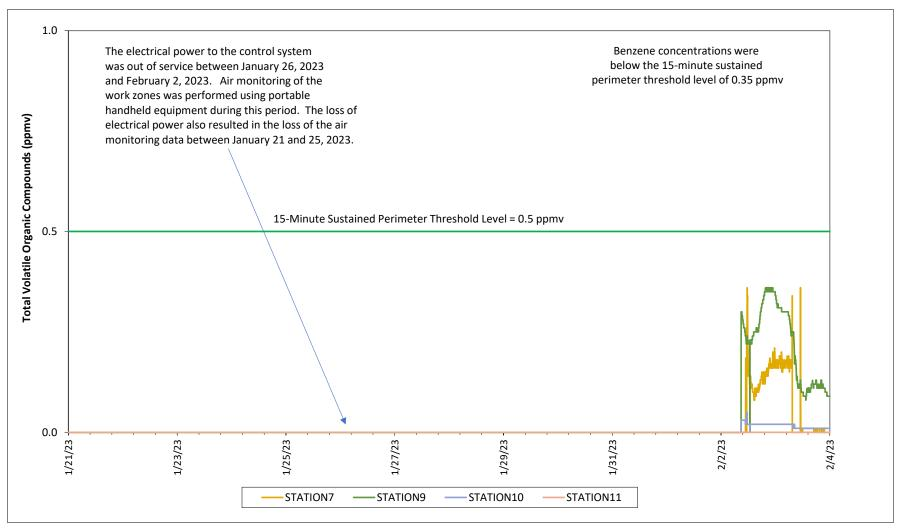
Weekly Perimeter Air Monitoring Results Air Monitoring Station Locations Weekly Ambient Air Sampling Results

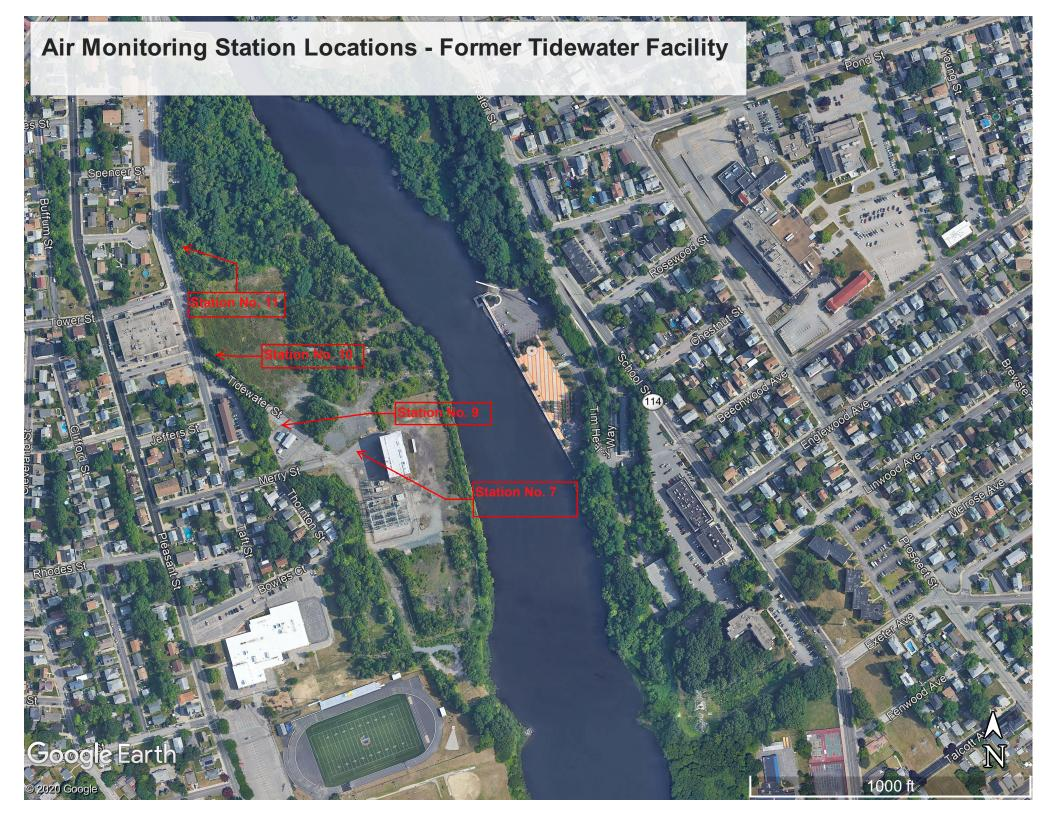
Prepared for the Businesses and Residents Located Near the Former Tidewater Facility Air Quality Monitoring - Respirable Dust



Prepared for the Businesses and Residents Located Near the Former Tidewater Facility

Air Quality Monitoring - Total Volatile Organic Compounds





Sample Date	Compounds						
	Benzene	Toluene	Ethylbenzene	Total Xylenes	Naphthalene		
			(ppb v/v)	·			
12-3-20 UP STREAM	0.13	0.22	0.079	0.054	< 0.5		
12-3-20 DOWN STREAM	0.13	0.2	0.073	0.05	< 0.5		
12-10-20 UP STREAM	0.25	0.23	< 0.2	0.14	< 0.5		
12-10-20 DOWN STREAM	0.17	0.2	< 0.2	< 0.7	< 0.5		
12-16-20 UP STREAM	0.19	0.2	0.083	0.12	< 0.5		
12-16-20 DOWN STREAM	0.13	0.16	0.078	0.094	< 0.5		
12-23-20 UP STREAM	0.15	0.16	< 0.2	0.1	< 0.5		
12-23-20 DOWN STREAM	0.13	0.11	< 0.2	< 0.7	< 0.5		
12-30-20 UP STREAM	0.21	0.22	< 0.2	< 0.7	< 0.5		
12-30-20 DOWN STREAM	0.089	< 0.2	< 0.2	< 0.7	< 0.5		
1/7/21 UP STREAM	0.29	1.5	0.22	2.1	< 0.5		
1/7/21 DOWN STREAM	0.16	0.27	0.086	0.42	< 0.5		
1/14/21 UP STREAM	0.43	0.44	< 0.2	0.23	< 0.5		
1/14/21 DOWN STREAM	0.4	0.52	0.076	0.3	< 0.5		
1-21-21 UPSTREAM	0.15	0.28	0.1	< 0.7	0.24		
1-21-21 DOWNSTREAM	0.18	0.23	0.11	0.1	< 0.5		
1-28-21 UPSTREAM	0.21	0.19	< 0.2	< 0.7	< 0.5		
1-28-21 DOWNSTREAM	0.21	0.17	< 0.2	< 0.7	< 0.5		
2-4-21 UPSTREAM	0.2	1.1	0.23	1.4	0.18		
2-4-21 DOWNSTREAM	0.23	0.29	0.26	0.29	< 1.1		
2-11-21 UPSTREAM	0.19	0.12	< 0.2	< 0.7	< 0.5		
2-11-21 DOWNSTREAM	0.17	< 0.2	< 0.2	< 0.7	< 0.5		
2-18-21 UPSTREAM	0.46	2.8	0.11	0.25	< 0.5		
2-18-21 DOWNSTREAM	0.31	0.42	0.13	0.45	< 0.5		
2-25-21 UPSTREAM	< 0.2	0.16	< 0.2	0.16	< 0.5		
2-25-21 DOWNSTREAM	0.13	< 0.2	0.081	0.3	< 0.5		
3-4-21 UPSTREAM	0.2	0.21	< 0.2	0.18	0.27		
3-4-21 DOWNSTREAM	0.15	0.12	< 0.2	0.16	< 0.5		
3-11-21 UPSTREAM	0.18	0.17	< 0.2	0.23	0.3		
3-11-21 DOWNSTREAM	0.18	0.22	0.23	1.0	< 0.5		
3-18-21 DOWNSTREAM	0.44	1.6	0.19	0.67	< 0.5		
3-25-21 UPSTREAM	0.17	0.32	0.85	4.1	0.53		
3-25-21 DOWNSTREAM	0.33	0.67	0.16	0.57	0.27		
4-1-21 UPSTREAM	0.22	0.17	< 0.2	< 0.7	< 0.5		
4-1-21 DOWNSTREAM	0.12	0.11	< 0.2	< 0.7	< 0.5		
4-8-21 UPSTREAM	0.096	0.12	1.5	8.0	< 0.5		
4-8-21 DOWNSTREAM	0.086	0.14	0.086	0.38	0.19		
4-15-21 UPSTREAM	0.85	0.57	0.1	0.44	< 0.5		
4-15-21 DOWNSTREAM	0.11	0.11	0.26	1.20	< 0.5		
4-22-21 UPSTREAM	0.11	< 0.2	< 0.2	< 0.7	< 0.5		
4-22-21 DOWNSTREAM	0.11	0.16	< 0.2	< 0.7	< 0.5		
4-29-21 UPSTREAM	0.14	0.34	0.11	0.32	0.26		
4-29-21 DOWNSTREAM	0.19	0.39	0.11	0.37	0.27		
5-6-21 UPSTREAM	0.086	0.15	< 0.2	< 0.7	0.38		
5-6-21 DOWNSTREAM	1.0	8.4	0.21	0.69	< 0.5		
5-13-21 UPSTREAM	< 0.2	0.36	< 012	0.19	0.34		
5-13-21 DOWNSTREAM	0.12	< 0.2	< 0.2	< 0.7	< 0.5		
5-20-2021 UPSTREAM	0.38	2.5	< 0.2	< 0.7	< 0.5		
5-20-2021 DOWNSTREAM	0.16	0.56	0.3	1.40	< 0.5		
Project Action Levels	6.2	80	230	23	20		
.,		-					

Sample Date	Compounds						
	Benzene	Toluene	Ethylbenzene	Total Xylenes	Naphthalene		
	(ppb v/v)						
5-27-21 UPSTREAM	0.095	0.12	0.45	2.10	0.4		
5-27-21 DOWNSTREAM	0.075	0.094	< 0.2	< 0.7	< 0.5		
6-3-21 UPSTREAM	< 0.2	0.16	< 0.2	< 0.7	< 0.5		
6-3-21 DOWNSTREAM	0.075	0.11	< 0.2	< 0.7	< 0.5		
6-10-21 UPSTREAM	< 0.2	< 0.2	< 0.2	< 0.7	< 0.5		
6-10-21 DOWNSTREAM	< 0.2	< 0.2	< 0.2	< 0.7	< 0.5		
6-17-21 UPSTREAM	0.64	0.6	0.48	0.66	0.64		
6-17-21 DOWNSTREAM	0.12	0.12	0.16	< 0.7	< 0.5		
6-24-21 UPSTREAM	< 0.2	0.17	< 0.2	< 0.7	< 0.5		
6-24-21 DOWNSTREAM 7-1-21 UPSTREAM	< 0.2	0.45	0.19	0.82	< 0.5		
	1.10	7.9 0.74	0.12	0.39 0.29	< 0.7		
7-1-21 DOWNSTREAM	0.13	0.74	< 0.2		< 0.7		
7-8-21 UPSTREAM	< 0.2 < 0.2	< 0.2	< 0.2	0.38 < 0.7	0.29		
7-8-21 DOWNSTREAM 7-15-21 UPSTREAM	0.10	0.28	< 0.2	0.32	< 0.5 < 0.5		
	0.10	0.28	< 0.2	1.5	< 0.5		
7-15-21 DOWNSTREAM 7-22-21 UPSTREAM	0.14	0.37	0.31 < 0.2	< 0.7			
	0.27	0.33		< 0.7	< 0.5		
7-22-21 DOWNSTREAM 7-29-21 UPSTREAM	0.30	0.33	< 0.2 0.1	0.56	< 0.5 0.19		
	0.099	0.26	< 0.2	< 0.7	< 0.5		
7-29-21 DOWNSTREAM 8-5-21 UPSTREAM	0.099	1.2	< 0.2	0.17	< 0.5		
8-5-21 OPSTREAM 8-5-21 DOWNSTREAM	0.70	0.53	< 0.25	< 0.88	< 0.63		
8-12-21 UPSTREAM	0.310	0.53	< 0.25	< 0.88	0.63		
8-12-21 DOWNSTREAM	1.2	0.18	< 0.2	0.31	< 0.5		
8-19-21 UPSTREAM	0.66	6.2	1.2	3.50	< 1.6		
	0.86	0.24	< 0.2	0.11	< 0.5		
8-19-21 DOWNSTREAM 8-26-21 UPSTREAM	0.21	0.24	0.22	0.11	0.18		
8-26-21 DOWNSTREAM	0.34	0.63	0.24	0.90	0.18		
9-1-21 UPSTREAM	0.17	0.34	< 0.2	< 0.7	< 0.5		
9-1-21 DOWNSTREAM	0.17	0.35	< 0.2	0.19	< 0.5		
9-9-21 UPSTREAM	0.18	0.33	< 0.2	0.19	< 0.5		
9-9-21 DOWNSTREAM	< 0.2	0.89	< 0.2	< 0.7	0.42		
9-16-21 UPSTREAM	0.14	0.89	0.11	0.31	0.42		
9-16-21 DOWNSTREAM	0.14	0.26	< 0.2	0.31	< 0.5		
9-23-21 UPSTREAM	< 0.2	0.12	< 0.2	< 0.7	< 0.5		
9-23-21 DOWNSTREAM	< 0.2	0.12	< 0.2	< 0.7	< 0.5		
9-30-21 UPSTREAM	0.17	0.12	0.23	0.66	< 0.51		
9-30-21 DOWNSTREAM	0.086	0.37	< 0.2	< 0.7	< 0.5		
10-7-21 UPSTREAM	0.24	0.55	0.14	0.41	< 0.5		
10-7-21 DOWNSTREAM	< 0.2	0.42	0.14	0.41	< 0.5		
10-14-21 UPSTREAM	0.19	0.42	< 0.2	< 0.7	< 0.5		
10-14-21 DOWNSTREAM	0.34	0.89	0.23	0.75	< 0.5		
10-22-21 UPWIND	0.14	0.32	< 0.2	< 0.7	< 0.5		
10-22-21 DOWNWIND	0.14	0.32	< 0.2	0.43	< 0.5		
10-22-21 DOWNWIND	0.13	0.14	0.46	0.43	< 0.5		
10-28-21 DOWNWIND	0.18	0.43	< 0.2	< 0.70	< 0.5		
11-4-2021 UPWIND	0.20	0.43	< 0.2	< 0.70	< 0.5		
11-4-2021 DOWNWIND	0.14	0.23	< 0.2	< 0.7	< 0.5		
11-11-21 UPWIND	0.23	0.45	0.17	0.51	0.35		
11-11-21 DOWNWIND	0.23	0.43	0.17	0.56	< 0.5		
11-11-21 DOWNWIND	0.14	0.29	< 0.2	< 0.7	< 0.5		
11-18-2021 UPWIND	0.29	0.54	0.32	0.26	2.4		
11-23-21 DOWNWIND	0.13	0.24	< 0.2	0.33	< 0.5		
11-23-21 UPWIND	0.13	1.0	< 0.2	0.30	0.23		
12-02-21 DOWNWIND	0.28	0.82	0.22	1.0	0.95		
12-02-21 DOWNWIND	0.36	0.67	< 0.2	0.42	< 0.5		
12-9-21 DOWNWIND	0.17	0.07	< 0.2	< 0.7	< 0.5		
12-9-21 UPWIND	0.17	0.39	0.13	0.43	< 0.5		
Project Action Levels	6.2	80	230	23	20		
	5.2	55		29	20		

Sample Date	Compounds						
	Benzene	Toluene	Ethylbenzene	Total Xylenes	Naphthale		
		(ppb v/v)					
12-16-21 DOWNWIND	0.15	0.21	< 0.2	0.38	0.89		
12-16-21 UPWIND	0.13	0.16	< 0.2	< 0.7	< 0.5		
12-22-21 DOWNWIND	0.27	0.39	< 0.2	< 0.7	< 0.5		
12-22-21 UPWIND	0.29	0.47	0.12	< 0.5	< 0.5		
12-29-21 UPWIND	0.19	0.28	< 0.2	< 0.7	< 0.5		
12-29-21 DOWNWIND	0.26	0.53	0.19	1.0	< 0.5		
01-05-2022 UPWIND	0.28	0.38	0.14	0.38	0.2		
01-05-2022 DOWNWIND	0.40	1.10	0.16	0.5	0.71		
1-13-22 UPWIND	0.49	0.91	0.15	0.59	< 0.5		
1-13-22 DOWNWIND	0.83	1.40	0.19	0.79	< 0.5		
1-20-22 DOWNWIND	0.18	0.32	0.11	0.34	0.17		
1-20-22 UPWIND	0.14	1.40	< 0.2	< 0.7	<0.5		
UPWIND 012722	0.24	0.26	< 0.2	< 0.7	< 0.5		
DOWNWIND 012722	0.30	1.0	< 0.2	0.4	< 0.5		
2/3/22 UPWIND	0.27	0.50	0.1	0.28	< 0.5		
2/3/22 DOWNWIND	0.30	0.49	0.12	0.46	0.22		
2-10-22 UPWIND	0.17	0.27	< 0.2	< 0.7	< 0.5		
2-10-22 DOWNWIND	0.19	0.22	< 0.2	< 0.7	< 0.5		
2-17-22 UPWIND	< 0.2	0.11	< 0.2	< 0.7	< 0.5		
2-17-22 DOWNWIND	0.18	0.66	0.26	1.5	1.1		
2-24-22 UPWIND	< 0.2	0.11	< 0.2	< 0.7	0.17		
2-24-22 DOWNWIND	< 0.2	< 0.2	< 0.2	< 0.7	< 0.5		
3-03-22 UPWIND	0.11	< 0.2	< 0.2	< 0.7	< 0.5		
3-03-22 DOWNWIND	0.14	< 0.2	< 0.2	< 0.7	< 0.5		
3-10-22 UPWIND	0.14	0.31	0.13	0.4	0.26		
3-10-22 DOWNWIND	0.14	0.18	< 0.2	< 0.7	< 0.5		
3-17-22 UPWIND	0.22	0.61	0.14	0.49	< 0.5		
	0.22	0.25	< 0.2	0.49	< 0.5		
3-17-22 DOWNWIND 3-24-22 UPWIND	0.19	< 0.3	< 0.3	< 1.1	< 0.75		
			< 0.2	< 0.7	< 0.75		
3-24-22 DOWNWIND	< 0.2	< 0.2			-		
3-31-22 UPWIND	0.14	0.22	< 0.2	< 0.7	< 0.5		
3-31-22 DOWNWIND	0.17	0.37	0.12	0.40	< 0.5		
4-7-22 UPWIND	0.11	0.16	< 0.2	< 0.7	< 0.5		
4-7-22 DOWNWIND	0.15	0.24	< 0.2	< 0.7	< 0.5		
4-15-22 UPWIND	0.13	0.29	< 0.2	0.095	< 0.5		
4-15-22 DOWNWIND	0.095	0.19	0.1	< 0.7	< 0.5		
4-20-22 UPWIND	0.19	0.22	0.13	0.42	< 0.5		
4-20-22 DOWNWIND	0.13	0.14	< 0.2	< 0.7	0.18		
4-26-22 UPWIND	< 0.2	< 0.2	< 0.2	< 0.7	< 0.5		
4-26-22 DOWNWIND	0.22	0.13	< 0.2	< 0.7	< 0.5		
5-4-22 UPWIND	0.11	0.22	< 0.5	< 0.7	< 0.5		
5-4-22 DOWNWIND	0.11	0.24	< 0.5	< 0.7	< 0.5		
5-12-22 UPWIND	< 0.2	0.11	< 0.2	< 0.7	< 0.5		
5-12-22 DOWNWIND	< 0.21	0.10	< 0.21	< 0.75	< 0.54		
5-19-22 UPWIND	0.13	0.63	< 0.2	< 0.7	0.18		
5-19-22 DOWNWIND	0.15	0.30	< 0.2	< 0.7	< 0.5		
5-26-22 UPWIND	0.14	0.14	< 0.2	< 0.7	< 0.5		
5-26-22 DOWNWIND	< 0.2	0.12	< 0.2	< 0.7	< 0.5		
6/2/22 DOWNWIND	0.074	0.17	< 0.2	< 0.7	0.26		
6/2/22 UPWIND	< 0.2	0.14	< 0.2	< 0.7	< 0.5		
6-10-22 UPWIND	0.17	0.31	< 0.2	< 0.7	< 0.5		
6-10-22 DOWNWIND	0.25	0.61	< 0.2	< 0.7	< 0.5		
6-16-22 UPWIND	0.43	1.20	< 0.2	< 0.7	< 0.5		
6-16-22 DOWNWIND	< 0.2	0.13	< 0.2	< 0.7	< 0.5		
6-23-22 UPSTREAM	< 0.2	< 0.2	< 0.2	< 0.7	0.19		
6-23-22 DOWNSTREAM	0.16	0.72	< 0.2	0.31	< 0.5		
6-30-22 UPWIND	< 0.2	0.17	< 0.2	< 0.7	0.2		
	0.12	0.17	< 0.2	< 0.7	< 0.5		
6-30-22 DOWNWIND					_		
7-7-22 UPWIND	0.077	0.29	< 0.2	< 0.7	< 0.5		
7-7-22 DOWNWIND	0.20	0.87	< 0.2	0.21	< 0.5		
Project Action Levels	6.2	80	230	23	20		

Sample Date	Compounds					
	Benzene	Toluene	Ethylbenzene	Total Xylenes	Naphthale	
			(ppb v/v)			
7-14-22 UPWIND	< 0.2	0.35	< 0.2	< 0.7	< 0.5	
7-14-22 DOWNWIND	0.10	0.22	< 0.2	< 0.7	< 0.5	
7-21-22 UPWIND	0.14	0.21	< 0.2	< 0.7	0.33	
7-21-22 DOWNWIND	1.0	2.5	0.48	1.9	< 0.3	
7-28-22 UPWIND	0.087	0.15	< 0.2	< 0.7	< 0.5	
7-28-22 DOWNWIND	0.13	0.23	< 0.2	< 0.7	< 0.5	
8-4-22 UPWIND	0.13	0.31	< 0.2	< 0.7	< 0.5	
8-4-22 DOWNWIND	0.17	0.26	0.13	< 0.7	0.3	
8-11-22 UPWIND	0.22	0.33	0.10	0.34	< 0.5	
8-11-22 DOWNWIND	0.37	0.30	0.11	0.17	< 0.5	
8-19-22 UPWIND	< 0.20	0.22	< 0.20	0.36	< 0.5	
8-19-22 DOWNWIND	0.11	0.45	< 0.20	0.29	< 0.5	
8-25-22 Downwind	0.09	0.44	< 0.2	< 0.7	< 0.5	
8-25-22 Upwind	0.29	0.47	< 0.2	< 0.7	< 0.5	
9-2-22 Upwind	< 0.2	0.15	< 0.2	< 0.7	< 0.5	
9-2-22 Downwind	0.35	0.34	< 0.2	< 0.7	< 0.5	
9-8-22 Upwind	0.092	0.21	< 0.2	< 0.7	< 0.5	
9-8-22 Downwind	1.20	0.44	< 0.2	< 0.7	< 0.5	
9-15-22 Upwind	< 0.2	0.15	< 0.2	< 0.7	< 0.5	
9-15-22 Downwind	7.1	2.9	2.3	2.0	4.6	
9-22-22 Upwind	0.32	0.34	< 0.29	0.4	< 0.73	
		0.34	< 0.29	0.4	< 0.73	
9-22-22 Downwind	0.18				-	
9/29/22 Downwind	0.13	0.22	0.11	< 0.7	0.33	
9/29/22 Upwind	< 0.2	0.14	< 0.2	< 0.7	< 0.5	
10-6-22 Downwind	0.1	< 0.2	< 0.2	< 0.7	< 0.5	
10-6-22 Upwind	< 0.2	< 0.2	< 0.2	< 0.7	< 0.5	
10-13-22 Upwind	0.068	0.12	< 0.2	< 0.7	< 0.5	
10-13-22 Downwind	0.6	0.17	0.052	< 0.7	< 0.5	
10/20/22 Upwind	0.14	0.16	< 0.2	< 0.7	< 0.5	
10/20/22 Downwind	0.21	0.28	< 0.2	0.16	< 0.5	
10-27-22 Upwind	0.18	0.39	0.12	0.38	< 0.5	
10-27-22 Downwind	1.0	0.64	0.19	0.88	0.62	
11/3/22 UP	0.31	1.40	0.083	0.37	< 0.5	
11/3/22 DOWN	0.38	1.20	0.11	0.82	< 0.5	
11/10/22 Upwind	0.091	0.18	0.074	0.17	< 0.5	
11/10/22 Downwind	0.085	0.16	0.055	0.061	< 0.5	
11/17/22 Upwind	0.14	0.23	< 0.2	< 0.7	< 0.5	
11/17/22 Downwind	0.14	0.35	0.057	0.230	< 0.5	
11/23/22 Upwind	0.22	0.77	0.066	0.240	< 0.5	
11/23/22 Downwind	0.21	0.50	0.062	0.210	< 0.5	
12/1/22 Upwind	0.12	0.12	< 0.2	0.11	< 0.5	
12/1/22 Downwind	0.15	0.56	0.070	0.38	< 0.5	
12/8/22 Upwind	0.15	0.17	< 0.2	0.250	< 0.5	
12/8/22 Downwind	0.25	0.26	0.11	0.35	< 0.5	
12/15/22 Upwind	0.19	0.24	< 0.2	0.20	< 0.5	
12/15/22 Downwind	0.21	0.24	0.068	0.26	< 0.5	
12/22/22 Upwind	0.37	0.40	0.10	0.38	< 0.5	
12/22/22 Downwind	0.65	0.86	0.18	0.68	< 0.5	
12/29/22-Upwind	0.42	0.57	0.11	0.40	< 0.5	
12/29/22-Downwind	0.38	0.68	0.16	0.49	< 0.5	
1/5/23-Upwind	0.15	0.15	< 0.2	< 0.7	< 0.5	
1/5/23-Downwind	0.33	4.20	0.20	0.76	< 0.5	
1/12/23-Upwind	0.28	0.28	0.087	0.20	< 0.5	
1/12/23-Downwind	0.26	0.33	0.091	0.24	< 0.5	
1/19/23-Upwind	0.29	0.33	0.056	0.22	< 0.5	
	_					
1/19/23-Downwind	0.53	0.53	0.10	0.37	< 0.5	
1/26/23-Upwind	0.15	0.48	0.24	1.20	< 0.5	
1/26/23-Downwind	0.19	0.35	0.056	0.27	< 0.5	
1/31/23-Upwind	0.26	0.91	0.21	0.60	< 0.5	
1/31/23-Downwind	0.35	0.51	0.13	0.35	0.35	
Project Action Levels	6.2	80	230	23	20	

Notes

- 1. The Project Action Levels are consistent with the Air Quality Monitoring Plan developed for the Site.
- 2. Air samples are collected in stainless steel summa canisters over an approximately 8-hour period.
- 3. Air samples are analyzed by EuroFins TestAmerica of Burlington, VT.
- 4. Results and action levels are listed in parts per billion volume/volume (ppb v/v).
- 5. An upstream ambient air sample was not collected on March 18, 2021 due to a problem with the sampling equipment.
- 6. A bold and gray shaded value exceeds the Project Action Levels. The 9/15/2022 Downwind sample was collected directly downwind
- of NBC's active work area. Volatile organic compound concentrations at the perimeter limit were below the project action levels.