

eoEnvironmental, Inc.							
•		Date: 5/16/2022 Job No. 03.0033554.04					
	3	Attention: Mr. Joseph Martella					
1.4140 (lax) 401.751.001.							
Rhode Island Department of	Environmental Management	Re: Liquefaction Facility	Project				
		STRAP Perimeter Air Quality Monitoring (AQM)					
		121 Terminal Road/ 642 Allens Avenue					
235 Promenade Street							
	908	Site Remediation Fi					
e sending you: Shop Drawings	X Attached	Change Order	Samples				
Copy of Letter	Prints	Plans	Specifications				
Under Separate Cover, t	he following Items:	via:					
ainnad							
X Via Email	Courier	Regular Mail	Hand Delivered/Picked Up				
iption							
,							
		022, 05/13/2022, and 05/14	/2022)				
•							
· · ·	AQIVI Station & Graph						
· -							
	lley Street, Suite 300 ence, Rhode Island 02909 1.4140 (fax) 401.751.861 Rhode Island Department of Office of Land Revitalization Management 235 Promenade Street Providence, Rhode Island 02 e sending you: Shop Drawings Copy of Letter Under Separate Cover, t ipped: Via Email iption Iality Monitoring (AQM) Result	lley Street, Suite 300 ence, Rhode Island 02909 1.4140 (fax) 401.751.8613 Rhode Island Department of Environmental Management Office of Land Revitalization and Sustainable Materials Management 235 Promenade Street Providence, Rhode Island 02908 e sending you: Shop Drawings X Attached Copy of Letter Prints Under Separate Cover, the following Items: under Separate Cover, the following Items: ipped: Via Email Courier iption Iality Monitoring (AQM) Results – of 05/09/2022 (05/09/2022, 05/10/2022, 05/11/2022, 05/12/22 AQM Station 1 Graph AQM Station 4 Graph AQM Station 2 Graph AQM Station 5 Graph AQM Station 3 Graph AQM Station 6 Graph	Illey Street, Suite 300 ence, Rhode Island 02909 1.4140 (fax) 401.751.8613 Rhode Island Department of Environmental Management Office of Land Revitalization and Sustainable Materials Management 235 Promenade Street Providence, Rhode Island 02908 Site Remediation Fi e sending you: Shop Drawings X Attached Change Order Orgy of Letter Prints Plans Under Separate Cover, the following Items: via: sipped: Via Email Via Email Courier Regular Mail ippod: Of 05/09/2022, 05/10/2022, 05/11/2022, 05/12/2022, 05/13/2022, and 05/14, AQM Station 1 Graph AQM Station 5 Graph AQM Station 3 Graph AQM Station 6 Graph AQM Station 6 Graph				

THESE ARE TRANSMITTED as Checked Below:

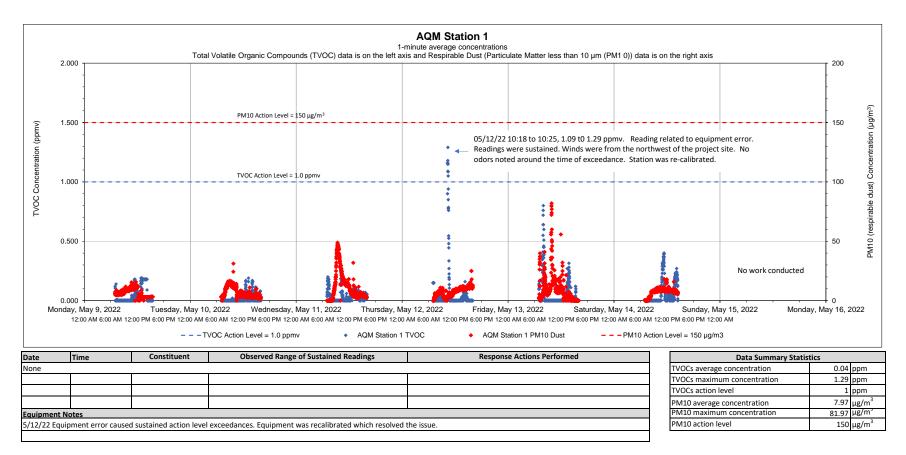
	For Approval		Approved as Submitted	Resubmit Copies for Approval
Х	For Your Use		Approved as Noted	Submit Copies for Distribution
	As Requested		Returned for Corrections	Return Corrected Prints
	For Review and Comment			PRINTS RETURNED AFTER LOAN TO US
	FOR BIDS DUE:			

Comments:

Сору То:	Amy Willoughby - National Grid LNG LLC	Signed:	Sara Haupt, P.E.
	William Howard - National Grid LNG LLC		Project Manager
	Drew Shelby – National Grid LNG LLC		
	Nikki Shattuck – National Grid LNG LLC		

Liquefaction Facility Project -STRAP Perimeter Air Quality Monitoring (AQM)

121 Terminal Road / 642 Allens Avenue, Providence, Rhode Island

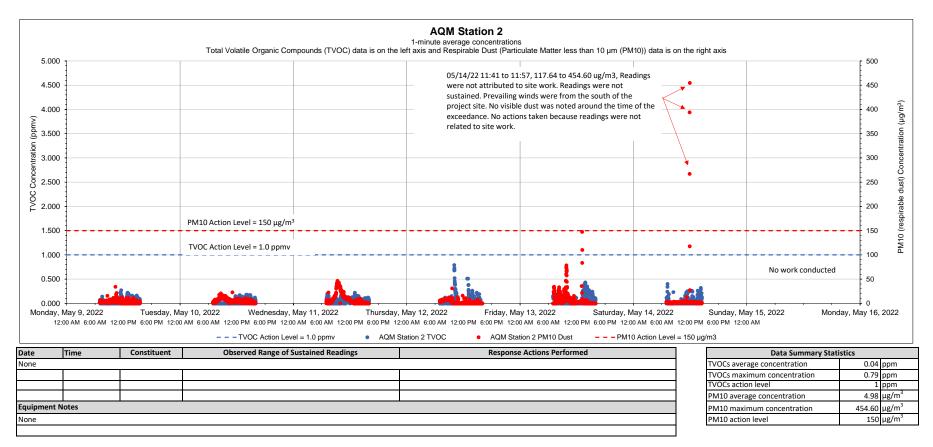


Notes:

1) Transient readings were conducted over a one minute time period. A reading is sustained if it is held for over a five minute time period.

2) The location of each AQM Station is presented on the attached summary figure.

Liquefaction Facility Project -STRAP Perimeter Air Quality Monitoring (AQM) 121 Terminal Road / 642 Allens Avenue, Providence, Rhode Island



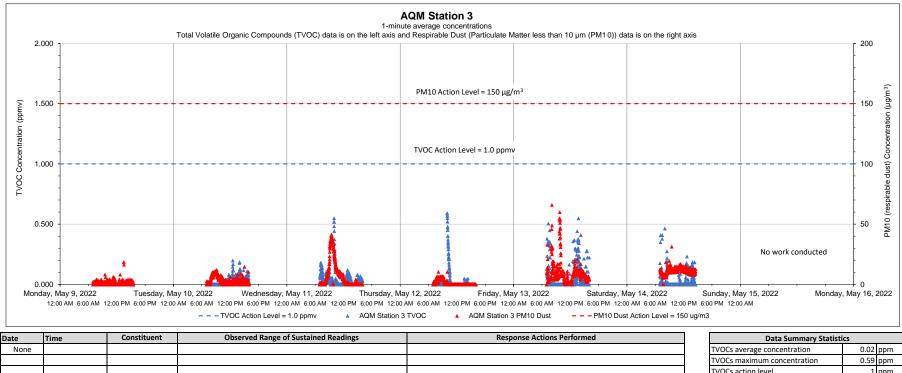
Notes:

1) Transient readings were conducted over a one minute time period. A reading is sustained if it is held for over a five minute time period.

2) The location of each AQM Station is presented on the attached summary figure.

Liquefaction Facility Project -STRAP Perimeter Air Quality Monitoring (AQM)

121 Terminal Road / 642 Allens Avenue, Providence, Rhode Island



 TVOCs action level
 1 ppm

 PM10 average concentration
 5.18 µg/m³

 PM10 maximum concentration
 66.00 µg/m³

 PM10 action level
 150 µg/m³

Notes:

None

Equipment Notes

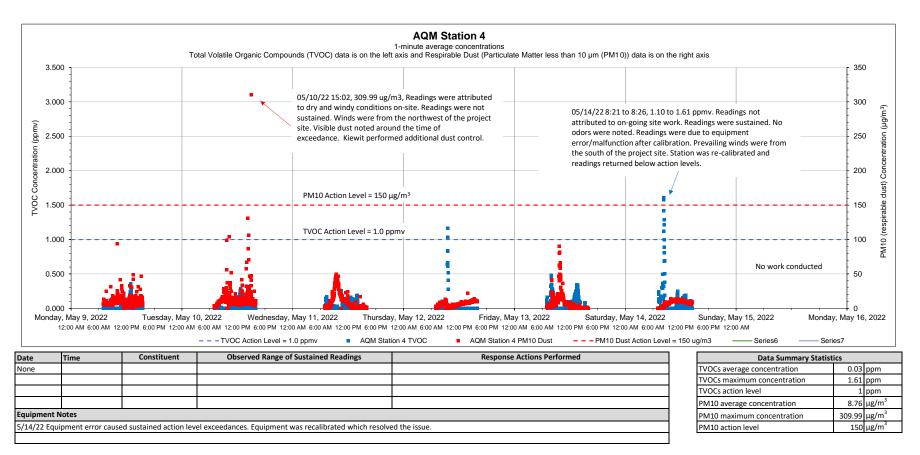
1) Transient readings were conducted over a one minute time period. A reading is sustained if it is held for over a five minute time period.

2) The location of each AQM Station is presented on the attached summary figure.

Prepared by GZA on behalf of National Grid LNG LLC Liquefaction Facility Project -

STRAP Perimeter Air Quality Monitoring (AQM)

121 Terminal Road / 642 Allens Avenue, Providence, Rhode Island



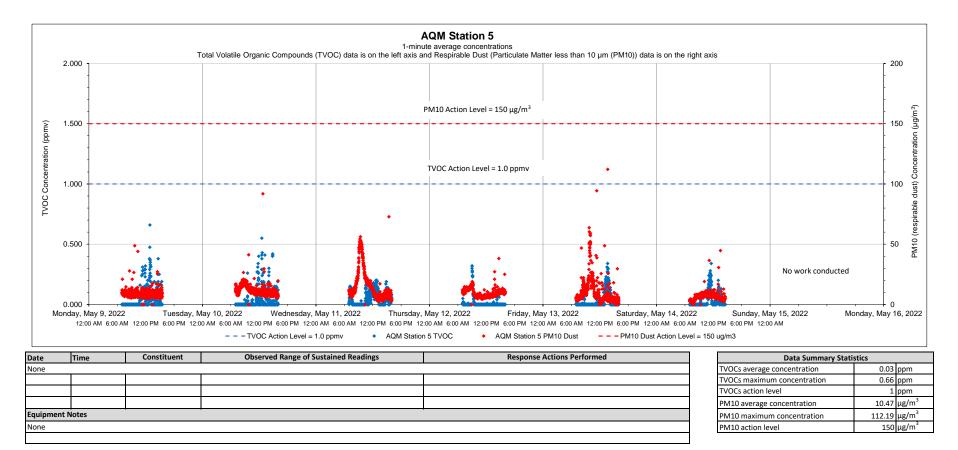
Notes:

1) Transient readings were conducted over a one minute time period. A reading is sustained if it is held for over a five minute time period.

2) The location of each AQM Station is presented on the attached summary figure.

Liquefaction Facility Project -STRAP Perimeter Air Quality Monitoring (AQM)

121 Terminal Road / 642 Allens Avenue, Providence, Rhode Island



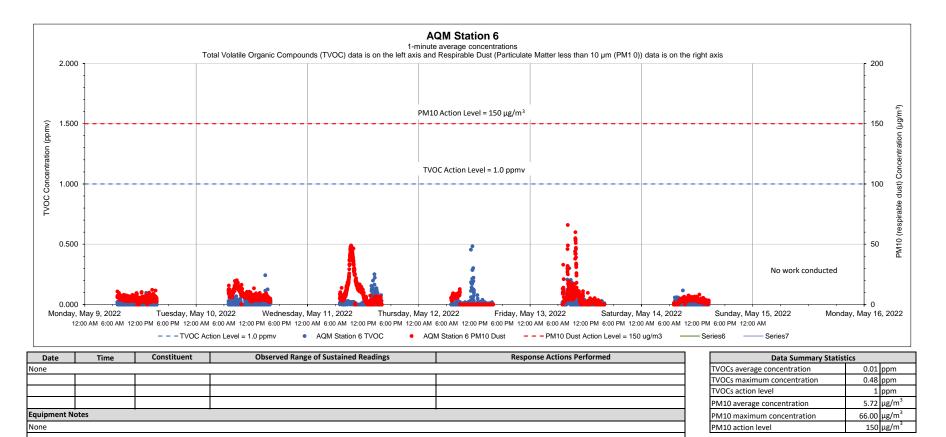
Notes:

1) Transient readings were conducted over a one minute time period. A reading is sustained if it is held for over a five minute time period.

2) The location of each AQM Station is presented on the attached summary figure.

Liquefaction Facility Project -STRAP Perimeter Air Quality Monitoring (AQM)

121 Terminal Road / 642 Allens Avenue, Providence, Rhode Island



Notes:

1) Transient readings were conducted over a one minute time period. A reading is sustained if it is held for over a five minute time period.

2) The location of each AQM Station is presented on the attached summary figure.



LEGEND:

642 ALLENS AVENUE FORMER MGP SITE

PROJECT WORK SITE

STRAP AREA (LIMITS OF GROUNDWATER AND SOIL DISTURBANCE)

AIR QUALITY MONITORING (AQM) STATION

REFERENCE NOTES:

- BASE MAP DEVELOPED FROM A GOOGLE PROFESSIONAL ELECTRONIC IMAGE FILE. DIGITAL AERIAL ORTHOPHOTOGRAPHY WAS PUBLISHED IN 1. FEBRUARY 2018.
- 2. SITE BOUNDARIES ARE APPROXIMATE.
- PERIMETER AIR MONITORING PROGRAM CONDUCTED AS DESCRIBED IN THE MAY 12, 2017 3. SHORT TERM RESPONSE ACTION PLAN (STRAP) AND OCTOBER 11, 2017 STRAP ADDENDUM, WHICH WERE APPROVED BY RIDEM WITH THE OCTOBER 27, 2017 STRAP APPROVAL.

0	100'	200'		400'	v	E	
		N FEET 1" =				S	
DESIGNAT DRAWING OTHER I NATIONAL	THE INFORMATION SHOWN ON THE DRAWING IS SOLELY FOR USE BY NATIONAL CRID OR THE NATIONAL CRID'S DESIGNATED REPRESENTATIVE FOR THE SPECIFIC PROJECT AND LOCATION IDENTIFIED ON THE DRAWING. THE DRAWING SHALL NOT BE TRANSFERRED, REUSED, COPIED, OR ALTERED IN ANY MANNER FOR USE AT ANY OTHER LOCATION OR FOR ANY OTHER PURPOSE WITHOUT THE PRIOR WRITTEN CONSENT OF GZA AND NATIONAL GRID. ANY TRANSFER, REUSE, OR MODIFICATION TO THE DRAWING BY OTHERS, WITHOUT THE PRIOR WRITTEN EXPRESS CONSENT OF GZA AND NATIONAL GRID, WILL BE AT THE USER'S SOLE RISK AND WITHOUT AN Y RISK OR LIA BILITY TO GZA A DN ATIONAL GRID, KILL BE AT THE USER'S SOLE RISK AND WITHOUT						
N	NATIONAL GRID FIELDS POINT LIQUEFACTION PROJECT 642 ALLENS AVENUE PROVIDENCE, RHODE ISLAND						
	Summary Figure Week of 05-09-2022						
	PREPARED BY: GZA GeoEnvironmental, Inc. Engineers and Scientists www.gza.com			national grid			
PROJ N		REVIEWED BY:	MSK	CHECKED BY:	MSK	FIGURE	
DESIGN DATE:	NED BY: SDN	DRAWN BY: PROJECT NC	LDT	SCALE: AS	S NOTED	1	
	05-09-2022	33554.04		0	0.	SHEET NO.	