

GZA GeoEnvironmental, Inc.

188 Valley Street, Suite 300

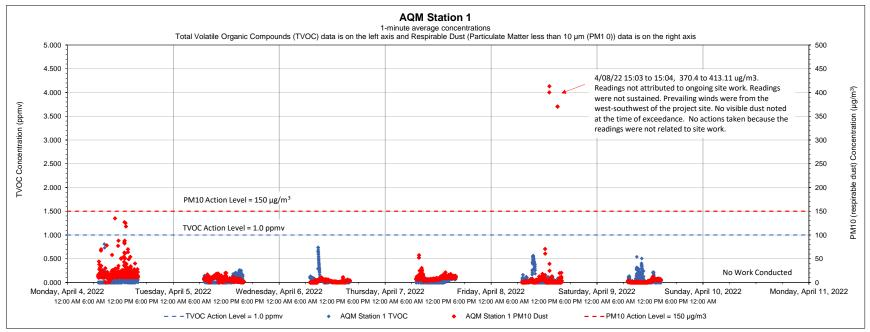
rovio	dence.	Rhode Island 02909			Date: 4/11	1/2022	Job No.	03.0033554.04	
		0 (fax) 401.751.8613			Attention:	Mr. Joseph Martell	а		
		(10/1) 1021/0210020							
To:	Rhod	le Island Department of Env	vironmenta	al Management	Re: Liquefaction Facility Project				
		e of Land Revitalization and			P Perimeter Air Qua		oring (AQM)		
		agement		•	erminal Road/ 642				
		Promenade Street		+	dence, Rhode Island				
		dence, Rhode Island 02908			1	emediation File No.		57	
					Site it	emediation rile No.	JN-20-11.	J2	
					1				
Ne ar	re send	ling you:							
		Shop Drawings	Х	Attached	Chan	ge Order		Samples	
			<u> </u>			8			
		Copy of Letter		Prints	Plans			Specifications	
	`	55py 5. 25tte.							
	l	Jnder Separate Cover, the	following I	tems:	via:				
		onaci ocpanate cover, the	o		1.0.1				
low S	hipped	•							
_		a Email		Courier	Regula	r Mail	H:	and Delivered/Picked Up	
<u>L</u>	/ VI	a Eman		Courier	rregula	· · · · · · · · · · · · · · · · · · ·		and Benvered, Heised op	
Desc	ription								
		Monitoring (AQM) Results –							
		04/2022 (04/04/2022, 04/0		4/06/2022, 04/07/2	2022, 04/08/202	22 and 04/09/2022)			
				n 4 Graph					
	AC	QM Station 2 Graph A	QM Statio	n 5 Graph					
			QM Statio	n 6 Graph					
	Su	mmary Figure							
	ADE TO	ANICARITTED Charles I D	.1						
HESE		RANSMITTED as Checked B			- d	Desubrait Carias	f		
	_	Approval		pproved as Submitt	ea	Resubmit Copies			
Х	_	/our Use		pproved as Noted		Submit Copies fo		tion	
	_	equested	Returned for Correctio		ions	Return Corrected			
	For Review and Comment				PRINTS RETURNI	ED AFTER	LOAN TO US		
	FOR	BIDS DUE:							
Comm	ents:								
	_		10						
Сору	To:	Amy Willoughby - Nation			Signed:	Sara Haupt, P.E.			
		William Howard - Nation				Project Manager	•		
		Drew Shelby – National Grid LNG LLC							

TRANSMITTAL

Nikki Shattuck – National Grid LNG LLC

STRAP Perimeter Air Quality Monitoring (AQM)

121 Terminal Road / 642 Allens Avenue, Providence, Rhode Island



Date	Time	Constituent	Observed Range of Sustained Readings	Response Actions Performed				
None	None							
Equipmen	Equipment Notes							
None	lone							

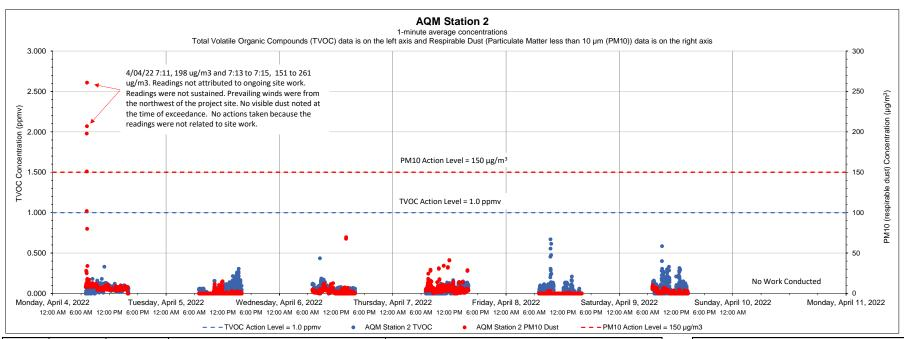
Data Summary Statistics						
TVOCs average concentration	0.04	ppm				
TVOCs maximum concentration	0.81	ppm				
TVOCs action level	1	ppm				
PM10 average concentration	7.41	μg/m³				
PM10 maximum concentration	413.11	μg/m³				
PM10 action level	150	μg/m³				

Notes:

- 1) Transient readings were conducted over a one minute time period. A reading is sustained if it is held for over a five minute time period.
- 2) The location of each AQM Station is presented on the attached summary figure.
- 3) Air quality monitoring performed in accordance with the May 12, 2017 Short Term Response Action Plan (STRAP), the October 11, 2017 STRAP Addendum (including Attachment N Clarifications to the Proposed Air Monitoring Program for STRAP Activities) and the October 27, 2017 Short Term Response Action Approval Letter issued by RIDEM. Monitoring conducted during active STRAP activities.

STRAP Perimeter Air Quality Monitoring (AQM)

121 Terminal Road / 642 Allens Avenue, Providence, Rhode Island



Date	Time	Constituent	Observed Range of Sustained Readings	Response Actions Performed				
None	one							
Equipment N	Equipment Notes							
None	one							

Data Summary Statistics						
TVOCs average concentration	0.05	ppm				
TVOCs maximum concentration	0.67	ppm				
TVOCs action level	1	ppm				
PM10 average concentration	3.23	μg/m³				
PM10 maximum concentration	261.00	μg/m³				
PM10 action level	150	μg/m³				

Notes:

- 1) Transient readings were conducted over a one minute time period. A reading is sustained if it is held for over a five minute time period.
- 2) The location of each AQM Station is presented on the attached summary figure.
- 3) Air quality monitoring performed in accordance with the May 12, 2017 Short Term Response Action Plan (STRAP), the October 11, 2017 STRAP Addendum (including Attachment N Clarifications to the Proposed Air Monitoring Program for STRAP Activities) and the October 27, 2017 Short Term Response Action Approval Letter issued by RIDEM. Monitoring conducted during active STRAP activities.

Data Summary Statistics

0.18 ppm

1 ppm 2.26 μg/m³

10.25 ppm

21.00 μg/m³

150

TVOCs average concentration

PM10 average concentration
PM10 maximum concentration

TVOCs action level

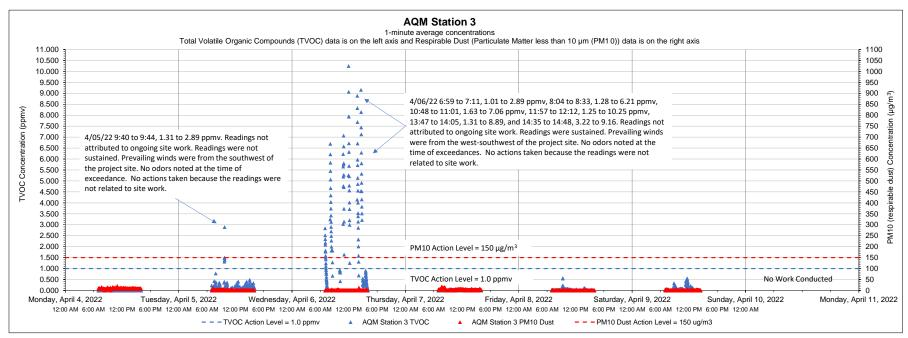
PM10 action level

TVOCs maximum concentration

Liquefaction Facility Project -

STRAP Perimeter Air Quality Monitoring (AQM)

121 Terminal Road / 642 Allens Avenue, Providence, Rhode Island



Date	Time	Constituent	Observed Range of Sustained Readings	Response Actions Performed		
4/6/2022	6:59 t 7:11	TVOC	1.01 to 2.89 ppmv	No actions taken because readings not related to site work.		
4/6/2022	8:04 to 8:33	TVOC	1.28 to 6.21 ppmv	No actions taken because readings not related to site work.		
4/6/2022	10:48 to 11:01	TVOC	1.63 to 7.06 ppmv	No actions taken because readings not related to site work.		
4/6/2022	11:57 to 12:12	TVOC	1.25 to 10.25 ppmv	No actions taken because readings not related to site work.		
4/6/2022	13:47 to 14:05	TVOC	1.31 to 8.89 ppmv	No actions taken because readings not related to site work.		
4/6/2022	14:35 to 14:48	TVOC	3.22 to 9.16 ppmv	No actions taken because readings not related to site work.		
Equipment	Equipment Notes					

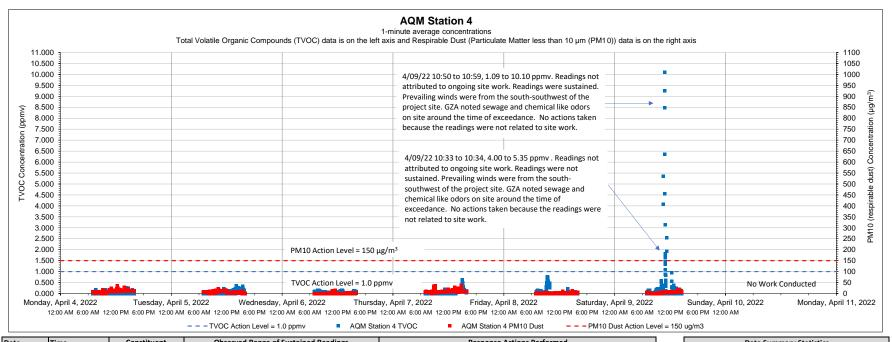
Station 3 was experiencing equipment error from 6:59 to 14:48 on 4/6/22. TVOCs and respirable dust readings from all other stations and the work zone were less than action levels during this period. Based on the readings from other stations and observations onsite, these reading were equipment error.

Notes:

- 1) Transient readings were conducted over a one minute time period. A reading is sustained if it is held for over a five minute time period.
- 2) The location of each AQM Station is presented on the attached summary figure.
- 3) Air quality monitoring performed in accordance with the May 12, 2017 Short Term Response Action Plan (STRAP), the October 11, 2017 STRAP Addendum (including Attachment N Clarifications to the Proposed Air Monitoring Program for STRAP Activities) and the October 27, 2017 Short Term Response Action Approval Letter issued by RIDEM. Monitoring conducted during active STRAP activities.

STRAP Perimeter Air Quality Monitoring (AQM)

121 Terminal Road / 642 Allens Avenue, Providence, Rhode Island



Date	Time	Constituent	Observed Range of Sustained Readings	Response Actions Performed			
4/9/2022	10:50 to 10:59	TVOC	1.09-10.10 ppmv	No actions taken because readings were not related to site work			
Equipment N	Equipment Notes						
None	one						

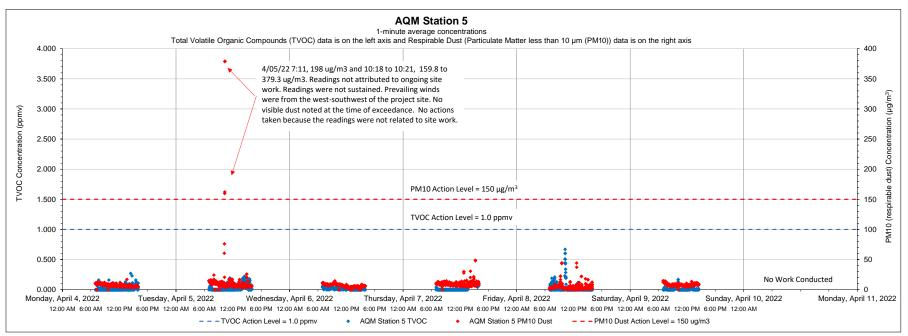
Data Summary Statistics						
TVOCs average concentration	0.06	ppm				
TVOCs maximum concentration	10.10	ppm				
TVOCs action level	1	ppm				
PM10 average concentration	4.92	μg/m³				
PM10 maximum concentration		μg/m³				
PM10 action level	150	μg/m³				

Notes

- 1) Transient readings were conducted over a one minute time period. A reading is sustained if it is held for over a five minute time period.
- 2) The location of each AQM Station is presented on the attached summary figure.
- 3) Air quality monitoring performed in accordance with the May 12, 2017 Short Term Response Action Plan (STRAP), the October 11, 2017 STRAP Addendum (including Attachment N Clarifications to the Proposed Air Monitoring Program for STRAP Activities) and the October 27, 2017 Short Term Response Action Approval Letter issued by RIDEM. Monitoring conducted during active STRAP activities.

STRAP Perimeter Air Quality Monitoring (AQM)

121 Terminal Road / 642 Allens Avenue, Providence, Rhode Island



Date	Time	Constituent	Observed Range of Sustained Readings	Response Actions Performed				
None	None							
Equipment I	Equipment Notes							
None	None							

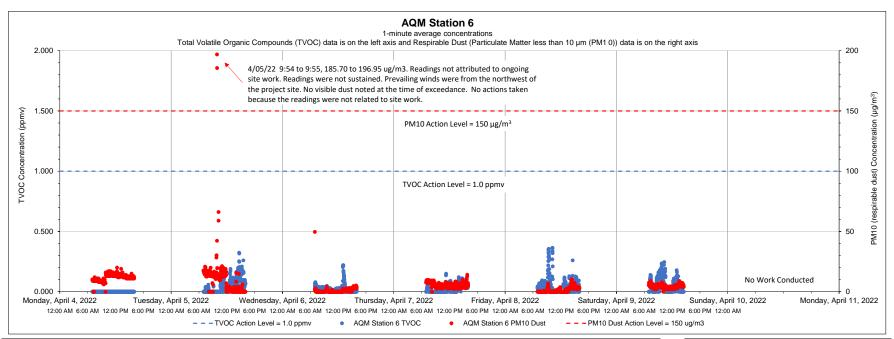
Data Summary Statistics						
TVOCs average concentration	0.02	ppm				
TVOCs maximum concentration	0.67	ppm				
TVOCs action level	1	ppm				
PM10 average concentration	7.43	μg/m³				
PM10 maximum concentration	379.36	μg/m³				
PM10 action level	150	μg/m³				

Notes

- 1) Transient readings were conducted over a one minute time period. A reading is sustained if it is held for over a five minute time period.
- 2) The location of each AQM Station is presented on the attached summary figure.
- 3) Air quality monitoring performed in accordance with the May 12, 2017 Short Term Response Action Plan (STRAP), the October 11, 2017 STRAP Addendum (including Attachment N Clarifications to the Proposed Air Monitoring Program for STRAP Activities) and the October 27, 2017 Short Term Response Action Approval Letter issued by RIDEM. Monitoring conducted during active STRAP activities.

STRAP Perimeter Air Quality Monitoring (AQM)

121 Terminal Road / 642 Allens Avenue, Providence, Rhode Island

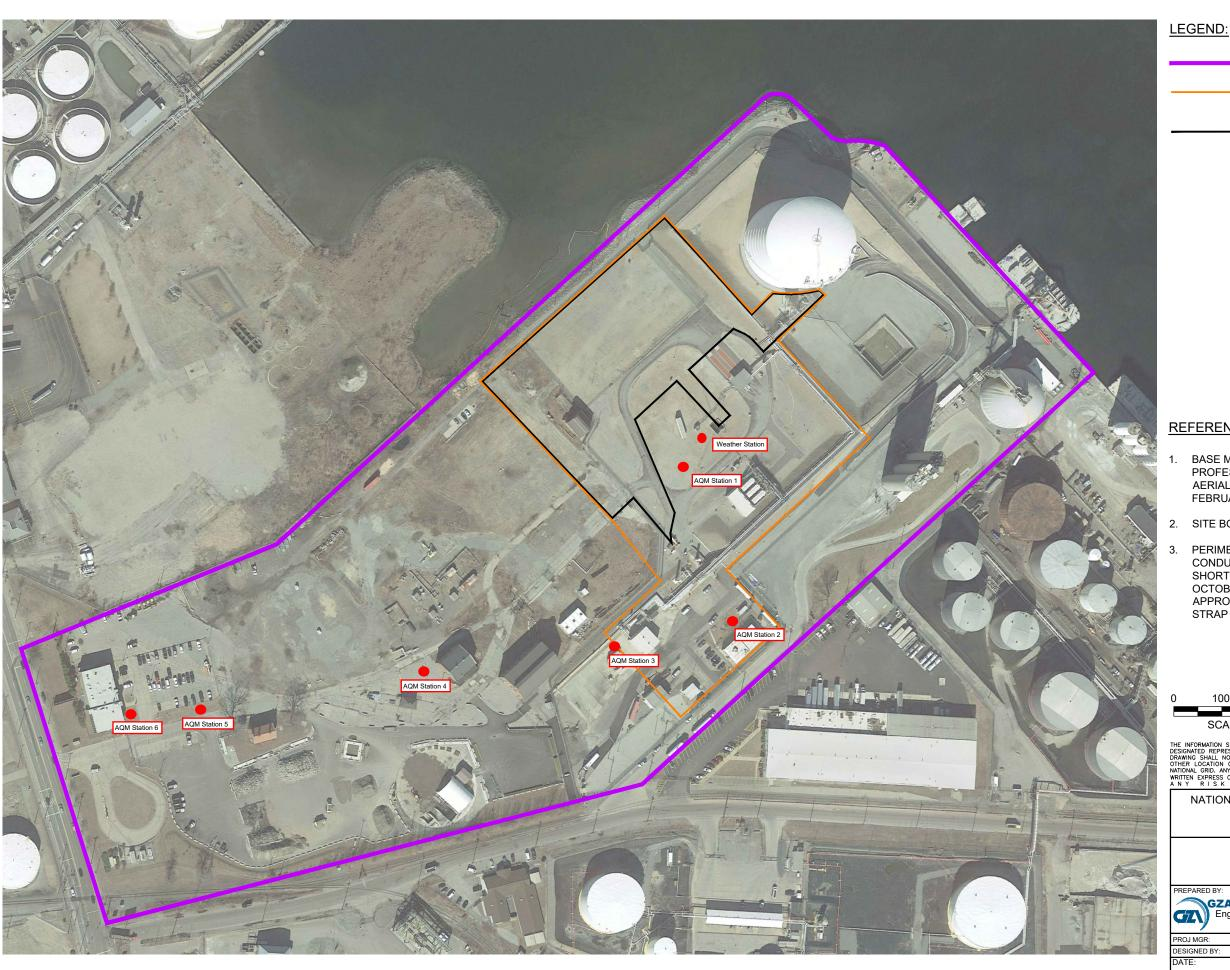


Date	Time	Constituent	Observed Range of Sustained Readings	Response Actions Performed				
None	None							
Equipment N	Equipment Notes							
None	None							

Data Summary Statistics						
TVOCs average concentration	0.03	ppm				
TVOCs maximum concentration	0.36	ppm				
TVOCs action level	1	ppm				
PM10 average concentration	5.39	μg/m³				
PM10 maximum concentration	196.95	μg/m³				
PM10 action level	150	μg/m³				

Notes

- 1) Transient readings were conducted over a one minute time period. A reading is sustained if it is held for over a five minute time period.
- 2) The location of each AQM Station is presented on the attached summary figure.
- 3) Air quality monitoring performed in accordance with the May 12, 2017 Short Term Response Action Plan (STRAP), the October 11, 2017 STRAP Addendum (including Attachment N Clarifications to the Proposed Air Monitoring Program for STRAP Activities) and the October 27, 2017 Short Term Response Action Approval Letter issued by RIDEM. Monitoring conducted during active STRAP activities.



642 ALLENS AVENUE FORMER MGP SITE

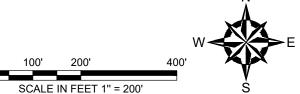
PROJECT WORK SITE

STRAP AREA (LIMITS OF GROUNDWATER AND SOIL DISTURBANCE)

AIR QUALITY MONITORING (AQM) STATION

REFERENCE NOTES:

- BASE MAP DEVELOPED FROM A GOOGLE
 PROFESSIONAL ELECTRONIC IMAGE FILE. DIGITAL
 AERIAL ORTHOPHOTOGRAPHY WAS PUBLISHED IN
 FEBRUARY 2018.
- 2. SITE BOUNDARIES ARE APPROXIMATE.
- 3. PERIMETER AIR MONITORING PROGRAM
 CONDUCTED AS DESCRIBED IN THE MAY 12, 2017
 SHORT TERM RESPONSE ACTION PLAN (STRAP) AND
 OCTOBER 11, 2017 STRAP ADDENDUM, WHICH WERE
 APPROVED BY RIDEM WITH THE OCTOBER 27, 2017
 STRAP APPROVAL.



NATIONAL GRID FIELDS POINT LIQUEFACTION PROJECT 642 ALLENS AVENUE PROVIDENCE, RHODE ISLAND

Summary Figure Week of 04-04-2022

	GZA GeoEnvironmental, Inc. Engineers and Scientists www.gza.com				national grid		
	PROJ MGR:	SDN	REVIEWED BY:	MSK	CHECKED E	BY: MSK	FIGURE
N. C.	DESIGNED BY:	SDN	DRAWN BY:	LDT	SCALE:	AS NOTED	1
	DATE:		PROJECT NO.		REVISION NO.] <u> </u>
	W/O 04-04-2022		33554.04		0		SHEET NO.