STATE OF RHODE ISLAND AND PROVIDENCE PLANTATIONS

2008 INTEGRATED WATER QUALITY MONITORING AND ASSESSMENT REPORT

SECTION 305(b) STATE OF THE STATE'S WATERS REPORT And SECTION 303(d) LIST OF IMPAIRED WATERS

FINAL APRIL 1, 2008



RHODE ISLAND DEPARTMENT OF ENVIRONMENTAL MANAGEMENT OFFICE OF WATER RESOURCES www.dem.ri.gov



STATE OF RHODE ISLAND AND PROVIDENCE PLANTATIONS

2008 INTEGRATED WATER QUALITY MONITORING AND ASSESSMENT REPORT

Section 305(b) State of the State's Waters Report And Section 303(d) List of Impaired Waters

> FINAL April 1, 2008



DEPARTMENT OF ENVIRONMENTAL MANAGEMENT OFFICE OF WATER RESOURCES 235 Promenade Street Providence, RI 02908 (401) 222-4700 www.dem.ri.gov

Table of Contents

List of	Tables	iii
List of	Figures	iii
Executi	ive Summary	1
Chapter	r 1 Integrated Report Overview	7
A.	Introduction	
B.	Background	7
C.	Integrated Report and Lists	7
Chapte	r 2 Background Information	10
Å.	Atlas/Total Waters	
B.	Water Pollution Control Programs	11
1.	Water Quality Standards Program	
2.	TMDL Program	12
3.	Point Source Control Program	12
4.	Nonpoint Source Control Program	13
C.	Environmental Impact/Economic & Social Costs/Economic and Social Benefits of Effective	
	Water Programs (Cost/Benefit Assessment)	13
1.	Overview	13
2.	Social And Economic Value Of Rhode Island's Water Resources	14
3.	Water Pollution Control Expenditures	14
D.	Special State Concerns and Recommendations	
1.	State Concerns	16
2.	Recommendations	22
Chapter	r 3 Surface Water Monitoring and Assessments	25
A.	Assessment Units.	
B.	Monitoring Program	26
1.	Estuarine and Coastal Monitoring Programs	
2.	Freshwater Monitoring Programs.	
C.	Data Sources	
D.	RI Consolidated Assessment and Listing Methodology	27
E.	Assessment Results by Integrated Reporting Categories	31
F.	Rivers and Streams Water Quality Assessment	
1.	Designated Use Support	35
2.	Causes and Sources of Impairment of Designated Uses – Rivers and Streams	36
G.	Lake Water Quality Assessment	39
1.	Designated Use Support	39
2.	Causes and Sources of Impairment of Designated Uses – Lakes and Ponds	40
3.	Trophic Status	
H.	Estuarine and Coastal Assessment	
1.	Designated Use Support	46
2.	Causes and Sources of Impairment of Designated Uses – Estuarine Waters	
I.	2008 Category 5 – 303(d) List of Impaired Waters	50
1.	2008 303(d) List Overview	
2.	Observations on the 2008 303(d) List	
3.	Modifications of Terminology	
4.	Changes in Waterbody Assessment Units	
5.	Observed Effects	
6.	Impairments Not Caused by a Pollutant	
7.	Progress in Water Quality Restoration	54

8.	New Impairments	. 57
J.	Wetlands Assessment	. 57
K.	Public Health	. 58
1.	Fish Consumption Advisories	. 58
2.	Shellfish Consumption	
3.	Bathing Beach Monitoring and Closures	
4.	Drinking Water Program and Assessments	
Chapter	4 Groundwater Assessments	. 64
Chapter	5 Public Participation	. 65
A.	Public Review of Consolidated Assessment and Listing Methodology	
B.	Public Submission of Data	
	Public Review of Draft Integrated Lists	. 65
APPEND	IX A – INDEX OF WATERBODIES AND CATEGORY LISTING	
APPEND	DIX B – CATEGORY 1 WATERS	
Append	DIX C – CATEGORY 2 WATERS	
APPEND	DIX D – CATEGORY 3 WATERS	
APPEND	OIX E – CATEGORY 4A WATERS	
APPEND	OIX F – CATEGORY 4C WATERS	
Append	OIX G – CATEGORY 5 WATERS - 303(D) LIST OF IMPAIRED WATERS	
Append	OIX H – CATEGORY 4B DEMONSTRATIONS	
APPEND	DIX I – 2008 DELISTING DOCUMENT	
Append	oix J $-$ Summary of Waterbody Impairments, TMDL Schedules, Approved TMDLs ani	D
	DELISTED IMPAIRMENTS	
APPEND	OIX K – CALM PUBLIC PARTICIPATION	
Append	DIX L – 2008 INTEGRATED REPORT DATA REQUEST	
Append	DIX M – DRAFT 303(D) ANNOUNCEMENT AND PRESS RELEASE	
APPEND	DIX N – DRAFT 303(D) RESPONSE TO COMMENTS	

LIST OF TABLES

Table 1	2008 Assessment Unit Summary by Waterbody Type	25
Table 2	Assessment Unit Category Listing Summary	31
Table 3	Category Listing Summary by Waterbody Type	. 32
Table 4	Category Listing Summary by Basin Name	. 33
Table 5	Individual Use Support Summary for Rivers and Streams (miles)	. 36
Table 6	Miles of Rivers and Streams Impaired by Various Causes	. 37
Table 7	Miles of Rivers and Streams Impaired by Various Sources	. 38
Table 8	Individual Use Support Summary for Lakes and Ponds (acres)	. 40
Table 9	Lake Acres Impaired by Various Causes	. 42
Table 10	Lake Acres Impaired by Various Sources	43
Table 11	Trophic Status for Public Lakes	. 45
Table 12	Trophic Status for Private lakes	. 45
Table 13	Trophic Status for All Lakes	. 45
Table 14	Individual Use Support Summary for Estuarine Waters (square miles)	. 47
Table 15	Individual Use Support Summary for Coastal Shoreline Waters (miles)	. 47
Table 16	Estuarine Square Miles Impaired by Various Causes	. 48
Table 17	Estuarine Square Miles Impaired by Various Sources	. 49
Table 18	Modifications of Cause Terminology from 2006 303(d) List.	. 51
Table 19	Waterbodies with Causes Now Tracked as Observed Effects	. 53
Table 20	Causes Delisted Due To EPA Approval Of TMDL (4A)	. 54
Table 21 Implen	Causes De-listed Because Attainment of Water Quality Standards is Expected Due to nentation of Other Pollution Control Requirements (4B)	56
Table 22	Causes Delisted Because Impairment Is Due To Non-Pollutant (4C)	
Table 23	Causes Delisted Because Water Quality Standard Is Now Being Met	
Table 24	New Impairments included on the 2008 303(d) List	
Table 25	Rhode Island Department of Health Beach Monitoring Program 2006 Beach Closures	
Table 26	Rhode Island Department of Health Beach Monitoring Program 2007 Beach Closures	
LIST OF FI	GURES	
Figure 1	Proposed Watershed Grouping to Support the Rotating Basin Approach (from the RI Wa	iter

Figure 2

Rhode Island 2008 INTEGRATED WATER QUALITY MONITORNG AND ASSSESSMENT REPORT

EXECUTIVE SUMMARY

Rhode Island enjoys an abundance of water resources that support vital uses such as drinking water, swimming, habitat, and fish and shellfish consumption. The State continues to be challenged in protecting and restoring the quality of its waters which include: 1,498 miles of streams and rivers, 20,917 acres of lakes and ponds, 156 square miles of estuarine waters, and 420 miles of coastal shoreline area. Available data have documented water quality impairments, associated with both point and nonpoint sources of pollution, in nearly one third of the State's surface waters. In a few waterbodies, water quality restoration goals have been met, but for the large majority of waters known to be impaired, it is evident that to effectively abate pollution additional actions and time are needed. On a statewide basis, monitoring and accurately reporting on the conditions of surface waters continues to be limited by key data gaps which leave portions of the waters unassessed. While some progress to reduce data gaps has been made, further investment will be needed to support the goal of comprehensively assessing the state's surface waters. The Rhode Island 2008 Integrated Water Quality Monitoring and Assessment Report is intended to provide an effective tool for emphasizing the importance of monitoring and assessing waterbodies to obtain the information needed to evaluate progress toward attainment of water quality standards, to address data gaps, and to ensure that waterbodies which currently meet water quality standards, continue to do so.

Federal Reporting Requirements

Section 305(b) of the Clean Water Act requires states to assess the health of their surface waters and submit biennial reports describing water quality conditions. Historically, the *Rhode Island 305(b)* State of the State's Waters Report, provided information on the quality of all assessed waters in the state relative to their water quality standards (designated uses and water quality criteria) established in the state's water quality regulations. Section 303(d) of the federal Clean Water Act requires states to develop a list of waters that do not meet water quality standards. Waterbodies that do not meet water quality standards under the 305(b) process are placed on the 303(d) List of Impaired Waters.

Recent EPA guidance recommends that states integrate their Section 305(b) water quality assessment report and their Section 303(d) impaired waters list into a single document known as the Integrated Water Quality Monitoring and Assessment Report. The new federal guidance results in a fundamentally different scope, organization, and options for communicating about water quality than previous guidance for these individual reports. The Integrated Report includes a five-part integrated list format for reporting the water quality assessment status of the state's waters where the fifth list is the Section 303(d) List of Impaired Waters needing a Total Maximum Daily Load (TMDL). The five new Categories of assessment determination replace the old 305(b) assessment terminology (fully supporting, threatened, partially supporting and not supporting) and the 303(d) List Group format previously used by RIDEM.

2008 Integrated Report

The 2008 Integrated Report is organized into two components: the main report which includes documentation of the water quality assessment process and overall assessment results; and Appendices which include the Integrated Lists (including the 303(d) List), supporting documentation, and public participation information. The narrative of the Report has been streamlined from previous 305(b) Reports to focus on providing statewide summaries of environmental measures in accordance with

federal requirements. Programmatic descriptions and summaries are greatly reduced unless a major programmatic change has occurred since the 2006 305(b) Report. For background or more information about specific water quality programs the reader is referred to the 2006 305(b) Report and/or various RIDEM websites.

Water Quality Management Programs

Rhode Island uses a variety of mechanisms including state, federal, and/or local programs to monitor, protect, and restore the quality of its surface waters. Water quality problems are usually considered within the context of watersheds. The process of correcting impairments begins with the identification of an impaired waterbody on the CWA §303(d) List of Impaired Waterbodies. Once listed, a TMDL (water quality restoration plan) is scheduled and developed.

The principal mechanism used to protect waters from municipal and industrial point source discharges is through the federally delegated RIPDES program. In addition to wastewater, the RIPDES Program implements federal Clean Water Act requirements pertaining to stormwater.

The RIDEM's Nonpoint Source Pollution Management Program, supported with federal Clean Water Act funding (Section 319), is focused on developing and implementing strategies to mitigate existing and prevent new sources of nonpoint source pollution. The non-regulatory program, administered by the RIDEM-OWR, is involved in a number of activities and coordinates with a number of other federal, state and other entities to achieve its goals of mitigation and prevention. Areas of focus have included management of septic systems, improving stormwater management, habitat restoration, pollution prevention and encouraging conservation development and low impact development.

Surface Water Monitoring

The Rhode Island Water Monitoring Strategy (http://www.ci.uri.edu/Projects/RI-Monitoring/Docs/DEM_WO_Oct_14_05.pdf) outlines and documents the surface water monitoring and assessment programs that are needed for the state to achieve its goal of comprehensively assessing its waters. The RIDEM Office of Water Resources (RIDEM-OWR) has a primary role in implementing this strategy by both conducting monitoring programs and supporting monitoring by other entities. Collectively, the monitoring programs are aimed at gathering the ambient water quality to assess water quality conditions and support management decision-making. Among many applications, the data generated are used in establishing and reviewing the state's water quality standards, measuring progress toward achieving the state and federal water quality goals, and supplying information for use in development of permit limits for wastewater discharges and TMDL's. A mix of monitoring strategies is employed to collect data from estuarine waters, freshwater rivers and streams, and lakes and ponds.

Data Sources and Dates

As noted in the Consolidated Assessment and Listing Methodology CALM)

(http://www.dem.ri.gov/programs/benviron/water/quality/surfwq/pdfs/calm.pdf), RIDEM strives to consider all readily available water quality data and related information in developing the Integrated Lists. In determining if data are appropriate, RIDEM considers quality assurance/quality control, data quality objectives, monitoring design, age of data, accuracy of sampling location information, data documentation and data format. The primary source of data generated for assessments is developed from programs consistent with the Water Monitoring Strategy. There is a variety of data generated by programs outside of the Water Monitoring Strategy framework. This includes data generated by special projects, research, volunteer efforts, and the federal government. RIDEM is interested in all such data and gives it consideration but the applicability to the assessment process may be limited by the sampling design and data quality objectives of those projects. That data, because it generally has not been collected for

assessment purposes, may be limited for application in assessments due to the frequency of sampling, indicators collected, number of samples, etc. The data quality objectives outlined in the CALM are used to allow RIDEM to determine, in a consistent manner, whether this data can be used to make determinations about the water quality attainment status. The data used to generate the information for this report are generally from 2002 through 2006, however, some data collected in 2007 was available for incorporation as well.

For the 2008 assessment cycle, RIDEM, for the first time, utilized the USEPA's Assessment Database (ADB) to house the water quality assessment information and generate the Integrated Lists. The ADB is a relational database application for tracking and reporting water quality assessment data, including use attainment, and causes and sources of impairment. The ADB is designed to increase the efficiency and accuracy of reporting water quality status under the Integrated Reporting format.

Assessment Summary by Integrated Reporting Category

For the 2008 cycle, 872 assessment units (waterbody ID#s) were tracked and assessed in ADB. Those waters not tracked generally consist of very small ponds or very small streams many of which may not sustain permanent flows. Using the single category listing approach, most assessment units are listed Category 3 (insufficient or no data to assess any designated use); no assessment units fell into Category 4B; 56 assessment units are in Category 4A with completed TMDLs; and most of the assessment units in Category 4C are for impairments associated with the presence of invasive species of aquatic plants and/or animals.

		Totals			
Category	Estuarine Waters	Rivers	Lakes	Coastal Shoreline	(AU/WBID#s)
1	15	1	1	0	17
2	61	80	51	1	193
3	3	331	97	0	431
4A	6	21	29	0	56
4B	0	0	0	0	0
4C	2	2	30	0	34
5	41	71	29	0	141
Totals	128	506	237	1	872

Key Findings for Rivers and Streams

With the additional monitoring conducted under the state's new rotating basin approach as outlined in the Water Monitoring Strategy, 49% of the river miles in the state (740 miles) have been assessed (data available to evaluate at least some designated uses), which is up from 2006 (42%, 626 miles). However, with the additional monitoring data and new format for assessing water quality, only 0.03% of the river miles assessed (0.21 miles, one AU) are fully supporting all their designated uses. This is in part due to the lack of fish tissue data to assess fish consumption use which prevents a comprehensive assessment. Approximately 45% (334 miles) of the river miles assessed are impaired for one or more designated uses and 35% (261 miles) of the river miles assessed have an impairment requiring TMDL development.

Data show that of the river miles assessed for swimming use, 60% fully support that use; 69% of the river miles assessed for aquatic life use are fully supporting; and 20% of the river miles assessed for fish consumption fully support the use.

Seventy (70) rivers and/or river segments reviewed for this report are located within Drinking Water Supply systems. These 70 rivers/river segments represent 204.40 river miles. Almost all of these rivers/river segments (198.31 miles) are considered unassessed for drinking water use. This is because the Department of Health (HEALTH) currently only requires water quality data to be collected from the terminal reservoir of the system which is used to evaluate source water conditions. The terminal reservoir is the location of the intake pumps. In general, sampling conducted elsewhere in the system has been determined by HEALTH to be too limited in scope to use in conducting a drinking water use assessment.

The most significant causes of non-support for rivers and streams are biological integrity, pathogens, metals, low DO, and nutrients. In the majority of cases, prior to TMDL development, there is not enough data to link the causes of non-support to actual sources of the pollutant. Potential sources of non-support are, however, noted to include point sources (CSOs, municipal and industrial discharges), nonpoint sources (urban runoff/storm sewers, septic systems), and natural sources (wildlife and waterfowl).

Key Findings for Lakes and Ponds

Following the new format for assessing water quality, 78% (16,345 acres) of the lake acres in the state have been assessed which is down from 81% (17,017 acres) in 2006. Only 0.67% (109.36 acres, one AU) of the lake acres assessed are fully supporting all their designated uses. Given the large dataset available from the URI Watershed Watch Program, this low percentage of fully supporting lakes is in part due to the lack of fish tissue contamination data which prevents the comprehensive assessment of all designated uses. Approximately 53% (8741 acres) of the lake acres assessed are impaired for one or more of their designated uses and 10% (1608 acres) of the lake acres assessed have an impairment requiring TMDL development.

Data show that of the lake acres assessed for swimming use, 96% fully support that use; 52% of the lake acres assessed for aquatic life use are fully supporting; and 23% of the lake acres assessed for fish consumption fully support the use.

Forty-three (43) lakes assessed are used as drinking water supply sources. This represents 7,823 acres associated with the drinking water supply systems. Of these 7,823 acres, 5,484 acres (70%) are considered assessed for drinking water use for this report. The remaining 2,339 lake acres, or 30% were considered not assessed for drinking water use support. In general these 2,339 acres represent portions of the drinking water supply system that are upstream of the terminal reservoir. The terminal reservoir is the location within the drinking water supply system where HEALTH requires water samples to be collected. Some of these upstream waters are not monitored, or not monitored adequately, and are therefore, considered unassessed for drinking water use in this report. Approximately 99% (5,429 acres) of the drinking water supply lake acres assessed were found to be fully supporting.

For lakes and ponds, the major causes of non-support are high bacteria and nutrient levels and low dissolved oxygen. Another major cause of non-support in terms of total acreage effected, is from metals. This major cause of impairment applies to 19 lakes and is associated with elevated levels of mercury found in the fish in these ponds. RIDEM recently finalized, and EPA approved, a regional mercury TMDL for this impairment which included these ponds and identified atmospheric deposition as the source. Major sources of non-support in lakes and ponds are mainly from nonpoint source impacts such as urban and stormwater runoff. Internal nutrient recycling, natural, agriculture and septic systems are suspected sources of non-support in lakes.

The largest cause of impairment to lakes and ponds in Rhode Island is due to the presence of exotic or invasive species. The documentation of this information is only recently available for

assessments of RI lakes and ponds. Due to growing public interest, RIDEM, URI Watershed Watch and the Natural History Program undertook new initiatives in the summer of 2007 to survey for aquatic invasive plants in lakes and some rivers. This corresponded with the recent development of the State of Rhode Island Aquatic Invasive Species Management Plan. The resulting data point to a potentially widespread problem that needs greater attention but that is also not appropriate for inclusion in the TMDL program which addresses impairments due to pollutants.

Key Findings for Estuarine Waters

As in past years, nearly 100% of the estuarine square miles (158.4 sq. miles) have enough data to evaluate at least some of their designated uses. Over 37% (59.54 sq. miles) of the estuarine square miles are fully supporting all their designated uses. Due to additional monitoring data and the new Integrated Reporting assessment format, this percentage differs greatly from 2006 (69%, 108.6 sq. miles). Approximately 35% (56.32 sq. miles) of the estuarine square miles are impaired for one or more of their designated uses and 33% (53 sq. miles) of the estuarine square miles assessed have an impairment requiring TMDL development.

Data show that of the estuarine square miles assessed for swimming use, 90% fully support that use; 55% of the estuarine square miles assessed for aquatic life use are fully supporting; 79% of the waters designated and assessed for shellfish consumption are fully supporting the use; and 100% of the estuarine square miles assessed for fish consumption are considered fully support the use. The fish consumption assessment comes from information provided by HEALTH. Because the statewide saltwater advisory against consumption of fish species known to contain mercury and PCBs are precautionary region-wide advisories, and not based on any actual contaminant monitoring data collected within RI waters, these advisories are not reflected in the assessment of fish consumption use in estuarine waters.

The major impacts on designated uses for the estuarine waters of Rhode Island are due to bacterial contamination, low dissolved oxygen, and nutrient enrichment. The major sources of bacterial contamination are due to combined sewer overflows (CSOs) in the upper Bay and stormwater discharges in other estuarine waters. CSOs, urban runoff and point source discharges are sources of the nutrient enrichment and low dissolved oxygen problem in the Upper Bay and coves.

Key Findings for Coastal Shoreline Waters

Rhode Island has 78.62 coastal shoreline miles. The coastal shoreline is defined as a line along the coast from Westerly to Point Judith, up to the mouth of the Narrow (Pettaquamscutt) River, across to Beavertail on Jamestown, across to Brenton Point in Newport and along the Newport coast to Sachuest Point, across to Sakonnet Point in Little Compton and along the coast in Little Compton to the Rhode Island/Massachusetts border. Bacteria data was available to assess the entire coastal shoreline for swimming and shellfishing use support status. All 78.62 miles were assessed as fully supporting both swimming and shellfishing uses. As explained for estuarine waters above, 100% of the coastal shoreline miles are considered fully supporting fish consumption use. Because there is no data for aquatic life use indicators, 100% of the coastal shoreline miles are considered Not Assessed for aquatic life use.

Observations on the 2008 303(d) List

The 303(d) List reflects the dynamic process of water quality monitoring and restoration planning. Deletions from and additions to the list will occur as new monitoring data become available – reflecting whether water quality standards have or have not been met. In general, with the increase in numbers of waterbodies tracked, increase in monitoring data collected, and change in assessment process and reporting format, there has been an increase in the number of impairments identified over

past years. The 2008 303(d) list consists of 141 AUs (WBID#s) representing 112 waterbodies (unique waterbody names) with 196 impairments. General changes from the 2006 303(d) List include the addition of 9 new waterbody names (9 AUs); 16 new impairments identified on 16 waterbodies (representing 19 AUs); 2 waterbody delistings (2 AUs); 53 waterbodies (representing 56 AUs) now have approved TMDLs (Cat 4A) for all impairments; 6 waterbodies (representing 6 AUs) were moved to Category 4C.

CHAPTER 1 INTEGRATED REPORT OVERVIEW

A. Introduction

The Rhode Island Department of Environmental Management, Office of Water Resources has developed this document to provide information on Rhode Island water quality required biennially by Section 305(b) and periodically by Section 303(d) of the federal Water Pollution Control Act (the Clean Water Act). This first Integrated Water Quality Monitoring and Assessment Report is intended to meet the reporting requirements of Sections 106, 303(d), 305(b), 314 and 319 of the Clean Water Act. This report integrates the previously separate 305(b) State of the State's Waters Report and the 303(d) List of Impaired Waters. The narrative focus of this Integrated Report is shifted away from the extensive program descriptions presented in previous 305(b) Reports (website links are provided to guide interested readers to additional program information). Instead the Integrated Report is focused to highlight the environmental results that these programs have achieved or new programs and initiatives that have developed during the reporting cycle.

B. Background

In accordance with Section 305(b) of the CWA, states are required to survey their water quality for attainment of the fishable/swimmable goals of the Act, and to report the water quality assessments biennially (every even year). The attainment of the CWA goals is measured by determining how well waters support their designated uses (defined as the most sensitive and therefore governing water uses which the class is intended to protect). For the purposes of the 305(b) water quality assessments, seven designated uses are evaluated: fish and wildlife habitat (aquatic life use), drinking water supply, shellfish consumption, shellfish controlled relay and depuration, fish consumption, primary contact recreation and secondary contact recreation. In the assessments, use support status is determined by comparing available water quality information to the water quality standards established in the Rhode Island Water Quality Regulations. The methodology for this assessment process is outlined in RI's Consolidated Assessment and Listing Methodology (CALM)

(http://www.dem.ri.gov/programs/benviron/water/quality/surfwq/pdfs/calm.pdf). The results of this comparison are then used to categorize each waterbody's specific designated uses as "Fully Supporting", or "Not Supporting". If data is not available to evaluate a designated use, it is considered "Not Assessed". Waterbodies that are Not Supporting their criteria or designated uses as determined during the 305(b) assessment process, are placed on the state's List of Impaired Waters which is developed in accordance with Section 303(d) of the CWA. This List is prioritized and schedules are set for developing Water Quality Restoration Plans, also known as Total Maximum Daily Loads (TMDLs).

C. Integrated Report and Lists

Prior to 2008, RIDEM submitted the 305(b) Report and 303(d) List as separate documents. In 2001, the USEPA issued guidance (USEPA, 2001) for states to develop and submit an Integrated Water Quality Monitoring and Assessment Report (Integrated Report). This guidance recommended for the first time that states integrate their Section 305(b) water quality assessment report and their Section 303(d) Impaired Waters List into a single document. USEPA reiterated this recommendation in their updated guidance for the 2008 Integrated Report (USEPA, 2006, http://www.epa.gov/owow/tmdl/2008 ir memorandum.html).

The Integrated Report is intended to provide a streamlined approach to assessing and reporting on water quality. This approach offers several significant improvements over the

traditionally separate assessment report and impaired waters list. The Integrated Report allows for a more thorough evaluation of water quality for all designated uses thereby facilitating implementation of the recommendations for comprehensive monitoring detailed in the RI Water Monitoring Strategy (Chapter 3B, http://www.ci.uri.edu/Projects/RI-

<u>Monitoring/Docs/DEM_WQ_Oct_14_05.pdf</u>). Furthermore, the integrated approach emphasizes the importance of quality data and science-based decision making in both monitoring and assessment for implementing an effective water quality management program.

Following the USEPA 2008 Integrated Reporting guidance, RIDEM has prepared the first Integrated Water Quality Monitoring and Assessment Report (Integrated Report) for this 2008 assessment cycle. The Report consists of water quality assessment documentation previously reported in the 305(b) State of the State's Waters Report and the Integrated Lists, including the 303(d) List of Impaired Waters. As described below, the five Categories of the Integrated Lists represent assessment status under Section 305(b) and Category 5 represents reporting requirements under Section 303(d).

The new federal guidance results in a fundamentally different scope, organization, and options for communicating about water quality than previous guidance for these individual reports. Five new categories of assessment determination replace the old 305(b) assessment terminology (fully supporting, threatened, partially supporting, not supporting) and the 303(d) List Group format previously utilized by RIDEM. The new format provides five lists/categories of water quality assessment information, with Category 5 being the 303(d) list of impaired waters needing a TMDL.

Based on the state's CALM, the Integrated Lists are generated by placing each surface waterbody of the state into <u>one</u> of the following five assessment categories:

- Category 1 Attaining all designated uses. Waterbodies will be placed into this Category if, in accordance with the requirements of the CALM, the assessment results indicated that the waterbody is attaining all water quality standards for all designated uses.
- Category 2 Attaining some of the designated uses; and insufficient or no data and information is available to determine if the remaining uses are attained. Waterbodies will be placed in this Category if there are data and information which, in accordance with the CALM, support a determination that some, but not all, uses are attained and attainment status of the remaining uses is unknown because there is insufficient or no data or information.
- Category 3 Insufficient or no data and information are available to determine if any designated use is attained or impaired. Waterbodies will be placed in this Category where the data or information to support an attainment determination for any use are not sufficient, consistent with the requirements of the CALM. In general, these uses and waterbodies are considered Not Assessed.
- Category 4 Impaired or threatened for one or more designated uses but does not require development of a TMDL. (Three subcategories):
 - **A. TMDL has been completed.** Waterbodies will be placed in this subcategory once all TMDLs for the waterbody have been developed and approved by EPA.
 - **B.** Other pollution control requirements are reasonably expected to result in attainment of the water quality standard in the near future. Waterbodies will be placed in this subcategory where other pollution

- control requirements are stringent enough to implement any water quality standard applicable to the water.
- **C.** Impairment is not caused by a pollutant. Waterbodies will be placed in this subcategory if pollution (e.g., flow) rather than a pollutant causes the impairment.
- Category 5 Impaired or threatened for one or more designated uses by a pollutant(s), and requires a TMDL. This Category constitutes the 303(d)

 List of waters impaired or threatened by a pollutant(s) for which one or more TMDL(s) are needed.

Assessments may result in different use support attainment status for the different designated uses for individual waterbodies. For example, a waterbody may be Fully Supporting swimming use, but there may be insufficient data to develop an aquatic life use support status. The Integrated Report Categories are presented above with a description of how the results of the individual assessments for each designated use on a waterbody are integrated to determine the final Integrated Report Category for each waterbody. In general, the integration of assessment determinations follows a hierarchical approach where a determination of impairment for any cause for any of the waterbody's designated uses will result in placement of the waterbody in Category 5. Similarly, there is a hierarchical approach to placement of a waterbody into Category 4A over 4B over 4C.

The Integrated Report guidance emphasizes the importance of monitoring and assessing waterbodies in each category to obtain the information needed to evaluate progress toward attainment of water quality standards, to address data gaps, and to ensure that waterbodies which currently meet water quality standards, continue to do so. While each waterbody is placed into only one of the five reporting categories, the attainment status of each designated use for each waterbody is documented to facilitate tracking of information and to assist in addressing data gaps and directing water quality monitoring efforts.

For the 2008 assessment cycle, RIDEM, for the first time, utilized the USEPA's Assessment Database (ADB) to house the water quality assessment information and generate the Integrated Lists. The ADB is a relational database application for tracking and reporting water quality assessment data, including use attainment, and causes and sources of impairment. The ADB is designed to increase the efficiency and accuracy of reporting water quality status under the Integrated Reporting format.

CHAPTER 2 BACKGROUND INFORMATION

A. Atlas/Total Waters

State Population: 2000 - 1,048,319

2006 estimate – 1,067,610

State Surface Area: Land Only - 1,058 Mi.²

Total Area* - 1,214 Mi.²

(*Including Inland Waters; Excluding Estuarine Areas)

Number of Major Watersheds: 10 Number of 8 digit HUCs: 5

Total Stream/River/ Miles: 1,498 Miles

(1:24,000 RIGIS)

Lakes/Ponds Total Acreage: 20,917 Acres

(1:24,000 RIGIS)

WETLAND TYPE	AREA (acres)
Riverine Nontidal Open Water	1832
Lacustrine Open Water	
Palustrine Open Water	
Palustrine Emergent Wetland: Marsh/Wet Meadow	4341
Palustrine Emergent Wetland: Emergent Fen or Bog	229
Palustrine Scrub-Shrub Wetland: Shrub Swamp	9606
Palustrine Scrub-Shrub Wetland: Shrub Fen or Bog	2060
Palustrine Forested Wetland: Deciduous	60,694
Palustrine Forested Wetland: Coniferous	10,900
Palustrine Forested Wetland: Dead	225
Riverine Tidal Open Water	7.4
Estuarine Open Water	8175
Estuarine Emergent Wetland	4014
Estuarine Scrub-Shrub Wetland	93
Marine/Estuarine Rocky Shore	671
Marine/Estuarine Unconsolidated Shore	2874
TOTAL AREA	127,721 acr

Area of Estuarine Waters: 156.4 square miles

Coastal Shoreline Miles: 78.62 miles

B. Water Pollution Control Programs

1. Water Quality Standards Program

Water quality standards serve as the foundation for the state's water quality management program. RIDEM promulgates the water quality standards that establish minimum water quality requirements for all surface waters of Rhode Island. The water quality standards are developed to define water quality goals for the state's waters by designating uses, setting criteria to protect those uses, and establishing provisions to protect water quality from pollutants. The Office of Water Resources (OWR) implements the state's Water Quality Standards Program. The purpose of this program is to restore, preserve, and enhance the water quality of Rhode Island waters, to maintain existing uses and to protect the waters from pollutants so that the waters shall, where attainable, be fishable and swimmable, and be available for all designated uses and thus assure protection for the public health welfare, and the environment. These objectives are implemented through the water quality standards which are a fundamental element of the state's Water Quality Regulations (http://www.dem.ri.gov/pubs/regs/regs/water/h20q06.pdf).

As described in the Water Quality Regulations, all surface waters of the state are assigned to one of four freshwater (Class AA, A, B, B1), or one of three saltwater (Class SA, SB, SB1), classifications. Each classification is defined by the designated uses (see below) which are the most sensitive and, therefore, governing water use(s) which it is intended to protect. Surface waters may be suitable for other beneficial uses, but are regulated to protect and enhance the designated uses. Another classification, Class C or SC, is available should it be proven through a Use Attainability Analysis (UAA) that this classification is appropriate. This C or SC classification is not, however, currently designated to any waterbodies because it does not meet the "swimmable" goals of the CWA.

In addition, the state has incorporated partial use classifications into the Water Quality Regulations. Partial use denotes specific restrictions of use assigned to a waterbody or waterbody segment that may affect the application of criteria. Partial use designations have been adopted in the Water Quality Regulations for waters which will likely be impacted by activities such as combined sewer overflows (CSOs) and concentrations of vessels (marinas and/or mooring fields). Partial use designation for waters impacted by CSOs are denoted by "{a}" following the classification. Partial use designation for waters with concentration of vessels are denoted by "{b}" following the classification.

As noted above, each classification is associated with specific designated uses. Every waterbody in the state is designated for swimming (primary and secondary recreational contact); fish consumption; and aquatic life (fish and wildlife habitat). Some waters are also designated for shellfish consumption, or shellfish controlled relay and depuration, or drinking water supply.

Within the Water Quality Regulations are numeric water quality criteria that represent parameter-specific thresholds for acceptable levels of substances in waters of the state. For other parameters, the standard is more descriptive (narrative) in nature (e.g. "no toxics in toxic amounts"). The Water Quality Regulations also contain antidegradation rules and policies. The provisions of the State Antidegradation Regulations have as their objective the maintenance and protection of various levels of water quality and uses.

2. TMDL Program

The state's 303(d) list identifies the state's impaired waterbodies and provides a scheduled time frame for development of water quality restoration plans, also known as Total Maximum Daily Loads (TMDLs). The goal of the state's TMDL program is to develop and implement water quality restoration plans aimed at restoring impaired waterbodies to an acceptable condition that meets water quality standards and supports the waterbodies' designated uses (e.g. fishable and swimmable condition). Through the TMDL development process, water quality conditions are more thoroughly characterized and pollution sources, both point and non-point, identified providing the technical basis for the pollution abatement actions specified in the water quality restoration plans. Development of TMDLs can take over two years - typically including at minimum one year of data collection and the remainder of the time in data analysis, report writing, and review by EPA and the public.

As of March 2008, TMDLs addressing impairments for 81 assessment units/waterbody IDs (74 waterbody names), have been approved by US EPA. RIDEM is mandated by the federal Clean Water Act to prepare TMDLs for the state's impaired waterbodies, however much of the responsibility of implementing the TMDLs falls upon municipalities – with the most costly pollution control actions being upgrades to municipal wastewater treatment facilities and stormwater treatment systems. Private property owners also have a role to play in restoring the state's waters and certain TMDLs have specifically identified the need for corrective actions on private property. In addition, watershed councils and other non-profit organizations play a vital role in gaining popular support by educating the public as to the need for the various corrective actions and in implementing these water quality initiatives. Once the necessary corrective actions have been identified and a TMDL is completed, RIDEM works with other state and federal agencies, municipalities, watershed organizations, and private property owners to implement the TMDLs recommendations. More information, including access to reports, is available at

http://www.dem.ri.gov/programs/benviron/water/quality/rest/index.htm.

3. Point Source Control Program

The OWR regulates the design, construction, and operation and maintenance of wastewater treatment facilities. Nineteen public wastewater treatment facilities (WWTFs) process over 140 million gallons of wastewater per day, with seventy-five percent (75%) of this amount discharged into estuarine waters. Wastewater discharge permitting and the implementation of the pretreatment program to control toxics are carried out by OWR through the federally delegated Rhode Island Pollution Discharge Elimination System (RIPDES) Program and constitute a critical element of Rhode Island's overall water pollution control program. During the past several years, this program has focused on implementation of the nutrient reduction strategy via improvements to 11 of the 19 WWTFs. Another significant focus has been the management of storm water discharges associated with separate municipal storm water systems and industrial activities.

As of 2007, in addition to the 19 WWTFs, the RIPDES Permitting Program encompassed 6 major industrial permitees, 61 minor industrial permitees, 7 minor sanitary facilities, 21 groundwater remediation permits, 104 Construction Activity permits, 18 non-contact cooling water permits and 33 small MS4 permits. The OWR

staff also conduct operation and maintenance inspections and compliance evaluations at all major and minor municipal wastewater facilities. Review and approvals of wastewater facility plans, engineering reports and engineering plans and specifications for WWTF improvements, sanitary sewer systems and marine sewage pumpout facilities are conducted by the OWR staff.

In addition to wastewater, the RIPDES Program implements federal Clean Water Act requirements pertaining to stormwater. This includes individual permits for certain types of facilities, review of stormwater controls under general permits and administration of the Phase II requirements that apply to municipalities and RIDOT. For more information on these programs see the 2006 305(b) Report on RIDEM's website at http://www.dem.ri.gov/programs/benviron/water/permits/index.htm.

4. Nonpoint Source Control Program

The RIDEM's Nonpoint Source Pollution Management Program, supported with federal Clean Water Act funding (Section 319), is focused on developing and implementing strategies to mitigate existing and prevent new sources of nonpoint source pollution. The non-regulatory program, administered by the RIDEM-OWR, is involved in a number of activities and coordinates with a number of other federal, state and other entities to achieve its goals of mitigation and prevention. Priority areas of focus include: (1) Onsite wastewater treatment system management; (2) Stormwater management; (3) implementation of best management practices (BMPs) consistent with TMDL recommendations; (4) promoting environmentally sound land use planning and (5) promoting clean marinas including no unacceptable discharges from boats. The Nonpoint Source Program also distributes and manages grants awarded competitively on a matching basis. Funds are targeted primarily to BMP implementation. Additionally, the state recognizes the need for watershed-based plans to provide an appropriate technical basis for implementing protection and restoration strategies. For more information on this program see the 2006 305(b) Report (http://www.dem.ri.gov/programs/benviron/water/quality/nonpoint/index.htm) or a discussion of the program on RIDEM's website at http://www.dem.ri.gov/programs/benviron/water/quality/nonpoint/index.htm.

C. Environmental Impact/Economic & Social Costs/Economic and Social Benefits of Effective Water Programs (Cost/Benefit Assessment)

1. Overview

Section 305(b)(1)(D)(ii) and (iii) of the CWA requires an estimate of the economic and social impact to achieve the objectives of Section 305(b) and the economic and social benefits of such achievement.

Rhode Island's water resources are valued for swimming, fishing and boating, as well as for commercial fishing and other water-related businesses. The importance and benefits of clean water on social and economic impacts is evident. However, a true assessment of the environmental impact, economic and social costs, and social benefits of effective water programs is, at best, difficult to determine. This is due to the complexities involved in quantifying the economic value of incremental improvements in water

quality. Nonetheless, some estimates of the costs and benefits of improvements in water quality and water resources can be inferred.

2. Social And Economic Value Of Rhode Island's Water Resources

Rhode Island's marine resources have always been central to its economic development. The state has developed one of the world's most significant marine related economic clusters. This cluster of is a concentration of firms, institutions and end users all relying directly or indirectly on the marine resources of Rhode Island, in particular Narragansett Bay. The marine cluster can be divided in to eight sectors: 1) tourism, recreation and events, 2) Boat building, 3) Boating related businesses, 4) Marine Transportation, 5) Fisheries and Aquaculture, 6) Military, 7) Shipbuilding and 8) Research, Technology Development and Education (RI Senate, 2002). Plans are underway via the RI Economic Monitoring Collaborative in association with the RI Bays, Rivers and Watersheds Coordination Team, to collect additional data to refine the State's understanding of this important component of the state's economy.

In 2000, the Narragansett Bay Estuary Program (NBEP) along with various state, federal and non-profit agencies co-sponsored a Narragansett Bay Summit to explore the relationship between Narragansett Bay and the regional economy. (The entire proceedings of the Summit can be found at www.nbep.org.) The Summit provided some characterization of the marine cluster in RI. Findings from the proceedings noted that the recreation value provided by all Rhode Island ecosystems is about \$6.7 billion per year. Approximately \$4 billion of this is derived from the state's water resources. Narragansett Bay, which occupies one-quarter of the state's total area, and has over 440 miles of coastline, along with the state's freshwater resources, is a major draw for approximately 16 million visitors a year, generating over \$3.25 billion per year. Recreational boating was found as a significant and highly-valued use of the Bay. More than 44,000 recreational boats are registered statewide. The net economic value of sailing alone is estimated at \$165 million annually.

The commercial fisheries industry is a major contributor to the state's economy. More than 3,000 boats, from quahog skiffs to draggers, are engaged in commercial fishing in Rhode Island. In 2003, 103 million pounds of fish were landed in Rhode Island, with a dockside value of more than \$64 million. Nearly 800 workers are employed in 69 fish wholesale businesses and fish processing plants in the state.

The summer of 2004 brought more than six million visitors to RI's state parks and beach system, including close to three million visitors to Rhode Island state beaches. More than 230,000 visits to state campgrounds were also recorded. Over \$3.3 million in revenue was generated by beach and campground attendance in 2004.

3. Water Pollution Control Expenditures

To protect Rhode Island's valuable water resources, an expenditure of significant funds and implementation of various water pollution control programs and projects as noted in section II.B. and summarized below, have been conducted.

Rhode Island has received \$284,200,000 in Federal Construction Grants Program funds from the Environmental Protection Agency (EPA) since the inception of the Federal Clean Water Act (P.L. 92-500) in 1972. These federal grant funds along with the \$64,600,000 in state matching grant funds made it possible for a number of wastewater

treatment facility and sewer projects to be constructed (see 2002 RI 305(b) Report for details). The environmental and economic benefits produced by these projects are significant. These projects not only improved the water quality in the shellfish growing areas, but also allowed additional shellfish growing areas to be reopened. The Construction Grants program was closed out in 1998 and replaced by the SRF Program.

The State Revolving Fund (SRF) Program, is Rhode Island's largest financial assistance program. The SRF program is co-managed by OWR and the RI Clean Water Finance Agency. Since the program's inception in 1990, the SRF program has awarded over \$564,000,000 in below market rate interest loans for 230 projects in 27 communities. While sewer extensions are the type of project most often funded, the SRF program has also provided assistance for wastewater treatment facility improvements, combined sewer overflow abatement projects, pumping station repairs and landfill closures.

Between 2003 – 2006, RIDEM awarded about \$2.5 million in federal non-point source pollution abatement grants for 41 projects that will improve water quality throughout Rhode Island. The grants were given to 17 RI communities, four environmental non-profit agencies, a conservation district, the University of Rhode Island, and RIDEM for water quality restoration and onsite wastewater management projects. RIDEM is preparing to solicit for new grant proposals later this spring.

In November 2004, Rhode Island voters approved a \$70 million Open Space, Recreation, Bay and Watershed Bond. The referenda included \$27 million in loans and grants for bay, watershed, and drinking water protection. The \$10.5 million investment in wastewater improvement loans will finance a revolving loan fund that will leverage nearly \$30 million for improvements to wastewater treatment plants. The nutrient removal and other water quality projects at wastewater treatment facilities will allow for progress toward reducing nitrogen discharges and other pollutants. The \$8.5 million investment in clean water grants will leverage \$17 million and will allow more progress toward the goal of making the state's polluted water bodies fishable and swimmable. It will help RI communities control storm water pollution; help farmers, marina operators, and other businesses reduce pollution that runs into the Bay and its tributaries after rainfalls; and help restore habitats along the waters' edge to keep pollutants from reaching streams, lakes and coastal waters. The \$8 million investment in drinking water protection will allow the Rhode Island Water Resources Board to permanently protect groundwater and public drinking water supplies, including future well sites, to accommodate residential demand and economic development.

While water quality is much improved after 30 years of regulation of large discharges, reducing combined sewer overflows, nutrients from wastewater treatment facilities and the many thousands of remaining small and widely spread sources of pollution and restoring water quality remains a challenge. In a March 2004 Report, The Finance Panel of the Governor's Narragansett Bay and Watershed Planning Commission has initially identified over \$1.4 billion in long-term funding necessary for the completion of infrastructure improvements that are needed to maintain and improve water quality within Narragansett Bay and the watersheds which constitutes the majority of the state. The panel report notes that this amount does not include all foreseeable infrastructure investments necessary to meet all water quality goals.

D. Special State Concerns and Recommendations

1. State Concerns

a. Management of Narragansett Bay and its Watershed

State laws were revised in 2004 to formalize a process for coordinating and planning for the protection and restoration of Narragansett Bay and the promotion of sustainable water-based businesses. This followed an examination of Bay issues conducted by the executive and legislative branches in response to the fish kill in Greenwich Bay and beach closures that occurred during 2003. The Rhode Island Bays, Rivers and Watersheds Coordination Team and advisory committees were formed to support the development of a systems-level plan and budget for Bay and watershed management. A draft of the systems-level plan is expected in the spring of 2008. For more information, see http://www.dem.ri.gov/bayteam/index.htm.

b. Narragansett Bay – Nutrients and Dissolved Oxygen

Previous monitoring projects have identified impacts of nutrient loadings to the Bay. Studies in the Providence River suggest that long-standing dissolved oxygen problems are linked to the level of nitrogen inputs to the upper estuary. Hypoxic conditions can adversely affect a variety of fish and shellfish species; with the extent of adverse impact influenced by the timing, frequency and duration of the hypoxic conditions. WWTFs are the most significant source of nutrients to upper Bay areas. Two monitoring programs, the fixed-site network which provides continuous data, and dissolved oxygen surveys which provide broader spatial coverage, have generated information which indicates that low dissolved oxygen levels continue to cause impairments in the upper Bay and Greenwich Bay. In this reporting cycle, RIDEM used the data to designate an additional 7.62 sq. miles of Narragansett Bay as impaired due to hypoxia. The data has been used in combination with other information to develop a phased plan for implementation of WWTF improvements to reduce nitrogen loadings based on consideration of implementation costs, analysis of the performance of available technology, and estimates of water quality improvements from experimental data. This implementation plan reflects a goal of achieving a 50% reduction from the 1995-1996 WWTF loadings as recommended by the Governor's Narragansett Bay and Watershed Planning Commission (2003) and as required by law (RIGL 46-12).

By 2006, improvements at 8 WWTFs resulted in a 35% reduction in nitrogen loadings from the 11 Rhode Island facilities contributing to the upper Bay based on current WWTF flows. Two of these eight facilities (NBC Bucklin Point and Woonsocket) require additional modifications to achieve their permit limits of 5 mg/l. Status of the three remaining facilities is as follows: NBC Fields Point is in the process of designing upgrades to achieve 5 mg/l (seasonal); East Providence has submitted a facilities plan to RIDEM and limits for the Warren WWTF are anticipated. To further control loadings to the Seekonk River, RIDEM has advocated strongly for comparable reductions from several Massachusetts WWTFs located upstream on the Blackstone and Ten Mile Rivers,

the largest of which is the Upper Blackstone Water Pollution Abatement District WWTF that serves the Worcester area.

In addition, the Town of Westerly completed construction of nutrient upgrades in October 2003, to reduce their nitrogen loading to Little Narragansett Bay.

c. Combined Sewer Overflows (CSOs) – Upper Narragansett Bay

The major impairment of use in Narragansett Bay results from bacterial contamination. Clearly, the most significant sources are the combined sewer overflows that discharge in the Providence metropolitan region into the upper bay or its tributaries. Significant portions of the estuary area temporarily closed to shellfishing following rainfall events of one-half inch or more. A previous inventory identified eighty-six CSO outfalls which discharge to the Providence River or its tributaries. The Narragansett Bay Commission (NBC) has eliminated sixteen CSOs by plugging the discharge pipes. As a result, the number of active CSOs in the NBC system has been reduced to 70. The NBC's Wet Weather Facility located at the Fields Point WWTF provides primary treatment for up to 123 MGD of wet weather flow.

Following an extensive stakeholder process, NBC has finished a system-wide CSO facilities plan and begun implementation of Phase I which includes a main tunnel, two stub tunnels and an upgrade to the Bucklin Point facility. Prior to initiating Phase II and III, the group determined additional evaluations, including water quality monitoring studies, were desirable. The Stakeholder Group will continue to monitor progress on the CSO abatement strategy.

The NBC completed and received RIDEM approval of all final designs for the Phase I CSO facilities, which include the Main Spine Tunnel, Near Surface Facilities, the Bucklin Point wet weather treatment facility and Drop and Vent Shafts. Construction of the tunnel is complete and work is continuing on other system components. Current plans call for putting the tunnel into operation in the fall of 2008.

d. Monitoring Needs

Through the 305(b) assessment process, RIDEM identified gaps in available water quality data as a significant concern. While steps have been taken to expand monitoring, as this report indicates, the data gaps remain significant: 22% of lake acres and 51% of river miles are unassessed. Additionally, the scarcity of fish tissue contamination data is evident in this report. Finally, data currently used to support the assessment of surface waters may become outdated in the near future creating additional gaps on selected parameters such as toxics/metals.

OWR has completed a surface water monitoring strategy that was reviewed and endorsed by the RI Environmental Monitoring Collaborative (RIEMC) and Rhode Island Bays, Rivers and Watersheds Coordination Team.

The strategy consists of a mix of sampling designs organized to cost-effectively reduce data gaps while meeting the data needs of state water management programs. It includes fixed-site networks, adoption of a rotating basin approach to rivers to streams, targeted surveys and an expansion of the use of biological indicators. The framework reflects the partnerships and collaborations that occur among state, local and federal agencies, universities and colleges, other organizations and volunteers regarding monitoring activities. Consistent with the strategy and with support from the Coordination Team, between 2004 and 2007, RIDEM-OWR was able to expand the fixed-site network in Narragansett Bay, initiate the rotating basin approach to sampling rivers and streams, expand the streamflow gage network and renew regular monitoring of the Blackstone and Pawtuxet Rivers by the United State Geological Survey (USGS). Additional resources will be required to fully implement a comprehensive monitoring program. The strategy will be periodically updated to support an adaptive management approach to water resource protection and restoration.

e. Watershed Restoration – Developing TMDLs

Restoring the quality of rivers, lakes and coastal waters to support their designated uses continues to be a state priority. Rhode Island's 2008 303(d) list includes 112 waterbody listings (accounting for 142 Assessment Units) for a range of impairments - with the most common involving bacteria, nutrients, and metals. In a majority of the impaired waters, the absence of point source discharges indicates that nonpoint sources of pollution are likely the predominant management concern. Working within available resources, RIDEM and its partners and contractors are conducting assessments of impaired waters pursuant to an aggressive schedule that now extends to 2022. The assessments and corresponding restoration plans, known as Total Daily Maximum Load (TMDLs), provide the technical basis for investing in pollution abatement. To date (March 2008), RIDEM has completed TMDLs addressing impairments in 74 waterbodies and is working on plans for another 21 waterbodies. The 2008 303(d) list which utilizes for the first time, the Integrated Report format reflects this progress in the large reduction in the number of waterbodies included in the 2008 303(d) list as compared to the 2006 list (162 waterbodies). Waterbody impairments for which TMDLs have been completed and approved by EPA have been delisted and are now included in Category 4A.

While RIDEM has made considerable progress in developing TMDLs, accomplishing actual restoration remains a significant challenge. Given the significant contributions of stormwater and nonpoint sources to the identified impairments, responsibility for implementation of TMDLs largely falls upon municipalities. To support local implementation, RIDEM is giving priority to TMDL-related projects in the distribution of nonpoint abatement grants. However, it is clear that additional resources are needed in order to meet the demands of the TMDL mandate. The needs include funding for assessment, local capacity building, local implementation projects and program coordination.

f. Nonpoint Source Pollution – Septic Systems

Nonpoint pollution sources are suspected of being the major contributor in a majority of the impaired water bodies included on Rhode Island's 303(d)list. Septic systems - either failed or substandard - are recognized as one of the leading NPS problems in the state – contributing nutrients, bacteria and potentially viruses to both coastal and inland waters. Of the estimated 157,000 septic systems in the state, over 50,000 are suspected of being inadequate. Consistent with the Nonpoint Source Pollution Management Plan, a multi-faceted strategy has been pursued to prevent and abate pollution from septic systems. Key components of the strategy include: (1) licensing of ISDS designers and related regulatory reforms, (2) institution of soil-based siting approach, (3) expanded use of innovative and alternative (I & A) technologies; (4) establishment of local wastewater management programs, (5) providing financial assistance for upgrades of septic systems via the Clean Water Finance Agency (CWFA) and (6) expansion of public education and outreach; e.g. promote proper system maintenance. As a result of grants provided by RIDEM, twenty-three (23) of the 27 communities which rely significantly on septic systems are now developing or implementing local wastewater management programs. Continued implementation of program initiatives to encourage the upgrade and replacement of inadequate septic systems will remain a priority. Legislation adopted in 2007 mandates that RIDEM develop new rules to govern the phase out and the continued reliance on cesspools in selected environmentally sensitive areas of the state. RIDEM also recently adopted revisions to its regulations that require advanced treatment for on-site wastewater treatment systems to control the discharge of nitrogen in certain sensitive coastal watersheds.

g. Nonpoint Source Pollution – Stormwater Management

Untreated stormwater discharges constitute a second major NPS pollution concern in RI. Runoff from a wide range of land uses, e.g. industrial, urban, suburban, and agricultural can contribute to water quality degradation. Given the density and pattern of development in the state, strategies to address stormwater management must involve both prevention and abatement; e.g. retrofit programs. With the implementation of Phase II stormwater requirements (see RIPDES), RIDEM expects an increased demand for both technical and financial assistance from local entities. RIDEM was able to distribute \$900,000 in planning grants to 36 municipalities to develop local stormwater plans. With passage of the 2004 bond issue, RIDEM has been able to distribute state grants to enhance local capacity to implement stormwater management through equipment purchases and support for illicit detection work. Additional local needs include, among others, improved guidance on BMPs, training and technical assistance related to Phase II, and continued financial assistance to build and implement local stormwater programs.

Legislation adopted in 2007 designates low impact development (LID) as a primary means to reduce the generation of stormwater from future development. RIDEM, in collaboration with CRMC, is in the process of updating the state's stormwater design manual which will provide technical guidance on stormwater BMPs including the application of LID. Future stormwater management requirements will place a greater emphasis on effectively treating the stormwater before discharge or infiltration. Additionally, from the prevention perspective, there is a need to develop the local planning capacity to allow application of

innovative land use controls, including conservation development and LID, which may have the benefit of reducing runoff. To be most effective, stormwater management strategies should be considered in the context of watersheds. RIDEM expects the development of TMDLs to continue to provide an important means to identify and prioritize stormwater abatement projects that are needed to accomplish watershed restoration goals.

h. Low Flow Impacts - Hydromodification/Withdrawals

Low flow characteristics of streams are important elements in the planning and developing of water resources, especially with respect to water supply and wastewater discharge. Planners and managers in Rhode Island are concerned that excessive withdrawals of water from certain streams or adjacent aquifers could severely impact the quantity and quality of stream water available during low flow periods. Information on flow levels of streams is readily available at locations where streamflow data have been systematically collected for a number of years by the U.S.G.S. The network of stream gages has been expanded from 22 to 28.

Unlike our neighboring states, Rhode Island does not have a separate water withdrawal permitting system to regulate water withdrawals. Conditions may be placed on new projects involving withdrawals as a result of applying state wetlands or water quality regulations. Impacts to the aquatic habitat occur due to loss of riverbed area covered by water, receding wetlands, loss of vernal pools and inadequate instream water depth for a healthy, reproducing natural fish population. Additionally, lower flows increase pollutant concentrations downstream of dischargers and where discharge limits had been based on certain flow assumptions, the limits may no longer prove protective.

RIDEM has begun development of an approach to improve management of water withdrawals to prevent adverse impacts to streamflows. Through a watershed-based approach, the allowable withdrawal from rivers and streams are identified. The new approach is intended to identify those watersheds or portions of watersheds where adequate streamflows will support additional withdrawals as well as those which have constraints to further withdrawals. The approach is intended to streamline permitting of new withdrawals while also being protective of aquatic ecosystems.

i. Constraints on Funding Municipal Pollution Abatement Needs

The special concerns identified above coupled with the expanding eligibility's of the State Revolving Fund (SRF) program will place a greater need for an increase in the amount of SRF monies allotted to the State. The Annual Project Priority Lists regularly show water pollution abatement needs totaling over \$600 million. In addition, the 2000 Needs Survey reported a documented total of \$1.38 billion in wastewater needs for Rhode Island over the next 20 years. As we implement Phase II of the Storm Water Program, the needs for stormwater and nonpoint source will significantly increase over the \$32 million presently indicated on the Needs Survey. Presently, SRF capitalization grants to Rhode Island are averaging only around \$10 million per year.

In addition to the SRF, grants have served as important financial incentives for both water quality and habitat restoration projects. The state also needs to provide assistance to address municipal needs with respect to the implementation of programs at the local level. Key areas of need include stormwater management, on-site wastewater management, land use planning and habitat restoration. The state needs to continue to support a range of financial incentives in order to be successful.

j. Sediments – Toxics and Dredging

Toxics have been a significant concern historically in Rhode Island waters, particularly in the Upper Bay and urban rivers. However, with the effective implementation of industrial pretreatment at WWTFs, total metal loadings to surface waters from WWTFs have fallen dramatically. For example, the NBC documented a 93% decline in effluent metal loadings between 1981 and 1995. While surface waters have benefited from such improvements, the historical, long-term industrial use of Rhode Island's urban rivers have left a challenge with respect to toxic contamination of sediments. Sampling of sediments in the Woonasquatucket River watershed confirmed the presence of dioxin at elevated levels. Subsequently, the EPA expanded its assessment and eventually designated selected areas along the river on the National Priorities List (NPL). Unfortunately, the extent of sediment contamination in all RI urban rivers is not yet fully characterized and it remains a concern warranting future attention.

The presence of toxics in sediments makes the process of locating dredge disposal sites even more challenging. The ACOE has initiated the dredging of the Providence River shipping channel. Designated dredge disposal areas have been identified for this project and there are plans to allow other smaller dredging projects to utilize some of the sites prior to their final capping. CRMC has been tasked by the legislature to prepare a statewide dredging plan, which would address the long-term routine dredge disposal needs of marinas, etc. OWR will be involved in all dredging projects to insure that water quality impacts will be minimized.

k. Habitat Restoration – Coastal and Inland

Habitat restoration has become increasingly important on the national and local level, especially as studies across the country reveal how much of these resources we have lost or degraded. Here in R.I., we have lost 37% of all coastal wetlands that existed in colonial times (from 102,000 acres to 65,000 acres). Areas of the Bay that were once covered with eelgrass beds, such as Greenwich Bay, now have none. Recent studies conducted by the NBEP with other partners estimate that there are only about 50 acres of eelgrass left in a bay that once had extensive beds. The loss of freshwater wetland habitat is not as well quantified. Both freshwater wetlands and coastal marshes have been impacted from nonpoint source pollution and sedimentation as well as lost to land development. But agencies, organizations, politicians, and citizens are responding to this problem at all levels. State agencies are collaborating with a wide range of partners to develop habitat restoration strategies for coastal habitats as well as freshwater

wetlands. Mapping and prioritization projects are in various stages of completion for coastal and inland habitats. Nearly 100 specific restoration opportunities have been mapped and in recent years an increased number of projects have been completed. CRMC has distributed \$250,000 in FY2003 to support 7 restoration projects and will be awarding grants again in FY2005. More funding is needed to facilitate habitat restoration and evaluate over time the ecological success of the projects.

2. Recommendations

The following list of recommendations outlines general actions that are deemed necessary to achieve the objectives of the CWA in Rhode Island waters.

- a. The State Revolving Fund (SRF) has successfully become the major source of funding for municipal wastewater treatment and sewerage projects in Rhode Island. The State's 2000 Needs Survey identified \$1.38 billion in wastewater construction over the next twenty years. This significantly exceeds the funds available through the SRF including leveraging. In order to meet these projected needs, greater funding of the SRF is necessary.
- b. The cost of Combined Sewer Overflow mitigation represents a major portion of the future wastewater needs. Special funding, dedicated to CSOs, is needed to supplement annual SRF appropriations to facilitate the implementation of CSO abatement. These special funds should be administered through the SRF program to take advantage of the leveraging abilities of the SRF program.
- c. The nutrient reduction strategy for the Upper Bay should be fully implemented to improve water quality.
- d. Municipalities should continue to receive direction and assistance in achieving adequate levels of Operations and Maintenance to maintain the WWTFs constructed under the Clean Water Act (CWA).
- e. Expansion of water quality monitoring to provide data for assessment of water quality of surface waters (both fresh and salt waters), including dissolved oxygen, nutrients, and biological parameters is needed in Rhode Island. Additional state funding is needed to fully implement the RI Water Monitoring Strategy. The RIEMC should be supported in its efforts to improve coordination and collaboration among monitoring programs.
- f. Waters which fail to support designated uses should be further evaluated and restored through the development of TMDLs. Financial assistance for pollution abatement, such as the Bay and Watershed Restoration Fund, should be renewed as needed and targeted to support watershed restoration.
- g. All communities which rely significantly on septic systems should develop and implement a local wastewater management program which provides technical or financial assistance and oversight as appropriate to address system maintenance, repair, and replacement needs in the community.

- h. The State should implement mandatory cesspool phase-out in environmentally sensitive areas and also continue to encourage the voluntary phase out of cesspools. Where sewers are available, the state should compel mandatory hook-ups.
- i. RIDEM should continue to review and approve innovative and alternative technologies for on-site wastewater disposal and promote their appropriate application. A more systematic means to track the maintenance requirements of such systems and their performance over time needs to be developed. Use of nitrogen-removal systems should be mandated in sensitive environmental areas.
- j. The statewide plan for disposal of septage should be periodically reviewed to ensure sufficient capacity to meet demands for disposal including during peak periods.
- k. A statewide comprehensive stormwater management strategy needs to be developed to insure the adequate control and treatment of runoff from both new and existing land uses. Integral to the strategy should be the application of low impact development techniques for new and redevelopment. The strategy should address coordination of stormwater-related permitting, the implementation of local stormwater management programs including Phase II requirements, and address the financial and technical assistance needs of local entities.
- l. State support of growth management and nonpoint source pollution control efforts is necessary to prevent further water quality degradation to surface and ground water resources from stormwater runoff, septic systems, and other diffuse sources of pollution associated with development. Growth management strategies are needed to avoid exceeding sewerage system capacities in communities subject to development pressures. The state should continue to provide tools and training to assist municipalities in managing the environmental impacts of growth and provide incentives for communities to build local capacity to take advantage of innovative land use controls among other strategies.
- m. Statewide policy/guidance needed in the areas of water conservation and water use (water withdrawals and out-of-basin transfers in relation to water/habitat quality). Work should also continue on the development of the new approach to water withdrawal standards.
- n. The EPA should continue to foster "pollution prevention" and "source reduction" programs. The EPA should work with industrial trade groups to publicize "success stories" and develop implementation strategies.
- o. EPA, RIDEM and others should work together to promote compliance with the no discharge designation granted for Rhode Island coastal waters.
- p. Implementation of the state groundwater protection strategy should be continued with an emphasis on providing assistance to foster local protection programs and continued policy development to assure consistency and effectiveness among state regulations.
- q. State and local governments must work cooperatively via the Wellhead Protection Program and Source Water Assessment Program to effectively prevent the degradation of groundwater resources that support drinking water supply uses.

State capabilities to provide technical and financial assistance should be expanded to meet the needs of local governments and water suppliers.

- r. Additional assessment is needed to determine the extent of nitrate contamination in groundwater throughout Rhode Island. Where elevated nitrogen concentrations have been detected in areas of active agriculture, additional research is needed to identify or refine the best management practices needed to reduce pollutant loading.
- s. Discharges that pose a high risk for adversely affecting groundwater quality should continue to be eliminated under the closure procedures administered by the Underground Injection Control (UIC) Program. Best management practices should be encouraged at facilities to minimize pollution risks.
- t. RIDEM should continue to pursue improvement to data management systems to allow more effective use of data and information and improve public access to such information. The new water quality database SWIMS should be fully implemented and enhanced to facilitate public access via the internet. Where appropriate, linking databases via a common geographic identifier should continue to be pursued.
- u. Rhode Island should develop a statewide strategy to protect and restore wetland resources. The framework would reflect both regulatory and non-regulatory activities with recommendations on improving protection or restoration.
- v. RIDEM should continue to work with partners to secure a reliable and sustainable source of funding to support habitat restoration projects. A freshwater habitat restoration program should be institutionalized. State and local funds should be used to leverage federal funds that are or may become available for such purposes.

CHAPTER 3 SURFACE WATER MONITORING AND ASSESSMENTS

A. Assessment Units

The waters of the state have been assigned to an assessment unit (AU), which refers to a waterbody or waterbody segment. Each assessment unit has been assigned an identifying number, referred to as a waterbody ID number. (Approximately 90% of river miles and 90% of lake acres and 100% of estuarine square miles have been assigned a waterbody ID number.) These identifying numbers are unique to the waterbody to allow for tracking of assessment information and indexing in RIGIS (Rhode Island Geographic Information System) for mapping purposes. The state tracks and assesses surface waterbodies visible on a 1:24,000 scale map (USGS topographic map). In some cases the entire waterbody is considered as one AU, which is generally the case for lakes in the state. In other cases, the waterbody is segmented into several AUs. This is the situation for most rivers and estuarine waters. Waters are segmented to reflect classification changes, hydrologic drainage basin, assessment changes, land use changes, and shellfish growing area status. Waters are also segmented to differentiate among waterbody types (lake vs. river vs. estuarine). There are, however, AUs for river segments that include run-ofthe-river lakes (impoundments/reservoirs) along the course of the river segment. The length or size of each AU is estimated by RIGIS. Due to refinements in software, estimates of AU size may vary slightly from year to year. Assessments are conducted on each individual assessment unit. Water quality data collected within an AU is considered to be representative of the entire AU unless and until more recent data or information indicate otherwise.

As shown in Table 1, for the 2008 cycle, RIDEM is tracking 872 AUs.

Waterbody Type	Total Size in the State at 1:24,000	Total Size Tracked	Total Number of Assessment Units Tracked	
Rivers and Streams	1,498 Miles	1,357.24 Miles	506	
Lakes and Ponds	20,917 Acres	18,877.37 Acres	237	
Estuarine	158.53 Square Miles	158.53 Square Miles	128	
Coastal Shoreline	78.62 Miles	78.62 Miles	1	
		Total	872	

The unique identifying number for each AU is based upon the Basin and Subbasin within which each AU is located. For this purpose, the state has been divided into 10 major Basins: Blackstone, Woonasquatucket, Moshassuck, Ten Mile, Thames, Pawtuxet, Narragansett, Pawcatuck, Westport, and Coastal. Each ID number begins with "RI" to indicate that this waterbody is located in Rhode Island. The next four digits indicate which Basin the waterbody is located within. The next three digits indicate which subbasin the waterbody is located within. The next letter is an indication of the waterbody type where an "R" is for river, "E" is for estuarine, "L" is for lake, and "C" is for coastal shoreline. The last two digits represent the unique number for the waterbody. There may be a letter following the last two digits which represent the segment of that waterbody. For example, RI0008040R-03A represents the Pawcatuck River Basin (RI0008), Wood River Subbasin (040), a river waterbody type (R), Brushy Brook (03), segment A of the brook. A listing of most waterbodies/AUs and their waterbody ID numbers can be found in Appendix A of the RI Water Quality Regulations.

B. Monitoring Program

The Rhode Island Water Monitoring Strategy (http://www.ci.uri.edu/Projects/RI-Monitoring/Docs/DEM WQ Oct 14 05.pdf) outlines and documents the surface water monitoring and assessment programs that are needed for the state to achieve its goal of comprehensively assessing its waters. The RIDEM Office of Water Resources (RIDEM-OWR) has a primary role in implementing this strategy by both conducting monitoring programs and supporting monitoring by other entities. Collectively, the monitoring programs are aimed at gathering the ambient water quality to assess water quality conditions and support management decision-making. Among many applications, the data generated are used in establishing and reviewing the state's water quality standards, measuring progress toward achieving the state and federal water quality goals, and supplying information for use in development of permit limits for wastewater discharges and Total Maximum Daily Loads (TMDL's). A mix of monitoring strategies is employed to collect data from estuarine waters, freshwater rivers and streams, and lakes and ponds.

1. Estuarine and Coastal Monitoring Programs

Management needs pertaining to coastal waters, including Narragansett Bay, influence the selection of monitoring approaches. Efforts to measure water quality in Narragansett Bay on an on-going basis are relatively recent with several key programs established only in the last decade. Current approaches constitute variations of fixed-site sampling designs with different locations, parameters and sample frequency being employed to support specific program needs. The programs are coordinated and in some cases designed to compliment each other to provide both spatial and temporal information. The adoption of a new criteria for dissolved oxygen (DO), which incorporate variable time periods of exposure to hypoxia, has emphasized the need for collection of continuous measurements of DO and related parameters. In addition to surveys pertaining to management of marine fisheries, the key components of the state's approach for monitoring coastal water quality include: (1) fixed station network, (2) dissolved oxygen surveys; (3) bacteriological monitoring (fixed-stations); and (4) beach monitoring program. These efforts are in some areas enhanced by volunteer-based monitoring. For more information on these programs see the 2006 305(b) Report (http://www.dem.ri.gov/pubs/305b/index.htm).

2. Freshwater Monitoring Programs

With respect to Rhode Island's freshwaters, prior 305(b) reports documented significant gaps in available data, especially with respect to rivers and streams. As a result, the 2005 RI Water Monitoring Strategy recommended both modifications to existing programs and an expansion of effort to reduce data gaps.

To address large data gaps, RIDEM adopted a rotating basin approach to sampling rivers and streams in 2004. The approach integrates biological, chemical and physical monitoring to produce a more meaningful characterization of water quality conditions across a watershed. In terms of spatial scale and design, the sampling design involves an intensive data collection effort conducted at the 10-12 digit HUC watershed scale (Figure 1). Using a geometric design, stations are initially located to cover the basic layout and character of the watershed without being preoccupied by either point or nonpoint source pollution concerns. This provides an unbiased assessment of all influences on water quality. Stations then are added based upon management concerns; e.g. knowledge of pollution sources to provide additional needed data. When fully

implemented, a portion of the state's watersheds would be sampled annually on a schedule aimed at covering the entire state every five years. In 2004, this approach was piloted in the Wood River watershed and has been applied since to other watersheds as indicated in Figure 2. The Department will initiate monitoring in the Branch sub-basin and urban rivers during 2008. Coupled with this rotating basin approach is the continuation of biological and chemical data collection from fixed-stations on the state's largest rivers. For more information on the freshwater monitoring programs see the 2006 305(b) Report (http://www.dem.ri.gov/pubs/305b/index.htm).

In addition, for long term trend monitoring, RIDEM re-instituted water quality monitoring via an agreement with the USGS on the Blackstone and Pawtuxet Rivers. Five stations on these rivers are monitored monthly for a number of parameters. This data is important in estimating pollutant loadings to Narragansett Bay.

With respect to lakes, RIDEM relies primarily on the data from the University of Rhode Island Watershed Watch Program which coordinates the volunteer-based monitoring of lakes throughout the state.

C. Data Sources

As noted in the CALM, RIDEM strives to consider all readily available water quality data and related information in developing the Integrated Lists. In determining if data are appropriate, RIDEM considers quality assurance/quality control, data quality objectives, monitoring design, age of data, accuracy of sampling location information, data documentation and data format (hard copy versus electronic).

The primary source of data generated for assessments is developed from programs consistent with the Water Monitoring Strategy and as described in Chapter III.A of the 2006 305(b) Report (http://www.dem.ri.gov/pubs/305b/index.htm). There is a variety of data generated by programs outside of the Water Monitoring Strategy framework. This includes data generated by special projects, research, volunteer efforts, and the federal government. RIDEM is interested in all such data and gives it consideration but the applicability to the assessment process may be limited by the sampling design and data quality objectives of those projects. That data, because it generally has not been collected for assessment purposes, may be limited for application in assessments due to the frequency of sampling, indicators collected, number of samples, etc. The data quality objectives outlined in the CALM are used to allow RIDEM to determine, in a consistent manner, whether this data can be used to make determinations about the water quality attainment status.

The Department actively solicited submittal of such data and information for consideration in developing the 2008 Integrated Report. In addition to the monitoring programs described within the 2006 305(b) Report, the Department only received data from the Providence Water Supply Board for consideration in the development of the 2008 water quality assessments. The data used to generate the information for this report are generally from 2002 through 2006, however, some data collected in 2007 was available for incorporation as well.

D. RI Consolidated Assessment and Listing Methodology

decision making process for assessing the quality of surface waters in accordance with requirements of Section 305(b) and for generating the list of impaired waters in accordance with requirements of Section 303(d). The Methodology describes the quality of data necessary to be used in the assessment and listing process, and how that data and information are then interpreted to arrive at an assessment of water quality for placement in one of the 5 Integrated Report Categories. The Methodology is envisioned to be a dynamic process that will evolve as the state's Water Monitoring Strategy is implemented. The Methodology will be modified, as appropriate, to accompany subsequent Integrated Reports.

Figure 1 Proposed Watershed Grouping to Support the Rotating Basin Approach (from the RI Water Monitoring Strategy, September 2005)

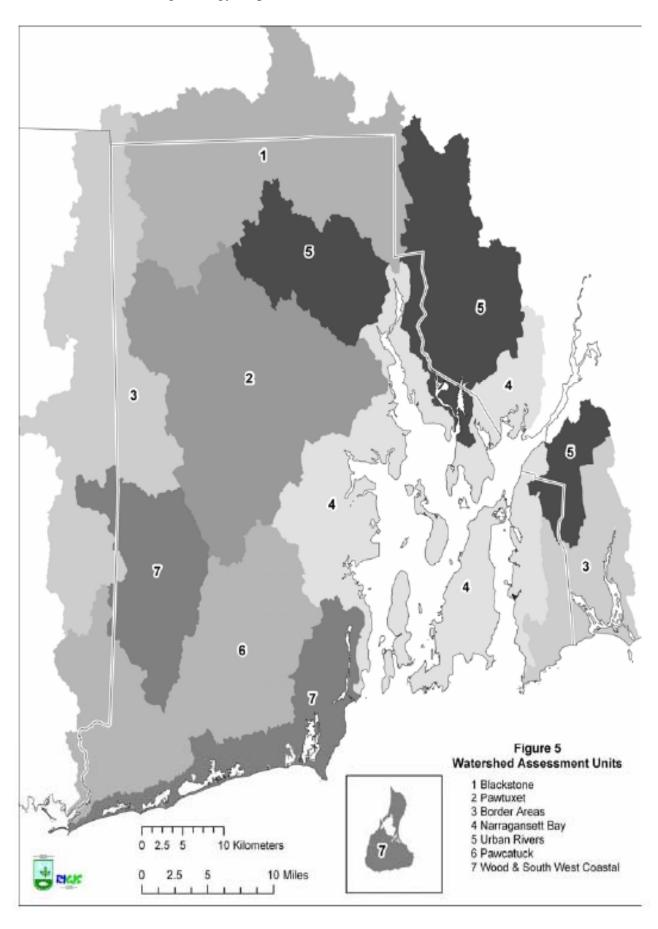
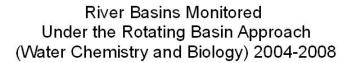
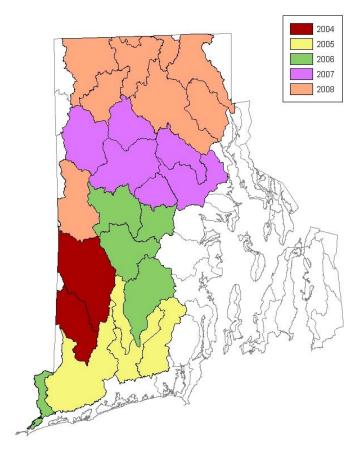


Figure 2 Rhode Island's Rotating Basin Approach Schedule 2004-2008





FY2004	FY2005	FY2006	FY2007	FY2008 *	FY2009 *
Upper Wood River	Chipuxet River	Big River	Regulating & Moswansicut Res.	Clear River	Eastern Border Areas
Lower Wood River	Beaver River	Flat River Res.	Ponagansett & Barden Res.	Chepachet River	Western Border Areas
	Upper Pawcatuck River	S. Branch Pawtuxet	Scituate Res.	Branch River	Narragansett Bay Tribs
	Pawcatuck River Mainstem	Queen River	N. Branch Pawtuxet River	Blackstone - West	Hunt River
		Lower Pawcatuck River	Pocasset River	Blackstone - Peters	Greenwich Bay
			Pawtuxet River Mainstem	Woonasquatucket Rv.	
				Upper Moosup	
				Moshassuck River	

^{*} Inclusion of all rivers listed is contingent upon available resources.

E. Assessment Results by Integrated Reporting Categories

Due to the different tracking and reporting format for the Integrated Report, the water quality assessment results are not directly comparable to those presented in previous 305(b) State of the State's Waters Reports. However, the new reporting format allows for a more comprehensive tracking of assessment information which will assist in addressing data gaps and directing water quality monitoring efforts.

For the 2008 cycle, as a step toward comprehensively assessing the state's waters, a number of waters (rivers and lakes) which had not previously been tracked for assessments, were assigned a waterbody ID number (assessment unit, AU). For rivers, 540 miles and 190 new AUs were added. For lakes, 383 acres and 36 new AUs were added. Approximately 90% of the river miles and lake acres, and 100% of the estuarine square miles and coastal shoreline miles in the state (at a scale of 1:24,000) have now been assigned waterbody ID numbers and are tracked for assessments. Those waters not included generally consist of very small ponds or very small streams many of which may not sustain permanent flows.

Table 2 shows the summary of assessment units (waterbody IDs) for each Category and by waterbody type. Most assessment units in the state fell into Category 3 – Insufficient or no data to assess any designated use. TMDLs have been finalized and approved by EPA for 56 assessment units (Category 4A). No waterbodies fell into Category 4B. Most of the waterbodies in Category 4C are for impairments associated with the presence of invasive species of aquatic plants and/or animals. During 2007, in a reflection of the growing interest in this management issue, RIDEM, as well as the URI Watershed Watch and Rhode Island Natural History Survey, devoted efforts to surveying for aquatic invasive (AI) plants. The resulting data indicated that aquatic invasive plants are likely a widespread occurrence in freshwater lakes. RIDEM confirmed the presence of AI plants at 79% of the 43 locations it surveyed (lakes and rivers).

The Category 1-4 Lists can be found in Appendices B-F. The Category 5, 303(d) List of Impaired Waters can be found in Appendix G.

Table 2 Assessment Unit Category Listing Summary

	Waterbody Type				Totals
Category	Estuarine Waters	Rivers	Lakes	Coastal Shoreline	(AU/WBID#s)
1	15	1	1	0	17
2	61	80	51	1	193
3	3	331	97	0	431
4A	6	21	29	0	56
4B	0	0	0	0	0
4C	2	2	30	0	34
5	41	71	29	0	141
Totals	128	506	237	1	872

Table 3 shows the category listing summary for each waterbody type. Table 4 summarizes the Category listing information by Basin.

Table 3 Category Listing Summary by Waterbody Type

Table 3 Category I	Table 3 Category Listing Summary by Waterbody Type				
	Rivers and Streams				
	1,498 total river miles in the state				
	1357.24 river miles tracked				
Category	Total Size of Tracked Miles	% of Total Miles Tracked		% of Total State Miles	
1	0.21	0.02		0.01	
2	405.41	29.87		27.06	
3	617.48	45.50		41.22	
4A	49.88	3.67		3.33	
4B	0.00	0.00		0.00	
4C	23.50	1.73		1.57	
5	260.77	19.21		17.41	
		nd Ponds			
		e acres in the state			
	18,877.37 tracked for 20				
Category	Total Size of Tracked Acres	% of Total Acre	s Tracked	% of Total State Acres	
1	109.36	0.58		0.52	
2	7494.39	39.70		35.83	
3	2532.37	13.41		12.11	
4A	3243.02	17.18		15.5	
4B	0.00	0.00		0.00	
4C	3890.01	20.61		18.60	
5	1608.23	8.52		7.69	
Estuarine Waters					
158.53 square miles in the state					
	158.53 square miles tracked				
Category	Total Size of Tracke		% of Tot	al Square Miles Tracked	
1	59.54		37.56		
2	42.56			26.85	
3	0.13		0.08		
4A	2.48		1.56		
4B	0.00			0.00	
4C	0.90		0.56		
5	52.93			33.39	
		Shoreline			
	78.62 miles in the state				
	78.62 miles tracked for 2008 assessments (100%)				
Category			% of	Total Miles Tracked	
1	0	-		0.00	
2		78.62		100.00	
3	0			0.00	
4A	0		0.00		
4B	0		0.00		
4C	0		0.00		
5	5 0			0.00	

Table 4 Category Listing Summary by Basin Name

Category	Waterbody Type	Waterbody Size	Number of AU
	Blackston	ne River Basin	
2	FRESHWATER LAKE	1167.17 acres	14
2	RIVER	22.39 miles	8
	FRESHWATER LAKE	485.20 acres	14
3	RIVER	128.30 miles	57
	FRESHWATER LAKE	695.69 acres	6
4C	RIVER	9.74 miles	1
	FRESHWATER LAKE	298.97 acres	3
5	RIVER	37.62 miles	12
		Waters Basin	12
	ESTUARY	0.90 sq. miles	3
1	RIVER	0.21 miles	1
	COASTAL SHORELINE	78.62 miles	1
	ESTUARY	34.62 sq. miles	30
2	FRESHWATER LAKE	293.11 acres	7
	RIVER	23.04 miles	7
	ESTUARY	0.12 sq. miles	2
3	FRESHWATER LAKE	411.44 acres	23
3	RIVER	76.45 miles	60
	ESTUARY		5
4A		1.52 sq. miles	
4A	FRESHWATER LAKE	314.51 acres	2
	RIVER	9.47 miles	6
4C	ESTUARY	0.90 sq. miles	2
	FRESHWATER LAKE	81.97 acres	3
5	ESTUARY	1.17 sq. miles	6
3	FRESHWATER LAKE RIVER	116.79 acres 9.86 miles	4
		ck River Basin	4
2	FRESHWATER LAKE	82.82 acres	1
	FRESHWATER LAKE		
3		17.63 acres	5
4C	RIVER FRESHWATER LAKE	20.93 miles 129.03 acres	1
4C	FRESHWATER LAKE	23.84 acres	1
5	RIVER	16.95 miles	3
		ansett Basin	3
1	ESTUARY	58.64 sq. miles	12
1	ESTUARY	7.94 sq. miles	31
2	FRESHWATER LAKE	•	
4		809.12 acres 4.51 miles	6
	RIVER ESTUARY	0.01 sq. miles	3
3			
3	FRESHWATER LAKE	85.03 acres	7
	RIVER	94.90 miles	84
1 4	ESTUARY	0.95 sq. miles	1
4A	FRESHWATER LAKE	862.68 acres	6
10	RIVER	27.98 miles	13
4C	FRESHWATER LAKE	408.29 acres	6
~	ESTUARY EDESLIWATED LAKE	49.65 sq. miles	31
-	FRESHWATER LAKE	180.29 acres	4
	RIVER	53.81 miles	18

Table 4 continued Category Listing Summary by Basin Name

	Pawcatuc	ck River Basin			
2	FRESHWATER LAKE	166.06 acres	4		
2	RIVER	149.73 miles	29		
3	FRESHWATER LAKE	402.18 acres	18		
3	RIVER	60.29 miles	33		
4A	FRESHWATER LAKE	1540.79 acres	15		
4C	FRESHWATER LAKE	1094.97 acres	2		
4C	RIVER	13.76 miles	1		
	ESTUARY	2.11 sq. miles	4		
5	FRESHWATER LAKE	265.77 acres	4		
	RIVER	75.39 miles	16		
	Pawtuxe	et River Basin			
1	FRESHWATER LAKE	109.36 acres	1		
2	FRESHWATER LAKE	4208.59 acres	10		
2	RIVER	144.80 miles	27		
2	FRESHWATER LAKE	887.07 acres	22		
3	RIVER	151.99 miles	62		
4.4	FRESHWATER LAKE	525.04 acres	6		
4A	FRESHWATER LAKE	777.46 acres	5		
_	FRESHWATER LAKE	387.26 acres	7		
5	RIVER	32.68 miles	9		
Ten Mile River Basin					
_	FRESHWATER LAKE	269.31 acres	4		
5	RIVER	6.25 miles	2		
	Thames	River Basin			
2	FRESHWATER LAKE	173.28 acres	5		
2	RIVER	35.90 miles	2		
2	FRESHWATER LAKE	223.31 acres	10		
3	RIVER	57.32 miles	22		
4C	FRESHWATER LAKE	437.19 acres	3		
_	FRESHWATER LAKE	40.89 acres	1		
5	RIVER	5.23 miles	1		
	Westpor	t River Basin			
2	RIVER	15.25 miles	1		
	Woonasquat	ucket River Basin			
	FRESHWATER LAKE	594.23 acres	4		
2	RIVER	9.79 miles	3		
	FRESHWATER LAKE	20.50 acres	2		
3	RIVER	27.30 miles	8		
4A	RIVER	12.43 miles	2		
4C	FRESHWATER LAKE	265.42 acres	4		
	FRESHWATER LAKE	25.12 acres	1		
5	RIVER	22.98 miles	6		

F. Rivers and Streams Water Quality Assessment

1. Designated Use Support

With the additional monitoring conducted under the state's new rotating basin approach as outlined in the Water Monitoring Strategy, 49% (740 miles) of the 1,498 river miles in the state have been assessed (data available to evaluate at least some designated uses), which is up from 2006 (42%, 626 miles). The majority of unassessed river miles in general include the many small headwater and intermittent streams of the state. With the additional monitoring data and new format for assessing water quality, only 0.03% of the river miles assessed (0.21 miles, one AU) are fully supporting all their designated uses. Approximately 45% (334 miles) of the river miles assessed are impaired for one or more designated uses and 35% (261 miles) of the river miles assessed have an impairment requiring TMDL development.

Table 5 shows that data was available to assess 606 river miles for swimming (primary and secondary recreational contact) use support. The data show that 60% (365.82 miles) fully support the swimming use, and approximately 40% (240.18 miles) are impaired for swimming use.

Data was available to assess 649.92 miles for aquatic life use support. The data show that 69% (451.52 miles) of the river miles assessed fully support aquatic life needs. Approximately 31% (198.40 miles) are considered impaired for aquatic life uses.

Data was available to assess approximately 50 river miles for fish consumption use support. The data showed that of the miles assessed, 20% (9.95 miles) fully support the fish consumption use and approximately 80% (39.58 miles) are considered impaired for fish consumption.

Seventy (70) rivers and/or river segments reviewed for this report are located within Drinking Water Supply systems. These 70 rivers/river segments represent 204.40 river miles. Almost all of these rivers/river segments (198.31 miles) are considered unassessed for drinking water use. This is because the Department of Health (HEALTH) only requires water quality data, to evaluate the source water, to be collected from the terminal reservoir of the system. The terminal reservoir is the location of the intake pumps. In general, sampling conducted elsewhere in the system has been determined by HEALTH to be too limited in scope to use in conducting a drinking water use assessment.

In accordance with the Water Quality Regulations, Class SB waters are designated for shellfish harvesting for controlled relay and depuration activities. Approximately 0.24 river miles fall into this classification and are considered not supporting the use.

Table 5 Individual Use Support Summary for Rivers and Streams (miles)

USE	Total Size	Size Assessed	Size Fully Supporting	Size Not Supporting	Size Not Assessed
Fish and Wildlife habitat (Aquatic Life)	1,357.24	649.92	451.52	198.40	707.32
Fish Consumption	1,357.24	49.53	9.95	39.58	1307.71
Swimming (Primary & Secondary Contact Recreation)	1,357.24	606.00	365.82	240.18	751.24
Public Drinking Water Supply	204.40	6.08	6.08	0.00	198.31
Shellfish Controlled Relay and Depuration	0.24	0.24	0.00	0.24	0.00

2. Causes and Sources of Impairment of Designated Uses – Rivers and Streams

Causes and sources of impairment for assessed river miles that do not fully support their designated uses are listed in Tables 6 and 7, respectively. Causes are those pollutants or other stressors that contribute to the actual or threatened impairment of designated uses in a waterbody. Sources are the facilities or activities that contribute pollutants or stressors, resulting in impairment of designated uses in a waterbody. In general, the actual sources of impairment are not determined (confirmed) until a TMDL (total maximum daily load) is conducted on the waterbody. As such, most of the sources noted are just potential (suspected) sources.

The way that the causes and sources are presented in Tables 6 and 7 is slightly different from previous 305(b) Reports due to the tracking and presentation of the data from the EPA Assessment Database (ADB). The ADB sorts and presents the causes and sources by major group categories and minor detail information. Some of the detail information appears in several group categories but the mileage is not double counted overall. The ADB should eventually enable increasingly accurate and consistent tracking of causes and sources as the data is stored and processed within this database in subsequent years.

Pathogens are the major cause of non support for rivers and streams. Sources appear to be point and non-point sources such as CSOs, seepage from failing septic systems, runoff during storm events and natural sources such as wildlife and waterfowl.

Another significant cause of non support for rivers and streams are biodiversity impacts. Impairment of the biological community on the wadeable streams around the state appears to be generally due to nonpoint sources of pollution such as runoff. The biological community impairments on the deeper rivers in the state appears to be due to both point and nonpoint sources of pollution.

For rivers, another noted cause of non support is from low level exceedances of the aquatic life criteria for metals. The sources are complex and vary from permitted industrial and municipal discharges to combined sewer overflows and storm drains. Another potential source which is not routinely evaluated and characterized is contaminated sediments. Nonpoint sources such as urban runoff and sources from

outside of the state's borders are also significant contributors of metals to Rhode Island rivers.

Table 6 Miles of Rivers and Streams Impaired by Various Causes

Cause Group/detail	Size (miles)
PATHOGENS	240.18
Enterococcus	40.04
Escherichia coli	10.66
Fecal Coliform	196.98
BIOLOGIC INTEGRITY (BIOASSESSMENTS)	111.77
Benthic-Macroinvertebrate Bioassessments	103.20
Aquatic Macroinvertebrate Bioassessments	12.58
BIOASSAYS	10.02
Ambient Bioassays Chronic Aquatic Toxicity	7.86
Whole Effluent Toxicity (WET)	2.16
OXYGEN DEPLETION	33.00
Oxygen, Dissolved	33.00
NUTRIENTS (Macronutrients/Growth Factors)	28.53
Phosphorus (Total)	28.53
TOXIC ORGANICS	24.35
Dioxin (including 2,3,7,8-TCDD)	8.42
Polychlorinated biphenyls	8.42
PCB in Fish Tissue	24.35
METALS	144.69
Cadmium	42.32
Copper	63.34
Iron	15.19
Lead	82.74
Mercury	8.42
Zinc	19.89
Mercury in Fish Tissue	23.65
Mercury in Water Column	4.60
NUISANCE EXOTIC SPECIES	40.14
Eurasian Water Milfoil, Myriophyllum spicatum	1.64
Non-Native Aquatic Plants	40.14
NUISANCE NATIVE SPECIES	1.59
Aquatic Plants - Native	1.59

Table 7 Miles of Rivers and Streams Impaired by Various Sources

Source Group/detail	Size (miles)
AGRICULTURE – ANIMAL FEEDING/HANDLING	22.69
OPERATIONS (NPS – NOT REGULATED)	22.68
Animal Feeding Operations (NPS)	2.74
Agriculture	18.30
Manure Runoff	4.38
Unrestricted Cattle Access	1.64
AGRICULTURE -CROP PRODUCTION	18.30
Agriculture	18.30
AGRICULTURE – GRAZING-RELATED SOURCES	22.68
Agriculture	18.30
Manure Runoff	4.38
Unrestricted Cattle Access	1.65
ATMOSPHERIC DEPOSITION	11.02
Atmospheric Deposition - Toxics	11.02
GROUNDWATER LOADINGS	24.27
Landfills	12.92
Contaminated Groundwater	16.79
HABITAT ALTERATIONS (NOT DIRECTLY RELATED TO HYDROMODIFICATION)	7.75
Golf Courses	4.54
Impacts from Hydrostructure Flow Regulation/modification	3.21
HYDROMODIFICATION	13.25
Highway/Road/Bridge Runoff (Non-construction Related)	13.25
Impacts from Hydrostructure Flow Regulation/modification	3.21
INDUSTRIAL PERMITTED DISCHARGES	2.16
Industrial Point Source Discharge	2.16
LAND APPLICATION/WASTE SITES	37.09
Illegal Dumps or Other Inappropriate Waste Disposal	0.68
Landfills	12.92
On-site Treatment Systems (Septic Systems and Similar Decentralized Systems)	24.16
LEGACY/HISTORICAL POLLUTANTS	24.19
Cercla NPL (Superfund) Sites	22.61
Contaminated Sediments	8.42
Illegal Dumps or Other Inappropriate Waste Disposal	0.68
Internal Nutrient Recycling	1.59
MUNICIPAL PERMITTED DISCHARGES (DIRECT AND INDIRECT)	45.09
Combined Sewer Overflows	11.40
Illicit Connections/Hook-ups to Storm Sewers	9.34
Municipal Point Source Discharges	32.77
Sanitary Sewer Overflows (Collection System Failures)	4.94
STORMWATER PERMITTED DISCHARGES (DIRECT AND INDIRECT)	22.59
Highway/Road/Bridge Runoff (Non-construction Related)	13.25
Illicit Connections/Hook-ups to Storm Sewers	9.34

Table 7 continued Miles of Rivers and Streams Impaired by Various Sources

Source Group/detail	Size (miles)
NATURAL	57.27
Internal Nutrient Recycling	1.59
Waterfowl	21.72
Wildlife Other than Waterfowl	45.00
Upstream/Downstream Source	11.71
Natural Sources	5.18
SPILLS AND UNPERMITTED DISCHARGES	9.34
Illicit Connections/Hook-ups to Storm Sewers	9.34
TURF MANAGEMENT	4.54
Golf Courses	4.54
URBAN-RELATED RUNOFF/STORMWATER (OTHER THAN	79.62
REGULATED DISCHARGES)	
Golf Courses	4.54
Highway/Road/Bridge Runoff (Non-construction Related)	13.25
Wastes from Pets	1.15
Impervious Surface/Parking Lot Runoff	17.58
Urban Runoff/Storm Sewers	77.58
OTHER	255.80
Source Unknown	208.87
Upstream/Downstream	11.71
Natural Sources	5.18
Agriculture	18.30
Introduction of Non-native Organisms (Accidental or Intentional)	40.14

G. Lake Water Quality Assessment

1. Designated Use Support

With the additional tracking of lake acres and the new format and methodology for assessing water quality, 78% (16,345 acres) of the lake acres in the state have been assessed which is down from 81% (17,017 acres) in 2006. Following the more comprehensive assessment methodology, only 0.67% (109.36 acres, one AU) of the lake acres assessed are fully supporting all the designated uses. Given the large dataset available from the URI Watershed Watch Program, this low percentage of fully supporting lakes is in part due to the lack of fish tissue contamination data which prevents the comprehensive assessment of all designated uses. Approximately 53% (8741 acres) of the lake acres assessed are impaired for one or more of their designated uses and 10% (1608 acres) of the lake acres assessed have an impairment requiring TMDL development.

Table 8 shows that data was available to assess 14,487.86 acres for swimming use support. The data indicate that most lake acres fully support their swimming use (96%, 13,926.21 acres). Approximately 4% (561.65 acres) of lake acres assessed are considered impaired for the swimming use.

Data was available to assess 14,940.63 lake acres for aquatic life use support. Approximately 52% (7,718.65 acres) of the lake acres assessed fully support aquatic life needs. Approximately 48% (7,221.98 acres) of lake acres assessed are impaired for aquatic life uses.

Data was available to assess 3,123.76 lake acres (28 lakes) for fish consumption. Information for this assessment comes from HEALTH's Office of Environmental Risk Assessment. Approximately 23% (732 acres) of the lake acres assess fully support fish consumption use. HEALTH has issued a fish consumption advisory for 77% (2,392 acres), which represents 20 lakes.

Forty-three (43) lakes assessed are used as drinking water supply sources. This represents 7,823 acres associated with the drinking water supply systems. Of these 7,823 acres, 5,484 acres (70%) are considered assessed for drinking water use for this report. The remaining 2,339 lake acres, or 30% were considered not assessed for drinking water use support. In general these 2,339 acres represent portions of the drinking water supply system that are upstream of the terminal reservoir. The terminal reservoir is the location within the drinking water supply system where HEALTH requires water samples to be collected. Some of these upstream waters are not monitored, or not monitored adequately, and are therefore, considered unassessed for drinking water use in this report. Approximately 99% (5,429 acres) of the drinking water supply lake acres assessed were found to be fully supporting. Approximately 1% (55 acres) of drinking water supply lake acres assessed are considered impaired for the drinking water use.

Table 8 Individual Use Support Summary for Lakes and Ponds (acres)

USE	Total Size	Size Assessed	Size Fully Supporting	Size Not Supporting	Size Not Assessed
Fish and Wildlife habitat (Aquatic Life)	18,877.37	14940.63	7718.65	7221.98	3936.74
Fish Consumption	18,877.37	3123.76	732.02	2391.74	15753.61
Swimming (Primary & Secondary Contact Recreation)	18,877.37	14487.86	13926.21	561.65	4389.51
Public Drinking Water Supply	7,823.17	5483.97	5429.00	54.97	2339.20

2. Causes and Sources of Impairment of Designated Uses – Lakes and Ponds

Causes and sources of impairment for assessed lake acres that do not fully support their designated uses are listed in Tables 9 and 10, respectively. Causes are those pollutants or other stressors that contribute to the actual or threatened impairment of designated uses in a waterbody. Sources are the facilities or activities that contribute pollutants or stressors, resulting in impairment of designated uses in a waterbody. In general, the actual sources of impairment are not determined (confirmed) until a TMDL

(total maximum daily load) is conducted on the waterbody. As such, most of the sources noted are just potential (suspected) sources.

The way that the causes and sources are presented in Tables 9 and 10 is slightly different from previous 305(b) Reports due to the tracking and presentation of the data from the EPA Assessment Database. The ADB sorts and presents the causes and sources by major group categories and minor detail information. Some of the detail information appears in several group categories but the acreage is not double counted overall. The ADB should eventually enable increasingly accurate and consistent tracking of causes and sources as the data is stored and processed within this database in subsequent years.

The "aging" process (eutrophication) is a natural process in the life of all freshwater lakes and ponds, but is often accelerated by human-related development in the watershed. Rapid eutrophication, with high inputs of nutrients and associated heavy algal blooms or bottom weed growth, eventually severely limit desirable recreational uses and result in low dissolved oxygen problems which limits the aquatic life uses. As can be seen in Table 9, nutrients and low dissolved oxygen are major causes of impairments for lakes. Sources of these impairments are only suspected until confirmed by the TMDL. Overall, as identified in completed TMDLs for these impairments, the sources of pollution are from nonpoint sources such as internal nutrient recycling, stormwater runoff, and land disposal including onsite wastewater systems.

Another major cause of non-support in terms of total acreage affected, is from metals. This major cause of impairment applies to 19 lakes and is associated with elevated levels of mercury found in the fish in these ponds. The RIDEM OWR recently finalized, and EPA approved a regional mercury TMDL for this impairment which included these ponds (http://www.neiwpcc.org/mercury/MercuryTMDL.asp). The source of the impairment was identified as atmospheric deposition.

The largest cause of impairment to lakes and ponds in Rhode Island is due to the presence of exotic or invasive species. The documentation of this information is only recently available for assessments of RI lakes and ponds. As mentioned earlier, RIDEM conducted a field survey program during 2007 to identify if aquatic invasive plants were present at lake access points or at other monitoring sites in rivers. Additionally, URI Watershed Watch and the Rhode Island Natural History Survey trained volunteers to conduct aquatic invasive plant surveys. The resulting data point to a potentially widespread problem that needs greater attention but that is also not appropriate for inclusion in the TMDL program which addresses impairments due to pollutants. In some cases, lakes with aquatic plants problems may also be suffering from excessive pollutant loadings. However, aquatic invasive plants, once established, can become problematic in lakes with otherwise acceptable water quality. RIDEM has recently posted guidance on plant management in lakes on its web-site

(http://www.dem.ri.gov/programs/benviron/water/quality/surfwq/pdfs/aquapInt.pdf). Further development of a lake management program has been recommended but will be contingent on obtaining additional resources.

Table 9 Lake Acres Impaired by Various Causes

Cause	Size (acres)
PATHOGENS	561.65
Fecal Coliform	561.65
BIOLOGIC INTEGRITY (BIOASSESSMENTS)	78.65
Benthic-Macroinvertebrate Bioassessments	40.68
Aquatic Macroinvertebrate Bioassessments	37.97
OXYGEN DEPLETION	1,492.60
Oxygen, Dissolved	1,492.60
FLOW ALTERATIONS	497.13
Other flow regime alterations	497.13
NUTRIENTS (Macronutrients/Growth Factors)	2,205.20
Phosphorus (Total)	2,205.20
TOXIC INORGANICS	725.24
Chloride	26.26
Copper	488.24
Lead	725.24
TOXIC ORGANICS	76.75
PCB in Fish Tissue	76.75
METALS	3,040.23
Copper	488.24
Lead	725.24
Mercury in Fish Tissue	2,314.99
MINERALIZATION	190.20
Total Suspended Solids (TSS)	26.26
Turbidity	163.94
Taste and Odor	42.24
SEDIMENTATION	26.26
Total Suspended Solids (TSS)	26.26
NUISANCE EXOTIC SPECIES	4,940.26
Eurasian Water Milfoil, Myriophyllum spicatum	301.79
Non-Native Aquatic Plants	3,889.08
Nonnative Fish, Shellfish, or Zooplankton	1,332.11
HARMFUL ALGAL BLOOMS (HABs)	1,079.48
Chlorophyll-a	12.73
Excess Algal Growth	1,079.48
DBSERVED EFFECTS	1,079.48
Chlorophyll-a	12.73
Excess Algal Growth	1,079.48
OTHER	2,478.93
Turbidity	163.94
Taste and Odor	42.24
Mercury in Fish Tissue	2,314.99

Table 10 Lake Acres Impaired by Various Sources

Source	Size (acres)
AGRICULTURE-ANIMAL FEEDING/HANDLING	522.37
OPERATIONS (NPS - NOT REGULATED)	322.31
Agriculture	522.37
AGRICULTURE-CROP PRODUCTION	522.37
Agriculture	522.37
AGRICULTURE-GRAZING-RELATED SOURCES	522.37
Agriculture	522.37
ATMOSPHERIC DEPOSITION	2419.90
Atmospheric Deposition - Nitrogen	104.91
Atmospheric Deposition - Toxics	2314.99
HABITAT ALTERATIONS (NOT DIRECTLY RELATED TO HYDROMODIFICATION)	316.01
Impacts from Hydrostructure Flow Regulation/modification	316.01
HYDROMODIFICATION	316.01
Flow Alterations from Water Diversions	316.01
Impacts from Hydrostructure Flow Regulation/modification	316.01
LAND APPLICATION/WASTE SITES	221.36
Illegal Dumps or Other Inappropriate Waste Disposal	143.35
On-site Treatment Systems (Septic Systems and Similar Decencentralized Systems)	221.36
LEGACY/HISTORICAL POLLUTANTS	1155.26
Illegal Dumps or Other Inappropriate Waste Disposal	143.35
Internal Nutrient Recycling	1155.26
MUNICIPAL PERMITTED DISCHARGES (DIRECT AND INDIRECT)	349.21
Combined Sewer Overflows	37.97
Municipal Point Source Discharges	37.97
Post-development Erosion and Sedimentation	311.24
Sanitary Sewer Overflows (Collection System Failures)	113.23
STORMWATER PERMITTED DISCHARGES (DIRECT AND INDIRECT)	311.24
Post-development Erosion and Sedimentation	311.24
NATURAL	1358.96
Internal Nutrient Recycling	1155.26
Waterfowl	837.95
Wildlife Other than Waterfowl	262.34
Upstream/Downstream Source	361.49
URBAN-RELATED RUNOFF/STORMWATER (OTHER THAN REGULATED DISCHARGES)	1501.85
Post-development Erosion and Sedimentation	311.24
Wastes from Pets	118.98
Urban Runoff/Storm Sewers	1501.85
OTHER	6631.42
Source Unknown	2012.43
Upstream/Downstream Source	361.49
Agriculture	522.37
Introduction of Non-native Organisms (Accidental or Intentional)	4591.19

3. Trophic Status

In addition to use support assessments, RIDEM assesses the trophic status of lakes. The data and determination of trophic status for the public lakes comes from the Watershed Watch monitoring program. The trophic status of lakes is based on the Carlson Index for chlorophyll a, secchi depth, and phosphorous using the following:

Water Quality Measurement or Term	Oligotrophic Low Nutrient enrichment	Mesotrophic Average Nutrient enrichment	Eutrophic Above average nutrient enrichment
Secchi Depth Transparency	greater than 4 meters greater than 13 feet	2 - 4 meters 6.3 - 13 feet	less than 2 meters less than 6.3 feet
Chlorophyll Content	less than 2.6 ppb	2.6 - 7.2 ppb	more than 7.2 ppb
Phosphorus Content	less than 12 ppb	12 - 24 ppb	more than 24 ppb
Trophic State Index	less than 40	40 - 50	more than 50

It should be kept in mind that trophic status can be very dynamic, with parameters such as secchi and chlorophyll altering rapidly (within weeks or less) often due to rainfall totals. With the extensive monitoring data from the Watershed Watch program, 140 lakes, representing 16,345.01 acres, are considered assessed for the 2008 Integrated Report (data available to assess at least some designated uses).

A summary of the number of lakes classified within each trophic group for public lakes is shown in Table 11, private lakes in Table 12, and all lakes tracked, in Table 13. There are 68 lakes within the current database for which we do not have access information. It is obvious from Table 13 that the majority of Rhode Island lakes with known trophic status, fall into the mesotrophic classification range.

Table 11 Trophic Status for Public Lakes

Trophic Status	Number of Lakes	Total Size (acres)
Dystrophic	0	0.00
Eutrophic	17	1,248.10
Hypereutrophic	5	331.37
Mesotrophic	33	4,535.34
Oligotrophic	15	1,942.26
Unknown	18	687.57
Total Lakes	88	8,744.64

Table 12 Trophic Status for Private lakes

Trophic Status	Number of Lakes	Total Size (acres)
Dystrophic	0	0.00
Eutrophic	5	403.84
Hypereutrophic	1	20.44
Mesotrophic	11	1,050.61
Oligotrophic	9	521.41
Unknown	55	7,064.77
Total Lakes	81	9,061.07

Table 13 Trophic Status for All Lakes

Trophic Status	Number of Lakes	Total Size (acres)
Dystrophic	0	0
Eutrophic	25	1,756.00
Hypereutrophic	9	434.72
Mesotrophic	45	5,606.96
Oligotrophic	24	2,463.66
Unknown	134	8,616.02
Total Lakes	237	18,877.37

H. Estuarine and Coastal Assessment

1. Designated Use Support

All of the 158.53 square miles of estuarine waters were reviewed for this report. As in past years, nearly 100% (158.4 square miles) have enough data to assess at least some of their designated uses. Over 37% (59.54 square miles) of the estuarine square miles are fully supporting all their designated uses. Due to additional monitoring data (observance of more impairments) and the new assessment methodology (assess all designated uses), this percentage differs greatly from 2006 where 69% (108.6 sq. miles) of the estuarine square miles were reported as fully supporting their designated uses. Approximately 35% (56.32 sq. miles) of the estuarine square miles are impaired for one or more of their designated uses and 33% (53 sq. miles) of the estuarine square miles assessed have an impairment requiring TMDL development.

Data was available to assess 154.67 square miles of estuarine waters for swimming use. As Table 14 shows, most estuarine waters assessed support their swimming uses (90%, 139.12 square miles). Approximately 10% (15.55 square miles) of the estuarine waters assessed are considered impaired for swimming use.

Data was available to assess 111.68 square miles of estuarine waters for aquatic life use. The majority of estuarine waters assessed fully support aquatic life needs (55%, 61.25 square miles). Approximately 45% (50.43 square miles) of the estuarine waters assessed are impaired for aquatic life uses.

The estuarine waters classified as SA and SA{b} are designated for shellfishing use. Excluding Rhode Island Sound and Block Island Sound, this represents approximately 134.85 square miles. Data was available to assess 131.31 square miles of SA and SA{b} waters for their shellfishing use support status. The majority of the waters assessed for shellfish consumption (79%, 104.12 square miles) fully support the shellfishing use. Approximately 21% (27.19 square miles) of the estuarine square miles assessed for shellfish consumption are impaired for shellfishing use.

100% of the estuarine waters are considered fully supporting fish consumption use. This assessment comes from information provided by HEALTH. Because the statewide saltwater advisory against consumption of fish species known to contain mercury and PCBs are precautionary region-wide advisories, and not based on any actual contaminant monitoring data collected within RI waters, these advisories are not reflected in the assessment of fish consumption use in estuarine waters.

Nearly 100% (16.49 square miles) of the Class SB waters designated for shellfish harvesting for controlled relay and depuration, were assessed for this designated use. Over 95% (15.73 square miles) fully support the controlled relay and depuration use.

Table 14 Individual Use Support Summary for Estuarine Waters (square miles)

USE	Total Size	Size Assessed	Size Fully Supporting	Size Not Supporting	Size Not Assessed
Fish and Wildlife habitat (Aquatic Life)	158.53	111.68	61.25	50.43	46.85
Fish Consumption	158.53	158.06	158.06	0.00	0.47
Swimming (Primary & Secondary Contact Recreation)	158.53	154.67	139.12	15.55	3.86
Shellfish Consumption	134.85	131.31	104.12	27.19	3.54
Shellfish Controlled Relay and Depuration	16.51	16.49	15.73	0.77	0.01

Rhode Island has 78.62 coastal shoreline miles. The coastal shoreline is defined as a line along the coast from Westerly to Point Judith, up to the mouth of the Narrow (Pettaquamscutt) River, across to Beavertail on Jamestown, across to Brenton Point in Newport and along the Newport coast to Sachuest Point, across to Sakonnet Point in Little Compton and along the coast in Little Compton to the Rhode Island/Massachusetts border. As Table 15 shows, bacteria data was available to assess the entire coastal shoreline for swimming and shellfishing use support status. All 78.62 miles were assessed as fully supporting both swimming and shellfishing uses. 100% of the coastal shoreline miles are considered fully supporting fish consumption use. This assessment comes from information provided by HEALTH. Because the statewide saltwater advisory against consumption of fish species known to contain mercury and PCBs are precautionary region-wide advisories, and not based on any actual contaminant monitoring data collected within RI waters, these advisories are not reflected in the assessment of fish consumption use in estuarine waters. Because there was no data for aquatic life use indictors, 100% of the coastal shoreline miles are considered unassessed for aquatic life use.

Table 15 Individual Use Support Summary for Coastal Shoreline Waters (miles)

USE	Total Size	Size Assessed	Size Fully Supporting	Size Not Supporting	Size Not Assessed
Fish and Wildlife habitat	78.62	0	0	0	78.62
Fish Consumption	78.62	78.62	78.62	0	0
Primary Contact Recreation	78.62	78.62	78.62	0	0
Secondary Contact Recreation	78.62	78.62	78.62	0	0
Shellfish Consumption	78.62	78.62	78.62	0	0

2. Causes and Sources of Impairment of Designated Uses – Estuarine Waters

Causes and sources of impairment for assessed estuarine square miles that do not fully support their designated uses are listed in Tables 16 and 17, respectively. Causes are those pollutants or other stressors that contribute to the actual or threatened impairment of designated uses in a waterbody. Sources are the facilities or activities that contribute pollutants or stressors, resulting in impairment of designated uses in a waterbody. In general, the actual sources of impairment are not determined (confirmed) until a TMDL (total maximum daily load) is conducted on the waterbody. As such, most of the sources noted are just potential (suspected) sources.

The way that the causes and sources are presented in Tables 16 and 17 is slightly different from previous 305(b) Reports due to the tracking and presentation of the data from the EPA Assessment Database. The ADB sorts and presents the causes and sources by major group categories and minor detail information. Some of the detail information appears in several group categories but the square miles are not double counted overall. The ADB should eventually enable increasingly accurate and consistent tracking of causes and sources as the data is stored and processed within this database in subsequent years.

The major impacts on designated uses for the estuarine waters of Rhode Island are due to bacterial contamination, low dissolved oxygen, and nutrient enrichment. The major sources of bacterial contamination are due to combined sewer overflows (CSOs). CSOs, urban runoff and point source discharges are sources of the nutrient enrichment and low dissolved oxygen problem in the Upper Bay and coves.

Table 16 Estuarine Square Miles Impaired by Various Causes

Cause	Size (square miles)
PATHOGENS	41.85
Fecal Coliform	41.85
BIOLOGIC INTEGRITY (BIOASSESSMENTS)	9.82
Fishes Bioassessments	9.82
BIOASSAYS	1.02
Sediment Bioassays for Estuarine and Marine Water	1.02
OXYGEN DEPLETION	48.61
Oxygen, Dissolved	48.61
THERMAL IMPACTS	9.82
Temperature, water	9.82
NUTRIENTS (Macronutrients/Growth Factors)	39.52
Nitrogen (Total)	39.52
NUISANCE EXOTIC SPECIES	0.90
Non-Native Aquatic Plants	0.90

Table 17 Estuarine Square Miles Impaired by Various Sources

Source	Total Size
AGRICULTURE-ANIMAL FEEDING/ HANDLING OPERATIONS (NPS - NOT REGULATED)	0.73
Agriculture	0.73
AGRICULTURE-CROP PRODUCTION	0.73
Agriculture	0.73
AGRICULTURE-GRAZING-RELATED SOURCES	0.73
Agriculture	0.73
GROUNDWATER LOADINGS	0.12
Landfills	0.12
HYDROMODIFICATION	0.91
Highway/Road/Bridge Runoff (Non-construction Related)	0.91
INDUSTRIAL PERMITTED DISCHARGES	10.81
Cooling Water Intake Structures (Impingement or Entrainment)	9.82
Industrial Thermal Discharges	9.82
RCRA Hazardous Waste Sites	0.99
LAND APPLICATION/WASTE SITES	8.17
Landfills	0.12
On-site Treatment Systems (Septic Systems and Similar Decencentralized Systems)	7.16
RCRA Hazardous Waste Sites	0.99
LEGACY/HISTORICAL POLLUTANTS	1.02
Contaminated Sediments	1.02
MUNICIPAL PERMITTED DISCHARGES (DIRECT AND INDIRECT)	28.80
Combined Sewer Overflows	27.81
Municipal Point Source Discharges	1.01
RCRA Hazardous Waste Sites	0.99
STORMWATER PERMITTED DISCHARGES (DIRECT AND INDIRECT)	0.91
Highway/Road/Bridge Runoff (Non-construction Related)	0.91
NATURAL	3.79
Waterfowl	2.84
Wildlife Other than Waterfowl	2.84
Upstream/Downstream Source	1.69
URBAN-RELATED RUNOFF/STORMWATER	6.57
(OTHER THAN REGULATED DISCHARGES)	
Highway/Road/Bridge Runoff (Non-construction Related)	0.91
Wastes from Pets	0.53
Impervious Surface/Parking Lot Runoff Urban Runoff/Storm Sewers	0.91
	5.66
OTHER Source Unknown	40.27
Upstream/Downstream Source	38.41 1.69
Agriculture	0.73
Introduction of Non-native Organisms (Accidental or Intentional)	0.90

I. 2008 Category 5 – 303(d) List of Impaired Waters

1. 2008 303(d) List Overview

The 2008 303(d) List identifies waterbodies within the State, which are not currently meeting Rhode Island Water Quality Standards. This list has been compiled by RIDEM's Office of Water Resources (OWR) and is based upon the most recent comprehensive assessment of water quality conditions, described above.

All waters previously listed in the five Groups of the 2006 303(d) List were reassessed in accordance with the CALM and Integrated Reporting format and placed in the appropriate new Category. With the new assessment and listing methodology and Integrated Report Categories, some of the previous assessments of impairment may be revised and result in the placement of the waterbody in one of the first four categories (i.e., delisted from the 2008 303(d) List). For example, if a waterbody was listed in Group 5 for a cause of impairment which has an approved TMDL, as long as the waterbody does not have any other impairments still requiring a TMDL, that waterbody will now be placed in Category 4A (Impaired but TMDL has been approved). Following federal guidance, for the most part those waterbody impairments placed in Group 5 for a "control action functionally equivalent to a TMDL" now appear in Category 5 – and the schedule for TMDL development reflects the ongoing pollution abatement action and the plan to assess the need for a TMDL, upon its completion. Waterbodies can be moved from Category 5 and Category 4, to Category 1 if, in accordance with the CALM, recent data indicates that the waterbody is now meeting all water quality standards for all uses, or to Category 2 if, in accordance with the CALM, recent data indicates that the waterbody is now meeting water quality standards for some designated uses and is not assessed for other designated uses.

The 303(d) list identifies impaired waterbodies and a scheduled time frame for development of TMDLs. As such, the 303(d) list is used to help prioritize the State's water quality monitoring and restoration planning activities. Scheduling is not necessarily representative of the severity of water quality impacts, but rather reflects the priority given for TMDL development with consideration to shellfishing waters, drinking water supplies and other areas identified by the public as high priority areas. TMDL schedules are dynamic and subject to revisions due to resources, public interest and support, and technical factors.

2. Observations on the 2008 303(d) List

The 303(d) list reflects the dynamic process of water quality monitoring and restoration planning. Deletions from and additions to the list will occur as new monitoring data become available - reflecting whether water quality standards have or have not been met. The 2008 303(d) list consists of 141 AUs (WBID#s) representing 112 waterbodies (unique waterbody names) with 196 impairments. General changes from the 2006 303(d) List include the addition of 9 new waterbody names (9 AUs); 16 new impairments identified on 16 waterbodies (representing 19 AUs); 2 waterbody delistings (2 AUs); 53 waterbodies (representing 56 AUs) now have approved TMDLs (Cat 4A) for all impairments; 6 waterbodies (representing 6 AUs) were moved to Category 4C.

In general, with the increase in numbers of waterbodies tracked, increase in monitoring data collected, and change in assessment process and reporting format, there has been an increase in the number of impairments identified over past years. Additional

broad observations about the 2008 303(d) list are included below to assist readers in understanding the changes from the 2006 list.

3. Modifications of Terminology

Moving to EPA's Integrated Format for reporting water quality assessments and impaired waters listings included the use of EPA's new National Assessment Database (ADB). Within this new database, a number of cause/impairment terms used in previous 303(d) listings, have been changed. A general explanation of how the older 303(d) causes are now represented in the 2008 303(d) list is summarized below and shown in Table 18.

- a. <u>Biodiversity Impacts</u> More refined cause descriptions of the biological impairment are used in the Integrated Report format. This old term is now better characterized according to the type of biological data and evaluation that led to the listing. The new cause terms used in the 2008 List include: *Aquatic Macroinvertebrate Bioassessment; Benthic Macroinvertebrate Bioassessment; Sediment Bioassay Tests; Whole Effluent Toxicity (WET) Tests.*
- b. <u>Nutrients</u> Instead of this general term, the specific element causing the impairment is now listed. For freshwaters, *Total Phosphorus* is now listed as the cause of the impairment and for saltwaters *Total Nitrogen* is now listed as the cause of the impairment.
- c. <u>Pathogens</u> Instead of this general term, the cause of the impairment is now listed as *Enterococcus*, *fecal coliform* or *E. coli* to reflect the actual bacteria indicator that led to the listing.
- d. <u>Mercury</u> Listings for mercury impairments have been refined to characterize the media as fish tissue (*mercury in fish tissue*), water column (*mercury in water column*) or sediments (*mercury*).
- e. <u>Total Toxics and Unknown Toxicity</u> These general terms are now better characterized according to the type of biological data and evaluation that led to the listing. See the table below for specific waterbodies and listings.

Table 18 Modifications of Cause Terminology from 2006 303(d) List.

Waterbody Name	Waterbody ID number	2006 cause	2008 cause
Allen's Harbor	RI0007027E-01A	Total Toxics	Sediment Bioassays for Estuarine and Marine Waters
East Passage	RI0007029E-01C	Unknown Toxicity	Sediment Bioassays for Estuarine and Marine Waters
Pawcatuck River	RI0008039R-18B	Unknown Toxicity	WET tests
Latham Brook	RI0002007R-05	Unknown Toxicity	Ambient Bioassays – Chronic Aquatic Toxicity
Wood River	RI0008040R-16D	Unknown Toxicity	Ambient Bioassays – Chronic Aquatic Toxicity
Newport Harbor/Coddington Cove	RI0007030E-01A	Total Toxics	Sediment Bioassays for Estuarine and Marine Waters
Newport Harbor/Coddington Cove	RI0007030E-01D	Total Toxics	Sediment Bioassays for Estuarine and Marine Waters

4. Changes in Waterbody Assessment Units

Periodically it becomes apparent for the need to modify delineation of an Assessment Unit to reflect changes in assessment status. There are two instances of this which slightly change the listing on the 2008 303(d) List from the 2006 303(d) List.

- Pocasset River The Pocasset River (RI0006018R-03) was included in its entirety on the 2006 303(d) List. The river is split by a large run-of-the-river impoundment (Print Works Pond, RI0006018L-05) which has implications for differing water quality between the upper and lower reaches. Review of the data indicated that the sampling stations used to identify the impairments of lead and fecal coliform were located in the lower portion of the river. In addition, there is no data for the upper segment of the river above the pond. To track the need for future monitoring in the upper segment and to appropriately designate the impairments to the lower portion, the river was split into two assessment units/waterbody ID numbers. The upper segment, RI0006018R-03A, is considered not assessed for any designated uses and the lower segment, RI0006018R-03B, is assessed as not supporting and is on the 2008 303(d) List.
- Great Salt Pond/Trim's Pond Trim's Pond and Harbor Pond are cove areas located in the southeastern portion of Great Salt Pond on Block Island. The entire area (both Trim's Pond and Harbor Pond) is classified as SA{b} and prior to 2006 was included in the delineation of the southern portion of Great Salt Pond (RI0010046E-01B), also classified as SA{b}. During the 2006 assessment cycle, the western portion of Trim's Pond was identified as not meeting the shellfish consumption use due to exceedances of fecal coliform criteria. This western portion of Trim's Pond was assigned it's own WBID# (RI0010046E-01C), listed on the 2006 303(d) List for fecal coliform, and the size of this area was subtracted from the size of WBID# RI0010046E-01B, the lower segment of Great Salt Pond. During the 2008 assessment cycle, data indicated that Trim's Pond (RI0010046E-01C) was now meeting the shellfish consumption use but not meeting SA criteria at all times. In addition, the remaining section of Trim's Pond and Harbor Pond were meeting fecal coliform criteria for shellfish consumption use but were not meeting SA criteria at all times. As such, all of Trim's Pond and Harbor Pond were combined into the one WBID# RI0010046E-01C, to consolidate these lower cove areas for listing on the 2008 303(d) List and TMDL development. The associated waterbody sizes for each WBID# and the waterbody descriptions reflect the changes.

5. Observed Effects

The new Integrated Report format and ADB allow for tracking monitoring observations that may indicate a decline in water quality. These monitoring observations, called Observed Effects, represent responses to pollutants or other stressors causing an impairment. Such Observed Effects can include excess algal growth, chlorophyll a, taste and odor, color, sedimentation/ siltation, and noxious aquatic plants. These terms were used on the 2006 303(d) List as causes of impairment. In general, on the 2008 303(d) List, these terms have been moved from causes of impairment to Observed Effects for a number of waterbodies. (Note: Two deviations to this general rule exist: (1) for waterbodies where the TMDL has been approved by US EPA or has been completed (though not yet approved by US EPA) for this cause, it is maintained as a cause to represent that the TMDL has or will address the effect; (2) for some waterbodies the impairment is not related to a pollutant (for example, non-native aquatic plants and organisms, and flow); such effects are listed as Impairments Not Caused by a Pollutant (Category 4C) as outlined below.

Many of the observed effects are responses to stressors associated with nutrient enrichment. In all cases, where the response term has been redefined as an Observed Effect, the nutrient related cause (Total Phosphorus or Total Nitrogen) has been maintained as a cause of impairment for the waterbody. Table 19 shows the waterbodies where a term previously characterized as a cause of impairment is now tracked as an Observed Effects in the ADB database.

Table 19 Waterbodies with Causes Now Tracked as Observed Effects

Waterbody Name	Waterbody ID number	Observed Effect
Scott Pond	RI0001003L-01	Excess Algal Growth
Echo Lake (Pascoag Reservoir)	RI0001002L-03	Aquatic Plants - Native
Valley Falls Pond	RI0001003L-02	Excess Algal Growth
Almy Pond	RI0010047L-01	Excess Algal Growth
Sands Pond	RI0010046L-01	Taste and Odor
Saugatucket Pond	RI0010045L-01	Aquatic Plants - Native
Apponaug Cove	RI0007025E-01	Excess Algal Growth
Melville Ponds	RI0007029L-01	Excess Algal Growth
Prince's Pond (Tiffany Pond)	RI0007020L-06	Excess Algal Growth
Providence River	RI0007020E-01A	Excess Algal Growth
Sandy Pond (S. of Airport)	RI0007024L-01	Excess Algal Growth
(Little Pond)	K10007024L-01	Lacess Algai Glowth
Seekonk River	RI0007019E-01	Excess Algal Growth
South Watson Pond	RI0007036L-02	Color
Warwick Pond	RI0007024L-02	Excess Algal Growth
Chapman Pond	RI0008039L-01	Aquatic Plants - Native
Hundred Acre Pond	RI0008039L-13	Aquatic Plants – Native,
Tundred Acre Fond	K10008039L-13	Excess Algal Growth
Fenner Pond	RI0006017L-08	Excess Algal Growth
Simmons Reservoir	RI0006018L-03	Sedimentation/Siltation,
Sillinons Reservoir	K10000018L-03	Excess Algal Growth
Slater Park Pond	RI0004009L-02	Excess Algal Growth
Lower Sprague Reservoir	RI0002007L-06	Excess Algal Growth
Woonasquatucket River & Tribs	RI0002007R-10C	Excess Algal Growth

6. Impairments Not Caused by a Pollutant

In some instances a waterbody may be considered impaired for causes that are not pollutants and therefore do not require a TMDL to address the impairment. Such causes include flow, aquatic plants – native and non-native aquatic plants, non-native fish, shellfish or zooplankton. These impairments have been identified for tracking purposes and will be addressed by other programs. It is noted that the Newport water supply reservoirs included in Group 4 (assessments made based on insufficient data and/or data that is old) of the 2006 303(d) list which have no other causes of impairment, are now placed in Category 4C (waters impaired but not by a pollutant) given that the original listing was based upon observed water level fluctuations and not bioassessment data.

7. Progress in Water Quality Restoration

A number of waterbody impairments have been delisted from the 2008 303(d) List for one of four reasons as outlined in Tables 20 - 23 below. The four reasons for delisting an impairment are:

- 4A TMDL for the impairment has been completed and approved by EPA
- 4B Other pollution control requirements are reasonably expected to result in attainment of the water quality standard associated with the impairment
- 4C The impairment is not caused by a pollutant
- Water quality standard for the impairment is now being met

Table 20 Causes Delisted Due To EPA Approval Of TMDL (4A)

Waterbody Name	Waterbody ID number	Cause of Impairment
Sakonnet River	RI0010031E-01A	Fecal Coliform
The Cove, Island Park	RI0010031E-03B	Fecal Coliform
Greenhill Pond	RI0010043E-02	Fecal Coliform
Ninigret Pond	RI0010043E-04B	Fecal Coliform
Factory Pond Stream & Tribs	RI0010043R-02	Fecal Coliform
Teal Pond Stream	RI0010043R-04	Fecal Coliform
Pettaquamscutt River	RI0010044E-01A	Fecal Coliform
Pettaquamscutt River	RI0010044E-01B	Fecal Coliform
Crooked Brook	RI0010044R-03	Fecal Coliform
Mumford Brook	RI0010044R-10	Fecal Coliform
Indian Lake	RI0010045L-04	Mercury in Fish Tissue
Indian Run Brook & Tribs	RI0010045R-02	Fecal Coliform
Mitchell Brook	RI0010045R-03A	Fecal Coliform
Mitchell Brook	RI0010045R-03B	Fecal Coliform
Rocky Brook & Tribs	RI0010045R-04	Fecal Coliform
Saugatucket River & Tribs	RI0010045R-05B	Fecal Coliform
Almy Pond	RI0010047L-01	Total Phosphorus
Brickyard Pond	RI0007020L-02	Dissolved Oxygen, Total Phosphorus
Barrington River	RI0007021E-01A	Fecal Coliform
Runnins River & Tribs	RI0007021R-01	Fecal Coliform
Palmer River	RI0007022E-01A	Fecal Coliform
Warwick Pond	RI0007024L-02	Dissolved Oxygen, Total Phosphorus
Apponaug Cove	RI0007025E-01	Fecal Coliform
Brushneck Cove	RI0007025E-02	Fecal Coliform
Buttonwoods Cove	RI0007025E-03	Fecal Coliform
Greenwich Bay	RI0007025E-04A	Fecal Coliform
Greenwich Bay	RI0007025E-04B	Fecal Coliform
Greenwich Cove	RI0007025E-05A	Fecal Coliform
Warwick Cove	RI0007025E-06A	Fecal Coliform
Warwick Cove	RI0007025E-06B	Fecal Coliform
Gorton Pond	RI0007025L-01	Dissolved Oxygen, Total Phosphorus,
Gorton Pond	R1000/025L-01	Excess Algal Growth
Hardig Brook & Tribs	RI0007025R-01	Fecal Coliform
Maskerchugg River	RI0007025R-03	Fecal Coliform
Dark Entry Brook	RI0007025R-04	Fecal Coliform
Tuscatucket Brook	RI0007025R-05	Fecal Coliform
Baker Creek	RI0007025R-06	Fecal Coliform
Southern Creek (Carpenter Brook)	RI0007025R-09	Fecal Coliform
Greenwood Creek	RI0007025R-11	Fecal Coliform
Gorton Pond Trib	RI0007025R-13	Fecal Coliform
Mill Brook	RI0007025R-14	Fecal Coliform
Saddle Brook	RI0007025R-16	Fecal Coliform

Table 20 Causes Delisted Due To EPA Approval Of TMDL (4A) (continued)

Waterbody Name	Waterbody ID number	Cause of Impairment
	-	•
Fry Brook & Tribs Hunt River	RI0007028R-02	Fecal Coliform
	RI0007028R-03A	Fecal Coliform
Hunt River & Tribs	RI0007028R-03B	Fecal Coliform
Hunt River	RI0007028R-03C	Fecal Coliform
Scrabbletown Brook	RI0007028R-06	Fecal Coliform
Kickemuit Reservoir (Warren	DYGGGGGG AY OA	Taste and Odor, Excess Algal Growth,
Reservoir)	RI0007034L-01	Fecal Coliform, Turbidity, Total
,	D10007024D 01	Phosphorus
Upper Kickemuit River	RI0007034R-01	Fecal Coliform
North Easton Pond (Green End Pond)	RI0007035L-03	Excess Algal Growth
North Easton Pond (Green End Pond)	RI0007035L-03	Total Phosphorus
i onu)		Excess Algal Growth, Total Phosphorus,
Stafford Pond	RI0007037L-01	Dissolved Oxygen
Watchaug Pond	RI0008039L-02	Mercury in Fish Tissue
Meadowbrook Pond (Sandy Pond) Tucker Pond	RI0008039L-05	Mercury in Fish Tissue
Larkin Pond	RI0008039L-08	Mercury in Fish Tissue
	RI0008039L-11	Mercury in Fish Tissue
Hundred Acre Pond	RI0008039L-13	Mercury in Fish Tissue
Barber Pond	RI0008039L-14	Dissolved Oxygen
Yawgoo Pond	RI0008039L-15	Total Phosphorus, Mercury in Fish Tissue, Dissolved Oxygen, Excess Algal Growth
Chickasheen Brook	RI0008039R-05A	Aquatic Plants – Native, Total Phosphorus
Alton Pond	RI0008040L-01	Mercury in Fish Tissue
Ashville Pond	RI0008040L-04	Mercury in Fish Tissue
Wincheck Pond	RI0008040L-06	Mercury in Fish Tissue
Yawgoog Pond	RI0008040L-07	Mercury in Fish Tissue
Locustville Pond	RI0008040L-10	Mercury in Fish Tissue
Wyoming Pond	RI0008040L-11	Mercury in Fish Tissue
Browning Mill (Arcadia) Pond	RI0008040L-13	Mercury in Fish Tissue
Boone Lake	RI0008040L-14	Mercury in Fish Tissue
Eisenhower Lake	RI0008040L-16	Mercury in Fish Tissue
Quidnick Reservoir	RI0006013L-04	Mercury in Fish Tissue
Tiogue Lake	RI0006014L-02	Mercury in Fish Tissue
Upper Dam Pond	RI0006014L-04	Total Phosphorus
J.L. Curran (Fiskeville) Reservoir	RI0006016L-02	Mercury in Fish Tissue
Roger Williams Park Ponds	RI0006017L-05	Excess Algal Growth, Dissolved Oxygen,
		Total Phosphorus
Mashapaug Pond	RI0006017L-06	Excess Algal Growth, Total Phosphorus, Dissolved Oxygen
Spectacle Pond	RI0006017L-07	Excess Algal Growth, Total Phosphorus
Sand Pond (N. of Airport)	RI0006017L-09	Dissolved Oxygen, Total Phosphorus
Assapumpset Brook & Tribs	RI0002007R-01	Fecal Coliform
Woonasquatucket River & Tribs	RI0002007R-10A	Zinc
Woonasquatucket River & Tribs	RI0002007R-10B	Fecal Coliform
Woonasquatucket River & Tribs	RI0002007R-10C	Zinc, Fecal Coliform
Woonasquatucket River	RI0002007R-10D	Lead, Copper, Zinc
comandante itivoi	144000E00/It 10D	copper,

Table 21 Causes De-listed Because Attainment of Water Quality Standards is Expected Due to Implementation of Other Pollution Control Requirements (4B)

Waterbody Name	Waterbody ID number	Cause of Impairment
Mt. Hope Bay	RI0007032E-01A	Water Temperature, Fishes bioassessments
Mt. Hope Bay	RI0007032E-01B	Water Temperature, Fishes bioassessments
Mt. Hope Bay	RI0007032E-01C	Water Temperature, Fishes bioassessments
Mt. Hope Bay	RI0007032E-01D	Water Temperature, Fishes bioassessments

Table 22 Causes Delisted Because Impairment Is Due To Non-Pollutant (4C)

Waterbody Name	Waterbody ID number	Cause of Impairment
Gardiner Pond	RI0007035L-01	Other flow regime alterations
Nelson Paradise Pond	RI0007035L-02	Other flow regime alterations
North Easton Pond (Green End Pond)	RI0007035L-03	Other flow regime alterations
Saint Mary's Pond	RI0007035L-05	Other flow regime alterations
Lawton Valley Reservoir	RI0007035L-06	Other flow regime alterations
Sisson Pond	RI0007035L-10	Other flow regime alterations
Bowdish Reservoir	RI0005047L-03	Non-Native Aquatic Plants (Exotic
DOWUISH RESELVOII	K10003047L-03	Species)

Table 23 Causes Delisted Because Water Quality Standard Is Now Being Met

Waterbody Name	Waterbody ID number	Cause of Impairment
Robin Hollow Pond	RI0001006L-04	Total Coliform
Gilbert Stuart Stream	RI0010044R-01	Fecal Coliform
Great Salt Pond	RI0010046E-01D	Fecal Coliform
Pawtuxet River Main Stem	RI0006017R-03	Dissolved Oxygen
Peters River	RI0001003R-04	Lead
Point Judith Pond	RI0010043E-06H	Fecal Coliform
Blackstone River	RI0001003R-01A	Lead, Ammonia (Unionized)
Blackstone River	RI0001003R-01B	Lead, Ammonia (Unionized)

8. New Impairments

New data indicate a number of new impairments - both for waterbodies not previously identified as impaired and for those previously listed for another cause. Table 24 shows the new impairments on the 2008 303(d) List.

Table 24 New Impairments included on the 2008 303(d) List

Waterbody Name	Waterbody ID number	Cause of Impairment	
Bailey's Brook & Tribs	RI0007035R-01	Enterococcus	
Blackamore Pond	RI0006018L-06	Total Phosphorus	
Blackstone River	RI0001003R-01A & -01B	PCBs & Mercury in Fish Tissue	
Canob Brook	RI0008040R-23	Iron	
Chickasheen Brook	RI0008039R-05A	Enterococcus	
East Passage	RI0007029E-01O	Dissolved Oxygen	
Lake Washington	RI0005047L-04	Total Phosphorus	
Melville Ponds	RI0007029L-01	Total Phosphorus	
Mill River	RI0001003R-03	Fecal Coliform	
Mud Brook	RI0008039R-39	Enterococcus	
Parsonage (Knowles) Brook	RI0007024R-02	Fecal Coliform, Enterococcus	
Pawcatuck River & Tribs	RI0008039R-18D	Enterococcus	
Pawcatuck River & Tribs	RI0008039R-18C	Enterococcus	
Unnamed Tribs to Slack	RI0002007R-15	Enterococcus	
Reservoir	K10002007K-15	Enterococcus	
West Passage	RI0007027E-03J	Dissolved Oxygen	
White Brook Pond	RI0008039L-26	Total Phosphorus	

J. Wetlands Assessment

The Department of Environmental Management (DEM) Offices of Water Resources and Compliance and Inspection, supported by the Environmental Protection Agency (EPA) and with technical assistance of the New England Interstate Water Pollution Control Commission (NEIWPCC), has continued to implement and build a comprehensive state wetlands program by administering and enforcing state laws and regulations, by completing regulatory, policy, and administrative improvements, by building on successful outreach and planning projects, and by drafting a wetland monitoring plan. The RIDEM Wetland Programs rely on work completed by other RIDEM offices, and by federal, state, and local partners, including the Coastal Resources Management Council (CRMC), to ensure maximum protection of freshwater and coastal wetlands and to build a comprehensive program reflecting the EPA core essential elements.

Rhode Island has adopted a goal of no-net loss of wetlands consistent with that established by the federal government. Over the five-year period of 2001-2005, the state freshwater wetland permitting programs have approached but not yet achieved this goal. The permitted net loss of freshwater wetlands by RIDEM and CRMC over the five years, 2001 through 2005, is 1.3 acres annually, which is an indication that permitted losses are being minimized by the regulatory programs, largely due to strong avoidance and minimization requirements implemented by both agencies. The state is aware, however, that greater losses occur due to unauthorized alterations. While some of this loss is identified via compliance programs, not all losses are reported and as a result the state is not able to fully quantify its

unauthorized losses. In addition managers continue to be confronted with challenges in protecting the functions and values of wetlands from the cumulative impacts of land development and from hydromodifications.

For a full discussion of wetland permits and decisions; permitted losses and gains; compliance, inspection and restoration; and regulation and policy development please see the Status and Trends Report (Jan. 2007) at http://www.dem.ri.gov/programs/benviron/water/wetlands/stattr.htm.

To fulfill Clean Water Act requirements to report on wetland condition in addition to reporting on net loss and gain of wetland area, RIDEM with strong grant support from EPA and technical assistance from NEIWPCC, developed a Freshwater Wetland Monitoring and Assessment Plan (2006) available at http://www.dem.ri.gov/programs/benviron/water/wetlands/monitor.htm. The plan is expected to be incorporated as an element of the state's Water Monitoring Strategy. It was developed with an emphasis on how information might be utilized and applied to improve protection and management of wetlands. With limited financial and human resources to implement systematic monitoring, RIDEM is piloting rapid assessment methods developed by other states.

With competitive funding from EPA for special projects Rhode Island has continued to pursue wetland improvements by building on successful outreach and training, by protection of vulnerable vernal pool wetlands, assessing project outcomes in the field, and by policy development. Wetlands and other valuable natural resources are protected through a strong statewide network of conservation processionals and organizations. A recent RIDEM analysis revealed that 28% of all palustrine and estuarine wetlands are on protected lands.

A full discussion of wetland monitoring and assessment, restoration, outreach, and conservation can be found in the Status and Trends Report (Jan. 2007) at http://www.dem.ri.gov/programs/benviron/water/wetlands/stattr.htm.

K. Public Health

1. Fish Consumption Advisories

All states in the northeast have issued fish advisories for mercury and other contaminants, warning residents, particularly children and pregnant women, to limit ingestion of certain fish species or fish caught in particular waterbodies. Unlike other northeast states, Rhode Island has not supported a routine surveillance program for fish tissue. To fill this data gap, RIDEM's Water Monitoring Strategy recommends that fish tissue be assessed systematically within the proposed rotating basin approach.

Consumption advisories are based on risk assessments conducted by the Rhode Island Department of Health's (HEALTH) Office of Environmental Health Risk Assessment using fish tissue contaminant data collected from fish in Rhode Island waters. Availability of fish tissue data is limited due to the historical lack of a monitoring program. The current health advisories regarding fish consumption, issued by HEALTH's Office of Environmental Risk Assessment, are based largely on data derived from other entities, primarily research conducted by the EPA Aquatic Ecology Division at its Narragansett Laboratory. Only a small number of waterbodies and fish, however, have been tested for contaminants. These tests, along with more thorough testing across New England, show that fish can contain unsafe levels of mercury, dioxins and polychlorinated biphenyls (PCBs). The data in Rhode Island, however, show there is not

a consistent trend of elevated contaminant levels in fish among all waterbodies tested. Therefore, as described in the CALM, a waterbody is considered impaired for fish consumption use when there is a HEALTH consumption advisory for some fish species or for any consumer group, as determined from fish tissue data collected within a particular waterbody. The current fish consumption advisories and advise on mercury in fish as issued by HEALTH can be found at http://www.health.ri.gov/environment/risk/fish.php. In addition, because the statewide freshwater advisory against consumption of fish species known to contain the most mercury, and the statewide saltwater advisory against consumption of fish species known to contain mercury and PCBs are precautionary, region-wide advisories, and not based on actual contaminant monitoring data collected within Rhode Island waters, these advisories are not reflected in the assessment of Fish Consumption use. Summaries of Fish Consumption use assessment by waterbody type can be see in Tables 5, 8, 14, and 15.

2. Shellfish Consumption

Among the state's coastal waters, all waters classified as SA and SA{b} are designated for shellfishing uses. This consists of 84,902 acres or about 85% of the total; which excludes Rhode Island Sound and Block Island Sound. Within designated shellfishing waters, 79%, or 66,637 acres are currently open (Fully Supporting) with 21%, or 17,402 acres closed permanently or managed conditionally (Not Supporting). This has been the trend since the 2002 assessments.

The RIDEM Shellfish Growing Area Monitoring Program provides an extensive dataset concerning pathogens in the Narragansett Bay, other embayments and coastal ponds. The program assures compliance with the USFDA National Shellfish Sanitation Program (NSSP) which regulates the interstate shellfish industry and enforces a national health standard among all shellfish producing states. As part of Rhode Island's agreement with USFDA, RIDEM, collects samples from 17 shellfish growing areas and analyzes for total and fecal coliform bacteria. The growing areas encompass all of Narragansett Bay and its shellfish harboring tributaries, all of the south shore coastal salt ponds, Little Narragansett Bay and Block Island. There are 303 fixed stations established in the program with from 9 to 39 stations sampled in each growing area. The frequency of sampling varies with the management status of the growing area. All open or conditional areas are sampled at least six times per year. With the exception of areas monitored by NBC, permanently closed areas are not as regularly sampled, which creates a gap in the data coverage. There are currently 32 permanently closed areas.

Pathogen data, and other data where relevant, supports assessment of the shellfishing use and decisions to open and close areas to shellfish harvesting. RIDEM announces seasonal shellfish closures and any changes to shellfish closure status, annually in May. A map of the status of shellfish areas, including closed areas, is available at http://www.dem.ri.gov/maps/mapfile/shellfsh.pdf. It is important to note that some of the closed shellfish areas shown on the Shellfish Closure Area maps include waters classified as SB or SB1. While Class SB and SB1 waters are not designated for shellfishing use, incorporating them into the description of shellfish closure areas allows for siting of enforceable shellfish closure lines and for ease of informing the public via maps, of closed areas whether the closure is due to pollution or a designated classification. Summary of the Shellfish Consumption use assessment is shown in Tables 14 and 15.

3. Bathing Beach Monitoring and Closures

The Rhode Island Department of Health (HEALTH) is responsible for the licensing and regulating of bathing beach facilities in the state of Rhode Island. With help from the USEPA, HEALTH monitors all licensed beaches throughout the state. Licensed beaches include salt and freshwater, as well as public and private facilities. During the 2006 season, 122 bathing beaches met HEALTH's "bathing Beaches" criteria and were licensed with HEALTH as recreational facilities. During the 2007 season, 119 bathing beaches met the criteria are were licensed with HEALTH.

HEALTH licensed 70 saltwater bathing beaches in 2006, and 69 in 2007. With federal support via EPA EMPACT and BEACH Act grants, over the last five years HEALTH was able to develop and expand their program for coastal beaches to increase sampling frequency as well as investigation of pollution sources causing beach closures. A risk –based tiered approach is used to determine sampling frequency which ranges from twice per season to weekly throughout the beach season. HEALTH may also include near-shore and off-shore areas at selected beaches in order to discern of pathogens from CSOs from that of local sources.

USEPA grants do not currently provide funds to monitor freshwater bathing beaches. Therefore, HEALTH requires licensed freshwater facility managers to sample bathing waters adjacent to their facilities, on a HEALTH-approved sampling schedule and submit the results to HEALTH in a timely manner.

Regulations require HEALTH to ensure beach water meets bacteriological standards. Water sample results are compared with the state's water quality standards for swimming. As required in the federal BEACH Act, HEALTH changed its indicator bacteria from fecal coliform to enterococci in 2004. Any beaches exceeding the criteria are re-sampled immediately. HEALTH has the jurisdiction to close any licensed bathing area when there is a violation of the standard until the bacteria levels are within acceptable limits. With EPA funding, HEALTH has improved public notification procedures and developed a web-site http://www.ribeaches.org/index.cfm.

The 2006 bathing season had an increase in beach closures and closure days (351 closure days) from the 2005 season (65 closure days). The intensity and total volume of rainfall was higher during the summer of 2006 than 2005. Total rainfall increased from only 6.24 inches in 2005 to 14.65 inches in 2006. As shown in Table 25, there were 91 recorded closures totaling 351 closure days during the 2006 season. This represents an 81% increase in closure days from the 2005 bathing season. More information on HEALTH's Beach Monitoring Program 2006 Season Report can be found at http://www.ribeaches.org/pdflib/FINAL_RI_Beach_Prog_2006_Season_Report.pdf.

The 2007 bathing season had a significant decrease in beach closures and closure days from the 2006 season. Only 96 beach closure days were recorded for 2007. The intensity and total volume of rain was lower during the summer of 2007 than the summer of 2006. As shown in Table 26, there were 43 recorded closures totaling 96 closure days during the 2007 season which represents a 72% decrease in closure days from the 2006 bathing season. More information on HEALTH's Beach Monitoring Program 2007 Season Report can be found at http://www.ribeaches.org/pdflib/RI Beach Program 2007 Season Report.pdf.

Table 25 Rhode Island Department of Health Beach Monitoring Program 2006 Beach Closures

Beach Name	Days Closed	Problems	
Buck Hill Campground	6	Run-off, Wildlife	
Camp Fuller	8	Run-off, Wildlife	
Camp Grosvenor	4	Run-off, Wildlife	
Camp Massasoit	4	Run-off, Wildlife	
Camp Meehan	4	Run-off, Wildlife	
Camp Ruggles	1	Run-off, Wildlife	
Camp St. Dorothy	6	Run-off, Newport CSO?	
City Park	17	Run-off, Boats, Wildlife	
Conimicut Point	47	Providence CSO?, Wildlife, Run- off	
Easton's Beach	12	Stormwater, Pump station, Newport CSO?	
Fort Adams	7	Run-off, Boats	
Goddard Park	10	Run-off, Boats, Wildlife	
Gorton Pond	47	Run-off	
Governor Notte Park	2	Wildlife	
Holiday Acres	2	Run-off, Wildlife	
Kent County YMCA	8	Run-off, Wildlife	
Mackerel Cove	2	Run-off	
Matunuck Town Beach	2	Run-off?	
North Kingstown Town Beach	1	Run-off, Boats	
Oakland Beach	15	Run-off, Wildlife	
Saunderstown Yacht Club	2	Run-off, Boats	
Scarborough State Beach - North	8	Stormwater Run-off	
Scarborough State Beach - South	8	Stormwater Run-off	
Third Beach	14	Run-off, Boats	
Warren Town Beach	29	Run-off, Boats	
Willow Dell Beach Club	2	Run-off?	
Total	351		

Table 26 Rhode Island Department of Health Beach Monitoring Program 2007 Beach Closures

Beach Name	Days Closed	Problems	
Atlantic Beach Club	8	Stormwater, Pump station, Newpo. CSO?	
Barrington Town Beach	6	Run-off, Providence CSO?	
Bristol Town Beach	6	Run-off, Wildlife, Providence CSO?	
Camp Grosvenor	2	Run-off, Wildlife	
City Park	3	Run-off, Boats, Wildlife	
Conimicut Point	3	Providence CSO?, Wildlife, Run-off	
Dyer Woods Nudist Campground	1	Run-off, Wildlife	
Easton's Beach	4	Stormwater, Pump station, Newport CSO?	
Ginny B. Campground	12	Run-off, Wildlife	
Goddard Park	1	Run-off, Boats, Wildlife	
Governor Notte Park	2	Wildlife	
Harmony Hill School	3	Run-off, Wildlife	
Hope Community Services Beach	4	Run-off, Wildlife	
Kent County YMCA	2	Run-off, Wildlife	
Ninigret Park	1	Run-off, wildlife	
North Kingstown Town Beach	6	Run-off, Boats	
Oakland Beach	7	Run-off, Wildlife	
Plum Beach Club	1	Stormwater	
Scarborough State Beach - North	3	Stormwater Run-off	
Scarborough State Beach - South	3	Stormwater Run-off	
Third Beach	1	Run-off, Boats	
W. Alton Jones	1	Wildlife	
Warren Town Beach	15	Run-off, Boats	
WWII Memorial Park Beach	1	Run-off, Wildlife	
Total:	96		

4. Drinking Water Program and Assessments

The Rhode Island Department of Health (HEALTH), Office of Drinking Water Quality is delegated to administer the EPA's Safe Drinking Water Act. The Office of Drinking Water Quality (DWQ) monitors approximately 482 public water systems, which include surface and groundwater supplies. DWQ primarily monitors waters within the distribution system to evaluate for compliance. The larger public drinking water suppliers monitor the source waters for several parameters to adjust treatment levels as necessary for compliance. More information about HEALTH's DWQ program can be found at http://www.health.ri.gov/environment/dwq/index.php.

Since HEALTH/DWQ requires filtration and disinfection for all surface waters, this report assesses surface water quality from the perspective of whether or not the water source required more than reasonable treatment. According to DWQ, there have been no closures of public drinking water systems during 2006-2007 due to water quality problems in the surface water supply.

The terminal reservoir is the location within the drinking water supply system where HEALTH requires water samples to be collected for compliance evaluation of the surface water. In general, sampling conducted within the drinking water supply system upstream of the terminal reservoir, has been determined by HEALTH to be too limited in scope to use in conducting a drinking water use assessment. Therefore, these upstream waters are considered unassessed for drinking water use in this report. Summaries of drinking water use assessments are shown in Table 5 for rivers and streams and in Table 8 for lakes and reservoirs.

CHAPTER 4 GROUNDWATER ASSESSMENTS

In Rhode Island, groundwater is a locally abundant and widely used resource. Approximately 26% of the state's population is supplied with drinking water from public and private wells (Solley et al 1998). Groundwater resources are expected to be utilized to meet a substantial part of the state's future water supply needs. The number of public wells, as designated by the Department of Health has increased from 647 in September 2005 to 663 in 2007. Twenty-seven percent of these are community systems that serve residential populations on a daily basis. To augment existing supplies, RIDEM is continuing to provide guidance and assistance to the water suppliers regarding the development of groundwater-based water supplies. At the state level, RIDEM is collaborating with the RI Water Resources Board on plans for development of groundwater supplies form the Big River Management Area.

Groundwater quality in most parts of the state is suitable for human consumption and other uses without treatment. For an assessment of groundwater quality, refer to the description in the 2006 305(b) Report – Chapter IV. The report is available on the RIDEM website at: http://www.dem.ri.gov/pubs/305b/305b2006.pdf.

An area of greater management focus has been the impacts of nitrogen in groundwater to surface waters. RIDEM adopted new state rules for septic systems (onsite wastewater treatment systems or "OWTS") in 2008 in order to improve the treatment of onsite wastewater for the protection of public health and the state's water resources. These changes included revised technical standards for siting and design of onsite systems, including specific provisions to increase setback distances to drinking water wells and requirements for systems to utilize nitrogen reducing technology in areas with onsite wells and OWTSs on any lot that exceeds the design standard of 3 bedrooms per 20,000 square feet. Nitrogen reducing technology is also required for all OWTS applications (new systems and alterations or repairs to existing systems) in the RI Coastal Resources Management Agency Salt Pond and Narrow River Critical Resource Areas. Nitrogen has been identified as one of the primary sources of water quality problems in these areas. In addition to the new state Rules for onsite systems, the state enacted a cesspool phase-out law in 2007 requiring the removal of all cesspools by 2013 within 200 feet of a coastal shoreline feature (anywhere in the state), within 200 feet of any public well, and within 200 feet of a waterbody with an intake for a public water supply system.

CHAPTER 5 PUBLIC PARTICIPATION

A. Public Review of Consolidated Assessment and Listing Methodology

Public notification of the availability of the draft Consolidated Assessment and Listing Methodology (CALM) for use in development of the 2008 Integrated Report, was announced on October 3, 2006. The announcement was posted on the Department's website, issued in a press release, and mailed and emailed to numerous interested stakeholders. During a 30 day public comment period, the Department received one comment (Appendix K). The CALM was published final on February 1, 2007.

B. Public Submission of Data

Public participation for the Integrated Report began with a public request for submissions of data and information for use in the development of the Integrated Report and Lists (Appendix L). The request for data was posted on the Department's website, mailed via direct and electronic mailing to a host of interested stakeholders, and announced during meeting and work group functions. The public notice of the request for data for the 2008 Integrated Water Quality Monitoring and Assessment Report was posted on February 15, 2007. In addition, the Department directly contacted groups and organizations known to have collected water quality data, including local, state, and federal agencies, members of the public, and academic institutions.

Data Quality Assurance and Data Quality Objective preferences for use in assessments and a time schedule by which data must be submitted for consideration in developing the 2008 Integrated Report, were noted in the data request. The Department allowed two months for the submission of data subsequent to the publication of the data solicitation notice. A cutoff date is necessary to ensure adequate time for staff to process, assess, and report the information by the EPA mandated deadlines. Data and information submitted after the deadline will be considered for future assessments. The reporting period (usually data collected within the preceding three years) was also identified in the public notice. The 2008 Integrated Report includes new data collected generally between 2004 – 2006 however some data for 2007 was also available and met data quality needs.

C. Public Review of Draft Integrated Lists

Notification of the availability of the draft 2008 303(d) List was posted on the Department's website, issued as a press release, and mailed and emailed to numerous stakeholders on February 20, 2008 (Appendix M). Only Category 5 (Impaired Waters List) of the Integrated Report is subject to US EPA approval and public participation requirements. While the Department provided all 5 Draft Integrated Lists for public information and education purposes, comments were sought only on the Category 5 list (303(d) List of Impaired Waters). The notice also announced that a public workshop would be held on March 4, 2008 to discuss the Integrated Reporting format and draft 303(d) List. Eleven people attended the workshop which lasted approximately 2 hours. The public comment period ended on March 12, 2008. Responses to comments received on the draft 2008 303(d) List are available in Appendix N.

	2008 Category Index I	by Waterbody Name		
ASSESSMENT UNIT/WBID#	Waterbody Name	Waterbody Size	Units	Category
RI0001006R-01A	Abbott Run Brook North & Tribs	1.95	MILES	5
RI0001006R-01B	Abbott Run Brook South & Tribs	1.66	MILES	5
RI0008040R-01	Acid Factory Brook & Tribs	4.30	MILES	2
RI0009041R-01	Adamsville Brook & Tribs	15.25	MILES	2
RI0008039R-35	Aguntaug Brook	0.58	MILES	3
RI0002007R-17	Airport Creek	0.69	MILES	3
RI0008039R-01	Alewife Brook	1.08	MILES	3
RI0006015R-01	Allen Richard Brook	1.09	MILES	3
RI0007027E-01A	Allen's Harbor	0.09	SQUARE MILES	5
RI0007027E-01B	Allen's Harbor	0.03	SQUARE MILES	2
RI0010047L-01	Almy Pond	49.85	ACRES	4A
RI0006018L-02	Almy Reservoir	52.93	ACRES	2
RI0008040L-01	Alton Pond	44.21	ACRES	4A
RI0008040L-01	Annaquatucket Mill Pond	6.30	ACRES	3
RI0007027E-01	Annaquatucket River & Tribs	2.38	MILES	3
RI0007027R-01	Annawomscott Brook	3.02	MILES	3
RI0007025E-01	Apponaug Cove	0.32	SQUARE MILES	5
RI0007025E-01	Arnold Mills Reservoir (Pawtucket Reservoir)	251.51	ACRES	2
RI0005011L-03	Arnold Pond	73.57	ACRES	2
RI0003011L-03	Asa Pond	23.85	ACRES	4C
RI0010043L-02	Ash Swamp Brook & Tribs	3.06	MILES	5
RI0001000R-04	Ashaway River & Tribs	1.77	MILES	5
RI0008039R-02A	Ashaway River & Tribs Ashaway River & Tribs	1.08	MILES	3
RI0008039K-02B	Ashville Pond	25.68	ACRES	4A
RI0008040L-04	Assapumpset Brook & Tribs	5.90	MILES	4A 4A
RI0002007R-01	·	4.75	MILES	5
RI0007035R-01	Bailey's Brook & Tribs Baker Brook	1.36	MILES	5
		0.55		
RI0007025R-06	Baker Creek		MILES	4A
RI0008039L-14	Barber Pond	28.16	ACRES	4A
RI0006015L-06	Barden Reservoir	247.12	ACRES	3
RI0007029R-02	Barker Brook	1.63	MILES	3
RI0003008L-02	Barney Pond	23.84	ACRES	5
RI0007021E-01A	Barrington River	0.95	SQUARE MILES	4A
RI0007021E-01B	Barrington River	0.06	SQUARE MILES	2
RI0005010L-01	Beach Pond	142.74	ACRES	4C
RI0006012R-01	Bear Brook & Tribs	6.46	MILES	3
RI0006015R-02	Bear Tree Brook	1.24	MILES	2
RI0008039R-03	Beaver River & Tribs	16.80	MILES	2
RI0007027L-02	Belleville Ponds	130.27	ACRES	5
RI0007027R-02	Belleville Upper Pond Inlet	2.99	MILES	2
RI0001002R-25	Bettey Brook	1.13	MILES	3
RI0006015L-12	Betty Pond	24.03	ACRES	3
RI0006012R-02	Big River & Tribs	4.07	MILES	2
RI0007027E-02A	Bissel Cove	0.11	SQUARE MILES	5
RI0007027E-02B	Bissel Cove	0.01	SQUARE MILES	2
RI0006016R-01	Black Rock Brook & Tribs	2.06	MILES	3
RI0006016L-01	Black Rock Reservoir	21.86	ACRES	3
RI0006018L-06	Blackamore Pond	20.44	ACRES	5
RI0001003R-01A	Blackstone River	14.29	MILES	5

1

Appendix A 2008 Index of Waterbodies and Category Listing

ASSESSMENT UNIT/WBID#	Waterbody Name	Waterbody Size	Units	Category
RI0001003R-01B	Blackstone River	1.64	MILES	5
RI0001000R 01B	Blanchard Brook	0.23	MILES	2
RI0010046E-02A	Block Island Waters	0.02	SQUARE MILES	2
RI0010046E-02B	Block Island Waters	0.04	SQUARE MILES	2
RI0010046E-02C	Block Island Waters	0.03	SQUARE MILES	2
RI0010046E-02D	Block Island Waters	2.05	SQUARE MILES	2
RI0007029R-03	Bloody Brook	1.41	MILES	3
RI00070201C00	Blue Pond	93.93	ACRES	3
RI0008040L-14	Boone Lake	45.64	ACRES	4A
RI0010031R-01	Borden Brook & Tribs	7.00	MILES	3
RI0005047L-03	Bowdish Reservoir	219.37	ACRES	4C
RI0005047E-05	Boyd Brook	2.70	MILES	3
RI0001002R-01A	Branch River & Tribs	6.70	MILES	3
RI0001002R-01B	Branch River & Tribs	4.06	MILES	5
RI0001002R-01B	Brandy Brook	1.62	MILES	2
RI0000013R-04	Brandy Brook & Tribs	4.23	MILES	3
RI0001002R-02	Breakheart Brook & Tribs	5.86	MILES	2
RI0008040R-02	Breakheart Pond	43.79	ACRES	4C
RI0008040L-13		84.06	ACRES	4C 4A
RI0007020L-02	Brickyard Pond	0.29	SQUARE MILES	2
RI0005011L-07	Briggs Marsh Pond	10.56	ACRES	3
	Briggs Pond Bristol Harbor	0.85	SQUARE MILES	<u> </u>
RI0007026E-01A				
RI0007026E-01B	Bristol Harbor	0.18	SQUARE MILES	2
RI0007026E-01C	Bristol Harbor	0.82	SQUARE MILES	1
RI0007026E-01D	Bristol Harbor	0.17	SQUARE MILES	1
RI0005047R-01 RI0008040L-13	Brown Brook & Tribs Browning Mill Pond (Arcadia Pond)	3.27 50.03	MILES ACRES	3 4A
	, , ,			
RI0010043R-06	Browns Brook	1.60	MILES	3
RI0006015L-09	Brush Meadow Pond	10.34	ACRES	3
RI0007025E-02	Brushneck Cove	0.12	SQUARE MILES	5
RI0008040R-03A	Brushy Brook & Tribs	4.68	MILES	2
RI0008040R-03B	Brushy Brook & Tribs	2.66	MILES	5
RI0008040R-03C	Brushy Brook & Tribs	0.45	MILES	2
RI0007024R-01	Buckeye Brook & Tribs	3.69	MILES	5
RI0005011R-01	Bucks Horn Brook & Tribs	5.68	MILES	2
RI0010043L-14	Bull Head Pond	5.56	ACRES	3
RI0006015R-05	Bullhead Brook	1.25	MILES	3
RI0006016R-07	Burlingame Brook	0.97	MILES	3
RI0001002L-10	Burlingame Reservoir	67.24	ACRES	3
RI0001006R-06	Burnt Swamp Brook & Tribs	1.35	MILES	2
RI0007025E-03	Buttonwoods Cove	0.08	SQUARE MILES	5
RI0005047R-08	Cady Brook	5.88	MILES	3
RI0003008L-04	Canada Pond	17.63	ACRES	3
RI0008040R-23	Canob Brook	0.29	MILES	5
RI0008040L-23	Canob Pond	12.87	ACRES	3
RI0008040R-04A	Canonchet Brook & Tribs	5.31	MILES	5
RI0008040R-04B	Canonchet Brook & Tribs	4.54	MILES	5
RI0006012L-04	Capwell Mill Pond	23.88	ACRES	3
RI0005011L-01	Carbuncle Pond	38.92	ACRES	2
RI0001002R-27	Card Machine Brook	0.63	MILES	3
RI0010043E-01	Cards Pond	0.06	SQUARE MILES	3
	Carls Pond	6.90	ACRES	4C

Appendix A 2008 Index of Waterbodies and Category Listing

ASSESSMENT UNIT/WBID#	Waterbody Name	Waterbody Size	Units	Category
RI0008040L-02	Carolina Trout Pond	3.30	ACRES	3
RI0006013L-13	Carr Pond (Coventry)	10.22	ACRES	3
RI0010044L-03	Carr Pond (N. Kingstown)	54.56	ACRES	2
RI0006012L-01	Carr Pond (W. Greenwich)	81.31	ACRES	2
RI0006012R-03	Carr River & Tribs	8.18	MILES	2
RI0001006R-07	Catamint Brook	1.96	MILES	3
RI0007025R-02	Cedar Brook & Tribs	2.02	MILES	3
RI0006018R-01	Cedar Swamp Brook & Tribs	3.47	MILES	5
RI0008039R-04	Cedar Swamp Brook & Tribs	3.74	MILES	3
RI0005047L-05	Cedar Swamp Pond	7.78	ACRES	3
RI0010043L-02	Cedar Swamp Pond (South Kingstown)	10.07	ACRES	3
RI0008039L-01	Chapman Pond	172.77	ACRES	5
RI0001002R-03	Chepachet River & Tribs	6.89	MILES	3
RI0001002R 00	Cherry Brook & Tribs	3.13	MILES	3
RI0001003K-02	Cherry Valley Pond	20.82	ACRES	3
RI0001002L-14	Chickasheen Brook	1.59	MILES	5
RI0008039R-05B	Chickasheen Brook & Tribs	7.30	MILES	2
RI0008039R-06C	Chipuxet River	3.85	MILES	2
RI0008039R-06A	Chipuxet River & Tribs	3.36	MILES	3
RI0008039R-06B	Chipuxet River & Tribs Chipuxet River & Tribs	8.16	MILES	5
RI0001002R-04	Chocalog River & Tribs	2.90	MILES	3
RI0001002IX-04	Clark Pond	20.39	ACRES	3
RI0005011E-00	Clarke Brook	1.19	MILES	3
RI0005047L-08	Clarksville Pond	15.03	ACRES	2
RI0003047L-08	Clayhead Swamp	6.60	ACRES	3
RI00010046L-05	Clear River	0.89	MILES	5
RI0001002R-05D	Clear River & Tribs	2.44	MILES	3
RI0001002R-05A	Clear River & Tribs Clear River & Tribs	1.75		3
	Clear River & Tribs	9.74	MILES	4C
RI0001002R-05C			MILES	
RI0010042C-01	Coastal Woters Searth arough	78.62	MILES	2
RI0010042E-02A	Coastal Waters - Scarborough	0.03	SQUARE MILES	
RI0010042E-02B	Coastal Waters - Scarborough	0.21	SQUARE MILES	2
RI0010042E-02C	Coastal Waters - Scarborough	2.15	SQUARE MILES	2
RI0010042E-01A	Coastal Waters - Tucker's Dock	0.03	SQUARE MILES	2
RI0010042E-01B	Coastal Waters - Tucker's Dock	0.32	SQUARE MILES	2
RI0010042E-01C	Coastal Waters - Tucker's Dock	0.68	SQUARE MILES	2
RI0007027R-03	Cocumcussoc Brook & Tribs	3.29	MILES	3
RI0010048R-01	Cold (Cole) Brook & Tribs	3.99	MILES	2
RI0005047R-05	Cold Spring Brook	0.57	MILES	3
RI0006016R-03	Colvin Brook	1.55	MILES	3
RI0008040R-05	Coney Brook & Tribs	3.91	MILES	5
RI0006012R-04	Congdon River & Tribs	5.06	MILES	2
RI0006015L-08	Coomer's Lake	15.55	ACRES	2
RI0006015R-06	Cork Brook	2.99	MILES	2
RI0006015R-07	Coventry Brook	1.02	MILES	2
RI0006013L-03	Coventry Reservoir (Stump Pond)	168.00	ACRES	3
RI0006016R-04	Cranberry Brook	2.43	MILES	3
RI0010031L-01	Creamer Pond	9.02	ACRES	3
RI0005047R-04	Croff Farm Brook	1.25	MILES	3
RI0010044R-03	Crooked Brook	2.06	MILES	4A
RI0001004R-01	Crookfall Brook & Tribs	6.08	MILES	2
RI0010043L-04	Cross Mills Pond	17.09	ACRES	3

Appendix A 2008 Index of Waterbodies and Category Listing

ASSESSMENT UNIT/WBID#	Waterbody Name	Waterbody Size	Units	Category
RI0010043R-01	Cross Mills Stream & Tribs	0.76	MILES	3
RI0002007R-02	Cutler Brook & Tribs	3.21	MILES	2
RI0007025R-04	Dark Entry Brook	2.13	MILES	4A
RI0007027L-05	Davol Pond	15.82	ACRES	3
RI0001002R-23	Dawley Brook	1.01	MILES	3
RI0008039L-25	Dawley Pond	9.65	ACRES	3
RI0010042R-01	Deadman Brook & Tribs	1.45	MILES	3
RI0010043L-08	Deep Pond (Charlestown)	14.87	ACRES	2
RI0008040L-12	Deep Pond (Exeter)	2.44	ACRES	5
RI0008040R-06	Diamond Brook & Tribs	1.22	MILES	3
RI0001006L-01	Diamond Hill Reservoir	357.62	ACRES	2
RI0006015R-08	Dolly Cole Brook & Tribs	8.35	MILES	2
RI0001002R-06	Dry Arm Brook & Tribs	3.27	MILES	3
RI0006018R-02A	Dry Brook & Tribs	1.59	MILES	3
RI0006018R-02B	Dry Brook & Tribs	1.84	MILES	3
RI0010048R-02A	Dundery Brook	1.04	MILES	3
RI0010046R-02B	Dundery Brook	1.10	MILES	3
RI0010048R-02C	Dundery Brook	1.07	MILES	2
RI0008039R-30	Dutemple Brook	1.83	MILES	3
RI0006018L-07	Dyer Pond	6.98	ACRES	3
RI0007029E-01A	East Passage	20.97	SQUARE MILES	1
RI0007029E-01B	East Passage	4.16	SQUARE MILES	1
RI0007029E-01C	East Passage	0.03	SQUARE MILES	5
RI0007029E-01D	East Passage	0.56	SQUARE MILES	2
RI0007029E-01E	East Passage	0.03	SQUARE MILES	2
RI0007029E-01E	East Passage	0.00	SQUARE MILES	2
RI0007029E-011	East Passage	0.04	SQUARE MILES	2
RI0007029E-01H	East Passage	0.05	SQUARE MILES	2
RI0007029E-011	East Passage	0.03	SQUARE MILES	2
RI0007029E-01J	East Passage	0.33	SQUARE MILES	2
RI0007029E-013		0.00	SQUARE MILES	2
RI0007029E-01K	East Passage	0.00	SQUARE MILES	2
RI0007029E-01L	East Passage	0.80	SQUARE MILES	2
RI0007029E-01M	East Passage		SQUARE MILES	2
	East Passage	0.10		
RI0007029E-010	East Passage	1.57	SQUARE MILES	5
RI0001006R-03	East Sneech Brook	2.66	MILES	5
RI0007020L-07	Echo Lake	24.39	ACRES	4C
RI0001002L-03	Echo Lake (Pascoag Reservoir)	349.07	ACRES	4C
RI0008040L-16	Eisenhower Lake	55.31	ACRES	4A
RI0008040L-05	Ell Pond	4.90	ACRES	3
RI0008040R-19	Factory Brook	0.62	MILES	3
RI0010043L-03	Factory Pond	29.57	ACRES	3
RI0010043R-02	Factory Pond Stream & Tribs	1.13	MILES	4A
RI0008040R-07	Falls River & Tribs	6.29	MILES	2
RI0006017L-08	Fenner Pond	19.47	ACRES	5
RI0008039R-07	Fisherville Brook & Tribs	6.17	MILES	2
RI0008040R-08	Flat River	2.60	MILES	3
RI0006013R-02	Flat River & Tribs	3.63	MILES	3
RI0006013L-01	Flat River Reservoir (Johnson Pond)	647.14	ACRES	4C
RI0006016L-03	Fones Pond	6.33	ACRES	3
RI0007025R-07	Fosters Brook	0.15	MILES	3
RI0007032R-01	Founders Brook	1.00	MILES	3

Appendix A 2008 Index of Waterbodies and Category Listing

ASSESSMENT	Waterbody Name	Waterbody Size	Units	Category
UNIT/WBID#	·	•		
RI0007028R-01	Frenchtown Brook & Tribs	8.55	MILES	5
RI0010045R-01	Fresh Meadow Brook & Tribs	6.01	MILES	3
RI0010043L-12	Fresh Pond	8.39	ACRES	3
RI0010046L-02	Fresh Pond	19.71	ACRES	2
RI0007028R-02	Fry Brook & Tribs	7.19	MILES	4A
RI0008040L-22	Frying Pan Pond	16.47	ACRES	3
RI0007027L-06	Frys Pond	6.80	ACRES	3
RI0006017R-01	Furnace Hill Brook & Tribs	10.95	MILES	3
RI0010043L-16	Garden Pond	12.45	ACRES	3
RI0007035L-01	Gardiner Pond	92.44	ACRES	4C
RI0008039R-08	Genessee Brook & Tribs	1.44	MILES	3
RI0002007L-02	Georgiaville Pond	96.91	ACRES	4C
RI0010044R-01	Gilbert Stuart Stream	0.21	MILES	1
RI0008040R-24	Glade Brook	0.41	MILES	3
RI0008039R-09	Glen Rock Brook & Tribs	6.20	MILES	2
RI0008039L-19	Glen Rock Reservoir	30.25	ACRES	2
RI0007025L-01	Gorton Pond	58.30	ACRES	4A
RI0007025R-13	Gorton Pond Trib	0.37	MILES	4A
RI0008039L-23	Grass Pond	8.26	ACRES	3
RI0008040R-09	Grassy Brook & Tribs	2.08	MILES	3
RI0008040L-08	Grassy Pond	22.57	ACRES	3
RI0007027R-08	Great Creek	0.53	MILES	3
RI0005011L-05	Great Grass Pond	50.79	ACRES	3
RI0010046E-01A	Great Salt Pond	0.31	SQUARE MILES	2
RI0010046E-01B	Great Salt Pond	0.57	SQUARE MILES	1
RI0010046E-01D	Great Salt Pond	0.01	SQUARE MILES	1
RI0010046E-01C	Great Salt Pond, Trim's Pond and	0.11	SQUARE MILES	5
	Harbor Pond			
RI0010043E-02	Greenhill Pond	0.66	SQUARE MILES	5
RI0007025E-04A	Greenwich Bay	3.04	SQUARE MILES	5
RI0007025E-04B	Greenwich Bay	0.46	SQUARE MILES	5
RI0007025E-05A	Greenwich Cove	0.30	SQUARE MILES	5
RI0007025E-05B	Greenwich Cove	0.15	SQUARE MILES	5
RI0007025R-11	Greenwood Creek	0.63	MILES	4A
RI0007027R-11	Hall Creek	0.59	MILES	3
RI0006013L-14	Hall Pond	33.49	ACRES	3
RI0001003L-04	Handy Pond (Upper Rochambeau Pond)	8.06	ACRES	2
RI0001003R-14	Handy Pond Tributary	1.10	MILES	3
RI0006015R-09	Hannah Brook	1.39	MILES	3
RI0001006L-03	Happy Hollow Pond	20.57	ACRES	2
RI0007025R-01	Hardig Brook & Tribs	5.48	MILES	5
RI00070231C01	Harris Brook & Tribs	2.75	MILES	2
RI0002007L-09	Harris Pond	10.08	ACRES	3
RI0002007E-09	Hawkins Brook & Tribs	2.87	MILES	3
RI0002007K-04	Hawkins Pond	24.52	ACRES	4C
RI0002007L-01	Hawkins Pond	11.29	ACRES	3
RI0005047L-09	Hawkinson Brook & Tribs	2.20		3
			MILES	
RI0008040L-21	Hazard Pond	16.00	ACRES	3
RI0001002R-26	Hemlock Brook	0.86	MILES	3
RI0006015R-10	Hemlock Brook & Tribs	18.15	MILES	2
RI0001002R-15	Herring Brook	0.93	MILES	3

Appendix A 2008 Index of Waterbodies and Category Listing

ASSESSMENT	Waterbody Name	Waterbody Size	Units	Category
UNIT/WBID#	·	,		J ,
RI0007029R-07	Hog Island Unnamed Tributary to Upper East Passage	0.34	MILES	3
RI0010043L-01	Hothouse Pond	12.39	ACRES	3
RI0001006L-07	Howard Pond	10.36	ACRES	2
RI0008039L-13	Hundred Acre Pond	84.16	ACRES	5
RI0006015R-31	Hunt Brook	1.12	MILES	3
RI0007028R-03A	Hunt River	5.42	MILES	4A
RI0007028R-03C	Hunt River	1.03	MILES	4A
RI0007028R-03D	Hunt River	0.97	MILES	2
RI0007028R-03B	Hunt River & Tribs	1.26	MILES	4A
RI0006015R-11	Huntinghouse Brook	4.03	MILES	2
RI0006015R-34	Huntington Brook	0.77	MILES	3
RI0006014L-07	Huron Pond	7.60	ACRES	3
RI0001006R-05	Indian Brook	0.88	MILES	3
RI0010045L-04	Indian Lake	264.66	ACRES	4A
RI0010045R-02	Indian Run Brook & Tribs	4.94	MILES	5
RI0001002R-16	Iron Mine Brook	1.35	MILES	3
RI0006016L-02	J.L. Curran Reservoir (Fiskeville	46.23	ACRES	4A
RI0008039L-20	James Pond	23.68	ACRES	3
RI0007036R-01	Jamestown Brook	1.43	MILES	5
RI0007027E-06	Jenny Pond, Prudence Island.	0.01	SQUARE MILES	2
RI0005047R-02	Keach Brook & Tribs	5.23	MILES	5
RI0001002L-11	Keech Pond	49.25	ACRES	4C
RI0008040R-10	Kelley Brook	2.96	MILES	2
RI0006015R-12	Kent Brook & Trib	1.34	MILES	2
RI0007027L-04	Kettle Hole Pond	7.88	ACRES	3
	Kettle Hole Pond to Secret Lake &			
RI0007027R-04	Tribs	1.09	MILES	3
RI0007034L-01	Kickemuit Reservoir (Warren Reservoir)	42.24	ACRES	4A
RI0007033E-01A	Kickemuit River	0.70	SQUARE MILES	5
RI0007033E-01B	Kickemuit River	0.07	SQUARE MILES	5
RI0007033E-01C	Kickemuit River	0.09	SQUARE MILES	5
RI0005047L-07	Killingly Pond	46.95	ACRES	3
RI0006015R-13	Killy Brook	2.82	MILES	3
RI0006015L-14	Kimball Reservoir	27.92	ACRES	3
RI0006015R-14	King Brook	1.27	MILES	3
RI0006015L-10	King Pond	17.90	ACRES	2
RI0010043L-11	King Tom Pond	12.80	ACRES	3
RI0010043R-12	King Tom Pond Stream	0.83	MILES	3
RI0005011L-08	Koszela Pond	6.24	ACRES	3
RI0006015L-13	Lake Aldersgate	15.19	ACRES	2
RI0001002L-18	Lake Bel Air	6.77	ACRES	3
RI0010042L-01	Lake Conochet/Little Neck Pond	22.91	ACRES	3
RI0005047L-04	Lake Washington	40.89	ACRES	5
RI0006017R-05	Lakewood Brook	0.55	MILES	3
RI0001004L-04	Laporte's Pond	4.56	ACRES	3
RI0008039L-11	Larkin Pond	41.66	ACRES	4A
RI0002007R-05	Latham Brook & Tribs	3.97	MILES	5
RI0007035R-04	Lawton Brook	0.38	MILES	5
RI0007035L-06	Lawton Valley Reservoir	81.40	ACRES	4C
RI0007033E 00	Leeson Brook	0.70	MILES	3
RI00030471C00	Leland Brook & Tribs	2.89	MILES	3
N10001002K-1/	Leianu Diook & Thos	2.09	IVIILEO	J

Appendix A 2008 Index of Waterbodies and Category Listing

ASSESSMENT UNIT/WBID#	Waterbody Name	Waterbody Size	Units	Category
RI0010047L-02	Lily Pond	29.13	ACRES	5
RI0006016R-05	Lippet Brook & Tribs	5.96	MILES	3
RI0007027E-05	Little Allen's Harbor	0.00	SQUARE MILES	2
RI0010031R-02	Little Creek	3.10	MILES	3
RI0005011L-09	Little Grass Pond	8.21	ACRES	3
RI0010043L-18	Little Maschaug Pond	11.68	ACRES	3
RI0008038E-02A	Little Narragansett Bay	0.79	SQUARE MILES	5
RI0008038E-02B	Little Narragansett Bay	0.79	SQUARE MILES	5
RI0001006L-09	Little Pond (Cumberland)	9.70	ACRES	3
RI0001000E-09	Locke Brook & Tribs	5.38	MILES	2
RI0007024R-03	Lockwood Brook & Tribs	2.13	MILES	5
RI0007024K-03	Locustville Pond	82.30	ACRES	4A
RI0008040L-10	Log House Brook	1.58	MILES	3
	- C	4.94		5
RI0001006R-02 RI0010043L-07	Long Brook & Tribs		MILES	4C
RI0010043L-07	Long Pond	39.38	ACRES	
	Long Pond (Hopkinton)	20.19	ACRES ACRES	3
RI0010048L-01	Long Pond (Little Compton)	40.85		3
RI0010048R-09	Long Pond Tributary	0.50	MILES	
RI0002007L-06	Lower Sprague Reservoir	25.12	ACRES	5
RI0007029E-02	Mackerel Cove	0.38	SQUARE MILES	1
RI0007035R-02A	Maidford River	3.21	MILES	5
RI0007035R-02B	Maidford River	1.09	MILES	5
RI0008039L-22	Maple Lake	14.42	ACRES	3
RI0006013L-12	Maple Root Pond	21.68	ACRES	4C
RI0007025E-07	Mary's Creek	0.01	SQUARE MILES	3
RI0010043E-03	Maschaug Pond	0.05	SQUARE MILES	3
RI0006017L-06	Mashapaug Pond	76.75	ACRES	5
RI0007025R-03	Maskerchugg River	4.00	MILES	5
RI0008039R-11	Mastuxet Brook & Tribs	2.64	MILES	3
RI0010044R-02	Mattatuxet River & Tribs	5.85	MILES	2
RI0006014L-05	Matteson Pond	12.17	ACRES	3
RI0007028R-04	Mawney Brook & Tribs	3.62	MILES	3
RI0006013R-03	McCuster Brook & Tribs	4.00	MILES	3
RI0008039R-12	McGowan Brook	0.77	MILES	3
RI0008039R-13	Meadow Brook & Tribs	9.96	MILES	5
RI0008039L-05	Meadowbrook Pond (Sandy Pond)	23.06	ACRES	4A
RI0007029L-01	Melville Ponds	13.59	ACRES	5
RI0007029R-04	Melville Ponds Trib	0.46	MILES	3
RI0006017R-02	Meshanticut Brook & Tribs	12.32	MILES	2
RI0006017L-01	Meshanticut Pond	12.29	ACRES	3
RI0006014L-06	Middle Dam Pond	7.41	ACRES	3
RI0010046L-04	Middle Pond	15.97	ACRES	3
RI0006012L-03	Milbrook Pond	21.66	ACRES	3
RI0008039R-14	Mile Brook	1.97	MILES	3
RI0007025R-14	Mill Brook	0.38	MILES	4A
RI0007027R-06	Mill Creek & Tribs	4.33	MILES	3
RI0007029R-05	Mill Creek, Prudence Island	0.94	MILES	3
RI0007026L-01	Mill Pond	16.21	ACRES	3
RI0010043L-13	Mill Pond	7.99	ACRES	3
RI0010043R-03	Mill Pond to Card Pond	2.44	MILES	3
RI0001003R-03	Mill River	0.92	MILES	5
RI0001006R-08	Millers River	2.48	MILES	2

Appendix A 2008 Index of Waterbodies and Category Listing

ASSESSMENT	Waterbody Name	Waterbody Size	Units	Category
UNIT/WBID#	·	<u> </u>		
RI0008039R-15	Mink Brook	1.63	MILES	3 2
RI0001006L-05	Miscoe Lake	40.38	ACRES	4C
RI0006014L-01	Mishnock Lake	47.03	ACRES	3
RI0006014R-02	Mishnock River & Tribs	3.54	MILES	
RI0010045R-03A	Mitchell Brook	1.64	MILES	4A
RI0010045R-03B	Mitchell Brook	0.68	MILES	5
RI0001003R-07	Monastery Brook & Tribs	2.33	MILES	3
RI0008040R-22	Moonshine Creek	0.25	MILES	3
RI0005011R-03	Moosup River & Tribs	30.21	MILES	2
RI0008040R-12	Moscow Brook & Tribs	2.51	MILES	2
RI0008040L-09	Moscow Pond	16.48	ACRES	3
RI0003008R-01A	Moshassuck River & Tribs	12.24	MILES	3
RI0003008R-01B	Moshassuck River & Tribs	2.42	MILES	3
RI0003008R-01C	Moshassuck River & Tribs	4.53	MILES	5
RI0006015R-18	Mosquitohawk Brook & Tribs	6.96	MILES	3
RI0007020R-05	Mosskettuash Brook & Tribs	2.75	MILES	3
RI0006015L-04	Moswansicut Pond	280.90	ACRES	2
RI0006015R-16	Moswansicut Stream	0.09	MILES	5
RI0007029R-01A	Mother of Hope Brook	2.60	MILES	3
RI0007029R-01B	Mother of Hope Brook	0.24	MILES	3
RI0002007L-10	Mountaindale Reservoir	10.42	ACRES	3
RI0001002R-18	Mowry Brook & Tribs	3.02	MILES	3
RI0005047R-03	Mowry Meadow Brook & Tribs	5.03	MILES	3
RI0001002R-07	Mowry Paine Brook & Tribs	5.32	MILES	3
RI0007032E-01A	Mt. Hope Bay	4.28	SQUARE MILES	5
RI0007032E-01B	Mt. Hope Bay	2.01	SQUARE MILES	5
RI0007032E-01C	Mt. Hope Bay	3.05	SQUARE MILES	5
RI0007032E-01D	Mt. Hope Bay	0.48	SQUARE MILES	5
RI0007032E-01E	Mt. Hope Bay	0.01	SQUARE MILES	2
RI0006012R-07	Mud Bottom Brook	0.83	MILES	3
RI0008039R-39	Mud Brook	0.69	MILES	5
RI0010044R-10	Mumford Brook	0.26	MILES	4A
RI0001003R-16	Mussey Brook	0.68	MILES	3
RI0007020R-01	Mussuchuck Creek	1.55	MILES	3
RI0007029E-04	Nag Pond, Prudence Island	0.03	SQUARE MILES	2
RI0010031E-02A	Nanaquaket Pond	0.02	SQUARE MILES	2
RI0010031E-02B	Nanaquaket Pond	0.31	SQUARE MILES	1
RI0010031E-02C	Nanaquaket Pond	0.01	SQUARE MILES	2
RI0006013R-04	Negro Sawmill Brook	1.63	MILES	3
RI0007035L-02	Nelson Paradise Pond	28.94	ACRES	4C
RI0007030E-01A	Newport Harbor/Coddington Cove	0.75	SQUARE MILES	5
RI0007030E-01B	Newport Harbor/Coddington Cove	0.05	SQUARE MILES	2
RI0007030E-01C	Newport Harbor/Coddington Cove	2.45	SQUARE MILES	2
RI0007030E-01D	Newport Harbor/Coddington Cove	0.15	SQUARE MILES	5
RI0001002L-13	Nichols Pond	21.02	ACRES	2
RI0007025R-17	Nichols River	3.04	MILES	3
RI0002007R-11	Nine Foot Brook & Tribs	4.77	MILES	5
RI0010043E-04A	Ninigret Pond	2.42	SQUARE MILES	2
RI0010043E-04B	Ninigret Pond	0.16	SQUARE MILES	4A
RI0001002R-08	Nipmuc River & Tribs	4.17	MILES	2
RI0007035L-08	Nonquit Pond	230.65	ACRES	2
	•			
RI0006012R-05	Nooseneck River & Tribs	9.02	MILES	2

Appendix A 2008 Index of Waterbodies and Category Listing

ASSESSMENT UNIT/WBID#	Waterbody Name	Waterbody Size	Units	Category
RI0007035L-03	North Easton Pond (Green End Pond)	113.23	ACRES	4A
RI0007027R-07	Oak Hill Brook	0.55	MILES	2
RI0006018L-01	Oak Swamp Reservoir	109.36	ACRES	1
RI0007025R-08	Oakside Street Brook	0.52	MILES	3
RI0006014R-03	Old Hickory Brook	2.20	MILES	3
RI0007024E-02	Old Mill Creek	0.03	SQUARE MILES	5
RI0003008L-01	Olney Pond	129.03	ACRES	4C
RI0004009L-03	Omega Pond	33.17	ACRES	5
RI0010031R-03	Pachet Brook	0.78	MILES	3
RI0006015R-17	Paine Brook & Tribs	5.09	MILES	2
RI0007022E-01A	Palmer River	0.73	SQUARE MILES	5
RI0007022E-01B	Palmer River	0.04	SQUARE MILES	1
RI0007035R-03	Paradise Brook	2.52	MILES	5
RI0008039R-37	Parmenter Brook & Tribs	4.09	MILES	3
RI0008040R-13	Parris Brook & Tribs	6.96	MILES	2
RI0007024R-02	Parsonage (Knowles) Brook	0.74	MILES	5
RI0001002R-09	Pascoag River	0.85	MILES	2
RI0008039R-17	Pasquiset Brook	1.68	MILES	2
RI0008039L-06	Pasquiset Pond	76.62	ACRES	2
RI0008039R-18A	Pawcatuck River	3.00	MILES	2
RI0008039R-18B	Pawcatuck River & Tribs	2.16	MILES	5
RI0008039R-18C	Pawcatuck River & Tribs	14.23	MILES	5
RI0008039R-18D	Pawcatuck River & Tribs	5.53	MILES	5
RI0008039R-18E	Pawcatuck River & Tribs	13.76	MILES	4C
RI0006039R-18L	Pawtuxet River Main Stem	11.02	MILES	5
RI0006017R-05	Pawtuxet River North Branch	0.49	MILES	5
RI0006016R-06B	Pawtuxet River North Branch	3.73	MILES	5
RI0006016R-06C	Pawtuxet River North Branch	3.11	MILES	3
RI0006014R-04A	Pawtuxet River South Branch	5.34	MILES	3
RI0006014R-04A	Pawtuxet River South Branch	4.59	MILES	5
RI0000014K-04B	Peace Dale Reservoir	11.71	ACRES	3
RI0010043L-03		13.41	ACRES	2
RI0003047L-02	Peck Pond Peckham Brook & Tribs	3.04	MILES	3
RI0010046L-06	Peckham Pond	5.15	ACRES	3
RI0006015R-19A	Peeptoad Brook & Tribs	4.24	MILES	2
RI0006015R-19B	Peeptoad Brook & Tribs	5.06	MILES	2
RI0008039R-29	Pendock River	1.02	MILES	3
RI0008039R-19	Perry Healy Brook & Tribs	4.82	MILES	2
RI0010043L-15	Perry Pond	5.89	ACRES	3
RI0001003R-04	Peters River	0.78	MILES	5
RI0010044E-01A	Pettaquamscutt River	0.91	SQUARE MILES	4A
RI0010044E-01B	Pettaquamscutt River	0.00	SQUARE MILES	4A
RI0006014L-08	Phelps Pond	5.41	ACRES	3
RI0008040R-14	Phillips Brook & Tribs	4.04	MILES	2
RI0007028R-07	Pierce Brook	1.69	MILES	5
RI0006013R-05	Pierce Brook & Tribs	3.88	MILES	3
RI0007027R-05	Pine River	2.56	MILES	3
RI0006013R-06	Pine Swamp Brook	1.73	MILES	3
RI0006015L-11	Pine Swamp Pond	36.95	ACRES	3
RI0006018R-03A	Pocasset River & Tribs	17.35	MILES	3
RI0006018R-03B	Pocasset River & Tribs	4.46	MILES	5
RI0010043E-06A	Point Judith Pond	1.86	SQUARE MILES	2

Appendix A 2008 Index of Waterbodies and Category Listing

ASSESSMENT UNIT/WBID#	Waterbody Name	Waterbody Size	Units	Category
RI0010043E-06B	Point Judith Pond	0.08	SQUARE MILES	5
RI0010043E-06C	Point Judith Pond	0.29	SQUARE MILES	5
RI0010043E-06D	Point Judith Pond	0.01	SQUARE MILES	5
RI0010043E-06E	Point Judith Pond	0.09	SQUARE MILES	2
RI0010043E-06F	Point Judith Pond	0.03	SQUARE MILES	2
RI0010043E-06G	Point Judith Pond	0.05	SQUARE MILES	2
RI0010043E-06H	Point Judith Pond	0.01	SQUARE MILES	2
RI0010043E-06I	Point Judith Pond	0.00	SQUARE MILES	2
RI0010043E-06J	Point Judith Pond	0.06	SQUARE MILES	2
RI0010043E-06K	Point Judith Pond	0.02	SQUARE MILES	5
RI0006015L-02	Ponagansett Reservoir	219.98	ACRES	2
RI0006015E-02	Ponagansett River & Tribs	6.46	MILES	2
RI0006015R-20B	Ponagansett River & Tribs	7.11	MILES	2
	Poor Farm Brook & Tribs	2.59		3
RI0006013R-07			MILES	3
RI0008039R-20	Poquiant Brook & Tribs	2.93	MILES	
RI0007020L-04	Posnegansett Pond	13.35	ACRES	3
RI0007028L-01	Potowomut Pond	18.67	ACRES	3
RI0007028E-01	Potowomut River	0.32	SQUARE MILES	2
RI0007029E-03	Potter Cove	0.15	SQUARE MILES	5
RI0010043E-05	Potter Pond	0.50	SQUARE MILES	2
RI0006015R-32	Potterville Brook & Tribs	2.87	MILES	3
RI0002007L-11	Primrose Pond	10.38	ACRES	4C
RI0007020L-06	Prince's Pond (Tiffany Pond)	8.08	ACRES	5
RI0006018L-05	Print Works Pond	26.26	ACRES	5
RI0007020E-01A	Providence River	4.73	SQUARE MILES	5
RI0007020E-01B	Providence River	3.61	SQUARE MILES	5
RI0007029R-06	Prudence Island Unnamed Trib #1	0.98	MILES	3
111000702311-00	to Upper East Passage	0.90	WILLS	3
RI0007027R-15	Prudence Island Unnamed Trib #2 to West Passage	0.22	MILES	3
RI0007027R-16	Prudence Island Unnamed Trib #3 to West Passage	0.33	MILES	3
RI0010031R-04	Quaket Creek	2.41	MILES	2
RI0005011R-06	Quanduck Brook & Tribs	6.95	MILES	3
RI0008039R-31A	Queens Fort Brook	2.40	MILES	3
RI0008039R-31B	Queens Fort Brook & Tribs	4.22	MILES	3
RI0008039R-21B	Queens River	0.97	MILES	3
RI0008039R-21A	Queens River & Tribs	8.88	MILES	2
RI0008039R-21C	Queens River & Tribs	8.45	MILES	2
RI0010048E-02	Quicksand Pond	0.61	SQUARE MILES	4C
RI0006013R-08A	Quidneck Brook & Tribs	4.54	MILES	3
RI0006013R-08B	Quidneck Brook & Tribs	0.47	MILES	3
RI0006013L-04	Quidnick Reservoir	173.41	ACRES	4A
RI0010043R-05	Quonochontaug Brook	1.21	MILES	3
RI0010043R-07	Quonochontaug Pond	1.17	SQUARE MILES	2
RI0006015R-21	Quonopaug River & Tribs	4.45	MILES	2
RI0006013R-21	Raccoon Brook	2.30	MILES	3
RI0008039R-32	Rake Factory Brook	1.17	MILES	3
RI0006039R-32	Randall Pond	34.44	ACRES	2
				3
RI0001002R-24	Rankin Brook	1.52	MILES	
RI0001006L-06	Rawson Pond	31.18	ACRES	2
RI0002007R-06	Reaper Brook	1.46	MILES	3
RI0006015L-01	Regulating Reservoir	213.59	ACRES	2

Appendix A 2008 Index of Waterbodies and Category Listing

ASSESSMENT UNIT/WBID#	Waterbody Name	Waterbody Size	Units	Category
RI0008039R-33	Reuben Brown Brook	1.60	MILES	3
RI0006012L-05	Reynolds Pond	41.71	ACRES	4C
RI0008040R-15	Roaring Brook	4.95	MILES	2
RI0005011R-04	Roaring Brook & Tribs	8.23	MILES	3
RI0001006L-04	Robin Hollow Pond	14.72	ACRES	2
RI0010045R-04	Rocky Brook & Tribs	3.99	MILES	4A
RI0006017L-05	Roger Williams Park Ponds	113.95	ACRES	5
RI0001002L-15	Round Pond	15.24	ACRES	3
RI0010048L-02	Round Pond (Little Compton)	34.25	ACRES	5
RI0010048R-10	Round Pond Tributary	0.40	MILES	3
RI0001002R-11	Round Top Brook & Tribs	3.53	MILES	2
RI0001002L-12	Round Top State Pond	9.72	ACRES	3
RI0007024R-06	Rumstick Run	0.37	MILES	3
RI0007021R-01	Runnins River & Tribs	5.18	MILES	5
RI00070211C01	Rush Brook & Tribs	6.11	MILES	2
RI0010046L-03	Sachem Pond	79.93	ACRES	3
RI0007025R-16	Saddle Brook	3.04	MILES	4A
RI0007035L-05	Saint Mary's Pond	112.06	ACRES	4C
RI0010031E-01A	Sakonnet River	0.28	SQUARE MILES	4A
RI0010031E-01A	Sakonnet River	18.86	SQUARE MILES	2
RI0010031E-01D	Sakonnet River	0.30	SQUARE MILES	2
RI0010031E-01D	Sakonnet River	0.04	SQUARE MILES	2
RI0005011R-07	Salisbury Brook & Tribs	1.82	MILES	3
RI0005011K-07	Sand Pond (N. of Airport)	12.21	ACRES	4A
RI0007028R-05	Sandhill Brook & Tribs	5.15	MILES	5
RI0007026K-05	Sands Pond	12.73	ACRES	5
RI0007024L-01	Sandy Pond (S. of Airport) (Little Pond)	28.34	ACRES	5
RI0010031E-04	Sapowet Creek & Tribs	2.03	SQUARE MILES	2
RI0010031L-04	Saugatucket Pond	40.68	ACRES	5
RI0010045E-01	Saugatucket River	0.24	MILES	5
RI0010045R-05A	Saugatucket River & Tribs	5.49	MILES	2
RI0010045R-05B	Saugatucket River & Tribs	4.01	MILES	5
RI00010043R-03B	Saunders Brook & Tribs	5.29	MILES	3
RI0001002K-12	Saw Mill Pond	7.97	ACRES	3
RI0005033L-24	Sawmill Brook & Tribs	3.62	MILES	3
RI00030111X-09	Schoolhouse Pond	96.44	ACRES	2
RI0006015L-07	Scituate Reservoir	3276.80	ACRES	2
RI0000013E-07	Scott Brook & Tribs	3.25	MILES	3
RI0001003K-05	Scott Pond	42.13	ACRES	5
RI0007003L-01	Scrabbletown Brook	3.22	MILES	4A
RI0007026K-06	Secret Lake	46.21	ACRES	2
RI0007027E-03	Seekonk River	1.01	SQUARE MILES	5
RI0007019E-01	Sherman Brook	2.12	MILES	2
RI0008039R-34	Shincott Brook & Tribs			3
		4.03	MILES	3
RI0001002L-16	Shingle Mill Pond	12.30	ACRES	2
RI0006015R-23	Shippee Brook & Tribs	7.37	MILES	
RI0006015L-05	Shippee Saw Mill Pond	8.19	ACRES	3
RI0007026R-01	Silver Creek	1.73	MILES	5
RI0010045L-05	Silver Lake	44.78	ACRES	2
RI0010044L-02	Silver Spring Lake	18.75	ACRES	4C
RI0006018R-04	Simmons Brook & Tribs	2.79	MILES	5
RI0010048L-03	Simmons Pond	36.83	ACRES	2

Appendix A 2008 Index of Waterbodies and Category Listing

ASSESSMENT UNIT/WBID#	Waterbody Name	Waterbody Size	Units	Category
RI0006018L-03	Simmons Reservoir	108.97	ACRES	5
RI0010031R-05A	Sin & Flesh Brook and Tribs	4.50	MILES	3
RI0010031R-05B	Sin & Flesh Brook and Tribs	3.47	MILES	2
RI0010048R-04	Sisson Brook	2.50	MILES	3
RI0007035L-10	Sisson Pond	69.07	ACRES	4C
RI0007035R-06	Sisson Pond Brook	0.35	MILES	3
RI0002007L-03	Slack Reservoir	133.61	ACRES	4C
RI0004009L-02	Slater Park Pond	21.36	ACRES	5
RI0004003L 02	Slatersville Reservoir	218.87	ACRES	5
RI0010043R-07	Smelt Brook & Tribs	1.18	MILES	3
RI00010043IC 07	Smith & Sayles Reservoir	172.74	ACRES	4C
RI0001005L-01	Sneech Pond	98.82	ACRES	2
RI0001003E-01	Soak Hide Brook	1.33	MILES	3
RI0000013IX-24	Social Pond	7.10	ACRES	3
RI0001003L-03	Sodom Brook	3.77	MILES	3
RI0008039K-22	South Easton Pond	131.97	ACRES	2
RI0007035L-04	South Watson Pond	4.54	ACRES	2
RI0007036E-02	Southern Creek (Carpenter Brook)	1.43	MILES	4A
RI0006017L-07	Spectacle Pond	38.81	ACRES	4A
RI0010044R-11	Sprague Brook	0.93	MILES	3
RI0010044L-04	Sprague Pond	6.33	ACRES	3
RI00010044E 04	Spring Brook & Tribs	1.92	MILES	3
RI0001004K-02	Spring Grove Pond	22.38	ACRES	2
RI0001002L-04	Spring Crove Fond Spring Lake (Herring Pond)	94.80	ACRES	4C
RI0001002E-04	Spruce Brook & Tribs	2.49	MILES	2
RI00000131K-23	Stafford Pond	480.13	ACRES	4A
RI0007037L-07	Stillwater Pond	15.05	ACRES	2
RI0002007E-07	Stillwater River & Tribs	6.11	MILES	3
RI00020071C-09	Stingo Brook & Tribs	5.71	MILES	3
RI0001002K-20	Stone Pond	6.14	ACRES	3
RI0000018E-08	Sucker Brook	0.87	MILES	3
RI0007037R-01	Sucker Brook & Tribs	3.40	MILES	3
RI0001002K-22	Sucker Pond	53.81	ACRES	3
RI0001002L-03	Swamp Brook		MILES	3
RI0000015R-20	,	2.17 1.98	MILES	3
	Sylvyns Brook			2
RI0008039R-23	Taney Brook	1.66 19.90	MILES	4C
RI0006012L-02	Tarbox Pond		ACRES	
RI0001002R-13A	Tarkiln Brook & Tribs	5.98	MILES	3
RI0001002R-13B	Tarkiln Brook & Tribs	0.76	MILES	5
RI0001002R-13C	Tarkiln Brook & Tribs	1.03	MILES	3
RI0001002L-08	Tarkiln Pond	22.92	ACRES	4C
RI0010043R-04	Teal Pond Stream	0.39	MILES	4A
RI0004009R-01A	Ten Mile River & Tribs	3.09	MILES	5
RI0004009R-01B	Ten Mile River & Tribs	3.15	MILES	5
RI0010031E-03A	The Cove, Island Park	0.29	SQUARE MILES	2
RI0010031E-03B	The Cove, Island Park	0.17	SQUARE MILES	4A
RI0008039L-21	The Reservoir	21.49	ACRES	3
RI0008039L-12	Thirty Acre Pond	15.15	ACRES	3
RI0003008R-02	Threadmill Brook	0.47	MILES	3
RI0006017R-04	Three Pond Brook	2.04	MILES	5
RI0006017L-02	Three Ponds	21.42	ACRES	5
RI0007027R-10	Tibbets Creek & Tribs	1.30	MILES	3

Appendix A 2008 Index of Waterbodies and Category Listing

RI0006038E-01A	ASSESSMENT UNIT/WBID#	Waterbody Name	Waterbody Size	Units	Category
RI0008033E-01B		Tidal Pawcatuck River	0.32	SQUARE MILES	5
RI0009040L1-19				· ·	_
RI0006014L-02 Tiogue Lake				· ·	
RI00096040L-17 Tippencansett Pond		-			_
RI0001003L-03 Todd's Pond 12.68 ACRES 3 RI0008039R-24 Tomaquag Brook & Tribs 9.35 MILES 5 RI0006017L-10 Tongue Pond 5.44 ACRES 3 RI0010031R-20 Trib to Nonquit Pond 0.38 MILES 3 RI0010045R-07 Trib to Saugatucket Pond 1.08 MILES 3 RI0010047R-13 Tribs East of Cold Brook 6.73 MILES 3 RI0010047R-03 Tribs East of Cold Brook 6.73 MILES 3 RI0010047R-03 Tribs to Bacor Brook (MA) 0.29 MILES 3 RI0007021R-02 Tribs to Bacor Brook (MA) 0.80 MILES 3 RI0007021R-02 Tribs to Barrington River 5.63 MILES 3 RI0001006R-12 Tribs to Burgay Brook & Swamp 0.90 MILES 3 RI0001002R-30 Tribs to Echo Lake 1.27 MILES 3 RI0007027R-12 Tribs to Coggeshell Cove, 0.67 MILES 3 RI0007027R-12 Tribs to Echo Lake 1.27 MILES 3 RI0007020R-03 Tribs to Kickemuit Reservoir 0.49 MILES 3 RI0007024R-02 RI0007024R-02 Tribs to Kickemuit Reservoir 0.49 MILES 3 RI0007024R-02 Tribs to Mile Gut, Coll State Park 1.72 MILES 3 RI0007020R-08 Tribs to Miles Will Coll State Park 1.41 MILES 3 RI0007020R-08 Tribs to Desceptible Reservoir 1.72 MILES 3 RI0007020R-08 Tribs to Spatial Reservoir 1.74 MILES 3 RI0007020R-08 Tribs to Smith & Sayles Reservoir 1.24 MILES 3 RI0007020R-08 Tribs to Smith & Sayles Reservoir 1.24 MILES 3 RI0007020R-06 Tribs to Walton R					
RI0008039R-24		• • •			
RI0006017L-10 Tongue Pond 5.44 ACRES 3 RI0010031R-20 Trib to Nonquit Pond 0.38 MILES 3 RI0010045R-07 Trib to Saugatucket Pond 1.08 MILES 3 RI0007027R-13 Island Trib to Saugatucket Pond 0.37 MILES 3 RI0010045R-03 Trib to Saugatucket Pond 0.37 MILES 3 RI0010045R-03 Tribs East of Cold Brook 6.73 MILES 3 RI0010047R-03 Tribs to Almy Pond 0.29 MILES 3 RI0010047R-03 Tribs to Baron Brook (MA) 0.80 MILES 3 RI0007021R-02 Tribs to Baron Brook (MA) 0.80 MILES 3 RI0007021R-02 Tribs to Barington River 5.63 MILES 3 RI0007021R-02 Tribs to Burlingame Reservoir 2.29 MILES 3 RI0001006R-12 Tribs to Burlingame Reservoir 2.29 MILES 3 RI0001002R-30 Tribs to Echo Lake 1.27 MILES 3 RI0001002R-31 Tribs to Echo Lake 1.27 MILES 3 RI0001002R-31 Tribs to Echo Lake 1.27 MILES 3 RI0001002R-32 Tribs to Echo Lake 1.27 MILES 3 RI0001002R-32 Tribs to Keech Pond 2.68 MILES 3 RI0001002R-32 Tribs to Kickemuit Reservoir 0.49 MILES 3 RI0007034R-02 Tribs to Kickemuit Reservoir 0.49 MILES 3 RI0007034R-03 Tribs to Milli Gut, Colt State Park 1.41 MILES 3 RI0007024R-08 Tribs to Milli Gut, Colt State Park 1.41 MILES 3 RI0007020R-08 Tribs to Shichols Pond 2.71 MILES 3 RI0007020R-08 Tribs to Shingle Mill Pond 1.34 MILES 3 RI0001002R-33 Tribs to Shingle Mill Pond 1.34 MILES 3 RI0001002R-33 Tribs to Shingle Mill Pond 1.34 MILES 3 RI0001002R-35 Tribs to Shingle Mill Pond 1.34 MILES 3 RI0001002R-35 Tribs to Shingle Mill Pond 1.34 MILES 3 RI0001002R-36 Tribs to Shingle Mill Pond 1.34 MILES 3 RI0001003R-01 Tribs to Shingle Mill Pond 1.34 MILES 3 RI0001002R-35 Tribs to Shingle Mill Pond 1.34 MILES 3 RI0001002R-36 Tribs to Wathen Reservoir 1.97 MILES 3 RI0001003R-01 Tribs to Wathen Reservoir 1.97 MILES 3 RI0001003R-01 Tribs to Wathen Reservoir 1					
RI0010031R-20		1 0			
RI0010045R-07		<u> </u>			
Ri0007027R-13		·			
RI0010048R-03		Trib to Sheep Pen Cove, Prudence			
RI0010047R-03	RI0010048R-03		6.73	MILES	3
RI0001002R-28					
RI0007021R-02		,			
RI0001006R-12		, ,			
(Wrennam, MA)		Tribs to Bungay Brook & Swamp			
RI0007027R-12	DIOCOLOGO OO		0.00	NAU EO	
RI0007020R-03					
RI0001002R-31					
RI0001002R-31 Reservoir Reservoir Reservoir Rion01002R-32 Tribs to Keech Pond 2.68 MILES 2	R10007020R-03		1.27	MILES	3
RI0007034R-02 Tribs to Kickemuit Reservoir (Warren Reservoir) 0.49 MILES 3		Reservoir)		_	
RI0007033R-02 (Warren Reservoir) 0.49 MILES 3	RI0001002R-32		2.68	MILES	2
RI0007024R-08	RI0007034R-02		0.49	MILES	3
RI0001002R-36	RI0007033R-01	,	1.72	MILES	3
RI0001002R-36	RI0007024R-08	Tribs to Mill Gut, Colt State Park	1.41	MILES	3
RI0007020R-08	RI0001002R-36		2.71	MILES	3
RI0007020R-07 Tribs to Passeonkquis Cove 1.35 MILES 3 RI0001002R-34 Tribs to Shingle Mill Pond 1.34 MILES 3 RI0001002R-37 Tribs to Slatersville Reservoir 3.71 MILES 3 RI0001002R-33 Tribs to Smith & Sayles Reservoir 1.24 MILES 2 RI0001005R-01 Tribs to Sneech Pond 0.76 MILES 3 RI0007035R-05 Tribs to South Easton Pond 1.00 MILES 3 RI0001002R-35 Tribs to Spring Grove Pond 0.98 MILES 3 RI0010031R-19 Tribs to Tribgue Lake 0.42 MILES 3 RI0006014R-05 Tribs to Tiogue Lake 1.35 MILES 3 RI000101R-01 Tribs to Wallum Lake 0.50 MILES 3 RI0007023R-01 Tribs to Warren River 2.45 MILES 3 RI0007024R-05 Tribs to Watchemoket Cove 0.61 MILES 3 RI00010031R-21 Tribs to Wilson Reservoir 1.97 MILES 3		Tribs to Occupessatuxet Cove	2.47		3
RI0001002R-34		·	1.35	MILES	3
RI0001002R-37 Tribs to Slatersville Reservoir 3.71 MILES 3 RI0001002R-33 Tribs to Smith & Sayles Reservoir 1.24 MILES 2 RI0001005R-01 Tribs to Sneech Pond 0.76 MILES 3 RI0007035R-05 Tribs to South Easton Pond 1.00 MILES 3 RI0001002R-35 Tribs to Spring Grove Pond 0.98 MILES 3 RI0010031R-19 Tribs to The Cove, Island Park 0.42 MILES 3 RI0006014R-05 Tribs to Tiogue Lake 1.35 MILES 3 RI0001001R-01 Tribs to Wallum Lake 0.50 MILES 3 RI0007023R-01 Tribs to Warren River 2.45 MILES 3 RI0007024R-05 Tribs to Warvick Pond 1.47 MILES 3 RI0007020R-06 Tribs to Watchemoket Cove 0.61 MILES 3 RI00010031R-21 Tribs to Watson Reservoir 1.97 MILES 3 RI0001004R-03 Tribs to Woonsocket Reservoir #3 0.29 MILES 3 <td></td> <td>·</td> <td>1.34</td> <td>MILES</td> <td>3</td>		·	1.34	MILES	3
RI0001002R-33 Tribs to Smith & Sayles Reservoir 1.24 MILES 2 RI0001005R-01 Tribs to Sneech Pond 0.76 MILES 3 RI0007035R-05 Tribs to South Easton Pond 1.00 MILES 3 RI0001002R-35 Tribs to Spring Grove Pond 0.98 MILES 3 RI0010031R-19 Tribs to The Cove, Island Park 0.42 MILES 3 RI0006014R-05 Tribs to Tiogue Lake 1.35 MILES 3 RI0001001R-01 Tribs to Wallum Lake 0.50 MILES 3 RI0007023R-01 Tribs to Warren River 2.45 MILES 3 RI0007024R-05 Tribs to Warwick Pond 1.47 MILES 3 RI0007020R-06 Tribs to Watchemoket Cove 0.61 MILES 3 RI0010031R-21 Tribs to Watson Reservoir 1.97 MILES 3 RI0001002R-29 Tribs to Wilson Reservoir 2.38 MILES 3 RI0001004R-03 Tribs to Woonsocket Reservoir #3 0.29 MILES 3		ū		MILES	
RI0007035R-05 Tribs to South Easton Pond 1.00 MILES 3 RI0001002R-35 Tribs to Spring Grove Pond 0.98 MILES 3 RI0010031R-19 Tribs to The Cove, Island Park 0.42 MILES 3 RI0006014R-05 Tribs to Tiogue Lake 1.35 MILES 3 RI0001001R-01 Tribs to Wallum Lake 0.50 MILES 3 RI0007023R-01 Tribs to Warren River 2.45 MILES 3 RI0007024R-05 Tribs to Warwick Pond 1.47 MILES 3 RI0007020R-06 Tribs to Watchemoket Cove 0.61 MILES 3 RI0010031R-21 Tribs to Watson Reservoir 1.97 MILES 3 RI0001002R-29 Tribs to Wilson Reservoir 2.38 MILES 3 RI0001004R-03 Tribs to Woonsocket Reservoir #3 0.29 MILES 3 RI0001002R-14 Trout Brook 0.86 MILES 3 RI0001002L-17 Trout Brook Pond 11.90 ACRES 3		Tribs to Smith & Sayles Reservoir			2
RI0007035R-05 Tribs to South Easton Pond 1.00 MILES 3 RI0001002R-35 Tribs to Spring Grove Pond 0.98 MILES 3 RI0010031R-19 Tribs to The Cove, Island Park 0.42 MILES 3 RI0006014R-05 Tribs to Tiogue Lake 1.35 MILES 3 RI0001001R-01 Tribs to Wallum Lake 0.50 MILES 3 RI0007023R-01 Tribs to Warren River 2.45 MILES 3 RI0007024R-05 Tribs to Warwick Pond 1.47 MILES 3 RI0007020R-06 Tribs to Watchemoket Cove 0.61 MILES 3 RI0010031R-21 Tribs to Watson Reservoir 1.97 MILES 3 RI0001002R-29 Tribs to Wilson Reservoir 2.38 MILES 3 RI0001004R-03 Tribs to Woonsocket Reservoir #3 0.29 MILES 3 RI0001002R-14 Trout Brook 0.86 MILES 3 RI0001002L-17 Trout Brook Pond 11.90 ACRES 3	RI0001005R-01	Tribs to Speech Pond	0.76	MILES	3
RI0001002R-35 Tribs to Spring Grove Pond 0.98 MILES 3 RI0010031R-19 Tribs to The Cove, Island Park 0.42 MILES 3 RI0006014R-05 Tribs to Tiogue Lake 1.35 MILES 3 RI0001001R-01 Tribs to Wallum Lake 0.50 MILES 3 RI0007023R-01 Tribs to Warren River 2.45 MILES 3 RI0007024R-05 Tribs to Warwick Pond 1.47 MILES 3 RI0007020R-06 Tribs to Watchemoket Cove 0.61 MILES 3 RI0010031R-21 Tribs to Watson Reservoir 1.97 MILES 3 RI0001002R-29 Tribs to Wilson Reservoir 2.38 MILES 3 RI0001004R-03 Tribs to Woonsocket Reservoir #3 0.29 MILES 3 RI00010048R-08 Tributaries to Briggs Marsh Pond 2.40 MILES 3 RI0001002R-14 Trout Brook 0.86 MILES 3 RI0001002L-17 Trout Brook Pond 11.90 ACRES 3					
RI0010031R-19 Tribs to The Cove, Island Park 0.42 MILES 3 RI0006014R-05 Tribs to Tiogue Lake 1.35 MILES 3 RI0001001R-01 Tribs to Wallum Lake 0.50 MILES 3 RI0007023R-01 Tribs to Warren River 2.45 MILES 3 RI0007024R-05 Tribs to Warwick Pond 1.47 MILES 3 RI0007020R-06 Tribs to Watchemoket Cove 0.61 MILES 3 RI0010031R-21 Tribs to Watson Reservoir 1.97 MILES 3 RI0001002R-29 Tribs to Wilson Reservoir 2.38 MILES 3 RI0001004R-03 Tribs to Woonsocket Reservoir #3 0.29 MILES 3 RI0001004R-08 Tributaries to Briggs Marsh Pond 2.40 MILES 3 RI0001002R-14 Trout Brook 0.86 MILES 3 RI0001002L-17 Trout Brook Pond 11.90 ACRES 3					
RI0006014R-05 Tribs to Tiogue Lake 1.35 MILES 3 RI0001001R-01 Tribs to Wallum Lake 0.50 MILES 3 RI0007023R-01 Tribs to Warren River 2.45 MILES 3 RI0007024R-05 Tribs to Warwick Pond 1.47 MILES 3 RI0007020R-06 Tribs to Watchemoket Cove 0.61 MILES 3 RI0010031R-21 Tribs to Watson Reservoir 1.97 MILES 3 RI0001002R-29 Tribs to Wilson Reservoir 2.38 MILES 3 RI0001004R-03 Tribs to Woonsocket Reservoir #3 0.29 MILES 3 RI00010048R-08 Tributaries to Briggs Marsh Pond 2.40 MILES 3 RI0001002R-14 Trout Brook 0.86 MILES 3 RI0001002L-17 Trout Brook Pond 11.90 ACRES 3					
RI0001001R-01 Tribs to Wallum Lake 0.50 MILES 3 RI0007023R-01 Tribs to Warren River 2.45 MILES 3 RI0007024R-05 Tribs to Warwick Pond 1.47 MILES 3 RI0007020R-06 Tribs to Watchemoket Cove 0.61 MILES 3 RI0010031R-21 Tribs to Watson Reservoir 1.97 MILES 3 RI0001002R-29 Tribs to Wilson Reservoir 2.38 MILES 3 RI0001004R-03 Tribs to Woonsocket Reservoir #3 0.29 MILES 3 RI0010048R-08 Tributaries to Briggs Marsh Pond 2.40 MILES 3 RI0001002R-14 Trout Brook 0.86 MILES 3 RI0001002L-17 Trout Brook Pond 11.90 ACRES 3		,			
RI0007023R-01 Tribs to Warren River 2.45 MILES 3 RI0007024R-05 Tribs to Warwick Pond 1.47 MILES 3 RI0007020R-06 Tribs to Watchemoket Cove 0.61 MILES 3 RI0010031R-21 Tribs to Watson Reservoir 1.97 MILES 3 RI0001002R-29 Tribs to Wilson Reservoir 2.38 MILES 3 RI0001004R-03 Tribs to Woonsocket Reservoir #3 0.29 MILES 3 RI0010048R-08 Tributaries to Briggs Marsh Pond 2.40 MILES 3 RI0001002R-14 Trout Brook 0.86 MILES 3 RI0001002L-17 Trout Brook Pond 11.90 ACRES 3		-			
RI0007024R-05 Tribs to Warwick Pond 1.47 MILES 3 RI0007020R-06 Tribs to Watchemoket Cove 0.61 MILES 3 RI0010031R-21 Tribs to Watson Reservoir 1.97 MILES 3 RI0001002R-29 Tribs to Wilson Reservoir 2.38 MILES 3 RI0001004R-03 Tribs to Woonsocket Reservoir #3 0.29 MILES 3 RI0010048R-08 Tributaries to Briggs Marsh Pond 2.40 MILES 3 RI0001002R-14 Trout Brook 0.86 MILES 3 RI0001002L-17 Trout Brook Pond 11.90 ACRES 3					
RI0007020R-06 Tribs to Watchemoket Cove 0.61 MILES 3 RI0010031R-21 Tribs to Watson Reservoir 1.97 MILES 3 RI0001002R-29 Tribs to Wilson Reservoir 2.38 MILES 3 RI0001004R-03 Tribs to Woonsocket Reservoir #3 0.29 MILES 3 RI0010048R-08 Tributaries to Briggs Marsh Pond 2.40 MILES 3 RI0001002R-14 Trout Brook 0.86 MILES 3 RI0001002L-17 Trout Brook Pond 11.90 ACRES 3					
RI0010031R-21 Tribs to Watson Reservoir 1.97 MILES 3 RI0001002R-29 Tribs to Wilson Reservoir 2.38 MILES 3 RI0001004R-03 Tribs to Woonsocket Reservoir #3 0.29 MILES 3 RI0010048R-08 Tributaries to Briggs Marsh Pond 2.40 MILES 3 RI0001002R-14 Trout Brook 0.86 MILES 3 RI0001002L-17 Trout Brook Pond 11.90 ACRES 3					
RI0001002R-29 Tribs to Wilson Reservoir 2.38 MILES 3 RI0001004R-03 Tribs to Woonsocket Reservoir #3 0.29 MILES 3 RI0010048R-08 Tributaries to Briggs Marsh Pond 2.40 MILES 3 RI0001002R-14 Trout Brook 0.86 MILES 3 RI0001002L-17 Trout Brook Pond 11.90 ACRES 3					
RI0001004R-03 Tribs to Woonsocket Reservoir #3 0.29 MILES 3 RI0010048R-08 Tributaries to Briggs Marsh Pond 2.40 MILES 3 RI0001002R-14 Trout Brook 0.86 MILES 3 RI0001002L-17 Trout Brook Pond 11.90 ACRES 3					
RI0001002R-14 Trout Brook 0.86 MILES 3 RI0001002L-17 Trout Brook Pond 11.90 ACRES 3					
RI0001002R-14 Trout Brook 0.86 MILES 3 RI0001002L-17 Trout Brook Pond 11.90 ACRES 3	DI0010049D 09				2
RI0001002L-17 Trout Brook Pond 11.90 ACRES 3					
15 0 1 1 1 1 1 1 1 1 1 1 1 1 1 1 1 1 1 1					
RI0010043E-06 Trustoffi Porta 0.26 SQUARE MILES 4C RI0001002R-21 Tucker Brook & Tribs 2.31 MILES 3					

Appendix A 2008 Index of Waterbodies and Category Listing

ASSESSMENT UNIT/WBID#	Waterbody Name	Waterbody Size	Units	Category
RI0008039L-08	Tucker Pond	92.97	ACRES	4A
RI0010048L-04	Tunipus Pond	48.18	ACRES	3
RI0006013R-10	Turkey Meadow Brook & Tribs	2.86	MILES	3
RI0004009L-01A	Turner Reservoir	129.69	ACRES	5
RI0004009L-01B	Turner Reservoir	85.10	ACRES	5
RI0007025R-05	Tuscatucket Brook	1.33	MILES	4A
RI0007025R-10	Unnamed Brook to Buttonwoods Cove	0.37	MILES	3
RI0007025R-12	Unnamed Brook to Gorton Pond	1.69	MILES	3
RI0010042R-02	Unnamed Trib #1	0.87	MILES	3
RI0010047R-01	Unnamed Trib #1	0.98	MILES	3
RI0010048R-06	Unnamed Trib #1	1.78	MILES	3
RI0007027R-17	Unnamed Trib #1 to Allen's Harbor	0.25	MILES	3
RI0007029R-08	Unnamed Trib #1 to East Passage	0.45	MILES	3
RI0006013R-11	Unnamed Trib #1 to Flat River Reservoir	0.63	MILES	3
RI0006017R-06	Unnamed Trib #1 to Main Stem Pawtuxet River	0.92	MILES	3
RI0007032R-02	Unnamed Trib #1 to Mt. Hope Bay	0.61	MILES	3
RI0006016R-08	Unnamed Trib #1 to North Branch Pawtuxet River	1.40	MILES	3
RI0007022R-01	Unnamed Trib #1 to Palmer River	0.23	MILES	3
RI0010044R-05	Unnamed Trib #1 to	1.54	MILES	3
RI0010043R-08	Unnamed Trib #1 to Point Judith Pond	0.37	MILES	3
RI0010043R-13	Unnamed Trib #1 to	0.31	MILES	3
RI0010031R-07	Unnamed Trib #1 to Sakonnet River	0.75	MILES	3
RI0006014R-06	Unnamed Trib #1 to South Branch Pawtuxet River	0.86	MILES	3
RI0007037R-03	Unnamed Trib #1 to South Watuppa Pond, MA	2.55	MILES	3
RI0007024R-07	Unnamed Trib #1 to Upper Narragansett Bay	0.61	MILES	3
RI0007027R-20	Unnamed Trib #1 to West Passage	0.45	MILES	3
RI0010031R-16	Unnamed Trib #10 to Sakonnet River	1.54	MILES	3
RI0010031R-17	Unnamed Trib #11 to Sakonnet River	0.47	MILES	3
RI0010031R-18	Unnamed Trib #12 to Sakonnet River	0.21	MILES	3
RI0010047R-02	Unnamed Trib #2	0.36	MILES	3
RI0010048R-07	Unnamed Trib #2	0.34	MILES	3
RI0007027R-18	Unnamed Trib #2 to Allen's Harbor	1.08	MILES	3
RI0007029R-09	Unnamed Trib #2 to East Passage	0.43	MILES	3
RI0006013R-12	Unnamed Trib #2 to Flat River Reservoir	0.36	MILES	3

Appendix A 2008 Index of Waterbodies and Category Listing

ASSESSMENT UNIT/WBID#	Waterbody Name	Waterbody Size	Units	Category
RI0006017R-07	Unnamed Trib #2 to Main Stem Pawtuxet River	0.43	MILES	3
RI0007032R-03	Unnamed Trib #2 to Mt. Hope Bay	0.59	MILES	3
RI0006016R-09	Unnamed Trib #2 to North Branch Pawtuxet River	0.59	MILES	3
RI0007022R-02	Unnamed Trib #2 to Palmer River	1.37	MILES	3
RI0010044R-06	Unnamed Trib #2 to	0.63	MILES	3
RI0010043R-09	Unnamed Trib #2 to Point Judith Pond	0.37	MILES	3
RI0010043R-14	Unnamed Trib #2 to	0.51	MILES	3
RI0010031R-08	Unnamed Trib #2 to Sakonnet River	0.79	MILES	3
RI0006014R-07	Unnamed Trib #2 to South Branch Pawtuxet River	0.41	MILES	3
RI0007037R-04	Unnamed Trib #2 to South	0.55	MILES	3
RI0007024R-09	Unnamed Trib #2 to Upper Narragansett Bay	0.65	MILES	3
RI0007027R-21	Unnamed Trib #2 to West Passage	0.43	MILES	3
RI0007029R-10	Unnamed Trib #3 to East Passage	0.68	MILES	3
RI0006013R-13	Unnamed Trib #3 to Flat River Reservoir	0.46	MILES	3
RI0007032R-04	Unnamed Trib #3 to Mt. Hope Bay	0.67	MILES	3
RI0006016R-10	Unnamed Trib #3 to North Branch Pawtuxet River	1.45	MILES	3
RI0007022R-03	Unnamed Trib #3 to Palmer River	0.71	MILES	3
RI0010044R-07	Unnamed Trib #3 to	0.50	MILES	3
RI0010043R-10	Unnamed Trib #3 to Point Judith Pond	0.63	MILES	3
RI0010043R-15	Unnamed Trib #3 to	0.53	MILES	3
RI0010031R-09	Unnamed Trib #3 to Sakonnet River	0.69	MILES	3
RI0006014R-08	Unnamed Trib #3 to South Branch Pawtuxet River	0.79	MILES	3
RI0007027R-23	Unnamed Trib #3 to West Passage	0.38	MILES	3
RI0007029R-11	Unnamed Trib #4 to East Passage	0.19	MILES	3
RI0006013R-14	Unnamed Trib #4 to Flat River Reservoir	0.92	MILES	3
RI0007032R-05	Unnamed Trib #4 to Mt. Hope Bay	0.91	MILES	3
RI0006016R-11	Unnamed Trib #4 to North Branch Pawtuxet River	0.56	MILES	3
RI0010044R-08	Unnamed Trib #4 to	0.42	MILES	3
RI0010043R-11	Unnamed Trib #4 to Point Judith Pond	0.81	MILES	3
RI0010043R-16	Unnamed Trib #4 to	0.35	MILES	3
RI0010031R-10	Unnamed Trib #4 to Sakonnet River	1.15	MILES	3

Appendix A 2008 Index of Waterbodies and Category Listing

ASSESSMENT UNIT/WBID#	Waterbody Name	Waterbody Size	Units	Category
RI0007027R-24	Unnamed Trib #4 to West Passage	0.34	MILES	3
RI0007032R-06	Unnamed Trib #5 to Mt. Hope Bay	0.28	MILES	3
RI0006016R-12	Unnamed Trib #5 to North Branch Pawtuxet River	0.58	MILES	3
RI0010044R-09	Unnamed Trib #5 to	0.44	MILES	3
RI0010043R-17	Unnamed Trib #5 to	0.76	MILES	3
RI0010031R-11	Unnamed Trib #5 to Sakonnet River	0.67	MILES	3
RI0007027R-25	Unnamed Trib #5 to West Passage	0.60	MILES	3
RI0007032R-07	Unnamed Trib #6 to Mt. Hope Bay	0.19	MILES	3
RI0010043R-18	Unnamed Trib #6 to	0.29	MILES	3
RI0010031R-12	Unnamed Trib #6 to Sakonnet River	0.42	MILES	3
RI0007027R-26	Unnamed Trib #6 to West Passage	0.27	MILES	3
RI0007032R-08	Unnamed Trib #7 to Mt. Hope Bay	0.32	MILES	3
RI0010031R-13	Unnamed Trib #7 to Sakonnet River	0.26	MILES	3
RI0007027R-27	Unnamed Trib #7 to West Passage	0.36	MILES	3
RI0007032R-09	Unnamed Trib #8 to Mt. Hope Bay	0.59	MILES	3
RI0010031R-14	Unnamed Trib #8 to Sakonnet River	0.24	MILES	3
RI0010031R-15	Unnamed Trib #9 to Sakonnet River	0.63	MILES	3
RI0007027R-14	Unnamed Trib on Patience Island	0.24	MILES	3
RI0005010R-01	Unnamed Trib to Beach Pond	0.84	MILES	3
RI0001003R-13	Unnamed Trib to Blackstone River #6	0.59	MILES	3
RI0001003R-15	Unnamed Trib to Blackstone River #7	0.52	MILES	3
RI0008040R-21	Unnamed Trib to Breakheart Pond	1.34	MILES	3
RI0010044R-04	Unnamed Trib to Carr Pond	2.25	MILES	3
RI0008039R-40	Unnamed Trib to Chapman Pond	0.50	MILES	3
RI0001006R-10	Unnamed Trib to Diamond Hill Reservoir	0.38	MILES	3
RI0007027R-19	Unnamed Trib to Duck Cove	0.72	MILES	3
RI0005047R-13	Unnamed Trib to Five Mile River	0.33	MILES	3
RI0005047R-07 RI0005011R-10	Unnamed Trib to Killingly Pond Unnamed Trib to Koszela Pond	0.76 2.20	MILES	3
RI0005011R-10	Unnamed Trib to Koszela Pond Unnamed Trib to Lake Washington	1.04	MILES MILES	3
RI0007035R-07	Unnamed Trib to Lawton Valley Reservoir	0.35	MILES	3
RI0007020R-04	Unnamed Trib to Lower Providence River	0.44	MILES	3

Appendix A 2008 Index of Waterbodies and Category Listing

ASSESSMENT UNIT/WBID#	Waterbody Name	Waterbody Size	Units	Category
RI0010045R-06	Unnamed Trib to Lower Saugatucket	0.48	MILES	3
RI0007030R-01	Unnamed Trib to Newport Harbor	1.01	MILES	3
RI0007028R-08	Unnamed Trib to Potowomut River	0.30	MILES	3
RI0007037R-02	Unnamed Trib to Stafford Pond	0.79	MILES	3
RI0006013R-15	Unnamed Trib to Stump Pond	0.36	MILES	3
RI0010048R-05	Unnamed Trib to Tunipus Pond	2.51	MILES	3
RI0001006R-11	Unnamed Tribs to Arnold Mills Reservoir	0.96	MILES	3
RI0006015R-37	Unnamed Tribs to Bettey Pond	1.09	MILES	3
RI0001003R-08	Unnamed Tribs to Blackstone River #1	2.37	MILES	3
RI0001003R-09	Unnamed Tribs to Blackstone River #2	1.19	MILES	3
RI0001003R-10	Unnamed Tribs to Blackstone River #3	2.59	MILES	3
RI0001003R-11	Unnamed Tribs to Blackstone River #4	0.72	MILES	3
RI0001003R-12	Unnamed Tribs to Blackstone River #5	1.31	MILES	3
RI0005047R-09	Unnamed Tribs to Bowdish Reservoir	1.80	MILES	3
RI0002007R-16	Unnamed Tribs to Georgiaville Pond	5.24	MILES	3
RI0003008R-04	Unnamed Tribs to Olney Pond	0.77	MILES	3
RI0006015R-33	Unnamed Tribs to Ponagansett Reservoir	1.18	MILES	3
RI0006015R-36	Unnamed Tribs to Scituate Reservoir	7.66	MILES	3
RI0007019R-01	Unnamed Tribs to Seekonk River	0.82	MILES	3
RI0006018R-05	Unnamed Tribs to Simmons Reservoir	2.13	MILES	3
RI0002007R-15	Unnamed Tribs to Slack Reservoir	1.21	MILES	5
RI0002007R-12	Unnamed Tribs to Stillwater Pond	4.24	MILES	3
RI0005047R-12	Unnamed Tribs to Wakefield Pond	1.04	MILES	3
RI0002007R-14	Unnamed Tribs to Waterman Reservoir	3.84	MILES	2
RI0007027R-22	Unnamed Tribs to Wesquage Pond	1.76	MILES	3
RI0006015R-35	Unnamed Tribs to Westconnaug	2.47	MILES	3
RI0005047R-11	Unnamed Tribs to Wilbur Pond	1.34	MILES	3
RI0002007R-13	Unnamed Tribs to Woonasquatucket Reservoir	2.67	MILES	3
RI0005047R-14	Unnamed tributaries to Mowry Meadow Brook	1.97	MILES	3
RI0001002R-38	Unnamed tributaries to the confluence with Branch River	5.74	MILES	3
RI0006014L-04	Upper Dam Pond	20.49	ACRES	4A
RI0007034R-01	Upper Kickemuit River	1.15	MILES	5
RI0007024E-01	Upper Narragansett Bay	14.93	SQUARE MILES	5

Appendix A 2008 Index of Waterbodies and Category Listing

ASSESSMENT UNIT/WBID#	Waterbody Name	Waterbody Size	Units	Category
RI0002007L-05	Upper Sprague Reservoir	24.50	ACRES	2
RI0008039R-25	Usquepaug River	5.24	MILES	2
RI0001003L-02	Valley Falls Pond	37.97	ACRES	5
RI0005011R-08	Vaughn Brook	0.27	MILES	3
RI0005047L-01	Wakefield Pond	75.07	ACRES	4C
RI0007026R-02	Walker Creek & Trib	1.12	MILES	3
RI0001001L-01	Wallum Lake	172.79	ACRES	2
RI0007027R-09	Wannuchecomecut Brook & Tribs	3.16	MILES	3
RI0007024R-04	Warner Brook	0.94	MILES	5
RI0007023E-01A	Warren River	0.09	SQUARE MILES	1
RI0007023E-01B	Warren River	0.02	SQUARE MILES	1
RI0005011R-02	Warwick Brook & Tribs	2.80	MILES	3
RI0007025E-06A	Warwick Cove	0.20	SQUARE MILES	5
RI0007025E-06B	Warwick Cove	0.03	SQUARE MILES	5
RI0007025E-06C	Warwick Cove	0.00	SQUARE MILES	2
RI0007024L-02	Warwick Pond	84.72	ACRES	4A
RI0010043L-06	Wash Pond	19.24	ACRES	3
RI0008039L-02	Watchaug Pond	567.92	ACRES	4A
RI0005011L-02	Waterman Pond (Sisson Pond)	32.34	ACRES	2
RI0002007L-04	Waterman Reservoir	251.86	ACRES	2
RI0007035L-07	Watson Reservoir	370.80	ACRES	2
RI0003008L-05	Wenscott Reservoir (Twin Rivers)	82.82	ACRES	2
RI0007027E-07	Wesquage Pond	0.11	SQUARE MILES	2
RI0005011R-05	West Meadow Brook & Tribs	5.58	MILES	3
RI0007027E-03A	West Passage	30.89	SQUARE MILES	1
RI0007027E-03B	West Passage	0.21	SQUARE MILES	2
RI0007027E-03C	West Passage	0.38	SQUARE MILES	2
RI0007027E-03D	West Passage	1.20	SQUARE MILES	2
RI0007027E-03E	West Passage	0.07	SQUARE MILES	2
RI0007027E-03E	West Passage	0.52	SQUARE MILES	2
RI0007027E-03F	West Passage	0.01	SQUARE MILES	2
RI0007027E-03G	West Passage	0.03	SQUARE MILES	1
RI0007027E-03H	West Passage	0.03	SQUARE MILES	1
RI0007027E-03I	West Passage	6.05	SQUARE MILES	5
RI0007027E-033	West Pond	11.69	ACRES	3
		5.04		3
RI0003008R-03A	West River & Tribs		MILES	
RI0003008R-03B	West River & Tribs	9.04	MILES	5
RI0003008R-03C	West River & Tribs	3.39	MILES	5
RI0001003R-06	West Sneech Brook & Tribs	2.07	MILES	3
RI0006015R-27	Westconnaug Brook & Tribs	3.17	MILES	2
RI0006015L-03	Westconnaug Reservoir	183.66	ACRES	3
RI0006015R-28	Westconnaug Stream & Tribs	2.83	MILES	2
RI0006013R-09	Whaley Brook & Tribs	1.91	MILES	3
RI0008039R-26	White Brook	1.94	MILES	2
RI0008040R-20	White Brook	0.58	MILES	3
RI0008039L-26	White Brook Pond	6.40	ACRES	5
RI0008039R-27A	White Horn Brook	1.13	MILES	3
RI0008039R-27B	White Horn Brook & Tribs	4.69	MILES	3
RI0010043L-05	White Pond	25.91	ACRES	2
RI0010031R-06	White Wine Brook	0.76	MILES	2
RI0005011L-04	Whitford Pond	38.30	ACRES	3
RI0008040L-18	Wickaboxet Pond	39.00	ACRES	2

Appendix A 2008 Index of Waterbodies and Category Listing

ASSESSMENT UNIT/WBID#	Waterbody Name	Waterbody Size	Units	Category
RI0007027E-04A	Wickford Harbor	0.31	SQUARE MILES	2
RI0007027E-04A	Wickford Harbor	0.34	SQUARE MILES	5
RI0007027E-04B	Wilbur Hollow Brook & Tribs	7.02	MILES	2
RI0005047L-10	Wilbur Pond	22.80	ACRES	3
RI0003047L-10	Wilson Reservoir	109.31	ACRES	2
RI0001002L-01	Wincheck Pond	145.71	ACRES	4A
RI0006015R-30	Windsor Brook & Tribs	5.79	MILES	2
RI0008039R-38	Wine Brook	1.00	MILES	3
RI0010043E-09	Winnapaug Pond	0.74	SQUARE MILES	2
RI0008040R-16B	Wood River	3.00	MILES	2
RI0008040R-16A	Wood River & Tribs	6.30	MILES	2
RI0008040R-16C	Wood River & Tribs	11.70	MILES	2
RI0008040R-16D	Wood River & Tribs	3.89	MILES	5
RI0008040R-17	Woody Hill Brook & Tribs	2.24	MILES	2
RI0002007L-08	Woonasquatucket Reservoir	302.84	ACRES	2
RI0002007R-10D	Woonasquatucket River	3.48	MILES	5
RI0002007R-10A	Woonasquatucket River & Tribs	6.54	MILES	4A
RI0002007R-10B	Woonasquatucket River & Tribs	4.60	MILES	5
RI0002007R-10C	Woonasquatucket River & Tribs	4.94	MILES	5
RI0001004L-02	Woonsocket Reservoir #1	8.47	ACRES	2
RI0001004L-03	Woonsocket Reservoir #2	2.25	ACRES	3
RI0001004L-01	Woonsocket Reservoir #3	251.11	ACRES	3
RI0008039L-07	Worden Pond	1051.18	ACRES	4C
RI0008040L-11	Wyoming Pond	34.05	ACRES	4A
RI0008039L-16	Yawgoo Mill Pond	16.43	ACRES	3
RI0008039L-15	Yawgoo Pond	143.35	ACRES	4A
RI0008040L-07	Yawgoog Pond	160.75	ACRES	4A

ASSESSMENT	West Land North	Materia de Otro	11.26	0-1
UNIT/WBID#	Waterbody Name	Waterbody Size	Units	Category
RI0007026E-01A	Bristol Harbor	0.85	SQUARE MILES	1
RI0007026E-01C	Bristol Harbor	0.82	SQUARE MILES	1
RI0007026E-01D	Bristol Harbor	0.17	SQUARE MILES	1
RI0007029E-01A	East Passage	20.97	SQUARE MILES	1
RI0007029E-01B	East Passage	4.16	SQUARE MILES	1
RI0010044R-01	Gilbert Stuart Stream	0.21	MILES	1
RI0010046E-01B	Great Salt Pond	0.57	SQUARE MILES	1
RI0010046E-01D	Great Salt Pond	0.01	SQUARE MILES	1
RI0007029E-02	Mackerel Cove	0.38	SQUARE MILES	1
RI0010031E-02B	Nanaquaket Pond	0.31	SQUARE MILES	1
RI0006018L-01	Oak Swamp Reservoir	109.36	ACRES	1
RI0007022E-01B	Palmer River	0.04	SQUARE MILES	1
RI0007023E-01A	Warren River	0.09	SQUARE MILES	1
RI0007023E-01B	Warren River	0.02	SQUARE MILES	1
RI0007027E-03A	West Passage	30.89	SQUARE MILES	1
RI0007027E-03H	West Passage	0.03	SQUARE MILES	1
RI0007027E-03I	West Passage	0.20	SQUARE MILES	1
RI0008040R-01	Acid Factory Brook & Tribs	4.30	MILES	2
RI0009041R-01	Adamsville Brook & Tribs	15.25	MILES	2
RI0007027E-01B	Allen's Harbor	0.03	SQUARE MILES	2
RI0006018L-02	Almy Reservoir	52.93	ACRES	2
1110000010E 02	Arnold Mills Reservoir (Pawtucket			
RI0001006L-02	Reservoir)	251.51	ACRES	2
RI0005011L-03	Arnold Pond	73.57	ACRES	2
RI0007021E-01B	Barrington River	0.06	SQUARE MILES	2
RI0006015R-02	Bear Tree Brook	1.24	MILES	2
RI0008039R-03	Beaver River & Tribs	16.80	MILES	2
RI0007027R-02	Belleville Upper Pond Inlet	2.99	MILES	2
RI0006012R-02	Big River & Tribs	4.07	MILES	2
RI0007027E-02B	Bissel Cove	0.01	SQUARE MILES	2
RI0006015R-03	Blanchard Brook	0.23	MILES	2
RI0010046E-02A	Block Island Waters	0.02	SQUARE MILES	2
RI0010046E-02B	Block Island Waters	0.04	SQUARE MILES	2
RI0010046E-02C	Block Island Waters	0.03	SQUARE MILES	2
RI0010046E-02D	Block Island Waters	2.05	SQUARE MILES	2
RI0006015R-04	Brandy Brook	1.62	MILES	2
RI0008040R-02	Breakheart Brook & Tribs	5.86	MILES	2
RI0010048E-01	Briggs Marsh Pond	0.29	SQUARE MILES	2
RI0007026E-01B	Bristol Harbor	0.18	SQUARE MILES	2
RI0008040R-03A	Brushy Brook & Tribs	4.68	MILES	2
RI0008040R-03C	Brushy Brook & Tribs	0.45	MILES	2
RI0005011R-01	Bucks Horn Brook & Tribs	5.68	MILES	2
RI0003011R-01	Burnt Swamp Brook & Tribs	1.35	MILES	2
RI0005011L-01	Carbuncle Pond	38.92	ACRES	2
RI0010044L-03	Carr Pond (N. Kingstown)	54.56	ACRES	2
RI0006012L-01	Carr Pond (W. Greenwich)	81.31	ACRES	2
RI0006012E-01	Carr River & Tribs	8.18	MILES	2
RI0008039R-05B	Chickasheen Brook & Tribs	7.30	MILES	2
RI0008039R-05B	Chipuxet River	3.85	MILES	2
RI0005047L-08	Clarksville Pond	15.03	ACRES	2
RI0003047L-08	Coastal Shoreline	78.62	MILES	2
RI0010042C-01	Coastal Waters - Scarborough	0.03	SQUARE MILES	2
RI0010042E-02A	Ţ.		SQUARE MILES	2
1110010042E-UZD	Coastal Waters - Scarborough	0.21	SQUARE WILES	

1

ACCECCIAENT				
ASSESSMENT	Waterbody Name	Waterbody Size	Units	Category
UNIT/WBID#	·		COLLADE MILEC	
RI0010042E-02C	Coastal Waters - Scarborough	2.15	SQUARE MILES	2 2
RI0010042E-01A	Coastal Waters - Tucker's Dock Coastal Waters - Tucker's Dock	0.03	SQUARE MILES	
RI0010042E-01B		0.32	SQUARE MILES	2 2
RI0010042E-01C	Coastal Waters - Tucker's Dock	0.68	SQUARE MILES	
RI0010048R-01	Cold (Cole) Brook & Tribs	3.99	MILES	2
RI0006012R-04	Congdon River & Tribs	5.06	MILES	2
RI0006015L-08	Coomer's Lake	15.55	ACRES	2
RI0006015R-06	Cork Brook	2.99	MILES	2
RI0006015R-07	Coventry Brook	1.02	MILES	2
RI0001004R-01	Crookfall Brook & Tribs	6.08	MILES	2
RI0002007R-02	Cutler Brook & Tribs	3.21	MILES	2
RI0010043L-08	Deep Pond (Charlestown)	14.87	ACRES	2
RI0001006L-01	Diamond Hill Reservoir	357.62	ACRES	2
RI0006015R-08	Dolly Cole Brook & Tribs	8.35	MILES	2
RI0010048R-02C	Dundery Brook	1.07	MILES	2
RI0007029E-01D	East Passage	0.56	SQUARE MILES	2
RI0007029E-01E	East Passage	0.03	SQUARE MILES	2
RI0007029E-01F	East Passage	0.00	SQUARE MILES	2
RI0007029E-01G	East Passage	0.04	SQUARE MILES	2
RI0007029E-01H	East Passage	0.05	SQUARE MILES	2
RI0007029E-01I	East Passage	0.07	SQUARE MILES	2
RI0007029E-01J	East Passage	0.33	SQUARE MILES	2
RI0007029E-01K	East Passage	0.00	SQUARE MILES	2
RI0007029E-01L	East Passage	0.01	SQUARE MILES	2
RI0007029E-01M	East Passage	0.80	SQUARE MILES	2
RI0007029E-01N	East Passage	0.10	SQUARE MILES	2
RI0008040R-07	Falls River & Tribs	6.29	MILES	2
RI0008039R-07	Fisherville Brook & Tribs	6.17	MILES	2
RI0010046L-02	Fresh Pond	19.71	ACRES	2
RI0008039R-09	Glen Rock Brook & Tribs	6.20	MILES	2
RI0008039L-19	Glen Rock Reservoir	30.25	ACRES	2
RI0010046E-01A	Great Salt Pond	0.31	SQUARE MILES	2
RI0001003L-04	Handy Pond (Upper Rochambeau Pond)	8.06	ACRES	2
RI0001006L-03	Happy Hollow Pond	20.57	ACRES	2
RI0002007R-03	Harris Brook & Tribs	2.75	MILES	2
RI0006015R-10	Hemlock Brook & Tribs	18.15	MILES	2
RI0001006L-07	Howard Pond	10.36	ACRES	2
RI0007028R-03D	Hunt River	0.97	MILES	2
RI0006015R-11	Huntinghouse Brook	4.03	MILES	2
RI0007027E-06	Jenny Pond, Prudence Island.	0.01	SQUARE MILES	2
RI0008040R-10	Kelley Brook	2.96	MILES	2
RI0006015R-12	Kent Brook & Trib	1.34	MILES	2
RI0006015L-10	King Pond	17.90	ACRES	2
RI0006015L-13	Lake Aldersgate	15.19	ACRES	2
RI0007027E-05	Little Allen's Harbor	0.00	SQUARE MILES	2
RI0008039R-10	Locke Brook & Tribs	5.38	MILES	2
RI0008040L-20	Long Pond (Hopkinton)	20.19	ACRES	2
RI0010044R-02	Mattatuxet River & Tribs	5.85	MILES	2
RI0006017R-02	Meshanticut Brook & Tribs	12.32	MILES	2
RI0001006R-08	Millers River	2.48	MILES	2
RI0001006L-05	Miscoe Lake	40.38	ACRES	2
RI0001000E-03	Moosup River & Tribs	30.21	MILES	2
1110000011111-00	Moodup Mivor & Hiba	JU.Z I	IVIILLU	

ACCECCMENT				
ASSESSMENT	Waterbody Name	Waterbody Size	Units	Category
UNIT/WBID# RI0008040R-12	Moscow Brook & Tribs	2.51	MILES	2
RI0006040R-12	Moswansicut Pond	280.90	ACRES	2
RI0000013E-04 RI0007032E-01E	Mt. Hope Bay	0.01	SQUARE MILES	2
RI0007032E-01E	Nag Pond, Prudence Island	0.03	SQUARE MILES	2
RI0007029E-04 RI0010031E-02A	Nanaquaket Pond	0.02	SQUARE MILES	2
RI0010031E-02A	Nanaquaket Pond	0.02	SQUARE MILES	2
RI0070031E-02C	Newport Harbor/Coddington Cove	0.05	SQUARE MILES	2
RI0007030E-01B	Newport Harbor/Coddington Cove	2.45	SQUARE MILES	2
RI0007030L-01C	Nichols Pond	21.02	ACRES	2
RI0001002E-13	Ninigret Pond	2.42	SQUARE MILES	2
RI00010043E-04A	Nipmuc River & Tribs	4.17	MILES	2
RI0007035L-08	Nonquit Pond	230.65	ACRES	2
RI0007033E-00	Nooseneck River & Tribs	9.02	MILES	2
RI0000012K-03	North Carr Pond	24.96	ACRES	2
RI0007030E-01	Oak Hill Brook	0.55	MILES	2
RI0007027R-07	Paine Brook & Tribs	5.09	MILES	2
RI0008040R-13	Parris Brook & Tribs	6.96	MILES	2
RI0000040R-19	Pascoag River	0.85	MILES	2
RI0001002R-09	Pasquiset Brook	1.68	MILES	2
RI0008039L-06	Pasquiset Pond	76.62	ACRES	2
RI0008039R-18A	Pawcatuck River	3.00	MILES	2
RI0005047L-02	Peck Pond	13.41	ACRES	2
RI0005047E-02	Peeptoad Brook & Tribs	4.24	MILES	2
RI0006015R-19B	Peeptoad Brook & Tribs	5.06	MILES	2
RI0008039R-19	Perry Healy Brook & Tribs	4.82	MILES	2
RI0008040R-14	Phillips Brook & Tribs	4.04	MILES	2
RI0010043E-06A	Point Judith Pond	1.86	SQUARE MILES	2
RI0010043E-06E	Point Judith Pond	0.09	SQUARE MILES	2
RI0010043E-06F	Point Judith Pond	0.03	SQUARE MILES	2
RI0010043E-06G	Point Judith Pond	0.05	SQUARE MILES	2
RI0010043E-06H	Point Judith Pond	0.01	SQUARE MILES	2
RI0010043E-06I	Point Judith Pond	0.00	SQUARE MILES	2
RI0010043E-06J	Point Judith Pond	0.06	SQUARE MILES	2
RI0006015L-02	Ponagansett Reservoir	219.98	ACRES	2
RI0006015R-20A	Ponagansett River & Tribs	6.46	MILES	2
RI0006015R-20B	Ponagansett River & Tribs	7.11	MILES	2
RI0007028E-01	Potowomut River	0.32	SQUARE MILES	2
RI0010043E-05	Potter Pond	0.50	SQUARE MILES	2
RI0010031R-04	Quaket Creek	2.41	MILES	2
RI0008039R-21A	Queens River & Tribs	8.88	MILES	2
RI0008039R-21C	Queens River & Tribs	8.45	MILES	2
RI0010043E-07	Quonochontaug Pond	1.17	SQUARE MILES	2
RI0006015R-21	Quonopaug River & Tribs	4.45	MILES	2
RI0006018L-04	Randall Pond	34.44	ACRES	2
RI0001006L-06	Rawson Pond	31.18	ACRES	2
RI0006015L-01	Regulating Reservoir	213.59	ACRES	2
RI0008040R-15	Roaring Brook	4.95	MILES	2
RI0001006L-04	Robin Hollow Pond	14.72	ACRES	2
RI0001002R-11	Round Top Brook & Tribs	3.53	MILES	2
RI0006015R-22	Rush Brook & Tribs	6.11	MILES	2
RI0010031E-01B	Sakonnet River	18.86	SQUARE MILES	2
RI0010031E-01C	Sakonnet River	0.30	SQUARE MILES	2
RI0010031E-01D	Sakonnet River	0.04	SQUARE MILES	2
	1			

ASSESSMENT	Motorio ed Alberto	Mataubady Cina	Lluita	Catamami
UNIT/WBID#	Waterbody Name	Waterbody Size	Units	Category
RI0010031E-04	Sapowet Creek & Tribs	2.03	SQUARE MILES	2
RI0010045R-05A	Saugatucket River & Tribs	5.49	MILES	2
RI0010043L-09	Schoolhouse Pond	96.44	ACRES	2
RI0006015L-07	Scituate Reservoir	3276.80	ACRES	2
RI0007027L-03	Secret Lake	46.21	ACRES	2
RI0008039R-34	Sherman Brook	2.12	MILES	2
RI0006015R-23	Shippee Brook & Tribs	7.37	MILES	2
RI0010045L-05	Silver Lake	44.78	ACRES	2
RI0010048L-03	Simmons Pond	36.83	ACRES	2
RI0010031R-05B	Sin & Flesh Brook and Tribs	3.47	MILES	2
RI0001005L-01	Sneech Pond	98.82	ACRES	2
RI0007035L-04	South Easton Pond	131.97	ACRES	2
RI0007036L-02	South Watson Pond	4.54	ACRES	2
RI0001002L-06	Spring Grove Pond	22.38	ACRES	2
RI0006015R-25	Spruce Brook & Tribs	2.49	MILES	2
RI0002007L-07	Stillwater Pond	15.05	ACRES	2
RI0008039R-23	Taney Brook	1.66	MILES	2
RI0010031E-03A	The Cove, Island Park	0.29	SQUARE MILES	2
RI0001002R-32	Tribs to Keech Pond	2.68	MILES	2
RI0001002R-33	Tribs to Smith & Sayles Reservoir	1.24	MILES	2
RI0002007R-14	Unnamed Tribs to Waterman Reservoir	3.84	MILES	2
RI0002007L-05	Upper Sprague Reservoir	24.50	ACRES	2
RI0008039R-25	Usquepaug River	5.24	MILES	2
RI0001001L-01	Wallum Lake	172.79	ACRES	2
RI0007025E-06C	Warwick Cove	0.00	SQUARE MILES	2
RI0005011L-02	Waterman Pond (Sisson Pond)	32.34	ACRES	2
RI0002007L-04	Waterman Reservoir	251.86	ACRES	2
RI0007035L-07	Watson Reservoir	370.80	ACRES	2
RI0003008L-05	Wenscott Reservoir (Twin Rivers)	82.82	ACRES	2
RI0007027E-07	Wesquage Pond	0.11	SQUARE MILES	2
RI0007027E-03B	West Passage	0.21	SQUARE MILES	2
RI0007027E-03C	West Passage	0.38	SQUARE MILES	2
RI0007027E-03D	West Passage	1.20	SQUARE MILES	2
RI0007027E-03E	West Passage	0.07	SQUARE MILES	2
RI0007027E-03F	West Passage	0.52	SQUARE MILES	2
RI0007027E-03G	West Passage	0.01	SQUARE MILES	2
RI0006015R-27	Westconnaug Brook & Tribs	3.17	MILES	2
RI0006015R-28	Westconnaug Stream & Tribs	2.83	MILES	2
RI0008039R-26	White Brook	1.94	MILES	2
RI0010043L-05	White Pond	25.91	ACRES	2
RI0010031R-06	White Wine Brook	0.76	MILES	2
RI0008040L-18	Wickaboxet Pond	39.00	ACRES	2
RI0007027E-04A	Wickford Harbor	0.31	SQUARE MILES	2
RI0006015R-29	Wilbur Hollow Brook & Tribs	7.02	MILES	2
RI0001002L-01	Wilson Reservoir	109.31	ACRES	2
RI0001002E 01	Windsor Brook & Tribs	5.79	MILES	2
RI0010043E-09	Winnapaug Pond	0.74	SQUARE MILES	2
RI0008040R-16B	Wood River	3.00	MILES	2
RI0008040R-16A	Wood River & Tribs	6.30	MILES	2
RI0008040R-16C	Wood River & Tribs	11.70	MILES	2
RI0008040R-17	Woody Hill Brook & Tribs	2.24	MILES	2
			3	_

4

ASSESSMENT UNIT/WBID#	Waterbody Name	Waterbody Size	Units	Category
RI0002007L-08	Woonasquatucket Reservoir (Stump Pond)	302.84	ACRES	2
RI0001004L-02	Woonsocket Reservoir #1	8.47	ACRES	2
RI0008039R-35	Aguntaug Brook	0.58	MILES	3
RI0002007R-17	Airport Creek	0.69	MILES	3
RI0008039R-01	Alewife Brook	1.08	MILES	3
RI0006015R-01	Allen Richard Brook	1.09	MILES	3
RI0007027L-01	Annaquatucket Mill Pond	6.30	ACRES	3
RI0007027R-01	Annaquatucket River & Tribs	2.38	MILES	3
RI0007020R-02	Annawomscott Brook	3.02	MILES	3
RI0008039R-02B	Ashaway River & Tribs	1.08	MILES	3
RI0006015L-06	Barden Reservoir	247.12	ACRES	3
RI0007029R-02	Barker Brook	1.63	MILES	3
RI0006012R-01	Bear Brook & Tribs	6.46	MILES	3
RI0001002R-25	Bettey Brook	1.13	MILES	3
RI0006015L-12	Betty Pond	24.03	ACRES	3
RI0006016E 12	Black Rock Brook & Tribs	2.06	MILES	3
RI0006016L-01	Black Rock Reservoir	21.86	ACRES	3
RI0007029R-03	Bloody Brook	1.41	MILES	3
RI0008040L-03	Blue Pond	93.93	ACRES	3
RI0010031R-01	Borden Brook & Tribs	7.00	MILES	3
RI0006013R-01	Boyd Brook	2.70	MILES	3
RI0001002R-01A	Branch River & Tribs	6.70	MILES	3
RI0001002R-01A	Brandy Brook & Tribs	4.23	MILES	3
RI0001002IX-02	Briggs Pond	10.56	ACRES	3
RI0005047R-01	Brown Brook & Tribs	3.27	MILES	3
RI0003047R-01	Browns Brook	1.60	MILES	3
RI0006015L-09	Brush Meadow Pond	10.34	ACRES	3
RI0000013L-09	Bull Head Pond	5.56	ACRES	3
RI0010043L-14	Bullhead Brook	1.25	MILES	3
RI0006015R-05		0.97		3
RI0000016K-07	Burlingame Brook	67.24	MILES ACRES	3
RI0001002L-10	Burlingame Reservoir	5.88	MILES	3
	Cady Brook			
RI0003008L-04	Canada Pond	17.63	ACRES	3
RI0008040L-23	Canob Pond	12.87	ACRES	3
RI0006012L-04	Capwell Mill Pond	23.88	ACRES	3
RI0001002R-27	Card Machine Brook	0.63	MILES	3
RI0010043E-01	Cards Pond	0.06	SQUARE MILES	3
RI0008040L-02	Carolina Trout Pond	3.30	ACRES	3
RI0006013L-13	Carr Pond (Coventry)	10.22	ACRES	3
RI0001006R-07	Catamint Brook	1.96	MILES	3
RI0007025R-02	Cedar Brook & Tribs	2.02	MILES	3
RI0008039R-04	Cedar Swamp Brook & Tribs	3.74	MILES	3
RI0005047L-05	Cedar Swamp Pond	7.78	ACRES	3
RI0010043L-02	Cedar Swamp Pond (South Kingstown)	10.07	ACRES	3
RI0001002R-03	Chepachet River & Tribs	6.89	MILES	3
RI0001003R-02	Cherry Brook & Tribs	3.13	MILES	3
RI0001002L-14	Cherry Valley Pond	20.82	ACRES	3
RI0008039R-06A	Chipuxet River & Tribs	3.36	MILES	3
RI0001002R-04	Chocalog River & Tribs	2.90	MILES	3
RI0005011L-06	Clark Pond	20.39	ACRES	3
RI0006016R-02	Clarke Brook	1.19	MILES	3

ASSESSMENT UNIT/WBID#	Waterbody Name	Waterbody Size	Units	Category
RI0010046L-05	Clayhead Swamp	6.60	ACRES	3
RI0001002R-05A	Clear River & Tribs	2.44	MILES	3
RI0001002R-05B	Clear River & Tribs	1.75	MILES	3
RI0007027R-03	Cocumcussoc Brook & Tribs	3.29	MILES	3
RI0005047R-05	Cold Spring Brook	0.57	MILES	3
RI0006016R-03	Colvin Brook	1.55	MILES	3
RI0006013L-03	Coventry Reservoir (Stump Pond)	168.00	ACRES	3
RI0006016R-04	Cranberry Brook	2.43	MILES	3
RI0010031L-01	Creamer Pond	9.02	ACRES	3
RI0005047R-04	Croff Farm Brook	1.25	MILES	3
RI0010043L-04	Cross Mills Pond	17.09	ACRES	3
RI0010043R-01	Cross Mills Stream & Tribs	0.76	MILES	3
RI0007027L-05	Davol Pond	15.82	ACRES	3
RI0001002R-23	Dawley Brook	1.01	MILES	3
RI0008039L-25	Dawley Pond	9.65	ACRES	3
RI0010042R-01	Deadman Brook & Tribs	1.45	MILES	3
RI0008040R-06	Diamond Brook & Tribs	1.22	MILES	3
RI0001002R-06	Dry Arm Brook & Tribs	3.27	MILES	3
RI0001002R-00	Dry Brook & Tribs	1.59	MILES	3
RI0006018R-02B	Dry Brook & Tribs	1.84	MILES	3
RI0010048R-02A	Dundery Brook	1.04	MILES	3
RI0010048R-02B	Dundery Brook	1.10	MILES	3
RI0008039R-30	Dutemple Brook	1.83	MILES	3
RI0006039K-30	Dyer Pond	6.98	ACRES	3
RI0008040L-05	Ell Pond	4.90	ACRES	3
		0.62		3
RI0008040R-19	Factory Brook		MILES	3
RI0010043L-03	Factory Pond	29.57	ACRES	3
RI0008040R-08	Flat River	2.60	MILES	
RI0006013R-02	Flat River & Tribs	3.63	MILES	3
RI0006016L-03	Fones Pond	6.33	ACRES	3
RI0007025R-07	Fosters Brook	0.15	MILES	3
RI0007032R-01	Founders Brook	1.00	MILES	3
RI0010045R-01	Fresh Meadow Brook & Tribs	6.01	MILES	3
RI0010043L-12	Fresh Pond	8.39	ACRES	3
RI0008040L-22	Frying Pan Pond	16.47	ACRES	3
RI0007027L-06	Frys Pond	6.80	ACRES	3
RI0006017R-01	Furnace Hill Brook & Tribs	10.95	MILES	3
RI0010043L-16	Garden Pond	12.45	ACRES	3
RI0008039R-08	Genessee Brook & Tribs	1.44	MILES	3
RI0008040R-24	Glade Brook	0.41	MILES	3
RI0008039L-23	Grass Pond	8.26	ACRES	3
RI0008040R-09	Grassy Brook & Tribs	2.08	MILES	3
RI0008040L-08	Grassy Pond	22.57	ACRES	3
RI0007027R-08	Great Creek	0.53	MILES	3
RI0005011L-05	Great Grass Pond	50.79	ACRES	3
RI0007027R-11	Hall Creek	0.59	MILES	3
RI0006013L-14	Hall Pond	33.49	ACRES	3
RI0001003R-14	Handy Pond Tributary	1.10	MILES	3
RI0006015R-09	Hannah Brook	1.39	MILES	3
RI0002007L-09	Harris Pond	10.08	ACRES	3
RI0002007R-04	Hawkins Brook & Tribs	2.87	MILES	3
RI0005047L-09	Hawkins Pond	11.29	ACRES	3
RI0006014R-01	Hawkinson Brook & Tribs	2.20	MILES	3

ASSESSMENT				
UNIT/WBID#	Waterbody Name	Waterbody Size	Units	Category
RI0008040L-21	Hazard Pond	16.00	ACRES	3
RI0001002R-26	Hemlock Brook	0.86	MILES	3
RI0001002R-15	Herring Brook	0.93	MILES	3
RI0007029R-07	Hog Island Unnamed Tributary to Upper East Passage	0.34	MILES	3
RI0010043L-01	Hothouse Pond	12.39	ACRES	3
RI0006015R-31	Hunt Brook	1.12	MILES	3
RI0006015R-34	Huntington Brook	0.77	MILES	3
RI0006014L-07	Huron Pond	7.60	ACRES	3
RI0001006R-05	Indian Brook	0.88	MILES	3
RI0001002R-16	Iron Mine Brook	1.35	MILES	3
RI0008039L-20	James Pond	23.68	ACRES	3
RI0007027L-04	Kettle Hole Pond	7.88	ACRES	3
RI0007027R-04	Kettle Hole Pond to Secret Lake & Tribs	1.09	MILES	3
RI0005047L-07	Killingly Pond	46.95	ACRES	3
RI0006015R-13	Killy Brook	2.82	MILES	3
RI0006015L-14	Kimball Reservoir	27.92	ACRES	3
RI0006015R-14	King Brook	1.27	MILES	3
RI0010043L-11	King Tom Pond	12.80	ACRES	3
RI0010043R-12	King Tom Pond Stream	0.83	MILES	3
RI0005011L-08	Koszela Pond	6.24	ACRES	3
RI0001002L-18	Lake Bel Air	6.77	ACRES	3
RI0010042L-01	Lake Conochet/Little Neck Pond	22.91	ACRES	3
RI0006017R-05	Lakewood Brook	0.55	MILES	3
RI0001004L-04	Laporte's Pond	4.56	ACRES	3
RI0005047R-06	Leeson Brook	0.70	MILES	3
RI0001002R-17	Leland Brook & Tribs	2.89	MILES	3
RI0006016R-05	Lippet Brook & Tribs	5.96	MILES	3
RI0010031R-02	Little Creek	3.10	MILES	3
RI0005011L-09	Little Grass Pond	8.21	ACRES	3
RI0010043L-18	Little Maschaug Pond	11.68	ACRES	3
RI0001006L-09	Little Pond (Cumberland)	9.70	ACRES	3
RI0008040R-11	Log House Brook	1.58	MILES	3
RI0010048L-01	Long Pond (Little Compton)	40.85	ACRES	3
RI0010048R-09	Long Pond Tributary	0.50	MILES	3
RI0008039L-22	Maple Lake	14.42	ACRES	3
RI0007025E-07	Mary's Creek	0.01	SQUARE MILES	3
RI0010043E-03	Maschaug Pond	0.05	SQUARE MILES	3
RI0008039R-11	Mastuxet Brook & Tribs	2.64	MILES	3
RI0006014L-05	Matteson Pond	12.17	ACRES	3
RI0007028R-04	Mawney Brook & Tribs	3.62	MILES	3
RI0006013R-03	McCuster Brook & Tribs	4.00	MILES	3
RI0008039R-12	McGowan Brook	0.77	MILES	3
RI0007029R-04	Melville Ponds Trib	0.46	MILES	3
RI0006017L-01	Meshanticut Pond	12.29	ACRES	3
RI0006014L-06	Middle Dam Pond	7.41	ACRES	3
RI0010046L-04	Middle Pond	15.97	ACRES	3
RI0006012L-03	Milbrook Pond	21.66	ACRES	3
RI0008039R-14	Mile Brook	1.97	MILES	3
RI0007027R-06	Mill Creek & Tribs	4.33	MILES	3
RI0007029R-05	Mill Creek, Prudence Island	0.94	MILES	3
RI0007026L-01	Mill Pond	16.21	ACRES	3

ASSESSMENT	Waterbody Name	Waterbody Size	Units	Category
UNIT/WBID#	· ·	-		
RI0010043L-13	Mill Pond Mill Pond to Card Pond	7.99	ACRES	3
RI0010043R-03		2.44	MILES MILES	3
RI0008039R-15	Mink Brook	1.63		
RI0006014R-02	Mishnock River & Tribs	3.54	MILES	3
RI0001003R-07	Monastery Brook & Tribs	2.33	MILES	3
RI0008040R-22	Moonshine Creek	0.25	MILES	3
RI0008040L-09	Moscow Pond	16.48	ACRES	3
RI0003008R-01A	Moshassuck River & Tribs	12.24	MILES	3
RI0003008R-01B	Moshassuck River & Tribs	2.42	MILES	3
RI0006015R-18	Mosquitohawk Brook & Tribs	6.96	MILES	3
RI0007020R-05	Mosskettuash Brook & Tribs	2.75	MILES	3
RI0007029R-01A	Mother of Hope Brook	2.60	MILES	3
RI0007029R-01B	Mother of Hope Brook	0.24	MILES	3
RI0002007L-10	Mountaindale Reservoir	10.42	ACRES	3
RI0001002R-18	Mowry Brook & Tribs	3.02	MILES	3
RI0005047R-03	Mowry Meadow Brook & Tribs	5.03	MILES	3
RI0001002R-07	Mowry Paine Brook & Tribs	5.32	MILES	3
RI0006012R-07	Mud Bottom Brook	0.83	MILES	3
RI0001003R-16	Mussey Brook	0.68	MILES	3
RI0007020R-01	Mussuchuck Creek	1.55	MILES	3
RI0006013R-04	Negro Sawmill Brook	1.63	MILES	3
RI0007025R-17	Nichols River	3.04	MILES	3
RI0007025R-08	Oakside Street Brook	0.52	MILES	3
RI0006014R-03	Old Hickory Brook	2.20	MILES	3
RI0010031R-03	Pachet Brook	0.78	MILES	3
RI0008039R-37	Parmenter Brook & Tribs	4.09	MILES	3
RI0006016R-06C	Pawtuxet River North Branch	3.11	MILES	3
RI0006014R-04A	Pawtuxet River South Branch	5.34	MILES	3
RI0010045L-03	Peace Dale Reservoir	11.71	ACRES	3
RI0001002R-19	Peckham Brook & Tribs	3.04	MILES	3
RI0010046L-06	Peckham Pond	5.15	ACRES	3
RI0008039R-29	Pendock River	1.02	MILES	3
RI0010043L-15	Perry Pond	5.89	ACRES	3
RI0006014L-08	Phelps Pond	5.41	ACRES	3
RI0006013R-05	Pierce Brook & Tribs	3.88	MILES	3
RI0007027R-05	Pine River	2.56	MILES	3
RI0006013R-06	Pine Swamp Brook	1.73	MILES	3
RI0006015L-11	Pine Swamp Pond	36.95	ACRES	3
RI0006018R-03A	Pocasset River & Tribs	17.35	MILES	3
RI0006013R-07	Poor Farm Brook & Tribs	2.59	MILES	3
RI0008039R-20	Poquiant Brook & Tribs	2.93	MILES	3
RI0007020L-04	Posnegansett Pond	13.35	ACRES	3
RI0007028L-01	Potowomut Pond	18.67	ACRES	3
RI0006015R-32	Potterville Brook & Tribs	2.87	MILES	3
RI0007029R-06	Prudence Island Unnamed Trib #1 to Upper East Passage	0.98	MILES	3
RI0007027R-15	Prudence Island Unnamed Trib #2 to West Passage	0.22	MILES	3
RI0007027R-16	Prudence Island Unnamed Trib #3 to West Passage	0.33	MILES	3
1				
RI0005011R-06	Quanduck Brook & Tribs	6.95	MILES	3
RI0005011R-06 RI0008039R-31A	Quanduck Brook & Tribs Queens Fort Brook	6.95 2.40	MILES MILES	3

ASSESSMENT				
UNIT/WBID#	Waterbody Name	Waterbody Size	Units	Category
RI0008039R-21B	Queens River	0.97	MILES	3
RI0006033R-21B	Quidneck Brook & Tribs	4.54	MILES	3
RI0006013R-08B	Quidneck Brook & Tribs	0.47	MILES	3
RI0010043R-05	Quonochontaug Brook	1.21	MILES	3
RI0006012R-06	Raccoon Brook	2.30	MILES	3
RI0008039R-32	Rake Factory Brook	1.17	MILES	3
RI0001002R-24	Rankin Brook	1.52	MILES	3
RI0002007R-06	Reaper Brook	1.46	MILES	3
RI0008039R-33	Reuben Brown Brook	1.60	MILES	3
RI0005011R-04	Roaring Brook & Tribs	8.23	MILES	3
RI0001002L-15	Round Pond	15.24	ACRES	3
RI0010048R-10	Round Pond Tributary	0.40	MILES	3
RI00010046K 10	Round Top State Pond	9.72	ACRES	3
RI0007024R-06	Rumstick Run	0.37	MILES	3
RI0010046L-03	Sachem Pond	79.93	ACRES	3
RI0005011R-07	Salisbury Brook & Tribs	1.82	MILES	3
RI0003011R-07	Saunders Brook & Tribs	5.29	MILES	3
RI0008039L-24	Saw Mill Pond	7.97	ACRES	3
RI0005033E-24	Sawmill Brook & Tribs	3.62	MILES	3
RI0003011R-09	Scott Brook & Tribs	3.25	MILES	3
RI0001003R-03	Shincott Brook & Tribs	4.03	MILES	3
RI0002007K-07	Shingle Mill Pond	12.30	ACRES	3
RI0001002L-10	Shippee Saw Mill Pond	8.19	ACRES	3
RI0000013L-05 RI0010031R-05A	Sin & Flesh Brook and Tribs	4.50	MILES	3
RI0010031R-05A	Sisson Brook	2.50	MILES	3
RI007035R-06	Sisson Pond Brook	0.35	MILES	3
RI0007035R-06 RI0010043R-07	Smelt Brook & Tribs	1.18	MILES	3
RI0006015R-24	Soak Hide Brook	1.33	MILES	3
RI0000013R-24	Social Pond	7.10	ACRES	3
RI0001003L-03	Sodom Brook	3.77	MILES	3
RI0008039R-22		0.93	MILES	3
RI0010044K-11	Sprague Brook			3
RI0010044L-04	Sprague Pond	6.33	ACRES MILES	
	Spring Brook & Tribs	1.92		3
RI0002007R-09	Stillwater River & Tribs	6.11	MILES	3
RI0001002R-20	Stingo Brook & Tribs	5.71	MILES	3
RI0006018L-08	Stone Pond	6.14	ACRES	3
RI0007037R-01	Sucker Brook	0.87	MILES	3
RI0001002R-22	Sucker Brook & Tribs	3.40	MILES	3
RI0001002L-05	Sucker Pond	53.81	ACRES	3
RI0006015R-26	Swamp Brook	2.17	MILES	3
RI0001006R-09	Sylvyns Brook	1.98	MILES	3
RI0001002R-13A	Tarkiln Brook & Tribs	5.98	MILES	3
RI0001002R-13C	Tarkiln Brook & Tribs	1.03	MILES	3
RI0008039L-21	The Reservoir	21.49	ACRES	3
RI0008039L-12	Thirty Acre Pond	15.15	ACRES	3
RI0003008R-02	Threadmill Brook	0.47	MILES	3
RI0007027R-10	Tibbets Creek & Tribs	1.30	MILES	3
RI0008040L-19	Tillinghast Pond	40.68	ACRES	3
RI0008040L-17	Tippencansett Pond	57.94	ACRES	3
RI0001003L-03	Todd's Pond	12.68	ACRES	3
RI0006017L-10	Tongue Pond	5.44	ACRES	3
RI0010031R-20	Trib to Nonquit Pond	0.38	MILES	3
RI0010045R-07	Trib to Saugatucket Pond	1.08	MILES	3

ASSESSMENT UNIT/WBID#	Waterbody Name	Waterbody Size	Units	Category
RI0007027R-13	Trib to Sheep Pen Cove, Prudence	0.37	MILES	3
	Island			
RI0010048R-03	Tribs East of Cold Brook	6.73	MILES	3
RI0010047R-03	Tribs to Almy Pond	0.29	MILES	3
RI0001002R-28	Tribs to Bacon Brook (MA)	0.80	MILES	3
RI0007021R-02	Tribs to Barrington River	5.63	MILES	3
RI0001006R-12	Tribs to Bungay Brook & Swamp (Wrentham, MA)	0.90	MILES	3
RI0001002R-30	Tribs to Burlingame Reservoir	2.29	MILES	3
RI0007027R-12	Tribs to Coggeshell Cove, Prudence Island	0.67	MILES	3
RI0007020R-03	Tribs to Echo Lake	1.27	MILES	3
RI0001002R-31	Tribs to Echo Lake (Pascoag Reservoir)	1.52	MILES	3
RI0007034R-02	Tribs to Kickemuit Reservoir (Warren Reservoir)	0.49	MILES	3
RI0007033R-01	Tribs to Kickemuit River	1.72	MILES	3
RI0007024R-08	Tribs to Mill Gut, Colt State Park	1.41	MILES	3
RI0001002R-36	Tribs to Nichols Pond	2.71	MILES	3
RI0007020R-08	Tribs to Occupessatuxet Cove	2.47	MILES	3
RI0007020R-07	Tribs to Occupessatuxet Gove	1.35	MILES	3
RI0001002R-34	Tribs to Passeonikquis cove Tribs to Shingle Mill Pond	1.34	MILES	3
RI0001002R-37	Tribs to Slatersville Reservoir	3.71	MILES	3
RI0001005R-01	Tribs to Statersville Reservoil Tribs to Sneech Pond	0.76	MILES	3
RI0007035R-05	Tribs to South Easton Pond	1.00	MILES	3
RI0007033R-03	Tribs to South Easton Fond Tribs to Spring Grove Pond	0.98	MILES	3
RI0001002R-33	Tribs to Spring Grove Fond Tribs to The Cove, Island Park	0.42	MILES	3
RI0006014R-05	Tribs to The Cove, Island Park Tribs to Tiogue Lake	1.35	MILES	3
RI0000014R-05	Tribs to Hogue Lake	0.50	MILES	3
RI0007023R-01	Tribs to Warren River	2.45	MILES	3
RI0007023R-01	Tribs to Warrier River	1.47	MILES	3
RI0007024R-05	Tribs to Watchemoket Cove	0.61	MILES	3
RI0007020R-00	Tribs to Watchemoket Cove Tribs to Watson Reservoir	1.97	MILES	3
RI0010031R-21	Tribs to Walson Reservoir	2.38	MILES	3
RI0001002R-29	Tribs to Wilson Reservoir #3	0.29	MILES	3
RI0010048R-08	Tributaries to Briggs Marsh Pond	2.40	MILES	3
RI0001002R-14	Trout Brook	0.86	MILES	3
RI0001002L-17	Trout Brook Pond	11.90	ACRES	3
RI0001002R-21	Tucker Brook & Tribs	2.31	MILES	3
RI0010048L-04	Tunipus Pond	48.18	ACRES	3
RI0006013R-10	Turkey Meadow Brook & Tribs	2.86	MILES	3
RI0007025R-10	Unnamed Brook to Buttonwoods Cove	0.37	MILES	3
RI0007025R-12	Unnamed Brook to Gorton Pond	1.69	MILES	3
RI0010042R-02	Unnamed Trib #1	0.87	MILES	3
RI0010047R-01	Unnamed Trib #1	0.98	MILES	3
RI0010048R-06	Unnamed Trib #1	1.78	MILES	3
RI0007027R-17	Unnamed Trib #1 to Allen's Harbor	0.25	MILES	3
RI0007029R-08	Unnamed Trib #1 to East Passage	0.45	MILES	3

ASSESSMENT UNIT/WBID#	Waterbody Name	Waterbody Size	Units	Category
RI0006013R-11	Unnamed Trib #1 to Flat River Reservoir	0.63	MILES	3
RI0006017R-06	Unnamed Trib #1 to Main Stem Pawtuxet River	0.92	MILES	3
RI0007032R-02	Unnamed Trib #1 to Mt. Hope Bay	0.61	MILES	3
RI0006016R-08	Unnamed Trib #1 to North Branch Pawtuxet River	1.40	MILES	3
RI0007022R-01	Unnamed Trib #1 to Palmer River	0.23	MILES	3
RI0010044R-05	Unnamed Trib #1 to Pettaquamscutt River	1.54	MILES	3
RI0010043R-08	Unnamed Trib #1 to Point Judith Pond	0.37	MILES	3
RI0010043R-13	Unnamed Trib #1 to Quonochontaug Pond	0.31	MILES	3
RI0010031R-07	Unnamed Trib #1 to Sakonnet River	0.75	MILES	3
RI0006014R-06	Unnamed Trib #1 to South Branch Pawtuxet River	0.86	MILES	3
RI0007037R-03	Unnamed Trib #1 to South Watuppa Pond, MA	2.55	MILES	3
RI0007024R-07	Unnamed Trib #1 to Upper Narragansett Bay	0.61	MILES	3
RI0007027R-20	Unnamed Trib #1 to West Passage	0.45	MILES	3
RI0010031R-16	Unnamed Trib #10 to Sakonnet River	1.54	MILES	3
RI0010031R-17	Unnamed Trib #11 to Sakonnet River	0.47	MILES	3
RI0010031R-18	Unnamed Trib #12 to Sakonnet River	0.21	MILES	3
RI0010047R-02	Unnamed Trib #2	0.36	MILES	3
RI0010048R-07	Unnamed Trib #2	0.34	MILES	3
RI0007027R-18	Unnamed Trib #2 to Allen's Harbor	1.08	MILES	3
RI0007029R-09	Unnamed Trib #2 to East Passage	0.43	MILES	3
RI0006013R-12	Unnamed Trib #2 to Flat River Reservoir	0.36	MILES	3
RI0006017R-07	Unnamed Trib #2 to Main Stem Pawtuxet River	0.43	MILES	3
RI0007032R-03	Unnamed Trib #2 to Mt. Hope Bay	0.59	MILES	3
RI0006016R-09	Unnamed Trib #2 to North Branch Pawtuxet River	0.59	MILES	3
RI0007022R-02	Unnamed Trib #2 to Palmer River	1.37	MILES	3
RI0010044R-06	Unnamed Trib #2 to Pettaquamscutt River	0.63	MILES	3
RI0010043R-09	Unnamed Trib #2 to Point Judith Pond	0.37	MILES	3
RI0010043R-14	Unnamed Trib #2 to Quonochontaug Pond	0.51	MILES	3

ASSESSMENT UNIT/WBID#	Waterbody Name	Waterbody Size	Units	Category
RI0010031R-08	Unnamed Trib #2 to Sakonnet River	0.79	MILES	3
RI0006014R-07	Unnamed Trib #2 to South Branch Pawtuxet River	0.41	MILES	3
RI0007037R-04	Unnamed Trib #2 to South Watuppa Pond	0.55	MILES	3
RI0007024R-09	Unnamed Trib #2 to Upper Narragansett Bay	0.65	MILES	3
RI0007027R-21	Unnamed Trib #2 to West Passage	0.43	MILES	3
RI0007029R-10	Unnamed Trib #3 to East Passage	0.68	MILES	3
RI0006013R-13	Unnamed Trib #3 to Flat River Reservoir	0.46	MILES	3
RI0007032R-04	Unnamed Trib #3 to Mt. Hope Bay	0.67	MILES	3
RI0006016R-10	Unnamed Trib #3 to North Branch Pawtuxet River	1.45	MILES	3
RI0007022R-03	Unnamed Trib #3 to Palmer River	0.71	MILES	3
RI0010044R-07	Unnamed Trib #3 to Pettaquamscutt River	0.50	MILES	3
RI0010043R-10	Unnamed Trib #3 to Point Judith Pond	0.63	MILES	3
RI0010043R-15	Unnamed Trib #3 to Quonochontaug Pond	0.53	MILES	3
RI0010031R-09	Unnamed Trib #3 to Sakonnet River	0.69	MILES	3
RI0006014R-08	Unnamed Trib #3 to South Branch Pawtuxet River	0.79	MILES	3
RI0007027R-23	Unnamed Trib #3 to West Passage	0.38	MILES	3
RI0007029R-11	Unnamed Trib #4 to East Passage	0.19	MILES	3
RI0006013R-14	Unnamed Trib #4 to Flat River Reservoir	0.92	MILES	3
RI0007032R-05	Unnamed Trib #4 to Mt. Hope Bay	0.91	MILES	3
RI0006016R-11	Unnamed Trib #4 to North Branch Pawtuxet River	0.56	MILES	3
RI0010044R-08	Unnamed Trib #4 to Pettaguamscutt River	0.42	MILES	3
RI0010043R-11	Unnamed Trib #4 to Point Judith Pond	0.81	MILES	3
RI0010043R-16	Unnamed Trib #4 to Quonochontaug Pond	0.35	MILES	3
RI0010031R-10	Unnamed Trib #4 to Sakonnet River	1.15	MILES	3
RI0007027R-24	Unnamed Trib #4 to West Passage	0.34	MILES	3
RI0007032R-06	Unnamed Trib #5 to Mt. Hope Bay	0.28	MILES	3
RI0006016R-12	Unnamed Trib #5 to North Branch Pawtuxet River	0.58	MILES	3

ASSESSMENT UNIT/WBID#	Waterbody Name	Waterbody Size	Units	Category
RI0010044R-09	Unnamed Trib #5 to Pettaquamscutt River	0.44	MILES	3
RI0010043R-17	Unnamed Trib #5 to Quonochontaug Pond	0.76	MILES	3
RI0010031R-11	Unnamed Trib #5 to Sakonnet River	0.67	MILES	3
RI0007027R-25	Unnamed Trib #5 to West Passage	0.60	MILES	3
RI0007032R-07	Unnamed Trib #6 to Mt. Hope Bay	0.19	MILES	3
RI0010043R-18	Unnamed Trib #6 to Quonochontaug Pond	0.29	MILES	3
RI0010031R-12	Unnamed Trib #6 to Sakonnet River	0.42	MILES	3
RI0007027R-26	Unnamed Trib #6 to West Passage	0.27	MILES	3
RI0007032R-08	Unnamed Trib #7 to Mt. Hope Bay	0.32	MILES	3
RI0010031R-13	Unnamed Trib #7 to Sakonnet River	0.26	MILES	3
RI0007027R-27	Unnamed Trib #7 to West Passage	0.36	MILES	3
RI0007032R-09	Unnamed Trib #8 to Mt. Hope Bay	0.59	MILES	3
RI0010031R-14	Unnamed Trib #8 to Sakonnet River	0.24	MILES	3
RI0010031R-15	Unnamed Trib #9 to Sakonnet River	0.63	MILES	3
RI0007027R-14 RI0005010R-01	Unnamed Trib on Patience Island Unnamed Trib to Beach Pond	0.24 0.84	MILES MILES	3 3
RI0001003R-13	Unnamed Trib to Blackstone River #6	0.59	MILES	3
RI0001003R-15	Unnamed Trib to Blackstone River #7	0.52	MILES	3
RI0008040R-21	Unnamed Trib to Breakheart Pond	1.34	MILES	3
RI0010044R-04	Unnamed Trib to Carr Pond	2.25	MILES	3
RI0008039R-40	Unnamed Trib to Chapman Pond	0.50	MILES	3
RI0001006R-10	Unnamed Trib to Diamond Hill Reservoir	0.38	MILES	3
RI0007027R-19	Unnamed Trib to Duck Cove	0.72	MILES	3
RI0005047R-13	Unnamed Trib to Five Mile River	0.33	MILES	3
RI0005047R-07	Unnamed Trib to Killingly Pond	0.76	MILES	3
RI0005011R-10	Unnamed Trib to Koszela Pond	2.20	MILES	3
RI0005047R-10	Unnamed Trib to Lake Washington	1.04	MILES	3
RI0007035R-07	Unnamed Trib to Lawton Valley Reservoir	0.35	MILES	3
RI0007020R-04	Unnamed Trib to Lower Providence River	0.44	MILES	3
RI0010045R-06	Unnamed Trib to Lower Saugatucket	0.48	MILES	3
RI0007030R-01	Unnamed Trib to Newport Harbor	1.01	MILES	3

ASSESSMENT UNIT/WBID#	Waterbody Name	Waterbody Size	Units	Category
RI0007028R-08	Unnamed Trib to Potowomut River	0.30	MILES	3
RI0007037R-02	Unnamed Trib to Stafford Pond	0.79	MILES	3
RI0006013R-15	Unnamed Trib to Stump Pond	0.36	MILES	3
RI0010048R-05	Unnamed Trib to Tunipus Pond	2.51	MILES	3
RI0001006R-11	Unnamed Tribs to Arnold Mills Reservoir	0.96	MILES	3
RI0006015R-37	Unnamed Tribs to Bettey Pond	1.09	MILES	3
RI0001003R-08	Unnamed Tribs to Blackstone River #1	2.37	MILES	3
RI0001003R-09	Unnamed Tribs to Blackstone River #2	1.19	MILES	3
RI0001003R-10	Unnamed Tribs to Blackstone River #3	2.59	MILES	3
RI0001003R-11	Unnamed Tribs to Blackstone River #4	0.72	MILES	3
RI0001003R-12	Unnamed Tribs to Blackstone River #5	1.31	MILES	3
RI0005047R-09	Unnamed Tribs to Bowdish Reservoir	1.80	MILES	3
RI0002007R-16	Unnamed Tribs to Georgiaville Pond	5.24	MILES	3
RI0003008R-04	Unnamed Tribs to Olney Pond	0.77	MILES	3
RI0006015R-33	Unnamed Tribs to Ponagansett Reservoir	1.18	MILES	3
RI0006015R-36	Unnamed Tribs to Scituate Reservoir	7.66	MILES	3
RI0007019R-01	Unnamed Tribs to Seekonk River	0.82	MILES	3
RI0006018R-05	Unnamed Tribs to Simmons Reservoir	2.13	MILES	3
RI0002007R-12	Unnamed Tribs to Stillwater Pond	4.24	MILES	3
RI0005047R-12	Unnamed Tribs to Wakefield Pond	1.04	MILES	3
RI0007027R-22	Unnamed Tribs to Wesquage Pond	1.76	MILES	3
RI0006015R-35	Unnamed Tribs to Westconnaug Reservoir	2.47	MILES	3
RI0005047R-11	Unnamed Tribs to Wilbur Pond	1.34	MILES	3
RI0002007R-13	Unnamed Tribs to Woonasquatucket Reservoir	2.67	MILES	3
RI0005047R-14	Unnamed tributaries to Mowry Meadow Brook	1.97	MILES	3
RI0001002R-38	Unnamed tributaries to the confluence with Branch River	5.74	MILES	3
RI0005011R-08	Vaughn Brook	0.27	MILES	3
RI0007026R-02	Walker Creek & Trib	1.12	MILES	3
RI0007027R-09	Wannuchecomecut Brook & Tribs	3.16	MILES	3
RI0005011R-02	Warwick Brook & Tribs	2.80	MILES	3
RI0010043L-06	Wash Pond	19.24	ACRES	3
RI0005011R-05	West Meadow Brook & Tribs	5.58	MILES	3
RI0010043L-17	West Pond	11.69	ACRES	3
RI0003008R-03A	West River & Tribs	5.04	MILES	3

ASSESSMENT	Waterbody Name	Waterbody Size	Units	Category
UNIT/WBID# RI0001003R-06	West Sneech Brook & Tribs	2.07	MILES	3
RI0001003K-06	Westconnaug Reservoir	183.66	ACRES	3
RI0006013R-09	Whaley Brook & Tribs	1.91	MILES	3
RI0008040R-20	White Brook	0.58	MILES	3
		1.13	MILES	3
RI0008039R-27A	White Horn Brook			3
RI0008039R-27B	White Horn Brook & Tribs	4.69 38.30	MILES	
RI0005011L-04	Whitford Pond Wilbur Pond		ACRES	3
RI0005047L-10 RI0008039R-38	Wine Brook	22.80 1.00	ACRES MILES	3
				3
RI0001004L-03	Woonsocket Reservoir #2	2.25	ACRES	
RI0001004L-01	Woonsocket Reservoir #3	251.11	ACRES	3
RI0008039L-16	Yawgoo Mill Pond	16.43	ACRES	3
RI0010047L-01	Almy Pond	49.85	ACRES	4A
RI0008040L-01	Alton Pond	44.21	ACRES	4A
RI0008040L-04	Ashville Pond	25.68	ACRES	4A
RI0002007R-01	Assapumpset Brook & Tribs	5.90	MILES	4A
RI0007025R-06	Baker Creek	0.55	MILES	4A
RI0008039L-14	Barber Pond	28.16	ACRES	4A
RI0007021E-01A	Barrington River	0.95	SQUARE MILES	4A
RI0008040L-14	Boone Lake	45.64	ACRES	4A
RI0007020L-02	Brickyard Pond	84.06	ACRES	4A
RI0008040L-13	Browning Mill Pond (Arcadia Pond)	50.03	ACRES	4A
RI0010044R-03	Crooked Brook	2.06	MILES	4A
RI0007025R-04	Dark Entry Brook	2.13	MILES	4A
RI0008040L-16	Eisenhower Lake	55.31	ACRES	4A
RI0010043R-02	Factory Pond Stream & Tribs	1.13	MILES	4A
RI0007028R-02	Fry Brook & Tribs	7.19	MILES	4A
RI0007025L-01	Gorton Pond	58.30	ACRES	4A
RI0007025R-13	Gorton Pond Trib	0.37	MILES	4A
RI0007025R-11	Greenwood Creek	0.63	MILES	4A
RI0007028R-03A	Hunt River	5.42	MILES	4A
RI0007028R-03C	Hunt River	1.03	MILES	4A
RI0007028R-03B	Hunt River & Tribs	1.26	MILES	4A
RI0010045L-04	Indian Lake	264.66	ACRES	4A
RI0006016L-02	J.L. Curran Reservoir (Fiskeville Reservoir)	46.23	ACRES	4A
RI0007034L-01	Kickemuit Reservoir (Warren Reservoir)	42.24	ACRES	4A
RI0008039L-11	Larkin Pond	41.66	ACRES	4A
RI0008040L-10	Locustville Pond	82.30	ACRES	4A
RI0008039L-05	Meadowbrook Pond (Sandy Pond)	23.06	ACRES	4A
RI0007025R-14	Mill Brook	0.38	MILES	4A
RI0010045R-03A	Mitchell Brook	1.64	MILES	4A
RI0010044R-10	Mumford Brook	0.26	MILES	4A
RI0010043E-04B	Ninigret Pond	0.16	SQUARE MILES	4A
RI0007035L-03	North Easton Pond (Green End Pond)	113.23	ACRES	4A
RI0010044E-01A	Pettaquamscutt River	0.91	SQUARE MILES	4A
RI0010044E-01A	Pettaquamscutt River	0.00	SQUARE MILES	4A 4A
RI0006013L-04	Quidnick Reservoir	173.41	ACRES	4A 4A
RI0000013L-04	Rocky Brook & Tribs	3.99	MILES	4A 4A
1110010043R=04	NOUNY DIOUN & THUS	ა.უუ	IVIILES	4/1

RID007025R-16 Saddie Brook 3.04 MILES 4A	ASSESSMENT	Mataria aku Nara	Matarbady Cina	Lluita	Catagoni
RIDO10031E-01A Sakonnet River 0.28 SQUARE MILES 4A	UNIT/WBID#	Waterbody Name	Waterbody Size	Units	Category
RI00060171-09 Sand Pond (N. of Airport) 12.21 ACRES 4A	RI0007025R-16	Saddle Brook	3.04	MILES	4A
RI0007028R-06 Scrabbletown Brook 3.22 MILES 4A	RI0010031E-01A	Sakonnet River	0.28	SQUARE MILES	4A
RI0007025R-09 Southern Creek (Carpenter Brook) 1.43 MILES 4A	RI0006017L-09	Sand Pond (N. of Airport)	12.21	ACRES	4A
RIDODGO17L-07 Spectacle Pond 38.81 ACRES 4A	RI0007028R-06	Scrabbletown Brook	3.22	MILES	4A
RI00060171-07 Spectacle Pond 38.81 ACRES 4A ARI00070371-01 Stafford Pond 480.13 ACRES 4A ARI001004387-04 Teal Pond Stream 0.39 MILES 4A ARI001004387-04 Teal Pond Stream 0.39 MILES 4A ARI0010031E-03B The Cove, Island Park 0.17 SQUARE MILES 4A ARI00060141-02 Tiogue Lake 233.90 ACRES 4A ARI00060141-02 Tiogue Lake 233.90 ACRES 4A ARI00080391-08 Tucker Pond 92.97 ACRES 4A ARI0007025R-05 Tuscatucket Brook 1.33 MILES 4A ARI0007025R-05 Tuscatucket Brook 1.33 MILES 4A ARI00070241-02 Warwick Pond 84.72 ACRES 4A ARI00070241-02 Warwick Pond 84.72 ACRES 4A ARI00080391-02 Warkhaug Pond 567.92 ACRES 4A ARI00080391-02 Warkhaug Pond 145.71 ACRES 4A ARI00080401-06 Wincheck Pond 145.71 ACRES 4A ARI00080401-07 AVIONASQUALVER RIVER & Tribs 6.54 MILES 4A ARI00080391-15 Yawgoo Pond 143.35 ACRES 4A ARI00080391-15 Yawgoo Pond 160.75 ACRES 4A ARI00080391-15 Yawgoo Pond 160.75 ACRES 4A ARI00080401-07 Yawgoo Pond 142.74 ACRES 4C ACRES	RI0007025R-09	Southern Creek (Carpenter Brook)	1.43	MILES	4A
RIDO070371-01 Stafford Pond	RI0006017L-07	· · · · · · · · · · · · · · · · · · ·	38.81	ACRES	4A
RIDO110043R-04		•			
RIDO10031E-03B					
RI0006014L-02 Tiogue Lake 233.90 ACRES 4A					
RI0008039IL-08 Tucker Pond 92.97 ACRES 4A				·	
RIDO07025R-05 Tuscatucket Brook					
RI0006014L-04 Upper Dam Pond 20.49 ACRES 4A					
Marwick Pond 84,72 ACRES 4A					
RI0008039L-02 Watchaug Pond 567.92 ACRES 4A					
RI0008040L-06 Wincheck Pond 145.71 ACRES 4A					
RI0002007R-10A Woonasquatucket River & Tribs 6.54 MILES 4A RI0008040L-11 Wyoming Pond 34.05 ACRES 4A ACRES 4A RI0008039L-15 Yawgoo Pond 143.35 ACRES 4A RI00080340L-07 Yawgoog Pond 160.75 ACRES 4A RI0010045L-02 Asa Pond 23.85 ACRES 4C RI0005010L-01 Beach Pond 142.74 ACRES 4C RI0005010L-01 Beach Pond 43.79 ACRES 4C RI0005047L-03 Bowdish Reservoir 219.37 ACRES 4C RI0006040L-15 Breakheart Pond 43.79 ACRES 4C RI0006040L-15 Breakheart Pond 43.79 ACRES 4C RI0001002R-05C Clear River & Tribs 9.74 MILES 4C RI0001002R-05C Clear River & Tribs 9.74 MILES 4C RI0001002R-05C Clear River & River & P.74 MILES 4C RI0001002R-05C Clear River & River & P.74 ACRES 4C RI0001002L-03 Echo Lake (Pascoag Reservoir) 349.07 ACRES 4C RI000102L-03 Echo Lake (Pascoag Reservoir) 349.07 ACRES 4C RI0002007L-02 Georgiaville Pond 92.44 ACRES 4C RI0002007L-02 Georgiaville Pond 96.91 ACRES 4C RI0002007L-01 Hawkins Pond 94.52 ACRES 4C RI0001002L-11 Keech Pond 49.25 ACRES 4C RI000103L-10 Keech Pond 49.25 ACRES 4C RI000103L-12 Maple Root Pond 21.68 ACRES 4C RI00006013L-12 Maple Root Pond 21.68 ACRES 4C RI00006013L-12 Maple Root Pond 21.68 ACRES 4C RI0000308L-01 Mishnock Lake 47.03 ACRES 4C RI0000308L-01 Primrose Pond 129.03 ACRES 4C RI0000308L-01 Primrose Pond 129.03 ACRES 4C RI00000012L-05 Reynolds Pond 41.71 ACRES 4C RI00000012L-05 Reynolds Pond 41.71 ACRES 4C RI0001004B-02 Quicksand Pond 0.61 SQUARE MILES 4C RI0001004B-02 Quicksand Pond 0.61 SQUARE MILES 4C RI0001002L-05 Reynolds Pond 41.71 ACRES 4C RI0001002L-06 ACRES 4C RI0001002L-07 Siston Pond 69.07 ACRES 4C		-			
RI0008040L-11 Wyoming Pond 34.05 ACRES 4A					
RI0008039L-15 Yawgoo Pond					
RI0008040L-07 Yawgoog Pond 160.75 ACRES 4A					
RI0010045L-02		<u> </u>			
RI0005010L-01 Beach Pond 142.74 ACRES 4C RI0005047L-03 Bowdish Reservoir 219.37 ACRES 4C RI0005047L-03 Breakheart Pond 43.79 ACRES 4C RI00001006L-08 Carls Pond 6.90 ACRES 4C RI0001006L-08 Carls Pond 6.90 ACRES 4C RI0001002L-05C Clear River & Tribs 9.74 MILES 4C RI0001002L-03 Echo Lake 24.39 ACRES 4C RI0001002L-03 Echo Lake (Pascoag Reservoir) 349.07 ACRES 4C RI0007035L-01 Gardiner Pond 92.44 ACRES 4C RI0007035L-01 Gardiner Pond 94.44 ACRES 4C RI0002007L-02 Georgiaville Pond 96.91 ACRES 4C RI0002007L-01 Hawkins Pond 24.52 ACRES 4C RI0001002L-11 Keech Pond 49.25 ACRES 4C RI0001002L-11 Keech Pond 49.25 ACRES 4C RI0001003L-07 Lawton Valley Reservoir 81.40 ACRES 4C RI0001003L-07 Long Pond 39.38 ACRES 4C RI0006013L-12 Maple Root Pond 21.68 ACRES 4C RI0006013L-12 Maple Root Pond 21.68 ACRES 4C RI0006014L-01 Mishnock Lake 47.03 ACRES 4C RI0003008L-01 Olney Pond 129.03 ACRES 4C RI0000303PL-12 Revaluda River & Tribs 13.76 MILES 4C RI0000007L-11 Primrose Pond 10.38 ACRES 4C RI00000007L-11 Primrose Pond 10.38 ACRES 4C RI00000007L-05 Reynolds Pond 41.71 ACRES 4C RI00000007L-05 Reynolds Pond 41.71 ACRES 4C RI00000007L-05 Saint Mary's Pond 112.06 ACRES 4C RI00000007L-05 Saint Mary's Pond 112.06 ACRES 4C RI00000007L-03 Slack Reservoir 133.61 ACRES 4C RI00000007L-04 Spring Lake Herring Pond 94.80 ACRES 4C RI00000007L-04 Spring Lake (Herring Pond) 94.80 ACRES 4C RI00000002L-04 Spring Lake (Herring Pond) 94.80 ACRES 4C RI00001002L-08 Tarkiin Pond 22.92 ACRES 4C RI00001002L-08 Tarkiin Pond 22.92 ACRES 4C RI00001002L-08 Tarkiin Pond 22.92 ACRES 4		0 0			
RI0005047L-03 Bowdish Reservoir 219.37 ACRES 4C RI0008040L-15 Breakheart Pond 43.79 ACRES 4C RI0001002R-05C Clear River & Tribs 9.74 MILES 4C RI0001002L-07 Echo Lake 24.39 ACRES 4C RI0001002L-03 Echo Lake (Pascoag Reservoir) 349.07 ACRES 4C RI00010102L-03 Echo Lake (Pascoag Reservoir) 349.07 ACRES 4C RI0007035L-01 Flat River Reservoir (Johnson Pond) 647.14 ACRES 4C RI0002007L-02 Georgiaville Pond 92.44 ACRES 4C RI0002007L-01 Hawkins Pond 24.52 ACRES 4C RI0001002L-11 Keech Pond 49.25 ACRES 4C RI0001002L-11 Keech Pond 49.25 ACRES 4C RI0001003L-07 Long Pond 39.38 ACRES 4C RI000103L-07 Long Pond 39.38 ACRES 4C RI00006013L-12 Maple Root Pond 21.68 ACRES 4C RI0007035L-02 Nelson Paradise Pond 21.68 ACRES 4C RI0007035L-02 Nelson Paradise Pond 21.68 ACRES 4C RI00006014L-01 Mishnock Lake 47.03 ACRES 4C RI00006014L-01 Mishnock Lake 47.03 ACRES 4C RI00000309R-18E Pawcatuck River & Tribs 13.76 MILES 4C RI0003008-01 Olney Pond 129.03 ACRES 4C RI00008039R-18E Pawcatuck River & Tribs 13.76 MILES 4C RI00000071-10 Reynolds Pond 41.71 ACRES 4C RI0007035L-05 Saint Mary's Pond 112.06 ACRES 4C RI0007035L-10 Silver Spring Lake 18.75 ACRES 4C RI0001002L-07 Smith & Sayles Reservoir 133.61 ACRES 4C RI0001002L-07 Smith & Sayles Reservoir 133.61 ACRES 4C RI0001002L-04 Spring Lake (Herring Pond) 94.80 ACRES 4C RI0001002L-08 Tarkiin Pond 22.92 ACRES 4C RI0001002L-08 Tarkiin Pond 22.92					
RI0008040L-15 Breakheart Pond 43.79 ACRES 4C RI0001006L-08 Carls Pond 6.90 ACRES 4C RI0001002R-05C Clear River & Tribs 9.74 MILES 4C RI0001002L-07 Echo Lake 24.39 ACRES 4C RI0001002L-03 Echo Lake (Pascoag Reservoir) 349.07 ACRES 4C RI0006013L-01 Flat River Reservoir (Johnson Pond) 647.14 ACRES 4C RI0002007L-02 Gardiner Pond 92.44 ACRES 4C RI0002007L-02 Georgiaville Pond 96.91 ACRES 4C RI0001002L-11 Keech Pond 49.25 ACRES 4C RI0001002L-11 Keech Pond 49.25 ACRES 4C RI0001003L-07 Long Pond 39.38 ACRES 4C RI0001043L-07 Long Pond 21.68 ACRES 4C RI00006013L-12 Maple Root Pond 21.68 ACRES 4C RI00007035L-00 Nelson Paradise Pond 22.92 ACRES 4C RI00000001-11 Primrose Pond 19.03 ACRES 4C RI00007035L-02 Nelson Paradise Pond 10.38 ACRES 4C RI00000003PL-11 Primrose Pond 10.38 ACRES 4C RI00000007-11 Primrose Pond 10.38 ACRES 4C RI000000007-10 ReyPond 10.38 ACRES 4C RI00000001L-03 Siati Mary's Pond 112.06 ACRES 4C RI00007035L-05 Saint Mary's Pond 112.06 ACRES 4C RI00007035L-10 Sisson Pond 69.07 ACRES 4C RI00007035L-10 Sisson Pond 19.90 ACRES 4C RI00007035L-10 Sipson Pond 19.90 AC					
RI0001006L-08					
RI0001002R-05C Clear River & Tribs 9.74 MILES 4C RI0007020L-07 Echo Lake 24.39 ACRES 4C RI0001002L-03 Echo Lake (Pascoag Reservoir) 349.07 ACRES 4C RI0006013L-01 Flat River Reservoir (Johnson 647.14 ACRES 4C RI0007035L-01 Gardiner Pond 92.44 ACRES 4C RI0002007L-02 Georgiaville Pond 96.91 ACRES 4C RI0002007L-01 Hawkins Pond 24.52 ACRES 4C RI0001002L-11 Keech Pond 49.25 ACRES 4C RI0007035L-06 Lawton Valley Reservoir 81.40 ACRES 4C RI0010043L-07 Long Pond 39.38 ACRES 4C RI0006013L-12 Maple Root Pond 21.68 ACRES 4C RI0007035L-02 Nelson Paradise Pond 28.94 ACRES 4C RI0007035L-02 Nelson Paradise Pond 129.03 ACRES 4C RI0003008L-01 Olney Pond 129.03 ACRES 4C RI00030081-11 Primrose Pond 10.38 ACRES 4C RI0002007L-11 Primrose Pond 10.38 ACRES 4C RI00010048E-02 Quicksand Pond 0.61 SQUARE MILES 4C RI00010048E-02 Quicksand Pond 112.06 ACRES 4C RI0001004L-03 Slack Reservoir 133.61 ACRES 4C RI0001002L-04 Spring Lake 18.75 ACRES 4C RI0001002L-04 Spring Lake 17.2.74 ACRES 4C RI0001002L-08 Tarkin Pond 22.92 ACRES 4C RI0001002L-08 Tarkin Pond 42.92 ACRES 4C RI0001002L-08 Tarkin Pond 42.92 ACRES 4C RI0001002L-08 Tarkin Pond 42.92 ACRES 4C RI0001002L-08 ACRES 4C RI0001002L-08 ACRES 4C RI0001002L-08 ACRES 4C RI0001002L-09					
RI0007020L-07					
RI0001002L-03					
Flat River Reservoir (Johnson Pond) Pond					
Pond					
RI0002007L-02 Georgiaville Pond 96.91 ACRES 4C	R10006013L-01	`	647.14	ACRES	4C
RI0002007L-01	RI0007035L-01	Gardiner Pond	92.44	ACRES	4C
RI0002007L-01	RI0002007L-02	Georgiaville Pond	96.91	ACRES	4C
RI0007035L-06 Lawton Valley Reservoir 81.40 ACRES 4C	RI0002007L-01	-	24.52	ACRES	4C
RI0007035L-06 Lawton Valley Reservoir 81.40 ACRES 4C	RI0001002L-11	Keech Pond	49.25	ACRES	4C
RI0006013L-12 Maple Root Pond 21.68 ACRES 4C	RI0007035L-06				
RI0006014L-01 Mishnock Lake 47.03 ACRES 4C RI0007035L-02 Nelson Paradise Pond 28.94 ACRES 4C RI0003008L-01 Olney Pond 129.03 ACRES 4C RI0008039R-18E Pawcatuck River & Tribs 13.76 MILES 4C RI0002007L-11 Primrose Pond 10.38 ACRES 4C RI0010048E-02 Quicksand Pond 0.61 SQUARE MILES 4C RI0006012L-05 Reynolds Pond 41.71 ACRES 4C RI0007035L-05 Saint Mary's Pond 112.06 ACRES 4C RI0010044L-02 Silver Spring Lake 18.75 ACRES 4C RI0007035L-10 Sisson Pond 69.07 ACRES 4C RI0002007L-03 Slack Reservoir 133.61 ACRES 4C RI0001002L-07 Smith & Sayles Reservoir 172.74 ACRES 4C RI0006012L-02 Tarbox Pond 19.90 ACRES 4C RI0001002L-08 Tarkiln Pond 22.92 </td <td>RI0010043L-07</td> <td>Long Pond</td> <td>39.38</td> <td>ACRES</td> <td>4C</td>	RI0010043L-07	Long Pond	39.38	ACRES	4C
RI0007035L-02 Nelson Paradise Pond 28.94 ACRES 4C RI0003008L-01 Olney Pond 129.03 ACRES 4C RI0008039R-18E Pawcatuck River & Tribs 13.76 MILES 4C RI0002007L-11 Primrose Pond 10.38 ACRES 4C RI0010048E-02 Quicksand Pond 0.61 SQUARE MILES 4C RI0006012L-05 Reynolds Pond 41.71 ACRES 4C RI0007035L-05 Saint Mary's Pond 112.06 ACRES 4C RI00010044L-02 Silver Spring Lake 18.75 ACRES 4C RI0007035L-10 Sisson Pond 69.07 ACRES 4C RI0002007L-03 Slack Reservoir 133.61 ACRES 4C RI0001002L-07 Smith & Sayles Reservoir 172.74 ACRES 4C RI0001002L-04 Spring Lake (Herring Pond) 94.80 ACRES 4C RI0001002L-08 Tarbox Pond 19.90 ACRES 4C	RI0006013L-12	Maple Root Pond	21.68	ACRES	4C
RI0003008L-01 Olney Pond 129.03 ACRES 4C RI0008039R-18E Pawcatuck River & Tribs 13.76 MILES 4C RI0002007L-11 Primrose Pond 10.38 ACRES 4C RI0010048E-02 Quicksand Pond 0.61 SQUARE MILES 4C RI0006012L-05 Reynolds Pond 41.71 ACRES 4C RI0007035L-05 Saint Mary's Pond 112.06 ACRES 4C RI0010044L-02 Silver Spring Lake 18.75 ACRES 4C RI0007035L-10 Sisson Pond 69.07 ACRES 4C RI0002007L-03 Slack Reservoir 133.61 ACRES 4C RI0001002L-07 Smith & Sayles Reservoir 172.74 ACRES 4C RI0001002L-04 Spring Lake (Herring Pond) 94.80 ACRES 4C RI0006012L-02 Tarbox Pond 19.90 ACRES 4C RI0001002L-08 Tarkiln Pond 22.92 ACRES 4C	RI0006014L-01	Mishnock Lake	47.03	ACRES	4C
RI0008039R-18E Pawcatuck River & Tribs 13.76 MILES 4C RI0002007L-11 Primrose Pond 10.38 ACRES 4C RI0010048E-02 Quicksand Pond 0.61 SQUARE MILES 4C RI0006012L-05 Reynolds Pond 41.71 ACRES 4C RI0007035L-05 Saint Mary's Pond 112.06 ACRES 4C RI0010044L-02 Silver Spring Lake 18.75 ACRES 4C RI0007035L-10 Sisson Pond 69.07 ACRES 4C RI0002007L-03 Slack Reservoir 133.61 ACRES 4C RI0001002L-07 Smith & Sayles Reservoir 172.74 ACRES 4C RI0001002L-04 Spring Lake (Herring Pond) 94.80 ACRES 4C RI0006012L-02 Tarbox Pond 19.90 ACRES 4C RI0001002L-08 Tarkiln Pond 22.92 ACRES 4C	RI0007035L-02	Nelson Paradise Pond	28.94	ACRES	4C
RI0002007L-11 Primrose Pond 10.38 ACRES 4C RI0010048E-02 Quicksand Pond 0.61 SQUARE MILES 4C RI0006012L-05 Reynolds Pond 41.71 ACRES 4C RI0007035L-05 Saint Mary's Pond 112.06 ACRES 4C RI0010044L-02 Silver Spring Lake 18.75 ACRES 4C RI0007035L-10 Sisson Pond 69.07 ACRES 4C RI0002007L-03 Slack Reservoir 133.61 ACRES 4C RI0001002L-07 Smith & Sayles Reservoir 172.74 ACRES 4C RI0001002L-04 Spring Lake (Herring Pond) 94.80 ACRES 4C RI0006012L-02 Tarbox Pond 19.90 ACRES 4C RI0001002L-08 Tarkiln Pond 22.92 ACRES 4C	RI0003008L-01	Olney Pond	129.03	ACRES	4C
RI0010048E-02 Quicksand Pond 0.61 SQUARE MILES 4C RI0006012L-05 Reynolds Pond 41.71 ACRES 4C RI0007035L-05 Saint Mary's Pond 112.06 ACRES 4C RI0010044L-02 Silver Spring Lake 18.75 ACRES 4C RI0007035L-10 Sisson Pond 69.07 ACRES 4C RI0002007L-03 Slack Reservoir 133.61 ACRES 4C RI0001002L-07 Smith & Sayles Reservoir 172.74 ACRES 4C RI0001002L-04 Spring Lake (Herring Pond) 94.80 ACRES 4C RI0006012L-02 Tarbox Pond 19.90 ACRES 4C RI0001002L-08 Tarkiln Pond 22.92 ACRES 4C	RI0008039R-18E	Pawcatuck River & Tribs	13.76	MILES	4C
RI0006012L-05 Reynolds Pond 41.71 ACRES 4C RI0007035L-05 Saint Mary's Pond 112.06 ACRES 4C RI0010044L-02 Silver Spring Lake 18.75 ACRES 4C RI0007035L-10 Sisson Pond 69.07 ACRES 4C RI0002007L-03 Slack Reservoir 133.61 ACRES 4C RI0001002L-07 Smith & Sayles Reservoir 172.74 ACRES 4C RI0001002L-04 Spring Lake (Herring Pond) 94.80 ACRES 4C RI0006012L-02 Tarbox Pond 19.90 ACRES 4C RI0001002L-08 Tarkiln Pond 22.92 ACRES 4C	RI0002007L-11	Primrose Pond	10.38	ACRES	4C
RI0007035L-05 Saint Mary's Pond 112.06 ACRES 4C RI0010044L-02 Silver Spring Lake 18.75 ACRES 4C RI0007035L-10 Sisson Pond 69.07 ACRES 4C RI0002007L-03 Slack Reservoir 133.61 ACRES 4C RI0001002L-07 Smith & Sayles Reservoir 172.74 ACRES 4C RI0001002L-04 Spring Lake (Herring Pond) 94.80 ACRES 4C RI0006012L-02 Tarbox Pond 19.90 ACRES 4C RI0001002L-08 Tarkiln Pond 22.92 ACRES 4C	RI0010048E-02	Quicksand Pond	0.61	SQUARE MILES	4C
RI0010044L-02 Silver Spring Lake 18.75 ACRES 4C RI0007035L-10 Sisson Pond 69.07 ACRES 4C RI0002007L-03 Slack Reservoir 133.61 ACRES 4C RI0001002L-07 Smith & Sayles Reservoir 172.74 ACRES 4C RI0001002L-04 Spring Lake (Herring Pond) 94.80 ACRES 4C RI0006012L-02 Tarbox Pond 19.90 ACRES 4C RI0001002L-08 Tarkiln Pond 22.92 ACRES 4C	RI0006012L-05	Reynolds Pond	41.71	ACRES	4C
RI0007035L-10 Sisson Pond 69.07 ACRES 4C RI0002007L-03 Slack Reservoir 133.61 ACRES 4C RI0001002L-07 Smith & Sayles Reservoir 172.74 ACRES 4C RI0001002L-04 Spring Lake (Herring Pond) 94.80 ACRES 4C RI0006012L-02 Tarbox Pond 19.90 ACRES 4C RI0001002L-08 Tarkiln Pond 22.92 ACRES 4C	RI0007035L-05	Saint Mary's Pond	112.06	ACRES	4C
RI0007035L-10 Sisson Pond 69.07 ACRES 4C RI0002007L-03 Slack Reservoir 133.61 ACRES 4C RI0001002L-07 Smith & Sayles Reservoir 172.74 ACRES 4C RI0001002L-04 Spring Lake (Herring Pond) 94.80 ACRES 4C RI0006012L-02 Tarbox Pond 19.90 ACRES 4C RI0001002L-08 Tarkiln Pond 22.92 ACRES 4C	RI0010044L-02	•			4C
RI0002007L-03 Slack Reservoir 133.61 ACRES 4C RI0001002L-07 Smith & Sayles Reservoir 172.74 ACRES 4C RI0001002L-04 Spring Lake (Herring Pond) 94.80 ACRES 4C RI0006012L-02 Tarbox Pond 19.90 ACRES 4C RI0001002L-08 Tarkiln Pond 22.92 ACRES 4C	RI0007035L-10		69.07		4C
RI0001002L-07 Smith & Sayles Reservoir 172.74 ACRES 4C RI0001002L-04 Spring Lake (Herring Pond) 94.80 ACRES 4C RI0006012L-02 Tarbox Pond 19.90 ACRES 4C RI0001002L-08 Tarkiln Pond 22.92 ACRES 4C	RI0002007L-03				4C
RI0001002L-04 Spring Lake (Herring Pond) 94.80 ACRES 4C RI0006012L-02 Tarbox Pond 19.90 ACRES 4C RI0001002L-08 Tarkiln Pond 22.92 ACRES 4C	RI0001002L-07	Smith & Sayles Reservoir			4C
RI0006012L-02 Tarbox Pond 19.90 ACRES 4C RI0001002L-08 Tarkiln Pond 22.92 ACRES 4C	RI0001002L-04	·	94.80		4C
RI0001002L-08 Tarkiln Pond 22.92 ACRES 4C	RI0006012L-02				
	RI0001002L-08				
	RI0010043E-08				4C

ASSESSMENT				_
UNIT/WBID#	Waterbody Name	Waterbody Size	Units	Category
RI0005047L-01	Wakefield Pond	75.07	ACRES	4C
RI0008039L-07	Worden Pond	1051.18	ACRES	4C
RI0001006R-01A	Abbott Run Brook North & Tribs	1.95	MILES	5
RI0001006R-01B	Abbott Run Brook South & Tribs	1.66	MILES	5
RI0007027E-01A	Allen's Harbor	0.09	SQUARE MILES	5
RI0007025E-01	Apponaug Cove	0.32	SQUARE MILES	5
RI0001006R-04	Ash Swamp Brook & Tribs	3.06	MILES	5
RI0008039R-02A	Ashaway River & Tribs	1.77	MILES	5
RI0007035R-01	Bailey's Brook & Tribs	4.75	MILES	5
RI0008040R-18	Baker Brook	1.36	MILES	5
RI0003008L-02	Barney Pond	23.84	ACRES	5
RI0007027L-02	Belleville Ponds	130.27	ACRES	5
RI0007027E-02A	Bissel Cove	0.11	SQUARE MILES	5
RI0006018L-06	Blackamore Pond	20.44	ACRES	5
RI0001003R-01A	Blackstone River	14.29	MILES	5
RI0001003R-01B	Blackstone River	1.64	MILES	5
RI0001002R-01B	Branch River & Tribs	4.06	MILES	5
RI0007025E-02	Brushneck Cove	0.12	SQUARE MILES	5
RI0008040R-03B	Brushy Brook & Tribs	2.66	MILES	5
RI0007024R-01	Buckeye Brook & Tribs	3.69	MILES	5
RI0007025E-03	Buttonwoods Cove	0.08	SQUARE MILES	5
RI0007023E 03	Canob Brook	0.29	MILES	5
RI0008040R-04A	Canonchet Brook & Tribs	5.31	MILES	5
RI0008040R-04B	Canonchet Brook & Tribs	4.54	MILES	5
RI0006040R-04B	Cedar Swamp Brook & Tribs	3.47	MILES	5
RI0008039L-01	Chapman Pond	172.77	ACRES	5
RI0008039E-01	Chickasheen Brook	1.59	MILES	5
RI0008039R-05A	Chipuxet River & Tribs	8.16	MILES	5
RI0008039R-00B	Clear River	0.89	MILES	5
RI0001002R-05D	Coney Brook & Tribs	3.91	MILES	5
RI0008040K-05	· ·	2.44	ACRES	5
RI0008040L-12	Deep Pond (Exeter)		SQUARE MILES	5
	East Passage	0.03	SQUARE MILES	
RI0007029E-01O	East Passage	1.57		5
RI0001006R-03	East Sneech Brook	2.66	MILES	5
RI0006017L-08	Fenner Pond	19.47	ACRES	5
RI0007028R-01	Frenchtown Brook & Tribs	8.55	MILES	5
RI0010046E-01C	Great Salt Pond, Trim's Pond and Harbor Pond	0.11	SQUARE MILES	5
RI0010043E-02	Greenhill Pond	0.66	SQUARE MILES	5
RI0070043E-02	Greenwich Bay	3.04	SQUARE MILES	5
RI0007025E-04A	Greenwich Bay	0.46	SQUARE MILES	5
RI0007025E-05A	Greenwich Cove	0.30	SQUARE MILES	5
RI0007025E-05A	Greenwich Cove	0.30	SQUARE MILES	5
RI0007025E-03B	Hardig Brook & Tribs	5.48	MILES	5
		84.16	ACRES	
RI0008039L-13 RI0010045R-02	Hundred Acre Pond Indian Run Brook & Tribs	4.94	MILES	5 5
		1.43		5 5
RI0007036R-01	Jamestown Brook		MILES	
RI0005047R-02	Keach Brook & Tribs	5.23	MILES	5
RI0007033E-01A	Kickemuit River	0.70	SQUARE MILES	5
RI0007033E-01B	Kickemuit River	0.07	SQUARE MILES	5
RI0007033E-01C	Kickemuit River	0.09	SQUARE MILES	5
RI0005047L-04	Lake Washington	40.89	ACRES	5
RI0002007R-05	Latham Brook & Tribs	3.97	MILES	5

ACCECCMENT				
ASSESSMENT	Waterbody Name	Waterbody Size	Units	Category
UNIT/WBID#	Lourton Brook	0.38	MILES	
RI0007035R-04 RI0010047L-02	Lawton Brook Lily Pond	29.13	ACRES	5 5
RI0010047L-02 RI0008038E-02A	Little Narragansett Bay	0.79	SQUARE MILES	5
RI0008038E-02B	Little Narragansett Bay	0.79	SQUARE MILES	5
RI0000030E-02B	Lockwood Brook & Tribs	2.13	MILES	5
RI0007024R-03	Long Brook & Tribs	4.94	MILES	5
RI0001006K-02	Lower Sprague Reservoir	25.12	ACRES	5
RI0002007L-06 RI0007035R-02A	Maidford River	3.21	MILES	5
RI0007035R-02A RI0007035R-02B	Maidford River	1.09	MILES	5
RI0007035K-02B		76.75	ACRES	5
RI0000017L-00	Mashapaug Pond Maskerchugg River	4.00	MILES	5
	Meadow Brook & Tribs		MILES	5 5
RI0008039R-13	Melville Ponds	9.96 13.59	ACRES	5 5
RI0007029L-01			MILES	
RI0001003R-03	Mill River	0.92	MILES	5
RI0010045R-03B	Mitchell Brook	0.68		5
RI0003008R-01C	Moshassuck River & Tribs	4.53	MILES	5 5
RI0006015R-16	Moswansicut Stream	0.09	MILES SQUARE MILES	
RI0007032E-01A	Mt. Hope Bay	4.28	· ·	5
RI0007032E-01B	Mt. Hope Bay	2.01	SQUARE MILES	5
RI0007032E-01C	Mt. Hope Bay	3.05	SQUARE MILES	5
RI0007032E-01D	Mt. Hope Bay	0.48	SQUARE MILES	5
RI0008039R-39	Mud Brook	0.69	MILES	5
RI0007030E-01A	Newport Harbor/Coddington Cove	0.75	SQUARE MILES	5
RI0007030E-01D	Newport Harbor/Coddington Cove	0.15	SQUARE MILES	5
RI0002007R-11	Nine Foot Brook & Tribs	4.77	MILES	5
RI0007024E-02	Old Mill Creek	0.03	SQUARE MILES	5
RI0004009L-03	Omega Pond	33.17	ACRES	5
RI0007022E-01A	Palmer River	0.73	SQUARE MILES	5
RI0007035R-03	Paradise Brook	2.52	MILES	5
RI0007024R-02	Parsonage (Knowles) Brook	0.74	MILES	5
RI0008039R-18B	Pawcatuck River & Tribs	2.16	MILES	5
RI0008039R-18C	Pawcatuck River & Tribs	14.23	MILES	5
RI0008039R-18D	Pawcatuck River & Tribs	5.53	MILES	5
RI0006017R-03	Pawtuxet River Main Stem	11.02	MILES	5
RI0006016R-06A	Pawtuxet River North Branch	0.49	MILES	5
RI0006016R-06B	Pawtuxet River North Branch	3.73	MILES	5
RI0006014R-04B	Pawtuxet River South Branch	4.59	MILES	5
RI0001003R-04	Peters River	0.78	MILES	5
RI0007028R-07	Pierce Brook	1.69	MILES	5
RI0006018R-03B	Pocasset River & Tribs	4.46	MILES	5
RI0010043E-06B	Point Judith Pond	0.08	SQUARE MILES	5
RI0010043E-06C	Point Judith Pond	0.29	SQUARE MILES	5
RI0010043E-06D	Point Judith Pond	0.01	SQUARE MILES	5
RI0010043E-06K	Point Judith Pond	0.02	SQUARE MILES	5
RI0007029E-03	Potter Cove	0.15	SQUARE MILES	5
RI0007020L-06	Prince's Pond (Tiffany Pond)	8.08	ACRES	5
RI0006018L-05	Print Works Pond	26.26	ACRES	5
RI0007020E-01A	Providence River	4.73	SQUARE MILES	5
RI0007020E-01B	Providence River	3.61	SQUARE MILES	5
RI0006017L-05	Roger Williams Park Ponds	113.95	ACRES	5
RI0010048L-02	Round Pond (Little Compton)	34.25	ACRES	5
RI0007021R-01	Runnins River & Tribs	5.18	MILES	5
RI0007028R-05	Sandhill Brook & Tribs	5.15	MILES	5

ASSESSMENT UNIT/WBID#	Waterbody Name	Waterbody Size	Units	Category
RI0010046L-01	Sands Pond	12.73	ACRES	5
RI0007024L-01	Sandy Pond (S. of Airport) (Little Pond)	28.34	ACRES	5
RI0010045L-01	Saugatucket Pond	40.68	ACRES	5
RI0010045R-05C	Saugatucket River	0.24	MILES	5
RI0010045R-05B	Saugatucket River & Tribs	4.01	MILES	5
RI0001003L-01	Scott Pond	42.13	ACRES	5
RI0007019E-01	Seekonk River	1.01	SQUARE MILES	5
RI0007026R-01	Silver Creek	1.73	MILES	5
RI0006018R-04	Simmons Brook & Tribs	2.79	MILES	5
RI0006018L-03	Simmons Reservoir	108.97	ACRES	5
RI0004009L-02	Slater Park Pond	21.36	ACRES	5
RI0001002L-09	Slatersville Reservoir	218.87	ACRES	5
RI0001002R-13B	Tarkiln Brook & Tribs	0.76	MILES	5
RI0004009R-01A	Ten Mile River & Tribs	3.09	MILES	5
RI0004009R-01B	Ten Mile River & Tribs	3.15	MILES	5
RI0006017R-04	Three Pond Brook	2.04	MILES	5
RI0006017L-02	Three Ponds	21.42	ACRES	5
RI0008038E-01A	Tidal Pawcatuck River	0.32	SQUARE MILES	5
RI0008038E-01B	Tidal Pawcatuck River	0.69	SQUARE MILES	5
RI0008039R-24	Tomaquag Brook & Tribs	9.35	MILES	5
RI0004009L-01A	Turner Reservoir	129.69	ACRES	5
RI0004009L-01B	Turner Reservoir	85.10	ACRES	5
RI0002007R-15	Unnamed Tribs to Slack Reservoir	1.21	MILES	5
RI0007034R-01	Upper Kickemuit River	1.15	MILES	5
RI0007024E-01	Upper Narragansett Bay	14.93	SQUARE MILES	5
RI0001003L-02	Valley Falls Pond	37.97	ACRES	5
RI0007024R-04	Warner Brook	0.94	MILES	5
RI0007025E-06A	Warwick Cove	0.20	SQUARE MILES	5
RI0007025E-06B	Warwick Cove	0.03	SQUARE MILES	5
RI0007027E-03J	West Passage	6.05	SQUARE MILES	5
RI0003008R-03B	West River & Tribs	9.04	MILES	5
RI0003008R-03C	West River & Tribs	3.39	MILES	5
RI0008039L-26	White Brook Pond	6.40	ACRES	5
RI0007027E-04B	Wickford Harbor	0.34	SQUARE MILES	5
RI0008040R-16D	Wood River & Tribs	3.89	MILES	5
RI0002007R-10D	Woonasquatucket River	3.48	MILES	5
RI0002007R-10B	Woonasquatucket River & Tribs	4.60	MILES	5
RI0002007R-10C	Woonasquatucket River & Tribs	4.94	MILES	5

2008 Category 1 Waters

Waters Fully Supporting All their Designated Uses

Coastal Waters

Gilbert Stuart Stream RI0010044R-01 Waterbody Size: 0.212 M Classification: A

Gilbert Stuart Stream. North Kingstown

Use Description Use Attainment Status

Fish and Wildlife habitat

Fully Supporting

Fish Consumption

Fully Supporting

Primary Contact Recreation

Fully Supporting

Secondary Contact Recreation

Fully Supporting

Great Salt Pond RI0010046E-01B Waterbody Size: 0.57 S Classification: SA{b}

Great Salt Pond south of a line from the northern most extremity of Cormorant Point to the northern most landward dock located at the Block Island Club, excluding the waters described in waterbody ID#s RI0010046E-01C and RI0010046E-01D. New Shoreham

Use Description	Use Attainment Status
Fish and Wildlife habitat	Fully Supporting
Fish Consumption	Fully Supporting
Primary Contact Recreation	Fully Supporting
Secondary Contact Recreation	Fully Supporting
Shellfish Consumption	Fully Supporting

Great Salt Pond RI0010046E-01D Waterbody Size: 0.012 S Classification: SA{b}

Great Salt Pond waters south of a line from the end of Payne's dock to the end of Block Island Marina dock. New Shoreham

Use Description	Use Attainment Status
Fish and Wildlife habitat	Fully Supporting
Fish Consumption	Fully Supporting
Primary Contact Recreation	Fully Supporting
Secondary Contact Recreation	Fully Supporting
Shellfish Consumption	Fully Supporting

Nanaquaket Pond RI0010031E-02B Waterbody Size: 0.313 S Classification: SA

Nanaquaket Pond south and east of the Nanaquaket Bridge, excluding the waters noted immediately below. Tiverton

Use Attainment Status
Fully Supporting

Final April 1, 2008 Page 1 of 5

Bristol Harbor

RI0007026E-01A

Waterbody Size: 0.852 S

Classification: SA

Bristol Harbor waters north of a line extending from Popasquash Point to the northernmost extremity of Hog Island and west of a line from the northernmost extremity of Hog Island to the northernmost indentation of the harbor and south of a line from Rockwell's Dock on Popasquash Neck to the Premier Thread Company water tower on the east shore of Bristol Harbor. Bristol

Use Description	Use Attainment Status
Fish and Wildlife habitat	Fully Supporting
Fish Consumption	Fully Supporting
Primary Contact Recreation	Fully Supporting
Secondary Contact Recreation	Fully Supporting
Shellfish Consumption	Fully Supporting

Bristol Harbor

RI0007026E-01C

Waterbody Size: 0.821 S

Classification: SB

Bristol Harbor waters east of a line extending from the northernmost indentation of Bristol Harbor to the northeast extremity of Hog Island and west of a line extending from McKee's Warf on Bristol Neck to the Coast Guard dock and north of a line extending from the northeast extremity of Hog Island to McKee's Wharf on Bristol Neck. Bristol

Use Description	Use Attainment Status
Fish and Wildlife habitat	Fully Supporting
Fish Consumption	Fully Supporting
Primary Contact Recreation	Fully Supporting
Secondary Contact Recreation	Fully Supporting
Shellfish Controlled Relay and	Fully Supporting

Bristol Harbor

RI0007026E-01D

Waterbody Size: 0.173 S

Classification: SB1

Bristol harbor waters east of a line extending from McKee's Wharf north to the Coast Guard dock. Bristol

Use Description	Use Attainment Status
Fish and Wildlife habitat	Fully Supporting
Fish Consumption	Fully Supporting
Primary Contact Recreation	Fully Supporting
Secondary Contact Recreation	Fully Supporting

East Passage

RI0007029E-01A

Waterbody Size: 20.97 S

Classification: SA

East Passage waters south of a line extending from the southernmost tip of Gull Point, Prudence Island, to the southernmost tip of Popasquash Point, Bristol, to the northern tip of Hog Island, to McKee's Wharf on Bristol Neck; west of a line across the mouth of Mt Hope Bay; south of a line from the southern point Prudence Island to the northernmost point on Jamestown; north of a line from the southernmost point of Beavertail on Jamestown to the southernmost tip of Brenton Point, Newport; exclusive of the East Passage, Coasters Harbor and Coddington Cove waters described below. Portsmouth, Bristol, Middletown, Newport, Jamestown.

Use Description	Use Attainment Status
Fish and Wildlife habitat	Fully Supporting
Fish Consumption	Fully Supporting
Primary Contact Recreation	Fully Supporting
Secondary Contact Recreation	Fully Supporting
Shellfish Consumption	Fully Supporting

Final April 1, 2008 Page 2 of 5

East Passage

RI0007029E-01B

Waterbody Size: 4.156 S

Classification: SA

East Passage waters east of a line from range marker painted on the shoreline approximately 500 feet west of the monument flagpole located in Fort Adams State Park to the Rose Island light, east of a line from the Rose Island light to Navy buoy W or "D" located at the southeast side of Gould Island, east of a line from Navy buoy W or "D" off Gould Island to buoy GR C at Fiske Rock, south of a line from buoy GR C at Fiske Rock to the eastern (landward) end of the former dock site located approximately 800 feet north of Greene Lane, Middletown, and west of the Newport Harbor/ Coddington Cove SB and SB1 waters described in waterbody ID's RI0007030E-01A, RI0007030E-01B, RI0007030E-01C, and RI0007030E-01D. Newport, Middletown

Use Description	Use Attainment Status

Fish and Wildlife habitat	Fully Supporting
Fish Consumption	Fully Supporting
Primary Contact Recreation	Fully Supporting
Secondary Contact Recreation	Fully Supporting
Shellfish Consumption	Fully Supporting

Mackerel Cove

RI0007029E-02

Waterbody Size: 0.384 S

Classification: SA

Mackerel Cove. Jamestown

Use Description Use Attainment Status

Fish and Wildlife habitat	Fully Supporting
Fish Consumption	Fully Supporting
Primary Contact Recreation	Fully Supporting
Secondary Contact Recreation	Fully Supporting
Shellfish Consumption	Fully Supporting

Palmer River

RI0007022E-01B

Waterbody Size: 0.043 S

Classification: SB1

Palmer River from the East Bay Bike Path trestle in Warren, south approximately 2500 feet to the confluence with the Barrington River. Warren, Barrington

Use Description Use Attainment Status

Fish and Wildlife habitat	Fully Supporting
Fish Consumption	Fully Supporting
Primary Contact Recreation	Fully Supporting
Secondary Contact Recreation	Fully Supporting

Warren River

RI0007023E-01A

Waterbody Size: 0.093 S

Classification: SB1

Warren River from the confluence with the Barrington and Palmer Rivers, approximately 2500 feet south of the East Bay Bike Path trestles, south to a line between the concrete jetty at the north end of the Warren Town Beach through Nun Buoy 18 and its extension to the Barrington Shore. Barrington, Warren

Use Description	Use Attainment Status
Fish and Wildlife habitat	Fully Supporting
Fish Consumption	Fully Supporting
Primary Contact Recreation	Fully Supporting
Secondary Contact Recreation	Fully Supporting

Final April 1, 2008 Page 3 of 5

Warren River

RI0007023E-01B

Waterbody Size: 0.024 S

Classification: SB

Warren River waters south of a line from the concrete jetty at the north end of th Warren Town Beach through Nun Bouy 18 and its extension to the Barrington shore and north of a line from Adams Point in Barrington to Jacobs Point in Warren, Barrington

Use Description	Use Attainment Status
Fish and Wildlife habitat	Fully Supporting
Fish Consumption	Fully Supporting
Primary Contact Recreation	Fully Supporting
Secondary Contact Recreation	Fully Supporting
Shellfish Controlled Relay and Depuration	Fully Supporting

West Passage

RI0007027E-03A

Waterbody Size: 30.89 S

Classification: SA

West Passage waters south of a line extending from the shore in the vicinity of High Bank Ave, North Kingstown, running due east through buoy N'6" and terminating at the shoreline of Prudence Island; west of a line form the southernmost point on Prudence Island to the northernmost point on Jamestown, and north of a line from Cormorant Point at the mouth of Pettaquamscutt River, Narragansett to Beavertail, Jamestown, excluding all the West Passage waters, Allen's Harbor and Wickford Harbor waters described below. North Kingstown, Portsmouth, Jamestown, Narragansett.

Use Description	Use Attainment Status	
Fish and Wildlife habitat	Fully Supporting	
Fish Consumption	Fully Supporting	
Primary Contact Recreation	Fully Supporting	
Secondary Contact Recreation	Fully Supporting	
Shellfish Consumption	Fully Supporting	

West Passage

RI0007027E-03H

Waterbody Size: 0.030 S

Classification: SB

West Passage waters within a 700 foot radius of the extension of South Ferry Road at the URI Bay Campus, including the EPA dock located north of South Ferry Road and the GSO dock located south of South. Narragansett

Use Description	Use Attainment Status
Fish and Wildlife habitat	Fully Supporting
Fish Consumption	Fully Supporting
Primary Contact Recreation	Fully Supporting
Secondary Contact Recreation	Fully Supporting
Shellfish Controlled Relay and Depuration	Fully Supporting

West Passage

RI0007027E-03I

Waterbody Size: 0.205 S

Classification: SA{b}

West Passage waters off Jamestown in the vicinity of West Ferry/Dutch Island Harbor, from a point on the shore of the western coast of Jamestown which is due east of the Dutch Island pier, to the Fort Getty Pier on Beaverhead Point, to a point at the southern terminus of Maple Avenue. Jamestown

Use Description	Use Attainment Status	
Fish and Wildlife habitat	Fully Supporting	
Fish Consumption	Fully Supporting	
Primary Contact Recreation	Fully Supporting	
Secondary Contact Recreation	Fully Supporting	
Shellfish Consumption	Fully Supporting	

Final April 1, 2008 Page 4 of 5

Pawtuxet River Basin

Oak Swamp Reservoir RI0006018L-01 Waterbody Size: 109.4 A Classification: B

Oak Swamp Reservoir. Johnston

Use Description Use Attainment Status

Fish and Wildlife habitat Fully Supporting
Fish Consumption Fully Supporting
Primary Contact Recreation Fully Supporting
Secondary Contact Recreation Fully Supporting

Final April 1, 2008 Page 5 of 5

2008 Category 2 Waters

Waters Meeting Some of their Designated Uses (Fully Supporting) and Insufficient or no Data to Evaluate other Designated Uses (Not Assessed)

Blackstone River Basin				
Wallum Lake	RI0001001L-01	Waterbody Size:	173 A	Classification: AA
Wallum Lake. Burrillville				
Use Description	U s	se Attainment Status		
Fish and Wildlife habitat	F	ully Supporting		
Fish Consumption	N	ot Assessed		
Primary Contact Recreation	F	ully Supporting		
Public Drinking Water Suppl	ly F	ully Supporting		
Secondary Contact Recreation	n F	ully Supporting		
Wilson Reservoir	RI0001002L-01	Waterbody Size:	109 A	Classification: B
Wilson Reservoir. Burrillville				
Use Description		se Attainment Status		
Fish and Wildlife habitat	F	ully Supporting		
Fish Consumption	N	ot Assessed		
Primary Contact Recreation	F	ully Supporting		
Secondary Contact Recreation	n F	ully Supporting		
Spring Grove Pond	RI0001002L-06	Waterbody Size:	22.4 A	Classification: B
Spring Grove Pond. Glocester				
Use Description	U s	se Attainment Status		
Fish and Wildlife habitat	F	ully Supporting		
Fish Consumption	N	ot Assessed		
Primary Contact Recreation	F	ully Supporting		
Secondary Contact Recreation	n F	ully Supporting		
Nichols Pond	RI0001002L-13	Waterbody Size:	21.0 A	Classification: B
Nichols Pond. Burrillville				
Use Description	<u>U</u> s	se Attainment Status		
Fish and Wildlife habitat	F	ully Supporting		
Fish Consumption	N	ot Assessed		
Primary Contact Recreation	F	ully Supporting		
	_			

Final April 1, 2008 Page 1 of 49

Fully Supporting

Secondary Contact Recreation

Nipmuc River & Tribs RI0001002R-08 Waterbody Size: 4.17 M Classification: A

Nipmuc River and tributaries. Burrillville

Use Description Use Attainment Status

Fish and Wildlife habitat Fully Supporting
Fish Consumption Not Assessed
Primary Contact Recreation Not Assessed
Secondary Contact Recreation Not Assessed

Pascoag River RI0001002R-09 Waterbody Size: 0.85 M Classification: B

Pascoag River. Burrillville

Use Description Use Attainment Status

Fish and Wildlife habitat
Fully Supporting
Fish Consumption
Not Assessed
Primary Contact Recreation
Fully Supporting
Secondary Contact Recreation
Fully Supporting

Round Top Brook & RI0001002R-11 Waterbody Size: 3.53 M Classification: A

Tribs

Round Top Brook and tributaries. Burrillville

Use Description Use Attainment Status

Fish and Wildlife habitat
Fully Supporting
Fish Consumption
Not Assessed
Primary Contact Recreation
Fully Supporting
Secondary Contact Recreation
Fully Supporting

Tribs to Keech Pond RI0001002R-32 Waterbody Size: 2.68 M Classification: B

Tributaries to Keech Pond. Glocester

Use Description Use Attainment Status

Fish and Wildlife habitat
Fully Supporting
Fish Consumption
Not Assessed
Primary Contact Recreation
Fully Supporting
Secondary Contact Recreation
Fully Supporting

Tribs to Smith & Sayles RI0001002R-33 Waterbody Size: 1.24 M Classification: B

Reservoir

Tributaries to Smith & Sayles Reservoir. Glocester

Use Description Use Attainment Status

Fish and Wildlife habitat Fully Supporting
Fish Consumption Not Assessed
Primary Contact Recreation Fully Supporting
Secondary Contact Recreation Fully Supporting

Final April 1, 2008 Page 2 of 49

Handy Pond (Upper Rochambeau Pond)

RI0001003L-04

Waterbody Size: 8.06 A

Classification: B

Handy Pond (Upper Rochambeau Pond). Lincoln

Use Description

Use Attainment Status

Fish and Wildlife habitat
Fully Supporting
Fish Consumption
Not Assessed
Primary Contact Recreation
Fully Supporting
Secondary Contact Recreation
Fully Supporting

Woonsocket Reservoir #1 RI0001004L-02

Waterbody Size: 8.47 A

Classification: AA

Woonsocket Reservoir #1. North Smithfield

Use Description

Use Attainment Status

Fish and Wildlife habitat

Not Assessed

Fish Consumption

Not Assessed

Primary Contact Recreation

Public Drinking Water Supply

Secondary Contact Recreation

Not Assessed

Fully Supporting

Not Assessed

Crookfall Brook & Tribs RI0001004R-01

Waterbody Size: 6.08 M

Classification: AA

Crookfall Brook and tributaries. North Smithfield

Use Description

Use Attainment Status

Fish and Wildlife habitat

Not Assessed

Fish Consumption

Not Assessed

Primary Contact Recreation

Not Assessed

Public Drinking Water Supply

Secondary Contact Recreation

Not Assessed

Not Assessed

Sneech Pond

RI0001005L-01

Waterbody Size: 98.8 A

Classification: AA

Sneech Pond. Cumberland

Use Description

Use Attainment Status

Fish and Wildlife habitat

Not Assessed
Fish Consumption

Not Assessed
Primary Contact Recreation

Not Assessed
Public Drinking Water Supply

Secondary Contact Recreation

Not Assessed

Not Assessed

Final April 1, 2008 Page 3 of 49

Diamond Hill Reservoir RI0001006L-01 Waterbody Size: 358 A Classification: AA

Diamond Hill Reservoir. Cumberland

Use Description Use Attainment Status

Fish and Wildlife habitat
Fully Supporting
Fish Consumption
Not Assessed
Primary Contact Recreation
Fully Supporting
Public Drinking Water Supply
Not Assessed
Secondary Contact Recreation
Fully Supporting

Arnold Mills Reservoir (Pawtucket Reservoir)

RI0001006L-02

Waterbody Size: 252 A

Classification: AA

Arnold Mills Reservoir (Pawtucket Reservoir). Cumberland

Use Description Use Attainment Status

Fish and Wildlife habitat

Fully Supporting

Fish Consumption

Not Assessed

Primary Contact Recreation

Public Drinking Water Supply

Not Assessed

Secondary Contact Recreation

Fully Supporting

Fully Supporting

Happy Hollow Pond

RI0001006L-03

Waterbody Size: 20.6 A

Classification: AA

Happy Hollow Pond. Cumberland

Use Description Use Attainment Status

Fish and Wildlife habitat
Fully Supporting
Fish Consumption
Not Assessed
Primary Contact Recreation
Fully Supporting
Public Drinking Water Supply
Fully Supporting
Secondary Contact Recreation
Fully Supporting

Robin Hollow Pond

RI0001006L-04

Waterbody Size: 14.7 A

Classification: AA

Robin Hollow Pond. Cumberland

Use Description Use Attainment Status

Fish and Wildlife habitat
Fully Supporting
Fish Consumption
Not Assessed
Primary Contact Recreation
Fully Supporting
Public Drinking Water Supply
Not Assessed
Secondary Contact Recreation
Fully Supporting

Final April 1, 2008 Page 4 of 49

Miscoe Lake RI0001006L-05 Waterbody Size: 40.4 A Classification: AA

Miscoe Lake. Cumberland

Use Description Use Attainment Status

Fish and Wildlife habitat
Fully Supporting
Fish Consumption
Not Assessed
Primary Contact Recreation
Fully Supporting
Public Drinking Water Supply
Not Assessed
Secondary Contact Recreation
Fully Supporting

Rawson Pond RI0001006L-06 Waterbody Size: 31.2 A Classification: AA

Rawson Pond. Cumberland

Use Description Use Attainment Status

Fish and Wildlife habitat
Fully Supporting
Fish Consumption
Not Assessed
Primary Contact Recreation
Fully Supporting
Public Drinking Water Supply
Not Assessed
Secondary Contact Recreation
Fully Supporting

Howard Pond RI0001006L-07 Waterbody Size: 10.4 A Classification: AA

Howard Pond. Cumberland

Use Description Use Attainment Status

Fish and Wildlife habitat

Fully Supporting

Fish Consumption

Not Assessed

Primary Contact Recreation

Public Drinking Water Supply

Not Assessed

Secondary Contact Recreation

Fully Supporting

Fully Supporting

Burnt Swamp Brook & RI0001006R-06 Waterbody Size: 1.35 M Classification: AA **Tribs**

Burnt Swamp Brook and tributaries. Cumberland

Use Description Use Attainment Status

Fish and Wildlife habitat
Fully Supporting
Fish Consumption
Not Assessed
Primary Contact Recreation
Fully Supporting
Public Drinking Water Supply
Not Assessed
Secondary Contact Recreation
Fully Supporting

Final April 1, 2008 Page 5 of 49

Millers River RI0001006R-08 Waterbody Size: 2.48 M Classification: AA

Millers River. Cumberland

Use Description Use Attainment Status

Fish and Wildlife habitat
Fully Supporting
Fish Consumption
Not Assessed
Primary Contact Recreation
Fully Supporting
Public Drinking Water Supply
Not Assessed
Secondary Contact Recreation
Fully Supporting

Final April 1, 2008 Page 6 of 49

Sakonnet River RI0010031E-01B Waterbody Size: 18.9 S Classification: SA

Sakonnet River waters from the Stone Bridge in Portsmouth/Tiverton south to a line at the mouth of the river extending from Sachuest Point in Middletown to Sakonnet Point in Little Compton, excluding the Portsmouth Park area described in RI0010031E-01A, and the Sakonnet Point marina area described in RI0010031E-01D. Portsmouth, Middletown, Tiverton and Little Compton.

Use Description	Use Attainment Status
Fish and Wildlife habitat	Not Assessed
Fish Consumption	Fully Supporting
Primary Contact Recreation	Fully Supporting
Secondary Contact Recreation	Fully Supporting
Shellfish Consumption	Fully Supporting

Sakonnet River RI0010031E-01C Waterbody Size: 0.30 S Classification: SB

Sakonnet River from the railroad bridge at the Hummock Point south to the Stone Bridge on Almy Neck in Portsmouth and its extension from the Tiverton shore. Portsmouth, Tiverton

Use Description	Use Attainment Status	
Fish and Wildlife habitat	Not Assessed	
Fish Consumption	Fully Supporting	
Primary Contact Recreation	Fully Supporting	
Secondary Contact Recreation	Fully Supporting	
Shellfish Controlled Relay and Depuration	Fully Supporting	

Sakonnet River RI0010031E-01D Waterbody Size: 0.04 S Classification: SA{b}

Sakonnet River south of a line from the light at the end of the Sakonnet breakwater to the point of land at the end of Goodrich Lane, Little Compton, on the eastern shore of the harbor. Little Compton

Use Description	Use Attainment Status	
Fish and Wildlife habitat	Not Assessed	
Fish Consumption	Fully Supporting	
Primary Contact Recreation	Fully Supporting	
Secondary Contact Recreation	Fully Supporting	
Shellfish Consumption	Fully Supporting	

Nanaquaket Pond RI0010031E-02A Waterbody Size: 0.02 S Classification: SB

Nanaquaket Pond east of a line extending from the northwesternmost point of Nanaquaket Neck to the Rhode Island Department of Environmental Management Range Marker and west to the easternmost side of the Nanaquaket Bridge. Tiverton

Use Description	Use Attainment Status	
Fish and Wildlife habitat	Not Assessed	
Fish Consumption	Fully Supporting	
Primary Contact Recreation	Fully Supporting	
Secondary Contact Recreation	Fully Supporting	
Shellfish Controlled Relay and Depuration	Fully Supporting	

Final April 1, 2008 Page 7 of 49

Nanaquaket Pond

RI0010031E-02C

Waterbody Size: 0.005 S

Classification: SA

Nanaquaket Pond waters of the area called "The Gut", located at the north end of Nanaquaket Pond, north of the northern side of Route 77 (Main Road). Tiverton

Use Description Use Attainment Status

Fish and Wildlife habitat

Fish Consumption

Primary Contact Recreation

Secondary Contact Recreation

Shellfish Consumption

Not Assessed

Fully Supporting

Fully Supporting

Fully Supporting

Fully Supporting

The Cove, Island Park

RI0010031E-03A

Waterbody Size: 0.29 S

Classification: SA

The Cove, Island Park north of a line from the southern end of Hummock Point to the RIDEM Range marker located at the eastern extremity of a point of land on the western shore of The Cove. Portsmouth

 Use Description
 Use Attainment Status

 Fish and Wildlife habitat
 Not Assessed

Fish Consumption Fully Supporting
Primary Contact Recreation Fully Supporting
Secondary Contact Recreation Fully Supporting
Shellfish Consumption Fully Supporting

Sapowet Creek & Tribs

RI0010031E-04

Waterbody Size: 2.03 S

Classification: SA

Sapowet Creek and tributaries. Tiverton

Use Description Use Attainment Status

Fish and Wildlife habitat

Fish Consumption

Primary Contact Recreation

Secondary Contact Recreation

Not Assessed

Shellfish Consumption

Not Assessed

Not Assessed

Quaket Creek

RI0010031R-04

Waterbody Size: 2.41 M

Classification: AA

Quaker Creek. Tiverton

Use Description Use Attainment Status

Fish and Wildlife habitat
Fully Supporting
Fish Consumption
Not Assessed
Primary Contact Recreation
Fully Supporting
Public Drinking Water Supply
Not Assessed
Secondary Contact Recreation
Fully Supporting

Final April 1, 2008 Page 8 of 49

Sin & Flesh Brook and Tribs

RI0010031R-05B

Waterbody Size: 3.47 M

Classification: B

Sin & Flesh Brook and tributaries from Fish Street to main Road (Route 77). Tiverton

Fish and Wildlife habitat
Fully Supporting
Fish Consumption
Not Assessed
Primary Contact Recreation
Fully Supporting
Secondary Contact Recreation
Fully Supporting

White Wine Brook RI0010031R-06 Waterbody Size: 0.76 M Classification: A

White Wine Brook. Tiverton

Use Description Use Attainment Status

Fish and Wildlife habitat Fully Supporting
Fish Consumption Not Assessed
Primary Contact Recreation Not Assessed
Secondary Contact Recreation Not Assessed

Coastal Shoreline RI0010042C-01 Waterbody Size: 78.6 M Classification: SA

Coastal Waters off the southwestern shoreline from Watch Hill, Westerly to Point Judith, Narragansett; up the coast to a point just north of the mouth of Pettaquamscutt (Narrow) River; across to Beavertail, Jamestown; across to Brenton Point, Newport; along the Newport/Middletown shoreline to Sachuest Point across to Sakonnet Point, Little Compton and along the southeastern shoreline to the RI/MA border. Also includes the coastal waters off the shoreline of Block Island.

Use Description	Use Attainment Status
Fish and Wildlife habitat	Not Assessed
Fish Consumption	Fully Supporting
Primary Contact Recreation	Fully Supporting
Secondary Contact Recreation	Fully Supporting
Shellfish Consumption	Fully Supporting

Coastal Waters -Tucker's Dock

RI0010042E-01A

Waterbody Size: 0.03 S

Classification: SB1

Coastal Waters in the vicinity of Tucker's Dock which are within a 500 foot radius of the South Kingstown/Narragansett Regional Wastewater Treatment Facility outfall. Narragansett

Use Description Use Attainment Status

Fish and Wildlife habitat

Fish Consumption

Primary Contact Recreation

Secondary Contact Recreation

Fully Supporting

Fully Supporting

Fully Supporting

Final April 1, 2008 Page 9 of 49

Coastal Waters -Tucker's Dock

RI0010042E-01B

Waterbody Size: 0.32 S

Classification: SB

Coastal Waters in the vicinity of Tucker's Dock, exclusive of those waters described above, within 2500 feet of any point on the shoreline between Continental Road and Hazard Avenue. Narragansett

Use Description	Use Attainment Status
Fish and Wildlife habitat	Not Assessed
Fish Consumption	Fully Supporting
Primary Contact Recreation	Fully Supporting
Secondary Contact Recreation	Fully Supporting
Shellfish Controlled Relay and Depuration	Fully Supporting

Coastal Waters -Tucker's Dock

RI0010042E-01C

Waterbody Size: 0.68 S

Classification: SA

Coastal Waters in the vicinity of Tucker's Dock, exclusive of those described above, within 4000 feet of the marine WWTF discharge. Narragansett

Use Description	Use Attainment Status	
Fish and Wildlife habitat	Not Assessed	
Fish Consumption	Fully Supporting	
Primary Contact Recreation	Fully Supporting	
Secondary Contact Recreation	Fully Supporting	
Shellfish Consumption	Fully Supporting	

Coastal Waters - Scarborough

RI0010042E-02A

Waterbody Size: 0.03 S

Classification: SB1

Coastal Waters in the vicinity of Scarborough within 500 feet of the Narragansett-Scarborough WWTF outfall located approximately 2000 feet from a point of land at the northern boundry of Fort Nathaniel Greene. Narragansett

Use Description	Use Attainment Status
Fish and Wildlife habitat	Not Assessed
Fish Consumption	Fully Supporting
Primary Contact Recreation	Fully Supporting
Secondary Contact Recreation	Fully Supporting

Coastal Waters - Scarborough

RI0010042E-02B

Waterbody Size: 0.21 S

Classification: SB

Coastal Waters in the vicinity of Scarborough that are more than 500 feet but less than 1500 feet away from the WWTF outfall located approximately 2000 feet from a point of land at the northern boundry of Fort Nathaniel Greene. Narragansett

Use Description	Use Attainment Status
Fish and Wildlife habitat	Not Assessed
Fish Consumption	Fully Supporting
Primary Contact Recreation	Fully Supporting
Secondary Contact Recreation	Fully Supporting
Shellfish Controlled Relay and Depuration	Fully Supporting

Final April 1, 2008 Page 10 of 49

Coastal Waters -

RI0010042E-02C

Waterbody Size: 2.15 S

Classification: SA

Scarborough

Coastal Waters in the vicinity of Scarborough, exclusive of those waters described above, which are within 5600 feet of the WWTF outfall. Narragansett

Use Description U	se Attainment Status
-------------------	----------------------

Fish and Wildlife habitat	Not Assessed
Fish Consumption	Fully Supporting
Primary Contact Recreation	Fully Supporting
Secondary Contact Recreation	Fully Supporting
Shellfish Consumption	Fully Supporting

Ninigret Pond

RI0010043E-04A

Waterbody Size: 2.42 S

Classification: SA

Ninigret Pond waters excluding the easternmost waters described in RI0010043E-04B. Charlestown

Use Description Use Attainment Status

Fish and Wildlife habitat	Not Assessed
Fish Consumption	Fully Supporting
Primary Contact Recreation	Fully Supporting
Secondary Contact Recreation	Fully Supporting
Shellfish Consumption	Fully Supporting

Potter Pond

RI0010043E-05

Waterbody Size: 0.50 S

Classification: SA

Potter Pond. South Kingstown

Use Attainment Status Use Description

Fish and Wildlife habitat	Not Assessed
Fish Consumption	Fully Supporting
Primary Contact Recreation	Fully Supporting
Secondary Contact Recreation	Fully Supporting
Shellfish Consumption	Fully Supporting

Point Judith Pond

RI0010043E-06A

Waterbody Size: 1.86 S

Classification: SA

Point Judith Pond waters exclusive of those described below. Narragansett, South Kingstown

Use Description

Use Attainment Status

Fish and Wildlife habitat	Not Assessed
Fish Consumption	Fully Supporting
Primary Contact Recreation	Fully Supporting
Secondary Contact Recreation	Fully Supporting
Shellfish Consumption	Fully Supporting

Final April 1, 2008 Page 11 of 49

Point Judith Pond

RI0010043E-06E

Waterbody Size: 0.09 S

Classification: SB

Point Judith Pond waters in the vicinity of Galillee within 500 feet of the shore from the northern end at the breachway to the western side of the Great Island Road Bridge. Narragansett

Use Description Use Attainment Status

Fish and Wildlife habitat

Fish Consumption

Primary Contact Recreation

Secondary Contact Recreation

Shellfish Controlled Relay and Depuration

Fully Supporting

Fully Supporting

Fully Supporting

Point Judith Pond

RI0010043E-06F

Waterbody Size: 0.03 S

Classification: SB

Point Judith Pond waters in the vicinity of Jerusalem within 500 feet of the sshore from the breachway to a point approximately 1000 feet north of the State Pier. South Kingstown

Use Description Use Attainment Status

Fish and Wildlife habitat

Fish Consumption

Primary Contact Recreation

Secondary Contact Recreation

Shellfish Controlled Relay and Depuration

Fully Supporting

Fully Supporting

Fully Supporting

Point Judith Pond

RI0010043E-06G

Waterbody Size: 0.05 S

Classification: SB

Point Judith Pond waters in the vicinity of Snug harbor within 500 feet of shore from Gooseberry Road to High Point. South Kingstown

Use Description Use Attainment Status

Fish and Wildlife habitat

Fish Consumption

Primary Contact Recreation

Secondary Contact Recreation

Shellfish Controlled Relay and Depuration

Fully Supporting

Fully Supporting

Point Judith Pond

RI0010043E-06H

Waterbody Size: 0.008 S

Classification: SA

Point Judith Pond waters in the channel to Potter Pond east of a line across the western end of the Potter Pond entrance channel located approximately 500 feet west of Succotash Road and west of a line from a point of land on the northern shore of the channel approximately 700 feet east of Succotash Road to a point of land on the southern shore of the channel, exclusive of the waters noted below. South Kingstown

 Use Description
 Use Attainment Status

 Fish and Wildlife habitat
 Not Assessed

Fish and Wildlife habitat

Fish Consumption

Primary Contact Recreation

Secondary Contact Recreation

Shellfish Consumption

Fully Supporting
Fully Supporting
Fully Supporting
Fully Supporting

Final April 1, 2008 Page 12 of 49

Point Judith Pond

RI0010043E-06I

Waterbody Size: 0.002 S

Classification: SB

Point Judith Pond waters in the channel to Potter Pond in the vicinity of the Captain Jacks and Kenport marinas as shown on the plans entitled "Captain Jacks Marina: Marina Site Plan for Jack Piemonte", approved by CRMC on November 15, 1994; and "Marina Perimeter limit for Kenport Marina" approved by CRMC on April 28, 1994. South Kingstown

 Use Description
 Use Attainment Status

 Fish and Wildlife habitat
 Not Assessed

 Fish Consumption
 Fully Supporting

 Primary Contact Recreation
 Fully Supporting

 Secondary Contact Recreation
 Fully Supporting

Point Judith Pond

RI0010043E-06J

Shellfish Controlled Relay and Depuration

Waterbody Size: 0.06 S

Classification: SA

Point Judth Pond waters in the channel to Potter Pond east of a line from a point of land on the northern shore of the channel approximately 700 feet east of Succotash Road to a point of land on the southern shore of the channel; and west of a line across the mouth of the channel from Gooseberry Road due south Succotash Road, including the waters of Succotash Salt Marsh. South Kingstown

Fully Supporting

Use Description	Use Attainment Status
Fish and Wildlife habitat	Not Assessed
Fish Consumption	Fully Supporting
Primary Contact Recreation	Not Assessed
Secondary Contact Recreation	Not Assessed
Shellfish Consumption	Not Assessed

Quonochontaug Pond

RI0010043E-07

Waterbody Size: 1.17 S

Classification: SA

Quonochontaug Pond. Charlestown, Westerly

Use Description	Use Attainment Status	
Fish and Wildlife habitat	Not Assessed	

Fish and Wildlife habitat

Fish Consumption

Primary Contact Recreation

Secondary Contact Recreation

Shellfish Consumption

Fully Supporting

Fully Supporting

Fully Supporting

Winnapaug Pond

RI0010043E-09

Waterbody Size: 0.74 S

Classification: SA

Winnapaug Pond. Westerly

Use Description Use Attainment Status

Fish and Wildlife habitat

Fish Consumption

Primary Contact Recreation

Secondary Contact Recreation

Shellfish Consumption

Fully Supporting

Fully Supporting

Fully Supporting

Final April 1, 2008 Page 13 of 49

Coastal Waters RI0010043L-05 Waterbody Size: 25.9 A Classification: A White Pond White Pond. South Kingstown Use Description Use Attainment Status Fish and Wildlife habitat Fully Supporting Not Assessed Fish Consumption Primary Contact Recreation **Fully Supporting** Secondary Contact Recreation **Fully Supporting** Waterbody Size: 14.9 A Classification: A Deep Pond (Charlestown) RI0010043L-08 Deep Pond. Charlestown Use Description Use Attainment Status Fish and Wildlife habitat Fully Supporting Fish Consumption Not Assessed Primary Contact Recreation **Fully Supporting** Secondary Contact Recreation Fully Supporting Waterbody Size: 96.4 A Classification: A RI0010043L-09 **Schoolhouse Pond** Schoolhouse Pond. Charlestown Use Attainment Status Use Description Fish and Wildlife habitat **Fully Supporting** Fish Consumption Not Assessed Primary Contact Recreation **Fully Supporting** Secondary Contact Recreation Fully Supporting Waterbody Size: 54.6 A Classification: B RI0010044L-03 Carr Pond (N. Kingstown) Carr Pond. North Kingstown Use Description **Use Attainment Status** Fish and Wildlife habitat **Fully Supporting** Fish Consumption Not Assessed Primary Contact Recreation **Fully Supporting** Secondary Contact Recreation Fully Supporting Mattatuxet River & Tribs RI0010044R-02 Waterbody Size: 5.85 M Classification: B Mattatuxet River and tributaries. North Kingstown Use Attainment Status Use Description Fish and Wildlife habitat **Fully Supporting** Fish Consumption Not Assessed

Final April 1, 2008 Page 14 of 49

Fully Supporting

Fully Supporting

Primary Contact Recreation

Secondary Contact Recreation

RI0010045L-05 Waterbody Size: 44.8 A Classification: B Silver Lake

Silver Lake. South Kingstown

Use Description Use Attainment Status

Fish and Wildlife habitat Fully Supporting Fish Consumption Not Assessed Primary Contact Recreation Fully Supporting Secondary Contact Recreation **Fully Supporting**

Saugatucket River & **Tribs**

RI0010045R-05A

Waterbody Size: 5.49 M

Classification: B

Saugatucket River headwaters and tributaries to the Rose Hill Landfill property. South Kingstown

Use Description Use Attainment Status Fish and Wildlife habitat Not Assessed Fish Consumption **Fully Supporting** Primary Contact Recreation Not Assessed Not Assessed

Great Salt Pond

Secondary Contact Recreation

RI0010046E-01A

Waterbody Size: 0.31 S

Classification: SA

Great Salt Pond north of a line from the northern most extremity of Cormorant Point to the northern most landward dock located at the Block Island Club. New Shoreham

Use Attainment Status Use Description

Fish and Wildlife habitat Not Assessed Fish Consumption **Fully Supporting** Primary Contact Recreation Fully Supporting Secondary Contact Recreation Fully Supporting Shellfish Consumption **Fully Supporting**

Block Island Waters

RI0010046E-02A

Waterbody Size: 0.02 S

Classification: SB1

Block Island Waters in the vicinity of Pebbly Beach, within a 500 foot radius of the New Shoreham marine sewer outfall. New Shoreham

> Use Description Use Attainment Status

Fish and Wildlife habitat Not Assessed Fish Consumption **Fully Supporting** Primary Contact Recreation **Fully Supporting** Secondary Contact Recreation Fully Supporting

Final April 1, 2008 Page 15 of 49

Block Island Waters

RI0010046E-02B

Waterbody Size: 0.04 S

Classification: SB

Block Island Waters in the vicinity of Pebbly Beach exclusive of the waters described above, which are within 1000 feet from shore from a point 1000 feet north of the New Shoreham marine sewer outfall to a point 1000 feet south of the marine sewer outfall. New Shoreham

Use Description Use Attainment Status

Fish and Wildlife habitat

Fish Consumption

Fully Supporting

Primary Contact Recreation

Secondary Contact Recreation

Fully Supporting

Fully Supporting

Shellfish Controlled Relay and Depuration

Fully Supporting

Block Island Waters

RI0010046E-02C

Waterbody Size: 0.03 S

Classification: SB

Block Island Waters in the vicinity of Old Harbor west of a line from the fixed red light at the end of the northern breakwater to the seaward end of the southern breakwater. New Shoreham

Use Description Use Attainment Status

Fish and Wildlife habitat

Fish Consumption

Primary Contact Recreation

Secondary Contact Recreation

Shellfish Controlled Relay and Depuration

Fully Supporting

Fully Supporting

Fully Supporting

Block Island Waters

RI0010046E-02D

Waterbody Size: 2.05 S

Classification: SA

Block Island Waters along the eastern coast exclusive of the waters described above, which are within 5,900 feet of the New Shoreham marine sewer outfall. New Shoreham.

Use Description

Use Attainment Status
Not Assessed

Fish and Wildlife habitat Not Assessed
Fish Consumption Fully Supporting
Primary Contact Recreation Fully Supporting
Secondary Contact Recreation Fully Supporting
Shellfish Consumption Fully Supporting

Fresh Pond

RI0010046L-02

Waterbody Size: 19.7 A

Classification: AA

Fresh Pond. New Shoreham

Use Description

Use Attainment Status

Fish and Wildlife habitat

Not Assessed

Fish Consumption

Not Assessed

Primary Contact Recreation

Not Assessed

Public Drinking Water Supply

Secondary Contact Recreation

Not Assessed

Not Assessed

Final April 1, 2008 Page 16 of 49

Briggs Marsh Pond RI0010048E-01 Waterbody Size: 0.29 S Classification: SA

Briggs Marsh Pond. Little Compton

Use Description Use Attainment Status

Fish and Wildlife habitat

Fish Consumption

Primary Contact Recreation

Secondary Contact Recreation

Not Assessed

Not Assessed

Not Assessed

Not Assessed

Simmons Pond RI0010048L-03 Waterbody Size: 36.8 A Classification: A

Simmons Pond. Little Compton

Use Description Use Attainment Status

Fish and Wildlife habitat
Fully Supporting
Fish Consumption
Not Assessed
Primary Contact Recreation
Fully Supporting
Secondary Contact Recreation
Fully Supporting

Cold (Cole) Brook & RI0010048R-01 Waterbody Size: 3.99 M Classification: A

Tribs

Cold Brook and tributaries. Little Compton

Secondary Contact Recreation

Use Description Use Attainment Status

Fish and Wildlife habitat Fully Supporting
Fish Consumption Not Assessed
Primary Contact Recreation Not Assessed
Secondary Contact Recreation Not Assessed

Dundery Brook RI0010048R-02C Waterbody Size: 1.07 M Classification: B

Fully Supporting

Dundery Brook from 1 mile downstream of Meetinghouse Lane to Briggs Marsh Pond. Little Compton

 Use Description
 Use Attainment Status

 Fish and Wildlife habitat
 Fully Supporting

 Fish Consumption
 Not Assessed

 Primary Contact Recreation
 Fully Supporting

Final April 1, 2008 Page 17 of 49

Moshassuck River Basin

Wenscott Reservoir (Twin Rivers)

RI0003008L-05

Waterbody Size: 82.8 A

Classification: B

Wenscott Reservoir (Twin Rivers). North Providence, Smithfield, Lincoln

Use Description	Use Attainment Status
Fish and Wildlife habitat	Fully Supporting
Fish Consumption	Not Assessed
Primary Contact Recreation	Fully Supporting
Secondary Contact Recreation	Fully Supporting

Final April 1, 2008 Page 18 of 49

Barrington River

RI0007021E-01B

Waterbody Size: 0.06 S

Classification: SB1

Barrington River from the East Bay Bike Path trestle, south approximately 2500 feet to the confluence with the Palmer River. Barrington

Use Description Use Attainment Status

Fish and Wildlife habitat

Fish Consumption

Primary Contact Recreation

Secondary Contact Recreation

Fully Supporting

Fully Supporting

Fully Supporting

Warwick Cove

RI0007025E-06C

Waterbody Size: 0.001 S

Classification: SB

Warwick Cove in the vicinity of Captain's Shellfish. Warwick

Use Description

Use Attainment Status

Fish and Wildlife habitat

Not Assessed

Fish Consumption

Primary Contact Recreation

Secondary Contact Recreation

Shellfish Controlled Relay and Depuration

Fully Supporting

Fully Supporting

Fully Supporting

Bristol Harbor

RI0007026E-01B

Waterbody Size: 0.18 S

Classification: SA{b}

Bristol Harbor waters north of a line extending from Rockwell's Dock on Popasquash Neck to the Premier Thread Company water tower on the east shore of Bristol Harbor and west of a line from the northernmost extremity of Hog Island to the northernmost indentation of the harbor. Bristol

Use Description

Use Attainment Status

Fish and Wildlife habitat

Fish Consumption

Fully Supporting

Primary Contact Recreation

Secondary Contact Recreation

Fully Supporting

Shellfish Consumption

Fully Supporting

Allen's Harbor

RI0007027E-01B

Waterbody Size: 0.03 S

Classification: SB

Allen's Harbor waters south and east of a line extending from the westernmost indentation of the cove which is immediately north of the easternmost curve of Westcott Road to the northernmost point of land on the south side of the mouth of Allen's Harbor. North Kingstown

Use Description

Use Attainment Status

Fish and Wildlife habitat

Fish Consumption

Primary Contact Recreation

Secondary Contact Recreation

Shellfish Controlled Relay and Depuration

Fully Supporting

Fully Supporting

Fully Supporting

Final April 1, 2008 Page 19 of 49

Bissel Cove RI0007027E-02B Waterbody Size: 0.01 S Classification: SA

Bissel Cove waters east of a line from the RIDEM Range marker on the north shore of Bissel Cove in the vicinity of 'The Homestead", to the range marker on the southern shore of Bissel Cove. North Kingstown

 Use Description
 Use Attainment Status

 Fish and Wildlife habitat
 Not Assessed

 Fish Consumption
 Fully Supporting

 Primary Contact Recreation
 Fully Supporting

 Secondary Contact Recreation
 Fully Supporting

 Shellfish Consumption
 Fully Supporting

West Passage RI0007027E-03B Waterbody Size: 0.21 S Classification: SB

West Passage waters in the vicinity of Piers No. 1 and No. 2 at the Davisville Depot that are south of a line from the northeast corner of Pier No. 2 (the more northerly pier at the Davisville Depot) to Nun Buoy 14, north of a line from the RIDEM range marker located on the bulkhead approximately 300 feet south of Pier No. 1 (the more southerly pier at the Davisville Depot) to Nun Buoy 12, including all waters between the above described lines that are west of a line and the extension of a line from the northeastern end of the bulkhead at Quonset State Airport through Nun Buoy 16. North Kingstown

 Use Description
 Use Attainment Status

 Fish and Wildlife habitat
 Not Assessed

 Fish Consumption
 Fully Supporting

 Primary Contact Recreation
 Fully Supporting

 Secondary Contact Recreation
 Fully Supporting

 Shellfish Controlled Relay and Depuration
 Fully Supporting

West Passage RI0007027E-03C Waterbody Size: 0.38 S Classification: SB1

West Passage waters in the vicinity of Quonset Point within 1500 feet of shore from the western end of the carrier pier to a point 1000 feet north of Quonset Point. North Kingstown

 Use Description
 Use Attainment Status

 Fish and Wildlife habitat
 Not Assessed

 Fish Consumption
 Fully Supporting

 Primary Contact Recreation
 Fully Supporting

 Secondary Contact Recreation
 Fully Supporting

West Passage RI0007027E-03D Waterbody Size: 1.20 S Classification: SB

West Passage waters in the vicinity of Quonset Point exclusive of those waters described above, north and east of the intersection of a line extending from Fourth Street, Sauga Point, North Kingstown, southeast to the northeastern most point on Fox Island and a line drawn from the Wickford Lighthouse to Buoy R 6, west of a line from Buoy R 6 to Nun Buoy 10, south of a line from Nun Buoy 10 through F G Buoy 11 extended to the shore. North Kingstown

 Use Description
 Use Attainment Status

 Fish and Wildlife habitat
 Not Assessed

 Fish Consumption
 Fully Supporting

 Primary Contact Recreation
 Fully Supporting

 Secondary Contact Recreation
 Fully Supporting

 Shellfish Controlled Relay and Depuration
 Fully Supporting

Final April 1, 2008 Page 20 of 49

West Passage

RI0007027E-03E

Waterbody Size: 0.07 S

Classification: SA

West Passage waters in the vicinity of Quonset Point that are south of a line from the northeastern end of the bulkhead at Quonset State Airport to Nun Buoy 10; and north of a line from Nun Buoy 10 through F G Buoy 11 extended to the shore. North Kingstown

Use Description	Use Attainment Status
Fish and Wildlife habitat	Not Assessed
Fish Consumption	Fully Supporting
Primary Contact Recreation	Fully Supporting
Secondary Contact Recreation	Fully Supporting
Shellfish Consumption	Fully Supporting

West Passage

RI0007027E-03F

Waterbody Size: 0.52 S

Classification: SA

West Passage waters in the vicinity of Quonset Point that lie within the following intersection of lines: south of a line from the Wickford Lighthouse to Buoy R 6; west of a line from Fox Island to Nun Buoy 8; east and north of a line from the southerly extension of Second Street in the Sauga Point area in North Kingstown, to the western extremity of Sand Point on Jamestown. North Kingstown

Use Description	Use Attainment Status	
Fish and Wildlife habitat	Not Assessed	
Fish Consumption	Fully Supporting	
Primary Contact Recreation	Fully Supporting	
Secondary Contact Recreation	Fully Supporting	
Shellfish Consumption	Fully Supporting	

West Passage

RI0007027E-03G

Waterbody Size: 0.009 S

Classification: SA

West Passage waters in the vicinity of Sauga Point, North Kingstown defined by the intersection of a line from the southerly extension of Second Street in the Sauga Point area to the western extremity of Sand Point on Jamestown, with a line extending from Fourth Street in the Sauga Point area, southeast to the northeastern most point on Fox Island. North Kingstown

Use Description	Use Attainment Status
Fish and Wildlife habitat	Not Assessed
Fish Consumption	Fully Supporting
Primary Contact Recreation	Fully Supporting
Secondary Contact Recreation	Fully Supporting
Shellfish Consumption	Fully Supporting

Wickford Harbor

RI0007027E-04A

Waterbody Size: 0.31 S

Classification: SA{b}

Wickford Harbor outer waters and Fishing Cove east of a line extending from the northern extremity of Big Rock Point to the southern extremity of Cornelius Island, and east and north of a line extending from the northern extremity of Cornelius Island to a point 1000 feet north of Calf Neck, and west of Sauga Point breakwater and a line from the light at the southern end of Sauga Point breakwater to the northern end of the Poplar Point breakwater. North Kingstown

Use Description	Use Attainment Status	
Fish and Wildlife habitat	Not Assessed	
Fish Consumption	Fully Supporting	
Primary Contact Recreation	Fully Supporting	
Secondary Contact Recreation	Fully Supporting	
Shellfish Consumption	Fully Supporting	

Final April 1, 2008 Page 21 of 49

Narragansett Basin RI0007027E-05 Waterbody Size: 0.003 S Classification: SB Little Allen's Harbor Little Allen's Harbor. North Kingstown Use Description **Use Attainment Status** Fish and Wildlife habitat Not Assessed **Fully Supporting** Fish Consumption Primary Contact Recreation **Fully Supporting** Secondary Contact Recreation Fully Supporting Shellfish Controlled Relay and Depuration Fully Supporting RI0007027E-06 Waterbody Size: 0.009 S Classification: SA Jenny Pond, Prudence Island. Jenny Pond, Prudence Island. Portsmouth Use Description Use Attainment Status Fish and Wildlife habitat Not Assessed Fish Consumption Fully Supporting Primary Contact Recreation Not Assessed Secondary Contact Recreation Not Assessed Shellfish Consumption Not Assessed Waterbody Size: 0.11 S Classification: SA RI0007027E-07 Wesquage Pond Wesquage Pond. Narragansett Use Description **Use Attainment Status** Fish and Wildlife habitat Not Assessed Fish Consumption **Fully Supporting** Fully Supporting Primary Contact Recreation Secondary Contact Recreation **Fully Supporting** Shellfish Consumption Not Assessed

Secret Lake RI0007027L-03 Waterbody Size: 46.2 A Classification: B

Secret Lake. North Kingstown

Use Description Use Attainment Status

Fish and Wildlife habitat Fully Supporting
Fish Consumption Not Assessed
Primary Contact Recreation Fully Supporting
Secondary Contact Recreation Fully Supporting

Final April 1, 2008 Page 22 of 49

Belleville Upper Pond Inlet

RI0007027R-02

Waterbody Size: 2.99 M

Classification: B

Belleville Upper Pond Inlet. North Kingstown

Use Description Use Attainment Status

Fish and Wildlife habitat

Fully Supporting

Fish Consumption

Not Assessed

Primary Contact Recreation

Fully Supporting

Secondary Contact Recreation

Fully Supporting

Oak Hill Brook

RI0007027R-07

Waterbody Size: 0.55 M

Classification: B

Oak Hill Brook. North Kingstown

Use Description Use Attainment Status

Fish and Wildlife habitat
Fully Supporting
Fish Consumption
Not Assessed
Primary Contact Recreation
Fully Supporting
Secondary Contact Recreation
Fully Supporting

Potowomut River

RI0007028E-01

Waterbody Size: 0.32 S

Classification: SA

Potowomut River. East Greenwich, North Kingstown

Secondary Contact Recreation

Use Description Use Attainment Status

Fish and Wildlife habitat

Fish Consumption

Primary Contact Recreation

Secondary Contact Recreation

Shellfish Consumption

Not Assessed

Fully Supporting

Fully Supporting

Fully Supporting

Fully Supporting

Hunt River

RI0007028R-03D

Waterbody Size: 0.97 M

Classification: B

Hunt River, excluding Potowomut Pond, from Austin Road to the tidal waters of the Potowomut River approximately 1000 feet south of the Forge Bridge. East Greenwich, North Kingstown

Use Description Use Attainment Status

Fish and Wildlife habitat Not Assessed
Fish Consumption Not Assessed
Primary Contact Recreation Fully Supporting
Secondary Contact Recreation Fully Supporting

East Passage

RI0007029E-01D

Waterbody Size: 0.56 S

Classification: SB1

East Passage waters east of a line drawn from Coggeshall Point southwesterly to the southeasternmost point of Dyer Island and the area east of a line drawn from Carr Point northwesterly to the southeasternmost point of Dyer Island. Portsmouth

 Use Description
 Use Attainment Status

 Fish and Wildlife habitat
 Not Assessed

 Fish Consumption
 Fully Supporting

 Primary Contact Recreation
 Fully Supporting

Final April 1, 2008 Page 23 of 49

Fully Supporting

East Passage RI0007029E-01E

Secondary Contact Recreation

Waterbody Size: 0.03 S

Classification: SB

East Passage waters within 500 feet of the firing pier at the U.S. Navy torpedo testing station at the northern end of Gould Island. Jamestown

Use Description Use Attainment Status

Fish and Wildlife habitat

Fish Consumption

Primary Contact Recreation

Secondary Contact Recreation

Shellfish Controlled Relay and Depuration

Fully Supporting

Fully Supporting

Fully Supporting

East Passage

RI0007029E-01F

Waterbody Size: 0.004 S

Classification: SB1

East Passage waters in the vicinity of Taylor Point which are within a 300 foot radius of the Jamestown WWTF outfall. Jamestown

Use Description Use Attainment Status Fish and Wildlife habitat Not Assessed Fish Consumption Fully Supporting Primary Contact Recreation Fully Supporting

East Passage

RI0007029E-01G

Waterbody Size: 0.04 S

Classification: SB

East Passage waters in the vicinity of Taylor Point, exclusive of those waters described above, south of a line extending from the northernmost extremity of Taylor Point to Can Buoy 13, north of a line from a point of land on the Jamestown shore approximately 1000 feet south of the Newport Bridge extending eastward to the northernmost extremity of Rose Island and within 1000 feet of the shoreline of Jamestown. Jamestown

Fully Supporting

Use Description	Use Attainment Status	
Fish and Wildlife habitat	Not Assessed	

Fish and Wildlife habitat

Fish Consumption

Primary Contact Recreation

Secondary Contact Recreation

Shellfish Controlled Relay and Depuration

Fully Supporting

Fully Supporting

Fully Supporting

East Passage

RI0007029E-01H

Waterbody Size: 0.05 S

Classification: SB

East Passage waters in the vicinity of East Ferry, Jamestown, west of a line from Bryer Point to Lincoln Street. Jamestown

Use Description Use Attainment Status

Fish and Wildlife habitat

Fish Consumption

Primary Contact Recreation

Secondary Contact Recreation

Shellfish Controlled Relay and Depuration

Fully Supporting

Fully Supporting

Final April 1, 2008 Page 24 of 49

East Passage

RI0007029E-01I

Waterbody Size: 0.07 S

Classification: SB

East Passage waters in the vicinity of Wharton's Shipyard which are south and west of a line from a point of land approximately 3000 feet north of Bull Point to the northernmost of "The Dumplings", and west of a line from the northernmost of "The Dumplings" to a point of land approximately 1000 feet north of Bull Point. Jamestown

Use Description	Use Attainment Status	
Fish and Wildlife habitat	Not Assessed	

Fish Consumption Fully Supporting
Primary Contact Recreation Fully Supporting
Secondary Contact Recreation Fully Supporting
Shellfish Controlled Relay and Depuration Fully Supporting

East Passage

RI0007029E-01J

Waterbody Size: 0.33 S

Classification: SA{b}

East Passage waters bound on the north by a line extending 1000 feet seaward from shore at the base of the Newport Bridge; bound to the east by a line extending 1000 feet seaward of the shoreline and bound to the south by a line extending from Bull Point to bouy G"11", excluding the Class SB waters described in the preceding two descriptions. Jamestown

Use Description

Use Attainment Status

Fish and Wildlife habitat

Fish Consumption

Primary Contact Recreation

Secondary Contact Recreation

Shellfish Consumption

Fully Supporting

Fully Supporting

Fully Supporting

Fully Supporting

East Passage

RI0007029E-01K

Waterbody Size: 0.003 S

Classification: SB

East Passage waters in the vicinity of the Fort Wetherill Boat Basin that are west of the extension of a line from the southeast corner of the pier at Forth Wetherill, through the northeast corner of the pier at Fort Wetherill t the opposite northern shore. Jamestown

Use Description

Use Attainment Status

Fish and Wildlife habitat

Fish Consumption

Primary Contact Recreation

Secondary Contact Recreation

Shellfish Controlled Relay and Depuration

Fully Supporting

Fully Supporting

East Passage

RI0007029E-01L

Waterbody Size: 0.007 S

Classification: SB

Castle Hill Cove. Newport

Use Description

Use Attainment Status

Fish and Wildlife habitat

Fish Consumption

Primary Contact Recreation

Secondary Contact Recreation

Shellfish Controlled Relay and Depuration

Fully Supporting

Fully Supporting

Final April 1, 2008 Page 25 of 49

East Passage

RI0007029E-01M

Waterbody Size:

Classification: SA

East Passage waters in the vicinity of Taylor Point and East Ferry, Jamestown, south of a line from the northern most tip of Taylor Point to buoy R14 located off Coaster's Harbor in Newport; west of a line from buoy N2 located at the south end of Gould Island through buoy C13 to the House on the rocks located in "The Dumplings"; east of a line from the northernmost tip of Taylor Point to Bull Point which is 1000 feet seaward of the shoreline exclusive of the SB and SA{b} waters described above in waterbody ID's: RI0007029E-01K, RI0007029E-01J, RI0007029E-01I, RI0007029E-01H, RI0007029E-01G, and RI0007029E-01F. Jamestown

Use Description	Use Attainment Status
Fish and Wildlife habitat	Not Assessed
Fish Consumption	Fully Supporting
Primary Contact Recreation	Fully Supporting
Secondary Contact Recreation	Fully Supporting
Shellfish Consumption	Fully Supporting

East Passage

RI0007029E-01N

Waterbody Size:

0.1 S

Classification: SA

East Passage waters south of a line from the RIDEM range marker located just south of Carr Point to Buoy "GR C" located at Fiske Rock, and north and east of a line from the RIDEM range marker located approximately 2300 feet north of the former Blue Gold Pier, to Nun Bouy "22". Portsmouth, Middletown

Use Description	Use Attainment Status	
Fish and Wildlife habitat	Not Assessed	
Fish Consumption	Fully Supporting	
Primary Contact Recreation	Fully Supporting	
Secondary Contact Recreation	Fully Supporting	
Shellfish Consumption	Fully Supporting	

Nag Pond, Prudence **Island**

RI0007029E-04

Waterbody Size: 0.03 S

Classification: SA

Nag Pond, Prudence Island. Portsmouth

Use Description		
	Fish and Wildlife	h

Use Attainment Status

Fish and Wildlife habitat Not Assessed Fish Consumption **Fully Supporting** Primary Contact Recreation Not Assessed Secondary Contact Recreation Not Assessed Shellfish Consumption Not Assessed

Newport **Harbor/Coddington Cove**

RI0007030E-01B Waterbody Size: 0.05 S

Classification: SB1

Newport Harbor waters in the vicinity of Bishop Rock which are within 500 feet of the Newport marine sewer outfall. Newport

Use Description **Use Attainment Status** Fish and Wildlife habitat Not Assessed Fish Consumption **Fully Supporting** Primary Contact Recreation **Fully Supporting** Secondary Contact Recreation **Fully Supporting**

Final April 1, 2008 Page 26 of 49

Newport RI0007030E-01C Waterbody Size: 2.45 S Classification: SB

Harbor/Coddington Cove

Newport Harbor waters east of a line from Fort Adams light to Rose Island light, to buoy (FLR) bell 14 and south of a line from buoy (FLR) bell 14 to Bishop Rock, excluding Coaster's Harbor. Newport

Use Description	Use Attainment Status	
Fish and Wildlife habitat	Not Assessed	
Fish Consumption	Fully Supporting	
Primary Contact Recreation	Fully Supporting	
Secondary Contact Recreation	Fully Supporting	
Shellfish Controlled Relay and Depuration	Fully Supporting	

Mt. Hope Bay RI0007032E-01E Waterbody Size: 0.005 S Classification: SB

Waters approximately 85 feet off the Weyerhauser Dock as defined by the following geographical coordinates: 71.265042 west longitude 41.625144 north latitude; 71.265032 west longitude 41.627148 north latitude; 71.264225 west longitude 41.627147 north latitude; 71.264232 west longitude 41.625431 north latitude. Portsmouth

Use Description	Use Attainment Status	
Fish and Wildlife habitat	Not Assessed	
Fish Consumption	Fully Supporting	
Primary Contact Recreation	Fully Supporting	
Secondary Contact Recreation	Fully Supporting	
Shellfish Controlled Relay and Depuration	Fully Supporting	

South Easton Pond RI0007035L-04 Waterbody Size: 132 A Classification: AA

South Easton Pond. Middletown, Newport

 Use Description
 Use Attainment Status

 Fish and Wildlife habitat
 Not Assessed

 Fish Consumption
 Not Assessed

 Primary Contact Recreation
 Not Assessed

 Public Drinking Water Supply
 Fully Supporting

 Secondary Contact Recreation
 Not Assessed

Watson Reservoir RI0007035L-07 Waterbody Size: 371 A Classification: AA

Watson Reservoir. Little Compton

 Use Description
 Use Attainment Status

 Fish and Wildlife habitat
 Not Assessed

Fish Consumption Not Assessed
Primary Contact Recreation Not Assessed
Public Drinking Water Supply Fully Supporting
Secondary Contact Recreation Not Assessed

Final April 1, 2008 Page 27 of 49

Nonquit Pond RI0007035L-08 Waterbody Size: 231 A Classification: AA

Nonquit Pond. Tiverton

Use Description Use Attainment Status

Fish and Wildlife habitat

Not Assessed

Fish Consumption

Not Assessed

Primary Contact Recreation

Not Assessed

Public Drinking Water Supply

Secondary Contact Recreation

Not Assessed

Not Assessed

North Carr Pond RI0007036L-01 Waterbody Size: 25 A Classification: AA

North Carr Pond. Jamestown

Use Description Use Attainment Status

Fish and Wildlife habitat

Not Assessed

Fish Consumption

Not Assessed

Primary Contact Recreation

Not Assessed

Public Drinking Water Supply

Secondary Contact Recreation

Not Assessed

Not Assessed

South Watson Pond RI0007036L-02 Waterbody Size: 4.54 A Classification: AA

South Watson Pond. Jamestown

Use Description Use Attainment Status

Fish and Wildlife habitat

Not Assessed

Fish Consumption

Not Assessed

Primary Contact Recreation

Public Drinking Water Supply

Secondary Contact Recreation

Not Assessed

Fully Supporting

Not Assessed

Final April 1, 2008 Page 28 of 49

Pawcatuck River Basin

Pasquiset Pond RI0008039L-06 Waterbody Size: 76.6 A Classification: A

Pasquiset Pond. Charlestown

Use Description Use Attainment Status

Fish and Wildlife habitat Fully Supporting
Fish Consumption Not Assessed
Primary Contact Recreation Fully Supporting
Secondary Contact Recreation Fully Supporting

Glen Rock Reservoir RI0008039L-19 Waterbody Size: 30.3 A Classification: B

Glen Rock Reservoir. South Kingstown

Use Description Use Attainment Status

Fish and Wildlife habitat Fully Supporting
Fish Consumption Not Assessed
Primary Contact Recreation Fully Supporting
Secondary Contact Recreation Fully Supporting

Beaver River & Tribs RI0008039R-03 Waterbody Size: 16.8 M Classification: A

Beaver River and tributaries. Exeter, Richmond

Use Description Use Attainment Status

Fish and Wildlife habitat Fully Supporting
Fish Consumption Not Assessed
Primary Contact Recreation Fully Supporting
Secondary Contact Recreation Fully Supporting

Chickasheen Brook & RI0008039R-05B Waterbody Size: 7.30 M Classification: B

Tribs

Chickasheen Brook and tributaries from the Yawgoo Pond outlet to the confluence with the Usquepaug river. South Kingstown, Richmond

Use Description Use Attainment Status

Fish and Wildlife habitat
Fully Supporting
Fish Consumption
Not Assessed
Primary Contact Recreation
Fully Supporting
Secondary Contact Recreation
Fully Supporting

Chipuxet River RI0008039R-06C Waterbody Size: 3.85 M Classification: B

Chipuxet River from outlet of Hundred Acre Pond to the entrance into Worden Pond, excluding Thirty Acre Pond. South Kingstown

Use Description Use Attainment Status

Fish and Wildlife habitat
Fully Supporting
Fish Consumption
Not Assessed
Primary Contact Recreation
Fully Supporting
Secondary Contact Recreation
Fully Supporting

Final April 1, 2008 Page 29 of 49

Pawcatuck River Basin

Fisherville Brook & Tribs RI0008039R-07 Waterbody Size: 6.17 M Classification: A

Fisherville Brook and tributaries. West Greenwich, Exeter

Use Description Use Attainment Status

Fish and Wildlife habitat **Fully Supporting** Fish Consumption Not Assessed **Fully Supporting** Primary Contact Recreation Secondary Contact Recreation Fully Supporting

Glen Rock Brook & **Tribs**

RI0008039R-09

Waterbody Size: 6.2 M

Classification: B

Glen Rock Brook and tributaries. Richmond, South Kingstown

Use Description Use Attainment Status

Fish and Wildlife habitat Fully Supporting Fish Consumption Not Assessed Primary Contact Recreation Fully Supporting Secondary Contact Recreation Fully Supporting

Waterbody Size: 5.38 M Classification: B RI0008039R-10 Locke Brook & Tribs

Locke Brook and tributaries. Exeter

Use Description Use Attainment Status

Fish and Wildlife habitat **Fully Supporting** Fish Consumption Not Assessed Fully Supporting Primary Contact Recreation Secondary Contact Recreation Fully Supporting

Classification: A Waterbody Size: 1.68 M **Pasquiset Brook** RI0008039R-17

Pasquiset Brook. Charlestown

Use Description **Use Attainment Status**

Fish and Wildlife habitat **Fully Supporting** Fish Consumption Not Assessed Primary Contact Recreation **Fully Supporting** Secondary Contact Recreation Fully Supporting

Waterbody Size: 3.00 M Classification: B RI0008039R-18A **Pawcatuck River**

Pawcatuck River from Warden Pond to the dam at Kenyon. South Kingstown, Charlestown

Use Attainment Status Use Description

Fish and Wildlife habitat **Fully Supporting** Fish Consumption Not Assessed Primary Contact Recreation **Fully Supporting** Secondary Contact Recreation Fully Supporting

Final April 1, 2008 Page 30 of 49

Pawcatuck River Basin

Perry Healy Brook & Tribs

RI0008039R-19

Waterbody Size: 4.82 M

Classification: B

Perry Healy Brook and tributaries. Westerly, Charlestown

Use Description Use Attainment Status

Fish and Wildlife habitat Fully Supporting
Fish Consumption Not Assessed
Primary Contact Recreation Not Assessed
Secondary Contact Recreation Not Assessed

Queens River & Tribs

RI0008039R-21A

Waterbody Size: 8.88 M

Classification: A

Queens River and tributaries from headwaters south to its entrance into Bear Swamp in Exeter. West Greenwich, Exeter

Use Description	Use Attainment Status
Fish and Wildlife habitat	Fully Supporting
Fish Consumption	Not Assessed
Primary Contact Recreation	Fully Supporting
Secondary Contact Recreation	Fully Supporting

Queens River & Tribs

RI0008039R-21C

Waterbody Size: 8.45 M

Classification: A

Use Description Use Attainment Status

Fish and Wildlife habitat
Fully Supporting
Fish Consumption
Not Assessed
Primary Contact Recreation
Fully Supporting
Secondary Contact Recreation
Fully Supporting

Taney Brook

RI0008039R-23

Waterbody Size: 1.66 M

Classification: B

Taney Brook. Richmond

Use Description Use Attainment Status

Fish and Wildlife habitat Fully Supporting
Fish Consumption Not Assessed
Primary Contact Recreation Not Assessed
Secondary Contact Recreation Not Assessed

Usquepaug River

RI0008039R-25

Waterbody Size: 5.24 M

Classification: B

Usquepaug River from Glen Rock Reservoir to the confluence with the Pawcatuck River. Richmond, Charlestown, South Kingstown

 Use Description
 Use Attainment Status

 Fish and Wildlife habitat
 Fully Supporting

 Fish Consumption
 Not Assessed

 Primary Contact Recreation
 Fully Supporting

 Secondary Contact Recreation
 Fully Supporting

Final April 1, 2008 Page 31 of 49

Pawcatuck River Basin White Brook

RI0008039R-26 Waterbody Size: 1.94 M Classification: B

White Brook. Richmond

Use Description Use Attainment Status

Fish and Wildlife habitat Fully Supporting
Fish Consumption Not Assessed
Primary Contact Recreation Fully Supporting
Secondary Contact Recreation Fully Supporting

Sherman Brook RI0008039R-34 Waterbody Size: 2.12 M Classification: B

Sherman Brook. Exeter, South Kingstown

Use Description Use Attainment Status

Fish and Wildlife habitat
Fully Supporting
Fish Consumption
Not Assessed
Primary Contact Recreation
Fully Supporting
Secondary Contact Recreation
Fully Supporting

Wickaboxet Pond RI0008040L-18 Waterbody Size: 39.0 A Classification: A

Wickaboxet Pond. West Greenwich

Use Description Use Attainment Status

Fish and Wildlife habitat
Fully Supporting
Fish Consumption
Not Assessed
Primary Contact Recreation
Fully Supporting
Secondary Contact Recreation
Fully Supporting

Long Pond (Hopkinton) RI0008040L-20 Waterbody Size: 20.2 A Classification: B

Long Pond. Hopkinton

Use Description Use Attainment Status

Fish and Wildlife habitat
Fully Supporting
Fish Consumption
Not Assessed
Primary Contact Recreation
Fully Supporting
Secondary Contact Recreation
Fully Supporting

Acid Factory Brook & RI0008040R-01 Waterbody Size: 4.3 M Classification: A **Tribs**

Acid Factory Brook and tributaries. West Greenwich

Use Description Use Attainment Status

Fish and Wildlife habitat Fully Supporting
Fish Consumption Not Assessed
Primary Contact Recreation Not Assessed
Secondary Contact Recreation Not Assessed

Final April 1, 2008 Page 32 of 49

Pawcatuck River Basin

Breakheart Brook & Tribs

RI0008040R-02

Waterbody Size: 5.86 M

Classification: A

Breakheart Brook and tributaries. West Greenwich, Exeter

Use Description Use Attainment Status

Fish and Wildlife habitat **Fully Supporting** Fish Consumption Not Assessed Primary Contact Recreation Fully Supporting Secondary Contact Recreation Fully Supporting

Brushy Brook & Tribs

RI0008040R-03A

Waterbody Size: 4.68 M

Classification: A

Brushy Brook headwaters including tributaries to Sawmill Road. Exeter, Hopkinton

Use Description Use Attainment Status

Fish and Wildlife habitat Fully Supporting Fish Consumption Not Assessed Primary Contact Recreation **Fully Supporting** Secondary Contact Recreation **Fully Supporting**

Brushy Brook & Tribs

RI0008040R-03C

Waterbody Size: 0.45 M

Classification: B

Brushy Brook and tributaries from the outlet of Locustville Pond to the confluence with the Wood River. Hopkinton

Use Description Use Attainment Status

Fish and Wildlife habitat **Fully Supporting** Fish Consumption Not Assessed Fully Supporting Primary Contact Recreation Secondary Contact Recreation Fully Supporting

Falls River & Tribs

RI0008040R-07

Waterbody Size: 6.29 M

Classification: A

Falls River and tributaries. West Greenwich, Exeter

Use Description **Use Attainment Status**

Fish and Wildlife habitat **Fully Supporting** Fish Consumption Not Assessed Primary Contact Recreation **Fully Supporting** Secondary Contact Recreation Fully Supporting

Kelley Brook

RI0008040R-10

Waterbody Size: 2.96 M

Classification: A

Kelley Brook. West Greenwich

Use Description Use Attainment Status

Fish and Wildlife habitat **Fully Supporting** Fish Consumption Not Assessed Primary Contact Recreation Fully Supporting Secondary Contact Recreation **Fully Supporting**

Final April 1, 2008 Page 33 of 49

Pawcatuck River Basin

Moscow Brook & Tribs RI0008040R-12 Waterbody Size: 2.51 M Classification: B

Moscow Brook and tributaries. Hopkinton

Use Description Use Attainment Status

Fish and Wildlife habitat Fully Supporting
Fish Consumption Not Assessed
Primary Contact Recreation Fully Supporting
Secondary Contact Recreation Fully Supporting

Parris Brook & Tribs RI0008040R-13 Waterbody Size: 6.96 M Classification: A

Parris Brook and tributaries. West Greenwich, Exeter

Use Description Use Attainment Status

Fish and Wildlife habitat
Fully Supporting
Fish Consumption
Not Assessed
Primary Contact Recreation
Fully Supporting
Secondary Contact Recreation
Fully Supporting

Phillips Brook & Tribs RI0008040R-14 Waterbody Size: 4.04 M Classification: A

Phillips Brook and tributaries. West Greenwich

Use Description Use Attainment Status

Fish and Wildlife habitat
Fully Supporting
Fish Consumption
Not Assessed
Primary Contact Recreation
Fully Supporting
Secondary Contact Recreation
Fully Supporting

Roaring Brook RI0008040R-15 Waterbody Size: 4.95 M Classification: B

Roaring Brook. West Greenwich, Exeter, Richmond

Fish and Wildlife habitat Fully Supporting
Fish Consumption Not Assessed
Primary Contact Recreation Not Assessed
Secondary Contact Recreation Not Assessed

Wood River & Tribs RI0008040R-16A Waterbody Size: 6.3 M Classification: A

Wood River and tributaries from the headwaters starting at confluence of Flat and Falls Rivers, to the confluence with Roaring Brook. Exeter, Hopkinton, Richmond.

Use Description Use Attainment Status

Fish and Wildlife habitat Fully Supporting
Fish Consumption Not Assessed
Primary Contact Recreation Fully Supporting
Secondary Contact Recreation Fully Supporting

Final April 1, 2008 Page 34 of 49

Pawcatuck River Basin

Wood River RI0008040R-16B Waterbody Size: 3 M Classification: B

Wood River from confluence with Roaring Brook to the inlet of Wyoming Pond. Richmond, Hopkinton

Use Description Use Attainment Status

Fish and Wildlife habitat
Fully Supporting
Fish Consumption
Not Assessed
Primary Contact Recreation
Fully Supporting
Secondary Contact Recreation
Fully Supporting

Wood River & Tribs RI0008040R-16C Waterbody Size: 11.7 M Classification: B

Wood River and tributaries from the outlet of Wyoming Pond to the inlet of Alton Pond. Richmond, Hopkinton

Use Description Use Attainment Status

Fish and Wildlife habitat Fully Supporting
Fish Consumption Not Assessed
Primary Contact Recreation Fully Supporting
Secondary Contact Recreation Fully Supporting

Woody Hill Brook & RI0008040R-17 Waterbody Size: 2.24 M Classification: A

Tribs

Woody Hill Brook and tributaries. Exeter

Use Description Use Attainment Status

Fish and Wildlife habitat
Fully Supporting
Fish Consumption
Not Assessed
Primary Contact Recreation
Fully Supporting
Secondary Contact Recreation
Fully Supporting

Final April 1, 2008 Page 35 of 49

Carr Pond (W. Greenwich)

RI0006012L-01

Waterbody Size: 81.3 A

Use Attainment Status

Classification: A

Carr Pond. West Greenwich

Use Description

Fish and Wildlife habitat

Fully Supporting

Fish Consumption

Not Assessed

Primary Contact Recreation

Fully Supporting

Secondary Contact Recreation

Fully Supporting

Big River & Tribs

RI0006012R-02

Waterbody Size: 4.07 M

Classification: A

Big River and tributaries. West Greenwich

Use Description Use Attainment Status

Fish and Wildlife habitat
Fully Supporting
Fish Consumption
Not Assessed
Primary Contact Recreation
Fully Supporting
Secondary Contact Recreation
Fully Supporting

Carr River & Tribs

RI0006012R-03

Waterbody Size: 8.18 M

Classification: A

Carr River and tributaries. West Greenwich

Use Description Use Attainment Status

Fish and Wildlife habitat Fully Supporting
Fish Consumption Not Assessed
Primary Contact Recreation Not Assessed
Secondary Contact Recreation Not Assessed

Congdon River & Tribs RI00060

RI0006012R-04 Waterbody Size: 5.06 M

Classification: A

Congdon River and tributaries. Exeter, West Greenwich

Use Description Use Attainment Status

Fish and Wildlife habitat Fully Supporting
Fish Consumption Not Assessed
Primary Contact Recreation Not Assessed
Secondary Contact Recreation Not Assessed

Nooseneck River & Tribs RI0006012R-05

Waterbody Size: 9.02 M

Classification: A

Nooseneck River and tributaries. West Greenwich

Use Description Use Attainment Status

Fish and Wildlife habitat Fully Supporting
Fish Consumption Not Assessed
Primary Contact Recreation Not Assessed
Secondary Contact Recreation Not Assessed

Final April 1, 2008 Page 36 of 49

Pawtuxet River Basin Regulating Reservoir Regulating Reservoir. Scituate

RI0006015L-01

Waterbody Size: 214 A

Classification: AA

Use Description

Use Attainment Status

Fish and Wildlife habitat

Fully Supporting

Fish Consumption

Not Assessed

Primary Contact Recreation

Public Drinking Water Supply

Secondary Contact Recreation

Fully Supporting

Fully Supporting

Ponagansett Reservoir

RI0006015L-02

Waterbody Size: 220 A

Classification: AA

Ponagansett Reservoir. Glocester

Use Description

Use Attainment Status

Fish and Wildlife habitat

Fully Supporting

Fish Consumption

Not Assessed

Primary Contact Recreation

Public Drinking Water Supply

Secondary Contact Recreation

Fully Supporting

Fully Supporting

Moswansicut Pond

RI0006015L-04

Waterbody Size: 281 A

Classification: AA

Moswansicut Pond. Scituate, Johnston

Use Description

Use Attainment Status

Fish and Wildlife habitat
Fully Supporting
Fish Consumption
Not Assessed
Primary Contact Recreation
Fully Supporting
Public Drinking Water Supply
Not Assessed
Secondary Contact Recreation
Fully Supporting

Scituate Reservoir

RI0006015L-07

Waterbody Size: 3280 A

Classification: AA

Scituate Reservoir. Scituate

Use Description

Use Attainment Status

Fish and Wildlife habitat
Fully Supporting
Fish Consumption
Not Assessed
Primary Contact Recreation
Fully Supporting
Public Drinking Water Supply
Secondary Contact Recreation
Fully Supporting
Fully Supporting

Final April 1, 2008 Page 37 of 49

Coomer's Lake RI0006015L-08 Waterbody Size: 15.5 A Classification: AA

Coomer's Lake. Glocester

Use Description Use Attainment Status

Fish and Wildlife habitat
Fully Supporting
Fish Consumption
Not Assessed
Primary Contact Recreation
Fully Supporting
Public Drinking Water Supply
Not Assessed
Secondary Contact Recreation
Fully Supporting

King Pond RI0006015L-10 Waterbody Size: 17.9 A Classification: AA

King Pond. Scituate

Use Description Use Attainment Status

Fish and Wildlife habitat
Fully Supporting
Fish Consumption
Not Assessed
Primary Contact Recreation
Fully Supporting
Public Drinking Water Supply
Not Assessed
Secondary Contact Recreation
Fully Supporting

Lake Aldersgate RI0006015L-13 Waterbody Size: 15.2 A Classification: AA

Lake Aldersgate. Glocester

Use Description Use Attainment Status

Fish and Wildlife habitat

Not Assessed

Fish Consumption

Not Assessed

Primary Contact Recreation

Public Drinking Water Supply

Not Assessed

Secondary Contact Recreation

Fully Supporting

Fully Supporting

Bear Tree Brook RI0006015R-02 Waterbody Size: 1.24 M Classification: AA

Bear Tree Brook. Foster, Scituate

Use Description Use Attainment Status

Fish and Wildlife habitat
Fully Supporting
Fish Consumption
Not Assessed
Primary Contact Recreation
Fully Supporting
Public Drinking Water Supply
Secondary Contact Recreation
Fully Supporting
Fully Supporting

Final April 1, 2008 Page 38 of 49

Blanchard Brook RI0006015R-03 Waterbody Size: 0.23 M Classification: AA

Blanchard Brook. Scituate

Use Description Use Attainment Status

Fish and Wildlife habitat
Fully Supporting
Fish Consumption
Not Assessed
Primary Contact Recreation
Fully Supporting
Public Drinking Water Supply
Not Assessed
Secondary Contact Recreation
Fully Supporting

Brandy Brook RI0006015R-04 Waterbody Size: 1.62 M Classification: AA

Brandy Brook. Scituate

Use Description Use Attainment Status

Fish and Wildlife habitat
Fully Supporting
Fish Consumption
Not Assessed
Primary Contact Recreation
Fully Supporting
Public Drinking Water Supply
Not Assessed
Secondary Contact Recreation
Fully Supporting

Cork Brook RI0006015R-06 Waterbody Size: 2.99 M Classification: AA

Cork Brook. Scituate

Use Description Use Attainment Status

Fish and Wildlife habitat

Fully Supporting

Fish Consumption

Not Assessed

Primary Contact Recreation

Public Drinking Water Supply

Secondary Contact Recreation

Fully Supporting

Fully Supporting

Coventry Brook RI0006015R-07 Waterbody Size: 1.02 M Classification: AA

Coventry Brook. Scituate

Use Description Use Attainment Status

Fish and Wildlife habitat
Fully Supporting
Fish Consumption
Not Assessed
Primary Contact Recreation
Fully Supporting
Public Drinking Water Supply
Not Assessed
Secondary Contact Recreation
Fully Supporting

Final April 1, 2008 Page 39 of 49

Dolly Cole Brook & Tribs RI0006015R-08 Waterbody Size: 8.35 M Classification: AA

Dolly Cole Brook and tributaries. Glocester, Foster, Scituate

Use Description Use Attainment Status

Fish and Wildlife habitat
Fully Supporting
Fish Consumption
Not Assessed
Primary Contact Recreation
Fully Supporting
Public Drinking Water Supply
Not Assessed
Secondary Contact Recreation
Fully Supporting

Hemlock Brook & Tribs RI0006015R-10 Waterbody Size: 18.1 M Classification: AA

Hemlock Brook and tributaries. Foster

Use Description Use Attainment Status

Fish and Wildlife habitat
Fully Supporting
Fish Consumption
Not Assessed
Primary Contact Recreation
Fully Supporting
Public Drinking Water Supply
Not Assessed
Secondary Contact Recreation
Fully Supporting

Huntinghouse Brook RI0006015R-11 Waterbody Size: 4.03 M Classification: AA

Huntinghouse Brook. Glocester, Scituate

Use Description Use Attainment Status

Fish and Wildlife habitat
Fully Supporting
Fish Consumption
Not Assessed
Primary Contact Recreation
Fully Supporting
Public Drinking Water Supply
Not Assessed
Secondary Contact Recreation
Fully Supporting

Kent Brook & Trib RI0006015R-12 Waterbody Size: 1.34 M Classification: AA

Kent Brook and tributary. Scituate

Use Description Use Attainment Status

Fish and Wildlife habitat
Fully Supporting
Fish Consumption
Not Assessed
Primary Contact Recreation
Fully Supporting
Public Drinking Water Supply
Secondary Contact Recreation
Fully Supporting
Fully Supporting

Final April 1, 2008 Page 40 of 49

Paine Brook & Tribs RI0006015R-17 Waterbody Size: 5.09 M Classification: AA

Paine Brook and tributaries. Foster

Use Description Use Attainment Status

Fish and Wildlife habitat

Fully Supporting

Fish Consumption

Not Assessed

Primary Contact Recreation

Public Drinking Water Supply

Secondary Contact Recreation

Fully Supporting

Fully Supporting

Peeptoad Brook & Tribs RI0006015R-19A Waterbody Size: 4.24 M Classification: AA

Peeptoad Brook headwaters and tributaries to Coomer Lake. Glocester

 Use Description
 Use Attainment Status

 Fish and Wildlife habitat
 Fully Supporting

 Fish Consumption
 Not Assessed

 Primary Contact Recreation
 Fully Supporting

 Public Drinking Water Supply
 Not Assessed

 Secondary Contact Recreation
 Fully Supporting

Peeptoad Brook & Tribs RI0006015R-19B Waterbody Size: 5.06 M Classification: AA

Peeptoad Brook and tributaries from the outlet of Coomer Lake to Regulating Reservoir. Glocester, Scituate

 Use Description
 Use Attainment Status

 Fish and Wildlife habitat
 Fully Supporting

 Fish Consumption
 Not Assessed

 Primary Contact Recreation
 Fully Supporting

 Public Drinking Water Supply
 Not Assessed

 Secondary Contact Recreation
 Fully Supporting

Ponagansett River & RI0006015R-20A Waterbody Size: 6.46 M Classification: AA

Ponagansett River headwaters and tributaries from the outlet of Ponagansett Reservoir to the confluence with Shippee Brook. Glocester. Foster

 Use Description
 Use Attainment Status

 Fish and Wildlife habitat
 Fully Supporting

 Fish Consumption
 Not Assessed

 Primary Contact Recreation
 Fully Supporting

 Public Drinking Water Supply
 Not Assessed

 Secondary Contact Recreation
 Fully Supporting

Final April 1, 2008 Page 41 of 49

Ponagansett River &

RI0006015R-20B

Waterbody Size: 7.11 M

Classification: AA

Tribs

Ponagansett River and tributaries from the confluence with Shippee Brook to Scituate Reservoir, excluding Barden Reservoir. Glocester, Foster

Fish and Wildlife habitat **Fully Supporting** Fish Consumption Not Assessed Primary Contact Recreation Fully Supporting Public Drinking Water Supply Not Assessed Fully Supporting Secondary Contact Recreation

Quonopaug River & **Tribs**

RI0006015R-21

Waterbody Size: 4.45 M

Classification: AA

Quonopaug River and tributaries. Scituate

Use Description

Fish and Wildlife habitat Fully Supporting Fish Consumption Not Assessed Primary Contact Recreation **Fully Supporting** Public Drinking Water Supply Not Assessed Secondary Contact Recreation Fully Supporting

Rush Brook & Tribs

RI0006015R-22

Waterbody Size: 6.11 M

Classification: AA

Rush Brook and tributaries. Scituate

Use Description

Use Attainment Status Fully Supporting

Use Attainment Status

Fish and Wildlife habitat Fish Consumption Not Assessed Primary Contact Recreation **Fully Supporting** Public Drinking Water Supply Not Assessed Secondary Contact Recreation Fully Supporting

Shippee Brook & Tribs

RI0006015R-23

Waterbody Size: 7.37 M

Classification: AA

Shippee Brook and tributaries. Foster

Use Description

Use Attainment Status

Fish and Wildlife habitat **Fully Supporting** Fish Consumption Not Assessed Primary Contact Recreation **Fully Supporting** Public Drinking Water Supply Not Assessed Secondary Contact Recreation **Fully Supporting**

Final April 1, 2008 Page 42 of 49

Spruce Brook & Tribs

RI0006015R-25

Waterbody Size: 2.49 M

Classification: AA

Spruce Brook and tributaries. Scituate

Use Description

Use Attainment Status

Fish and Wildlife habitat
Fully Supporting
Fish Consumption
Not Assessed
Primary Contact Recreation
Fully Supporting
Public Drinking Water Supply
Not Assessed
Secondary Contact Recreation
Fully Supporting

Westconnaug Brook &

RI0006015R-27

RI0006015R-28

Waterbody Size: 3.17 M

Waterbody Size: 2.83 M

Classification: AA

Tribs

Westconnaug Brook and tributaries. Foster

Use Description

Use Attainment Status
Fully Supporting

Fish Consumption

Not Assessed

Primary Contact Recreation

Fish and Wildlife habitat

Fully Supporting

Public Drinking Water Supply Secondary Contact Recreation Not Assessed
Fully Supporting

Classification: AA

Westconnaug Stream & Tribs

Westconnaug Stream and tributaries. Foster, Scituate

Use Description

Use Attainment Status

Fish and Wildlife habitat Fish Consumption Fully Supporting
Not Assessed

Primary Contact Recreation
Public Drinking Water Supply

Fully Supporting
Not Assessed

Secondary Contact Recreation

Fully Supporting

Wilbur Hollow Brook & RI0006015R-29 Waterbody Size: 7.02 M Classification: AA Tribs

Wilbur Hollow Brook and tributaries. Scituate

Use Description

Use Attainment Status

Fish and Wildlife habitat Fish Consumption Fully Supporting Not Assessed

Primary Contact Recreation

Fully Supporting

Public Drinking Water Supply

Not Assessed

Secondary Contact Recreation Fully Supporting

Final April 1, 2008 Page 43 of 49

Windsor Brook & Tribs RI0006015R-30 Waterbody Size: 5.79 M Classification: AA

Windsor Brook and tributaries. Glocester, Foster

Use Description Use Attainment Status

Fish and Wildlife habitat

Fully Supporting

Fish Consumption

Not Assessed

Primary Contact Recreation

Public Drinking Water Supply

Not Assessed

Secondary Contact Recreation

Fully Supporting

Fully Supporting

Meshanticut Brook & RI0006017R-02 Waterbody Size: 12.3 M Classification: B

Tribs

Meshanticut Brook and tributaries. Cranston, Warwick

Use Description Use Attainment Status

Fish and Wildlife habitat Fully Supporting
Fish Consumption Not Assessed
Primary Contact Recreation Not Assessed
Secondary Contact Recreation Not Assessed

Almy Reservoir RI0006018L-02 Waterbody Size: 52.9 A Classification: B

Almy Reservoir. Johnston

Use Description Use Attainment Status

Fish and Wildlife habitat
Fully Supporting
Fish Consumption
Not Assessed
Primary Contact Recreation
Fully Supporting
Secondary Contact Recreation
Fully Supporting

Randall Pond RI0006018L-04 Waterbody Size: 34.4 A Classification: B

Randall Pond. Cranston

Use Description Use Attainment Status

Fish and Wildlife habitat Fully Supporting
Fish Consumption Not Assessed
Primary Contact Recreation Fully Supporting
Secondary Contact Recreation Fully Supporting

Final April 1, 2008 Page 44 of 49

Thames River Basin RI0005011L-01 Waterbody Size: 38.9 A Classification: A **Carbuncle Pond** Carbuncle Pond. Coventry Use Description Use Attainment Status Fish and Wildlife habitat Fully Supporting Fish Consumption Not Assessed Primary Contact Recreation **Fully Supporting** Secondary Contact Recreation Fully Supporting Waterbody Size: 32.3 A Classification: A RI0005011L-02 Waterman Pond (Sisson Pond) Waterman Pond (Sisson Pond). Coventry Use Description Use Attainment Status Fish and Wildlife habitat Fully Supporting Fish Consumption Not Assessed Primary Contact Recreation Fully Supporting Fully Supporting Secondary Contact Recreation Waterbody Size: 73.6 A Classification: A RI0005011L-03 **Arnold Pond** Arnold Pond. Coventry Use Description Use Attainment Status Fish and Wildlife habitat **Fully Supporting** Fish Consumption Not Assessed Fully Supporting Primary Contact Recreation Secondary Contact Recreation Fully Supporting Classification: A Waterbody Size: 5.68 M **Bucks Horn Brook &** RI0005011R-01 **Tribs** Bucks Horn Brook and tributaries. Coventry Use Description Use Attainment Status Fish and Wildlife habitat **Fully Supporting** Fish Consumption Not Assessed Primary Contact Recreation Fully Supporting Secondary Contact Recreation Fully Supporting Waterbody Size: 30.2 M Classification: A RI0005011R-03 **Moosup River & Tribs** Moosup River and tributaries. Foster, Coventry Use Description Use Attainment Status Fish and Wildlife habitat **Fully Supporting** Fish Consumption Not Assessed Primary Contact Recreation **Fully Supporting**

Final April 1, 2008 Page 45 of 49

Fully Supporting

Secondary Contact Recreation

Thames River Basin

Peck Pond RI0005047L-02 Waterbody Size: 13.4 A Classification: B

Peck Pond. Burrillville

Use Description Use Attainment Status

Fish and Wildlife habitat Not Assessed
Fish Consumption Not Assessed
Primary Contact Recreation Fully Supporting
Secondary Contact Recreation Fully Supporting

Clarksville Pond RI0005047L-08 Waterbody Size: 15.0 A Classification: B

Clarksville Pond. Glocester

Use Description Use Attainment Status

Fish and Wildlife habitat Fully Supporting
Fish Consumption Not Assessed
Primary Contact Recreation Not Assessed
Secondary Contact Recreation Not Assessed

Final April 1, 2008 Page 46 of 49

Westport River Basin

Adamsville Brook & Tribs

RI0009041R-01

Waterbody Size: 15.2 M

Classification: B

Adamsville Brook and tributaries. Tiverton, Little Compton

Use DescriptionUse Attainment StatusFish and Wildlife habitatFully SupportingFish ConsumptionNot AssessedPrimary Contact RecreationNot AssessedSecondary Contact RecreationNot Assessed

Final April 1, 2008 Page 47 of 49

Woonasquatucket River Basin RI0002007L-04 Waterbody Size: 252 A Classification: B Waterman Reservoir Waterman Reservoir. Glocester, Smithfield Use Description Use Attainment Status Fish and Wildlife habitat Fully Supporting Fish Consumption Not Assessed Primary Contact Recreation **Fully Supporting** Secondary Contact Recreation **Fully Supporting** Waterbody Size: 24.5 A Classification: B Upper Sprague Reservoir RI0002007L-05 Upper Sprague Reservoir. Smithfield Use Description Use Attainment Status Fish and Wildlife habitat Not Assessed Fish Consumption Not Assessed Primary Contact Recreation **Fully Supporting** Secondary Contact Recreation Fully Supporting Classification: B RI0002007L-07 Waterbody Size: 15.0 A **Stillwater Pond** Stillwater Pond. Smithfield Use Description **Use Attainment Status** Fish and Wildlife habitat **Fully Supporting** Fish Consumption Not Assessed Primary Contact Recreation **Fully Supporting** Secondary Contact Recreation Fully Supporting Waterbody Size: 303 A Classification: B RI0002007L-08 Woonasquatucket Reservoir (Stump Pond) Woonasquatucket Reservoir (Stump Pond/Stillwater Reservoir). Smithfield Use Description **Use Attainment Status** Fish and Wildlife habitat **Fully Supporting** Fish Consumption Not Assessed Primary Contact Recreation **Fully Supporting** Secondary Contact Recreation Fully Supporting RI0002007R-02 Waterbody Size: 3.21 M Classification: B **Cutler Brook & Tribs** Cutler Brook and tributaries. Glocester Use Attainment Status Use Description Fish and Wildlife habitat **Fully Supporting** Fish Consumption Not Assessed

Final April 1, 2008 Page 48 of 49

Fully Supporting

Fully Supporting

Primary Contact Recreation

Secondary Contact Recreation

Woonasquatucket River Basin

Harris Brook & Tribs RI0002007R-03 Waterbody Size: 2.75 M Classification: B

Harris Brook and tributaries. Smithfield

Use Description Use Attainment Status

Fish and Wildlife habitat Fully Supporting
Fish Consumption Not Assessed
Primary Contact Recreation Fully Supporting
Secondary Contact Recreation Fully Supporting

Unnamed Tribs to Waterman Reservoir RI0002007R-14

Waterbody Size: 3.84 M

Classification: B

Unnamed Tributaries to Waterman Reservoir. Glocester, Smithfield

Use Description Use Attainment Status

Fish and Wildlife habitat Fully Supporting
Fish Consumption Not Assessed
Primary Contact Recreation Fully Supporting
Secondary Contact Recreation Fully Supporting

Final April 1, 2008 Page 49 of 49

2008 Category 3 Waters

Waters with Insufficient or no Data to Evaluate any Designated Uses

waters with Insufficient	or no Daia to Eva	iuaie any Designa	ieu Oses
Blackstone River Basin			
Tribs to Wallum Lake	RI0001001R-01	Waterbody Size: 0.50 M	Classification: AA
Tributaries to Wallum Lake. Burrillville			
Use Description	Use Attainment St	atus	
Fish and Wildlife habitat	Not Assessed		
Fish Consumption	Not Assessed		
Primary Contact Recreation	Not Assessed		
Public Drinking Water Supply	Not Assessed		
Secondary Contact Recreation	Not Assessed		
Sucker Pond	RI0001002L-05	Waterbody Size: 53.8 A	Classification: B
Sucker Pond. Burrillville			
Use Description	Use Attainment St	atus	
Fish and Wildlife habitat	Not Assessed		
Fish Consumption	Not Assessed		
Primary Contact Recreation	Not Assessed		
Secondary Contact Recreation	Not Assessed		
Burlingame Reservoir	RI0001002L-10	Waterbody Size: 67.2 A	Classification: B
Burlingame Reservoir. Glocester			
Use Description	Use Attainment St	atus	
Fish and Wildlife habitat	Not Assessed		
Fish Consumption	Not Assessed		
Primary Contact Recreation	Not Assessed		
Secondary Contact Recreation	Not Assessed		
Round Top State Pond	RI0001002L-12	Waterbody Size: 9.72 A	Classification: A
Round Top State Pond. Burrillville			
Use Description	Use Attainment St	atus	
Fish and Wildlife habitat	Not Assessed		
Fish Consumption	Not Assessed		
Primary Contact Recreation	Not Assessed		

Final April 1, 2008 Page 1 of 92

Not Assessed

Secondary Contact Recreation

Blackstone River Basin			
Cherry Valley Pond Cherry Valley Pond. Glocester	RI0001002L-14	Waterbody Size: 20.8 A	Classification: B
Use Description	Use Attainment S	itatus	
Fish and Wildlife habitat	Not Assessed		
Fish Consumption	Not Assessed		
Primary Contact Recreation	Not Assessed	I	
Secondary Contact Recreation	Not Assessed	l	
Round Pond	RI0001002L-15	Waterbody Size: 15.2 A	Classification: B
Round Pond. Burrillville			
Use Description	Use Attainment S	status	
Fish and Wildlife habitat	Not Assessed		
Fish Consumption	Not Assessed	ı	
Primary Contact Recreation	Not Assessed	l.	
Secondary Contact Recreation	Not Assessed	I	
Shingle Mill Pond	RI0001002L-16	Waterbody Size: 12.3 A	Classification: E
Shingle Mill Pond. Glocester			
Use Description	Use Attainment S	tatus	
Fish and Wildlife habitat	Not Assessed	I	
Fish Consumption	Not Assessed	l.	
Primary Contact Recreation	Not Assessed		
Secondary Contact Recreation	Not Assessed	I	
Trout Brook Pond	RI0001002L-17	Waterbody Size: 11.9 A	Classification: E
Trout Brook Pond. North Smithfield			
Use Description	Use Attainment S	Status	
Fish and Wildlife habitat	Not Assessed	 [
Fish Consumption	Not Assessed	l .	
Primary Contact Recreation	Not Assessed	1	
Secondary Contact Recreation	Not Assessed	I	
Lake Bel Air	RI0001002L-18	Waterbody Size: 6.77 A	Classification: B
Lake Bel Air. North Smithfield			
Use Description	Use Attainment S	tatus	
Fish and Wildlife habitat	Not Assessed		
Fish Consumption	Not Assessed	Į.	
Primary Contact Recreation	Not Assessed	I	
Secondary Contact Recreation	Not Assessed	[

Final April 1, 2008 Page 2 of 92

Blackstone River Basin

Branch River & Tribs

RI0001002R-01A

Waterbody Size:

6.7 M

Classification: B

Branch River and tributaries from the confluence of the Clear River and Chepachet River at Oakland to the inlet of Slatersville Reservoir. Burrillville

Use Description Use Attainment Status

Fish and Wildlife habitat

Fish Consumption

Not Assessed

Primary Contact Recreation

Not Assessed

Secondary Contact Recreation

Not Assessed

Not Assessed

Brandy Brook & Tribs

RI0001002R-02

Waterbody Size: 4.23 M

Classification: B

Brandy Brook and tributaries. Glocester, Burrillville

Use Description Use Attainment Status

Fish and Wildlife habitat Not Assessed
Fish Consumption Not Assessed
Primary Contact Recreation Not Assessed
Secondary Contact Recreation Not Assessed

Chepachet River & Tribs

RI0001002R-03

Waterbody Size: 6.89 M

Classification: B

Chepachet River and tributaries. Glocester, Burrillville

Use Description Use Attainment Status

Fish and Wildlife habitat Not Assessed
Fish Consumption Not Assessed
Primary Contact Recreation Not Assessed
Secondary Contact Recreation Not Assessed

Chocalog River & Tribs

RI0001002R-04

Waterbody Size: 2.90 M

Classification: A

Chocalog River and tributaries. Burrillville

Use Description Use Attainment Status

Fish and Wildlife habitat Not Assessed
Fish Consumption Not Assessed
Primary Contact Recreation Not Assessed
Secondary Contact Recreation Not Assessed

Clear River & Tribs

RI0001002R-05A

Waterbody Size: 2.44 M

Classification: A

Clear River and tributaries from Wallum Lake to approximately 3/4 miles downstream. Burrillville

 Use Description
 Use Attainment Status

 Fish and Wildlife habitat
 Not Assessed

 Fish Consumption
 Not Assessed

 Primary Contact Recreation
 Not Assessed

 Secondary Contact Recreation
 Not Assessed

Final April 1, 2008 Page 3 of 92

Blackstone River Basin

Clear River & Tribs

RI0001002R-05B

Waterbody Size: 1.75 M

Classification: B1

Clear River and tributaries from a point approximately 3/4 mile downstream of Wallum Lake to a point 1/2 mile upstream of Wilson Reservoir. Burrillville

Use Description Use Attainment Status

Fish and Wildlife habitat Not Assessed
Fish Consumption Not Assessed
Primary Contact Recreation Not Assessed
Secondary Contact Recreation Not Assessed

Dry Arm Brook & Tribs

RI0001002R-06

Waterbody Size: 3.27 M

Classification: B

Dry Arm Brook and tributaries. Burrillville

Use Description

Use Attainment Status

Fish and Wildlife habitat

Not Assessed
Fish Consumption

Not Assessed
Primary Contact Recreation

Not Assessed
Secondary Contact Recreation

Not Assessed

Mowry Paine Brook & Tribs RI0001002R-07

7 '

Waterbody Size: 5.32 M

Classification: B

Mowry Paine Brook and tributaries. Glocester

Use Description

Use Attainment Status

Fish and Wildlife habitat Not Assessed
Fish Consumption Not Assessed
Primary Contact Recreation Not Assessed
Secondary Contact Recreation Not Assessed

Saunders Brook & Tribs

RI0001002R-12

Waterbody Size: 5.29 M

Classification: B

Saunders Brook and tributaries. Glocester

Use Description

Use Attainment Status

Fish and Wildlife habitat Not Assessed
Fish Consumption Not Assessed
Primary Contact Recreation Not Assessed
Secondary Contact Recreation Not Assessed

Tarkiln Brook & Tribs

RI0001002R-13A

Waterbody Size: 5.98 M

Classification: B

Headwaters of Tarkiln Brook and tributaries to Nichols Pond. Burrillville, Glocester, North Smithfield

Use Description Use Attainment Status

Fish and Wildlife habitat

Not Assessed
Fish Consumption

Not Assessed
Primary Contact Recreation

Not Assessed
Secondary Contact Recreation

Not Assessed

Final April 1, 2008 Page 4 of 92

Blackstone River Basin			
Tarkiln Brook & Tribs	RI0001002R-13C	Waterbody Size: 1.03 M	Classification: B
Tarkiln Brook from the outlet of Nichols Po	nd to Route 7 crossing, excluding	g Tarkiln Pond. Burrillville, G	locester, North Smithfield
Use Description	Use Attainment St	atus	
Fish and Wildlife habitat	Not Assessed		
Fish Consumption	Not Assessed		
Primary Contact Recreation	Not Assessed		
Secondary Contact Recreation	Not Assessed		
Trout Brook	RI0001002R-14	Waterbody Size: 0.86 M	Classification: B
Trout Brook. North Smithfield			
Use Description	Use Attainment St	atus	
Fish and Wildlife habitat	Not Assessed		
Fish Consumption	Not Assessed		
Primary Contact Recreation	Not Assessed		
Secondary Contact Recreation	Not Assessed		
Herring Brook	RI0001002R-15	Waterbody Size: 0.93 M	Classification: B
Herring Brook. Burrillville			
Use Description	Use Attainment St	atus	
Fish and Wildlife habitat	Not Assessed		
Fish Consumption	Not Assessed		
Primary Contact Recreation	Not Assessed		
Secondary Contact Recreation	Not Assessed		
Iron Mine Brook	RI0001002R-16	Waterbody Size: 1.35 M	Classification: B
Iron Mine Brook. Burrillville			
Use Description	Use Attainment St	atus	
Fish and Wildlife habitat	Not Assessed		
Fish Consumption	Not Assessed		
Primary Contact Recreation	Not Assessed		
Secondary Contact Recreation	Not Assessed		
Leland Brook & Tribs	RI0001002R-17	Waterbody Size: 2.89 M	Classification: B
Leland Brook and tributaries. Burrillville			
Use Description	Use Attainment St	atus	
Fish and Wildlife habitat	Not Assessed		
Fish Consumption	Not Assessed		
Primary Contact Recreation	Not Assessed		
Secondary Contact Recreation	Not Assessed		

Final April 1, 2008 Page 5 of 92

Blackstone River Basin			
Mowry Brook & Tribs Mowry Brook and tributaries. Burrillville	RI0001002R-18	Waterbody Size: 3.02 M	Classification: B
•	TT . A44 *		
Use Description	Use Attainment St	<u>atus </u>	
Fish and Wildlife habitat	Not Assessed		
Fish Consumption	Not Assessed		
Primary Contact Recreation Secondary Contact Recreation	Not Assessed Not Assessed		
Peckham Brook & Tribs		W. 1 1 C. 204M	Cl :C .: D
Peckham Brook and tributaries. Glocester	RI0001002R-19	Waterbody Size: 3.04 M	Classification: B
Use Description	Use Attainment St	atus	
Fish and Wildlife habitat	Not Assessed		
Fish Consumption	Not Assessed		
Primary Contact Recreation	Not Assessed		
Secondary Contact Recreation	Not Assessed		
Stingo Brook & Tribs	RI0001002R-20	Waterbody Size: 5.71 M	Classification: B
Stingo Brook and tributaries. Glocester	111000100211 20	•	
Use Description	Use Attainment St	atus	
Fish and Wildlife habitat	Not Assessed		
Fish Consumption	Not Assessed		
Primary Contact Recreation	Not Assessed		
Secondary Contact Recreation	Not Assessed		
Tucker Brook & Tribs	RI0001002R-21	Waterbody Size: 2.31 M	Classification: B
Tucker Brook and tributaries. Burrillville			
Use Description	Use Attainment St	atus	
Fish and Wildlife habitat	Not Assessed		
Fish Consumption	Not Assessed		
Primary Contact Recreation	Not Assessed		
Secondary Contact Recreation	Not Assessed		
Sucker Brook & Tribs	RI0001002R-22	Waterbody Size: 3.40 M	Classification: B
Sucker Brook and tributaries. Burrillville, G	locester		
Use Description	Use Attainment St	atus	
Fish and Wildlife habitat	Not Assessed		
Fish Consumption	Not Assessed		
Primary Contact Recreation	Not Assessed		
Secondary Contact Recreation	Not Assessed		

Final April 1, 2008 Page 6 of 92

Blackstone River Basin			
Dawley Brook	RI0001002R-23	Waterbody Size: 1.01 M	Classification: B
Dawley Brook. North Smithfield			
Use Description	Use Attainment St	tatus	
Fish and Wildlife habitat	Not Assessed		
Fish Consumption	Not Assessed		
Primary Contact Recreation	Not Assessed		
Secondary Contact Recreation	Not Assessed		
Rankin Brook	RI0001002R-24	Waterbody Size: 1.52 M	Classification: B
Rankin Brook. North Smithfield			
Use Description	Use Attainment St	eatus	
Fish and Wildlife habitat	Not Assessed		
Fish Consumption	Not Assessed		
Primary Contact Recreation	Not Assessed		
Secondary Contact Recreation	Not Assessed		
Bettey Brook	RI0001002R-25	Waterbody Size: 1.13 M	Classification: B
Bettey Brook. Burrillville			
Use Description	Use Attainment St	tatus	
Fish and Wildlife habitat	Not Assessed		
Fish Consumption	Not Assessed		
Primary Contact Recreation	Not Assessed		
Secondary Contact Recreation	Not Assessed		
Hemlock Brook	RI0001002R-26	Waterbody Size: 0.86 M	Classification: A
Hemlock Brook. Burrillville, RI/ Dougla	s, MA		
Use Description	Use Attainment St	atus	
Fish and Wildlife habitat	Not Assessed		
Fish Consumption	Not Assessed		
Primary Contact Recreation	Not Assessed		
Secondary Contact Recreation	Not Assessed		
Card Machine Brook	RI0001002R-27	Waterbody Size: 0.63 M	Classification: A
Card Machine Brook. Burrillville, RI/ Uz	sbridge, MA		
Use Description	Use Attainment St	tatus	
Fish and Wildlife habitat	Not Assessed		
Fish Consumption	Not Assessed		
Primary Contact Recreation	Not Assessed		
Secondary Contact Recreation	Not Assessed		

Final April 1, 2008 Page 7 of 92

Blackstone River Basin Tribs to Bacon Brook (MA) RI0001002R-28 Waterbody Size: $0.8 \,\mathrm{M}$ Classification: A Tributaries to Bacon Brook (MA). Burrillville, RI/ Uxbridge, MA **Use Attainment Status** Use Description Fish and Wildlife habitat Not Assessed Fish Consumption Not Assessed Primary Contact Recreation Not Assessed Secondary Contact Recreation Not Assessed Tribs to Wilson Reservoir Waterbody Size: 2.38 M Classification: B RI0001002R-29 Tributaries to Wilson Reservoir. Burrillville **Use Description** Use Attainment Status Fish and Wildlife habitat Not Assessed Fish Consumption Not Assessed Primary Contact Recreation Not Assessed Secondary Contact Recreation Not Assessed **Tribs to Burlingame** RI0001002R-30 Waterbody Size: 2.29 M Classification: B Reservoir Tributaries to Burlingame Reservoir. Glocester **Use Description** Use Attainment Status Fish and Wildlife habitat Not Assessed Fish Consumption Not Assessed Primary Contact Recreation Not Assessed Secondary Contact Recreation Not Assessed Tribs to Echo Lake (Pascoag RI0001002R-31 Waterbody Size: 1.52 M Classification: B Reservoir) Tributaries to Echo Lake (Pascoag Reservoir). Burrillville, Glocester **Use Description** Use Attainment Status Fish and Wildlife habitat Not Assessed Fish Consumption Not Assessed Primary Contact Recreation Not Assessed Secondary Contact Recreation Not Assessed Tribs to Shingle Mill Pond Waterbody Size: 1.34 M Classification: B RI0001002R-34 Tributaries to Shingle Mill Pond. Glocester **Use Description** Use Attainment Status Fish and Wildlife habitat Not Assessed Fish Consumption Not Assessed Primary Contact Recreation Not Assessed Secondary Contact Recreation Not Assessed

Final April 1, 2008 Page 8 of 92

Blackstone River Basin **Tribs to Spring Grove Pond** RI0001002R-35 Waterbody Size: 0.98 M Classification: B Tributaries to Spring Grove Pond. Glocester **Use Description Use Attainment Status** Fish and Wildlife habitat Not Assessed Fish Consumption Not Assessed Not Assessed Primary Contact Recreation Secondary Contact Recreation Not Assessed Tribs to Nichols Pond Waterbody Size: 2.71 M Classification: B RI0001002R-36 Tributaries to Nichols Pond. Burrillville, North Smithfield **Use Description** Use Attainment Status Fish and Wildlife habitat Not Assessed Fish Consumption Not Assessed Primary Contact Recreation Not Assessed Secondary Contact Recreation Not Assessed Tribs to Slatersville Reservoir RI0001002R-37 Waterbody Size: 3.71 M Classification: B Tributaries to Slatersville Reservoir. Burrillville Use Attainment Status Use Description Fish and Wildlife habitat Not Assessed Fish Consumption Not Assessed Not Assessed Primary Contact Recreation Secondary Contact Recreation Not Assessed Unnamed tributaries to the Waterbody Size: 5.74 M Classification: B RI0001002R-38 confluence with Branch River Unnamed tributaries through Black Hut Management Area to confluence with Branch River in Glendale. Burrillville **Use Description Use Attainment Status** Fish and Wildlife habitat Not Assessed Fish Consumption Not Assessed Not Assessed Primary Contact Recreation Secondary Contact Recreation Not Assessed Todd's Pond Waterbody Size: 12.7 A Classification: A RI0001003L-03 Todd's Pond. North Smithfield Use Attainment Status Use Description Fish and Wildlife habitat Not Assessed Fish Consumption Not Assessed Primary Contact Recreation Not Assessed

Final April 1, 2008 Page 9 of 92

Not Assessed

Secondary Contact Recreation

Blackstone River Basin			
Social Pond	RI0001003L-05	Waterbody Size: 7.1 A	Classification: B
Social Pond. Woonsocket			
Use Description	Use Attainment St	atus	
Fish and Wildlife habitat	Not Assessed		
Fish Consumption	Not Assessed		
Primary Contact Recreation	Not Assessed		
Secondary Contact Recreation	Not Assessed		
Cherry Brook & Tribs	RI0001003R-02	Waterbody Size: 3.13 M	Classification: B
Cherry Brook and tributaries. North Smithfie	eld, Woonsocket		
Use Description	Use Attainment St	atus	
Fish and Wildlife habitat	Not Assessed		
Fish Consumption	Not Assessed		
Primary Contact Recreation	Not Assessed		
Secondary Contact Recreation	Not Assessed		
Scott Brook & Tribs	RI0001003R-05	Waterbody Size: 3.25 M	Classification: A
Scott Brook and tributaries. Cumberland			
Use Description	Use Attainment St	atus	
Fish and Wildlife habitat	Not Assessed		
Fish Consumption	Not Assessed		
Primary Contact Recreation	Not Assessed		
Secondary Contact Recreation	Not Assessed		
West Sneech Brook & Tribs	RI0001003R-06	Waterbody Size: 2.07 M	Classification: B
West Sneech Brook and tributaries. Cumberl	and		
Use Description	Use Attainment St	atus	
Fish and Wildlife habitat	Not Assessed		
Fish Consumption	Not Assessed		
Primary Contact Recreation	Not Assessed		
Secondary Contact Recreation	Not Assessed		
Monastery Brook & Tribs	RI0001003R-07	Waterbody Size: 2.33 M	Classification: B
Monastery Brook and tributaries. Cumberlan	d		
Use Description	Use Attainment St	atus	
Fish and Wildlife habitat	Not Assessed		
Fish Consumption	Not Assessed		
Primary Contact Recreation	Not Assessed		
Secondary Contact Recreation	Not Assessed		

Final April 1, 2008 Page 10 of 92

Blackstone River Basin

Unnamed Tribs to Blackstone River #1

RI0001003R-08

Waterbody Size: 2.37 M

Classification: B

Unnamed Tributaries to Blackstone River #1. Woonsocket

Use Description	Use Attainment Status
Fish and Wildlife habitat	Not Assessed
Fish Consumption	Not Assessed
Primary Contact Recreation	Not Assessed
Secondary Contact Recreation	Not Assessed

Unnamed Tribs to Blackstone River #2

RI0001003R-09

Waterbody Size: 1.19 M

Classification: B

Unnamed Tributaries to Blackstone River #2. Woonsocket, North Smithfield

Use Description	Use Attainment Status
Fish and Wildlife habitat	Not Assessed
Fish Consumption	Not Assessed
Primary Contact Recreation	Not Assessed
Secondary Contact Recreation	Not Assessed

Unnamed Tribs to Blackstone River #3

RI0001003R-10

Waterbody Size: 2.59 M

Classification: B

Unnamed Tributaries to Blackstone River #3. Cumberland, Woonsocket

Use Description	Use Attainment Status
Fish and Wildlife habitat	Not Assessed
Fish Consumption	Not Assessed
Primary Contact Recreation	Not Assessed
Secondary Contact Recreation	Not Assessed

Unnamed Tribs to Blackstone River #4

RI0001003R-11

Waterbody Size: 0.72 M

Classification: B

Unnamed Tributaries to Blackstone River #4. Lincoln

Use Description	Use Attainment Status
Fish and Wildlife habitat	Not Assessed
Fish Consumption	Not Assessed
Primary Contact Recreation	Not Assessed
Secondary Contact Recreation	Not Assessed

Unnamed Tribs to Blackstone River #5

RI0001003R-12

Waterbody Size: 1.31 M

Classification: B

Unnamed Tributaries to Blackstone River #5. Lincoln

Use Description	Use Attainment Status
Fish and Wildlife habitat	Not Assessed
Fish Consumption	Not Assessed
Primary Contact Recreation	Not Assessed
Secondary Contact Recreation	Not Assessed

Final April 1, 2008 Page 11 of 92

Blackstone River Basin **Unnamed Trib to Blackstone** RI0001003R-13 Waterbody Size: 0.59 M Classification: B River #6 Unnamed Tributary to Blackstone River #6. Cumberland **Use Description** Use Attainment Status Fish and Wildlife habitat Not Assessed Fish Consumption Not Assessed Primary Contact Recreation Not Assessed Secondary Contact Recreation Not Assessed **Handy Pond Tributary** RI0001003R-14 Waterbody Size: 1.1 M Classification: B Handy Pond Tributary. Lincoln **Use Description** Use Attainment Status Fish and Wildlife habitat Not Assessed Fish Consumption Not Assessed Primary Contact Recreation Not Assessed Secondary Contact Recreation Not Assessed **Unnamed Trib to Blackstone** RI0001003R-15 Waterbody Size: 0.52 M Classification: B River #7 Unnamed Tributary to Blackstone River #7. North Smithfield **Use Description Use Attainment Status** Fish and Wildlife habitat Not Assessed Fish Consumption Not Assessed Primary Contact Recreation Not Assessed Secondary Contact Recreation Not Assessed Mussey Brook Waterbody Size: 0.68 M Classification: B RI0001003R-16 Mussey Brook. Lincoln Use Description Use Attainment Status Fish and Wildlife habitat Not Assessed Fish Consumption Not Assessed Primary Contact Recreation Not Assessed Secondary Contact Recreation Not Assessed Woonsocket Reservoir #3 RI0001004L-01 Waterbody Size: 251 A Classification: AA Woonsocket Reservoir #3. North Smithfield, Smithfield **Use Description** Use Attainment Status Fish and Wildlife habitat Not Assessed

Final April 1, 2008 Page 12 of 92

Not Assessed

Not Assessed

Not Assessed

Not Assessed

Fish Consumption

Primary Contact Recreation

Public Drinking Water Supply

Secondary Contact Recreation

Blackstone River Basin Woonsocket Reservoir #2

RI0001004L-03 Waterbody Size: 2.25 A Classification: AA

Classification: AA

Woonsocket Reservoir #2. North Smithfield

Use Description	Use Attainment Status	
Fish and Wildlife habitat	Not Assessed	
Fish Consumption	Not Assessed	
Primary Contact Recreation	Not Assessed	
Public Drinking Water Supply	Not Assessed	
Secondary Contact Recreation	Not Assessed	

Laporte's Pond RI0001004L-04 Waterbody Size: 4.56 A Classification: A

Laporte's Pond. Lincoln

Use Description	Use Attainment Status
Fish and Wildlife habitat	Not Assessed
Fish Consumption	Not Assessed
Primary Contact Recreation	Not Assessed
Secondary Contact Recreation	Not Assessed

Spring Brook & Tribs RI0001004R-02 Waterbody Size: 1.92 M

Spring Brook and tributaries. North Smithfield

Use Attainment Status	
Not Assessed	
	Not Assessed Not Assessed Not Assessed Not Assessed

Tribs to Woonsocket RI0001004R-03 Waterbody Size: 0.29 M Classification: AA **Reservoir #3**

Tributaries to Woonsocket Reservoir #3. North Smithfield

Use Description	Use Attainment Status
Fish and Wildlife habitat	Not Assessed
Fish Consumption	Not Assessed
Primary Contact Recreation	Not Assessed
Public Drinking Water Supply	Not Assessed
Secondary Contact Recreation	Not Assessed

Final April 1, 2008 Page 13 of 92

Blackstone River Basin			
Tribs to Sneech Pond	RI0001005R-01	Waterbody Size: 0.76 M	Classification: AA
Tributaries to Sneech Pond. Cumberland			
Use Description	Use Attainment St	atus	
Fish and Wildlife habitat	Not Assessed	<u> </u>	
Fish Consumption	Not Assessed		
Primary Contact Recreation	Not Assessed		
Public Drinking Water Supply	Not Assessed		
Secondary Contact Recreation	Not Assessed		
Little Pond (Cumberland)	RI0001006L-09	Waterbody Size: 9.7 A	Classification: AA
Little Pond. Cumberland			
Use Description	Use Attainment St	atus	
Fish and Wildlife habitat	Not Assessed		
Fish Consumption	Not Assessed		
Primary Contact Recreation	Not Assessed		
Public Drinking Water Supply	Not Assessed		
Secondary Contact Recreation	Not Assessed		
Indian Brook	RI0001006R-05	Waterbody Size: 0.88 M	Classification: AA
Indian Brook. Cumberland			
Use Description	Use Attainment St	atus	
Fish and Wildlife habitat	Not Assessed		
Fish Consumption	Not Assessed		
Primary Contact Recreation	Not Assessed		
Public Drinking Water Supply	Not Assessed		
Secondary Contact Recreation	Not Assessed		
Catamint Brook	RI0001006R-07	Waterbody Size: 1.96 M	Classification: AA
Catamint Brook. Cumberland			
Use Description	Use Attainment St	atus	
Fish and Wildlife habitat	Not Assessed		
Fish Consumption	Not Assessed		
Primary Contact Recreation	Not Assessed		
Public Drinking Water Supply	Not Assessed		
Secondary Contact Recreation	Not Assessed		

Final April 1, 2008 Page 14 of 92

Blackstone River Basin

Sylvyns Brook

RI0001006R-09

Waterbody Size: 1.98 M

Classification: AA

Sylvyns Brook. Cumberland

Use Description

Use Attainment Status

Fish and Wildlife habitat

Not Assessed
Fish Consumption

Not Assessed
Primary Contact Recreation

Not Assessed
Public Drinking Water Supply

Not Assessed
Secondary Contact Recreation

Not Assessed

Not Assessed

Unnamed Trib to Diamond

RI0001006R-10

Waterbody Size: 0.38 M

Classification: AA

Hill Reservoir

Unnamed Tributary to Diamond Hill Reservoir. Cumberland

Use Description	Use Attainment Status	
Fish and Wildlife habitat	Not Assessed	
Fish Consumption	Not Assessed	
Primary Contact Recreation	Not Assessed	
Public Drinking Water Supply	Not Assessed	
Secondary Contact Recreation	Not Assessed	

Unnamed Tribs to Arnold Mills Reservoir

RI0001006R-11

Waterbody Size: 0.96 M

Classification: AA

TVIIIIS TRESET VOIT

Unnamed Tributaries to Arnold Mills Reservoir. Cumberland

Use Description	Use Attainment Status
Fish and Wildlife habitat	Not Assessed
Fish Consumption	Not Assessed
Primary Contact Recreation	Not Assessed
Public Drinking Water Supply	Not Assessed
Secondary Contact Recreation	Not Assessed

Tribs to Bungay Brook & Swamp (Wrentham, MA)

RI0001006R-12

Waterbody Size: 0.9 M

Classification: A

Tributaries to Bungay Brook and Swamp. Wrentham, MA

Use Description	Use Attainment Status
Fish and Wildlife habitat	Not Assessed
Fish Consumption	Not Assessed
Primary Contact Recreation	Not Assessed
Secondary Contact Recreation	Not Assessed

Final April 1, 2008 Page 15 of 92

Coastal Waters				
Creamer Pond	RI0010031L-01	Waterbody Size: 9.02	A Classif	ication: A
Creamer Pond. Tiverton				
Use Description	Use Attainment St	atus		
Fish and Wildlife habitat	Not Assessed			
Fish Consumption	Not Assessed			
Primary Contact Recreation	Not Assessed			
Secondary Contact Recreation	Not Assessed			
Borden Brook & Tribs	RI0010031R-01	Waterbody Size: 7	M Classit	ication: A
Borden Brook and tributaries. Tiverton				
Use Description	Use Attainment St	atus		
Fish and Wildlife habitat	Not Assessed			
Fish Consumption	Not Assessed			
Primary Contact Recreation	Not Assessed			
Public Drinking Water Supply	Not Assessed			
Secondary Contact Recreation	Not Assessed			
Little Creek	RI0010031R-02	Waterbody Size: 3.1	M Classit	ication: B
Little Creek. Portsmouth, Middletown				
Use Description	Use Attainment St	atus		
Fish and Wildlife habitat	Not Assessed			
Fish Consumption	Not Assessed			
Primary Contact Recreation	Not Assessed			
Secondary Contact Recreation	Not Assessed			
Pachet Brook	RI0010031R-03	Waterbody Size: 0.78	M Classif	ication: A
Pachet Brook. Little Compton, Tiverton				
Use Description	Use Attainment St	atus		
Fish and Wildlife habitat	Not Assessed			
Fish Consumption	Not Assessed			
Primary Contact Recreation	Not Assessed			
Public Drinking Water Supply	Not Assessed			
Secondary Contact Recreation	Not Assessed			
Sin & Flesh Brook and Tribs	8 RI0010031R-05A	Waterbody Size: 4.5	M Classif	ication: B
Sin & Flesh Brook and tributaries from head				
Use Description	Use Attainment St	atus		
Fish and Wildlife habitat	Not Assessed	<u>—</u>		
Fish Consumption	Not Assessed			
Primary Contact Recreation	Not Assessed			
Secondary Contact Recreation	Not Assessed			

Final April 1, 2008 Page 16 of 92

Coastal Waters

Unnamed Trib #1 to Sakonnet River

RI0010031R-07

Waterbody Size: 0.75 M

Classification: A

Unnamed Tributary #1 to Sakonnet River. Portsmouth

Use Description	Use Attainment Status
Fish and Wildlife habitat	Not Assessed
Fish Consumption	Not Assessed
Primary Contact Recreation	Not Assessed
Secondary Contact Recreation	Not Assessed

Unnamed Trib #2 to Sakonnet River

RI0010031R-08

Waterbody Size: 0.79 M

Classification: A

Unnamed Tributary #2 to Sakonnet River. Portsmouth

Use Description	Use Attainment Status
Fish and Wildlife habitat	Not Assessed
Fish Consumption	Not Assessed
Primary Contact Recreation	Not Assessed
Secondary Contact Recreation	Not Assessed

Unnamed Trib #3 to Sakonnet River

RI0010031R-09

Waterbody Size: 0.69 M

Classification: A

Unnamed Tributary #3 to Sakonnet River. Portsmouth

Use Description	Use Attainment Status
Fish and Wildlife habitat	Not Assessed
Fish Consumption	Not Assessed
Primary Contact Recreation	Not Assessed
Secondary Contact Recreation	Not Assessed

Unnamed Trib #4 to Sakonnet River

RI0010031R-10

Waterbody Size: 1.15 M

Classification: A

Unnamed Tributary #4 to Sakonnet River. Portsmouth

Use Description	Use Attainment Status
Fish and Wildlife habitat	Not Assessed
Fish Consumption	Not Assessed
Primary Contact Recreation	Not Assessed
Secondary Contact Recreation	Not Assessed

Unnamed Trib #5 to Sakonnet River

RI0010031R-11

Waterbody Size: 0.67 M

Classification: A

Unnamed Tributary #5 to Sakonnet River. Portsmouth

Use Description	Use Attainment Status
Fish and Wildlife habitat	Not Assessed
Fish Consumption	Not Assessed
Primary Contact Recreation	Not Assessed
Secondary Contact Recreation	Not Assessed

Final April 1, 2008 Page 17 of 92

Coastal Waters

Unnamed Trib #6 to Sakonnet River

RI0010031R-12

Waterbody Size: 0.42 M

Classification: A

Unnamed Tributary #6 to Sakonnet River. Portsmouth

Use Description	Use Attainment Status
Fish and Wildlife habitat	Not Assessed
Fish Consumption	Not Assessed
Primary Contact Recreation	Not Assessed
Secondary Contact Recreation	Not Assessed

Unnamed Trib #7 to Sakonnet River

RI0010031R-13

Waterbody Size: 0.26 M

Classification: A

Unnamed Tributary #7 to Sakonnet River. Tiverton

Use Description	Use Attainment Status
Fish and Wildlife habitat	Not Assessed
Fish Consumption	Not Assessed
Primary Contact Recreation	Not Assessed
Secondary Contact Recreation	Not Assessed

Unnamed Trib #8 to Sakonnet River

RI0010031R-14

Waterbody Size: 0.24 M

Classification: A

Unnamed Tributary #8 to Sakonnet River. Tiverton

Use Description	Use Attainment Status
Fish and Wildlife habitat	Not Assessed
Fish Consumption	Not Assessed
Primary Contact Recreation	Not Assessed
Secondary Contact Recreation	Not Assessed

Unnamed Trib #9 to Sakonnet River

RI0010031R-15

Waterbody Size: 0.63 M

Classification: A

Unnamed Tributary #9 to Sakonnet River. Little Compton

Use Description	Use Attainment Status
Fish and Wildlife habitat	Not Assessed
Fish Consumption	Not Assessed
Primary Contact Recreation	Not Assessed
Secondary Contact Recreation	Not Assessed

Unnamed Trib #10 to Sakonnet River

RI0010031R-16

Waterbody Size: 1.54 M

Classification: A

Unnamed Tributary #10 to Sakonnet River. Little Compton

Use Description	Use Attainment Status
Fish and Wildlife habitat	Not Assessed
Fish Consumption	Not Assessed
Primary Contact Recreation	Not Assessed
Secondary Contact Recreation	Not Assessed

Final April 1, 2008 Page 18 of 92

Coastal Waters

Unnamed Trib #11 to Sakonnet River

RI0010031R-17

Waterbody Size: 0.47 M

Classification: A

Unnamed Tributary #11 to Sakonnet River. Little Compton

Use Description	Use Attainment Status
Fish and Wildlife habitat	Not Assessed
Fish Consumption	Not Assessed
Primary Contact Recreation	Not Assessed
Secondary Contact Recreation	Not Assessed

Unnamed Trib #12 to Sakonnet River

RI0010031R-18

Waterbody Size: 0.21 M

Classification: A

Unnamed Tributary #12 to Sakonnet River. Little Compton

Use Description	Use Attainment Status
Fish and Wildlife habitat	Not Assessed
Fish Consumption	Not Assessed
Primary Contact Recreation	Not Assessed
Secondary Contact Recreation	Not Assessed

Tribs to The Cove, Island Park

RI0010031R-19

Waterbody Size: 0.42 M

Classification: A

Tributaries to The Cove, Island Park. Portsmouth

Use Description	Use Attainment Status
Fish and Wildlife habitat	Not Assessed
Fish Consumption	Not Assessed
Primary Contact Recreation	Not Assessed
Secondary Contact Recreation	Not Assessed

Trib to Nonquit Pond

RI0010031R-20

Waterbody Size: 0.38 M

Classification: AA

Tributary to Nonquit Pond. Tiverton

Use Description	Use Attainment Status		
Fish and Wildlife habitat	Not Assessed		
Fish Consumption	Not Assessed		
Primary Contact Recreation	Not Assessed		
Public Drinking Water Supply	Not Assessed		
Secondary Contact Recreation	Not Assessed		

Final April 1, 2008 Page 19 of 92

Coastal Waters			
Tribs to Watson Reservoir	RI0010031R-21	Waterbody Size: 1.97 M	Classification: AA
Tributaries to Watson Reservoir. Little Com	pton		
Use Description	Use Attainment St	atus	
Fish and Wildlife habitat	Not Assessed		
Fish Consumption	Not Assessed		
Primary Contact Recreation	Not Assessed		
Public Drinking Water Supply	Not Assessed		
Secondary Contact Recreation	Not Assessed		
Lake Conochet/Little Neck Pond	RI0010042L-01	Waterbody Size: 22.9 A	Classification: A
Lake Conochet/Little Neck Pond. Narragan	sett		
Use Description	Use Attainment St	atus	
Fish and Wildlife habitat	Not Assessed		
Fish Consumption	Not Assessed		
Primary Contact Recreation	Not Assessed		
Secondary Contact Recreation	Not Assessed		
Deadman Brook & Tribs	RI0010042R-01	Waterbody Size: 1.45 M	Classification: A
Deadman Brook and tributaries. Narraganse	ett		
Use Description	Use Attainment St	atus	
Fish and Wildlife habitat	Not Assessed		
Fish Consumption	Not Assessed		
Primary Contact Recreation	Not Assessed		
Secondary Contact Recreation	Not Assessed		
Unnamed Trib #1	RI0010042R-02	Waterbody Size: 0.87 M	Classification: A
Unnamed Tributary #1. Narragansett			
Use Description	Use Attainment St	atus	
Fish and Wildlife habitat	Not Assessed		
Fish Consumption	Not Assessed		
Primary Contact Recreation	Not Assessed		
Secondary Contact Recreation	Not Assessed		
Cards Pond	RI0010043E-01	Waterbody Size: 0.06 S	Classification: SA
Cards Pond. South Kingstown			
Use Description	Use Attainment St	atus	
Fish and Wildlife habitat	Not Assessed		
Fish Consumption	Not Assessed		
Primary Contact Recreation	Not Assessed		
Secondary Contact Recreation	Not Assessed		
Shellfish Consumption	Not Assessed		

Final April 1, 2008 Page 20 of 92

Coastal Waters				
Maschaug Pond	RI0010043E-03	Waterbody Size:	0.05 S	Classification: SA
Maschaug Pond. Westerly				
Use Description	Use Attainment St	tatus		
Fish and Wildlife habitat	Not Assessed			
Fish Consumption	Not Assessed			
Primary Contact Recreation	Not Assessed			
Secondary Contact Recreation	Not Assessed			
Shellfish Consumption	Not Assessed			
Hothouse Pond	RI0010043L-01	Waterbody Size:	12.4 A	Classification: A
Hothouse Pond. South Kingstown				
Use Description	Use Attainment St	tatus		
Fish and Wildlife habitat	Not Assessed			
Fish Consumption	Not Assessed			
Primary Contact Recreation	Not Assessed			
Secondary Contact Recreation	Not Assessed			
Cedar Swamp Pond (South Kingstown)	RI0010043L-02	Waterbody Size:	10.1 A	Classification: A
Cedar Swamp Pond. South Kingstown				
Use Description	Use Attainment St	tatus		
Fish and Wildlife habitat	Not Assessed			
Fish Consumption	Not Assessed			
Primary Contact Recreation	Not Assessed			
Secondary Contact Recreation	Not Assessed			
Factory Pond	RI0010043L-03	Waterbody Size:	29.6 A	Classification: A
Factory Pond. South Kingstown				
Use Description	Use Attainment St	tatus		
Fish and Wildlife habitat	Not Assessed			
Fish Consumption	Not Assessed			
Primary Contact Recreation	Not Assessed			
Secondary Contact Recreation	Not Assessed			
Cross Mills Pond	RI0010043L-04	Waterbody Size:	17.1 A	Classification: A
Cross Mills Pond. Charlestown				
Use Description	Use Attainment St	tatus		
Fish and Wildlife habitat	Not Assessed	<u> </u>		
Fish Consumption	Not Assessed			
Primary Contact Recreation	Not Assessed			
Secondary Contact Recreation	Not Assessed			

Final April 1, 2008 Page 21 of 92

Coastal Waters			
Wash Pond	RI0010043L-06	Waterbody Size: 19.2 A	Classification: A
Wash Pond. South Kingstown			
Use Description	Use Attainment S	tatus	
Fish and Wildlife habitat	Not Assessed		
Fish Consumption	Not Assessed		
Primary Contact Recreation	Not Assessed		
Secondary Contact Recreation	Not Assessed		
King Tom Pond	RI0010043L-11	Waterbody Size: 12.8 A	Classification: A
King Tom Pond. Charlestown			
Use Description	Use Attainment S	tatus	
Fish and Wildlife habitat	Not Assessed		
Fish Consumption	Not Assessed		
Primary Contact Recreation	Not Assessed		
Secondary Contact Recreation	Not Assessed		
Fresh Pond	RI0010043L-12	Waterbody Size: 8.39 A	Classification: A
Fresh Pond. South Kingstown			
Use Description	Use Attainment S	tatus	
Fish and Wildlife habitat	Not Assessed		
Fish Consumption	Not Assessed		
Primary Contact Recreation	Not Assessed		
Secondary Contact Recreation	Not Assessed		
Mill Pond	RI0010043L-13	Waterbody Size: 7.99 A	Classification: A
Mill Pond. South Kingstown			
Use Description	Use Attainment S	tatus	
Fish and Wildlife habitat	Not Assessed		
Fish Consumption	Not Assessed		
Primary Contact Recreation	Not Assessed		
Secondary Contact Recreation	Not Assessed	<u> </u>	
Bull Head Pond	RI0010043L-14	Waterbody Size: 5.56 A	Classification: A
Bull Head Pond. South Kingstown			
Use Description	Use Attainment S	tatus	
Fish and Wildlife habitat	Not Assessed		
Fish Consumption	Not Assessed		
Primary Contact Recreation	Not Assessed		
Secondary Contact Recreation	Not Assessed		

Final April 1, 2008 Page 22 of 92

Coastal Waters			
Perry Pond	RI0010043L-15	Waterbody Size: 5.89 A	Classification: A
Perry Pond. Charlestown			
Use Description	Use Attainment St	atus	
Fish and Wildlife habitat	Not Assessed		
Fish Consumption	Not Assessed		
Primary Contact Recreation	Not Assessed		
Secondary Contact Recreation	Not Assessed		
Garden Pond	RI0010043L-16	Waterbody Size: 12.4 A	Classification: A
Garden Pond. Charlestown			
Use Description	Use Attainment St	atus	
Fish and Wildlife habitat	Not Assessed		
Fish Consumption	Not Assessed		
Primary Contact Recreation	Not Assessed		
Secondary Contact Recreation	Not Assessed		
West Pond	RI0010043L-17	Waterbody Size: 11.7 A	Classification: A
West Pond. Charlestown			
Use Description	Use Attainment St	atus	
Fish and Wildlife habitat	Not Assessed		
Fish Consumption	Not Assessed		
Primary Contact Recreation	Not Assessed		
Secondary Contact Recreation	Not Assessed		
Little Maschaug Pond	RI0010043L-18	Waterbody Size: 11.7 A	Classification: A
Little Maschaug Pond. Westerly			
Use Description	Use Attainment St	atus	
Fish and Wildlife habitat	Not Assessed		
Fish Consumption	Not Assessed		
Primary Contact Recreation	Not Assessed		
Secondary Contact Recreation	Not Assessed		
Cross Mills Stream & Tribs	RI0010043R-01	Waterbody Size: 0.76 M	Classification: A
Cross Mills Stream and tributaries. Charlesto	own		
Use Description	Use Attainment St	atus	
Fish and Wildlife habitat	Not Assessed		
Fish Consumption	Not Assessed		
Primary Contact Recreation	Not Assessed		
Secondary Contact Recreation	Not Assessed		

Final April 1, 2008 Page 23 of 92

Coastal Waters			
Mill Pond to Card Pond Mill Pond to Card Pond. South Kingstown	RI0010043R-03	Waterbody Size: 2.44 M	Classification: A
Use Description	Use Attainment Si	tatus	
Fish and Wildlife habitat	Not Assessed		
Fish Consumption	Not Assessed		
Primary Contact Recreation	Not Assessed		
Secondary Contact Recreation	Not Assessed		
Quonochontaug Brook	RI0010043R-05	Waterbody Size: 1.21 M	Classification: A
Quonochontaug Brook. Westerly			
Use Description	Use Attainment Si	atus	
Fish and Wildlife habitat	Not Assessed		
Fish Consumption	Not Assessed		
Primary Contact Recreation	Not Assessed		
Secondary Contact Recreation	Not Assessed		
Browns Brook	RI0010043R-06	Waterbody Size: 1.60 M	Classification: A
Browns Brook. South Kingstown			
Use Description	Use Attainment Si	atus	
Fish and Wildlife habitat	Not Assessed		
Fish Consumption	Not Assessed		
Primary Contact Recreation	Not Assessed		
Secondary Contact Recreation	Not Assessed		
Smelt Brook & Tribs	RI0010043R-07	Waterbody Size: 1.18 M	Classification: A
Smelt Brook and tributaries. South Kingsto	own		
Use Description	Use Attainment St	tatus	
Fish and Wildlife habitat	Not Assessed		
Fish Consumption	Not Assessed		
Primary Contact Recreation	Not Assessed		
Secondary Contact Recreation	Not Assessed		
Unnamed Trib #1 to Point Judith Pond	RI0010043R-08	Waterbody Size: 0.37 M	Classification: A
Unnamed Tributary #1 to Point Judith Pond	l. Narragansett		
Use Description	Use Attainment Si	atus	
Fish and Wildlife habitat	Not Assessed		
Fish Consumption	Not Assessed		
Primary Contact Recreation	Not Assessed		

Final April 1, 2008 Page 24 of 92

Not Assessed

Secondary Contact Recreation

Coastal Waters

Unnamed Trib #2 to Point Judith Pond

RI0010043R-09

Waterbody Size: 0.37 M

Classification: A

Unnamed Tributary #2 to Point Judith Pond. Narragansett

Use Description	Use Attainment Status
Fish and Wildlife habitat	Not Assessed
Fish Consumption	Not Assessed
Primary Contact Recreation	Not Assessed
Secondary Contact Recreation	Not Assessed

Unnamed Trib #3 to Point Judith Pond

RI0010043R-10

Waterbody Size: 0.63 M

Classification: A

Unnamed Tributary #3 to Point Judith Pond. Narragansett

Use Description	Use Attainment Status
Fish and Wildlife habitat	Not Assessed
Fish Consumption	Not Assessed
Primary Contact Recreation	Not Assessed
Secondary Contact Recreation	Not Assessed

Unnamed Trib #4 to Point Judith Pond

RI0010043R-11

Waterbody Size: 0.81 M

Classification: A

Unnamed Tributary #4 to Point Judith Pond. South Kingstown

Use Description	Use Attainment Status
Fish and Wildlife habitat	Not Assessed
Fish Consumption	Not Assessed
Primary Contact Recreation	Not Assessed
Secondary Contact Recreation	Not Assessed

King Tom Pond Stream

RI0010043R-12

Waterbody Size: 0.83 M

Classification: A

King Tom Pond Stream. Charlestown

Use Description	Use Attainment Status
Fish and Wildlife habitat	Not Assessed
Fish Consumption	Not Assessed
Primary Contact Recreation	Not Assessed
Secondary Contact Recreation	Not Assessed

Unnamed Trib #1 to Quonochontaug Pond

RI0010043R-13

Waterbody Size: 0.31 M

Classification: A

Unnamed Tributary #1 to Quonochontaug Pond. Charlestown

Use Description	Use Attainment Status
Fish and Wildlife habitat	Not Assessed
Fish Consumption	Not Assessed
Primary Contact Recreation	Not Assessed
Secondary Contact Recreation	Not Assessed

Final April 1, 2008 Page 25 of 92

Coastal Waters

Unnamed Trib #2 to Quonochontaug Pond

RI0010043R-14

Waterbody Size: 0.51 M

Classification: A

Unnamed Tributary #2 to Quonochontaug Pond. Charlestown

Use Description	Use Attainment Status
Fish and Wildlife habitat	Not Assessed
Fish Consumption	Not Assessed
Primary Contact Recreation	Not Assessed
Secondary Contact Recreation	Not Assessed

Unnamed Trib #3 to Quonochontaug Pond

RI0010043R-15

Waterbody Size: 0.53 M

Classification: A

Unnamed Tributary #3 to Quonochontaug Pond. Charlestown, Westerly

Use Description	Use Attainment Status
Fish and Wildlife habitat	Not Assessed
Fish Consumption	Not Assessed
Primary Contact Recreation	Not Assessed
Secondary Contact Recreation	Not Assessed

Unnamed Trib #4 to Quonochontaug Pond

RI0010043R-16

Waterbody Size: 0.35 M

Classification: A

Unnamed Tributary #4 to Quonochontaug Pond. Westerly

Use Description	Use Attainment Status
Fish and Wildlife habitat	Not Assessed
Fish Consumption	Not Assessed
Primary Contact Recreation	Not Assessed
Secondary Contact Recreation	Not Assessed

Unnamed Trib #5 to Quonochontaug Pond

RI0010043R-17

Waterbody Size: 0.76 M

Classification: A

Unnamed Tributary #5 to Quonochontaug Pond. Westerly

Use Description	Use Attainment Status
Fish and Wildlife habitat	Not Assessed
Fish Consumption	Not Assessed
Primary Contact Recreation	Not Assessed
Secondary Contact Recreation	Not Assessed

Unnamed Trib #6 to Quonochontaug Pond

RI0010043R-18

Waterbody Size: 0.29 M

Classification: A

Unnamed Tributary #6 to Quonochontaug Pond. Charlestown

Use Description	Use Attainment Status
Fish and Wildlife habitat	Not Assessed
Fish Consumption	Not Assessed
Primary Contact Recreation	Not Assessed
Secondary Contact Recreation	Not Assessed

Final April 1, 2008 Page 26 of 92

Coastal Waters **Sprague Pond** RI0010044L-04 Waterbody Size: 6.33 A Classification: A Sprague Pond. Narragansett Use Description **Use Attainment Status** Fish and Wildlife habitat Not Assessed Fish Consumption Not Assessed Not Assessed Primary Contact Recreation Not Assessed Secondary Contact Recreation **Unnamed Trib to Carr Pond** RI0010044R-04 Waterbody Size: 2.25 M Classification: B Unnamed Tributary to Carr Pond. North Kingstown **Use Description** Use Attainment Status Fish and Wildlife habitat Not Assessed Fish Consumption Not Assessed Primary Contact Recreation Not Assessed Secondary Contact Recreation Not Assessed **Unnamed Trib #1 to** RI0010044R-05 Waterbody Size: 1.54 M Classification: A **Pettaquamscutt River** Unnamed Tributary #1 to Pettaquamscutt River. North Kingstown **Use Description Use Attainment Status** Fish and Wildlife habitat Not Assessed Fish Consumption Not Assessed Primary Contact Recreation Not Assessed Secondary Contact Recreation Not Assessed **Unnamed Trib #2 to** RI0010044R-06 Waterbody Size: 0.63 M Classification: A **Pettaquamscutt River** Unnamed Tributary #2 to Pettaquamscutt River. North Kingstown **Use Description** Use Attainment Status Fish and Wildlife habitat Not Assessed Fish Consumption Not Assessed Primary Contact Recreation Not Assessed Secondary Contact Recreation Not Assessed **Unnamed Trib #3 to** Waterbody Size: 0.50 M Classification: A RI0010044R-07 **Pettaquamscutt River** Unnamed Tributary #3 to Pettaquamscutt River. North Kingstown **Use Description Use Attainment Status**

Final April 1, 2008 Page 27 of 92

Not Assessed Not Assessed

Not Assessed

Not Assessed

Fish and Wildlife habitat

Primary Contact Recreation
Secondary Contact Recreation

Fish Consumption

Coastal Waters **Unnamed Trib #4 to** RI0010044R-08 Waterbody Size: 0.42 M Classification: A **Pettaquamscutt River** Unnamed Tributary #4 to Pettaquamscutt River. North Kingstown **Use Description Use Attainment Status** Fish and Wildlife habitat Not Assessed Fish Consumption Not Assessed Primary Contact Recreation Not Assessed Secondary Contact Recreation Not Assessed **Unnamed Trib #5 to** RI0010044R-09 Waterbody Size: 0.44 M Classification: A **Pettaquamscutt River** Unnamed Tributary #5 to Pettaquamscutt River. North Kingstown **Use Description** Use Attainment Status Fish and Wildlife habitat Not Assessed Fish Consumption Not Assessed Primary Contact Recreation Not Assessed Secondary Contact Recreation Not Assessed **Sprague Brook** Waterbody Size: 0.93 M Classification: A RI0010044R-11 Sprague Brook. Narragansett **Use Description** Use Attainment Status Fish and Wildlife habitat Not Assessed Fish Consumption Not Assessed Primary Contact Recreation Not Assessed Secondary Contact Recreation Not Assessed **Peace Dale Reservoir** Waterbody Size: 11.7 A Classification: B RI0010045L-03 Peace Dale Reservoir. South Kingstown Use Description Use Attainment Status Fish and Wildlife habitat Not Assessed Fish Consumption Not Assessed Primary Contact Recreation Not Assessed Secondary Contact Recreation Not Assessed Fresh Meadow Brook & RI0010045R-01 Waterbody Size: 6.01 M Classification: B **Tribs** Fresh Meadow Brook & tributaries. South Kingstown **Use Description Use Attainment Status** Fish and Wildlife habitat Not Assessed Fish Consumption Not Assessed Primary Contact Recreation Not Assessed

Final April 1, 2008 Page 28 of 92

Not Assessed

Secondary Contact Recreation

Coastal Waters			
Unnamed Trib to Lower Saugatucket	RI0010045R-06	Waterbody Size: 0.48 M	Classification: E
Unnamed Tributary to Lower Saugatucket	River. South Kingstown		
Use Description	Use Attainment St	atus	
Fish and Wildlife habitat	Not Assessed		
Fish Consumption	Not Assessed		
Primary Contact Recreation	Not Assessed		
Secondary Contact Recreation	Not Assessed		
Trib to Saugatucket Pond	RI0010045R-07	Waterbody Size: 1.08 M	Classification: B
Tributary to Saugatucket Pond. South King	stown		
Use Description	Use Attainment St	atus	
Fish and Wildlife habitat	Not Assessed		
Fish Consumption	Not Assessed		
Primary Contact Recreation	Not Assessed		
Secondary Contact Recreation	Not Assessed		
Sachem Pond	RI0010046L-03	Waterbody Size: 79.9 A	Classification: A
Sachem Pond. New Shoreham			
Use Description	Use Attainment St	atus	
Fish and Wildlife habitat	Not Assessed		
Fish Consumption	Not Assessed		
Primary Contact Recreation	Not Assessed		
Secondary Contact Recreation	Not Assessed		
Middle Pond	RI0010046L-04	Waterbody Size: 16 A	Classification: A
Middle Pond. New Shoreham			
Use Description	Use Attainment St	atus	
Fish and Wildlife habitat	Not Assessed		
Fish Consumption	Not Assessed		
Primary Contact Recreation	Not Assessed		
Secondary Contact Recreation	Not Assessed		
Clayhead Swamp	RI0010046L-05	Waterbody Size: 6.60 A	Classification: A
Clayhead Swamp. New Shoreham			
Use Description	Use Attainment St	atus	
Fish and Wildlife habitat	Not Assessed		
Fish Consumption	Not Assessed		
Primary Contact Recreation	Not Assessed		
Secondary Contact Recreation	Not Assessed		

Final April 1, 2008 Page 29 of 92

Coastal Waters			
Peckham Pond	RI0010046L-06	Waterbody Size: 5.15 A	Classification: A
Peckham Pond. New Shoreham			
Use Description	Use Attainment St	atus	
Fish and Wildlife habitat	Not Assessed		
Fish Consumption	Not Assessed		
Primary Contact Recreation	Not Assessed		
Secondary Contact Recreation	Not Assessed		
Unnamed Trib #1	RI0010047R-01	Waterbody Size: 0.98 M	Classification: A
Unnamed Tributary #1. Newport			
Use Description	Use Attainment St	atus	
Fish and Wildlife habitat	Not Assessed		
Fish Consumption	Not Assessed		
Primary Contact Recreation	Not Assessed		
Secondary Contact Recreation	Not Assessed		
Unnamed Trib #2	RI0010047R-02	Waterbody Size: 0.36 M	Classification: A
Unnamed Tributary #2. Newport			
Use Description	Use Attainment St	atus	
Fish and Wildlife habitat	Not Assessed		
Fish Consumption	Not Assessed		
Primary Contact Recreation	Not Assessed		
Secondary Contact Recreation	Not Assessed		
Tribs to Almy Pond	RI0010047R-03	Waterbody Size: 0.29 M	Classification: A
Tributaries to Almy Pond. Newport			
Use Description	Use Attainment St	atus	
Fish and Wildlife habitat	Not Assessed		
Fish Consumption	Not Assessed		
Primary Contact Recreation	Not Assessed		
Secondary Contact Recreation	Not Assessed		
Long Pond (Little Compton)	RI0010048L-01	Waterbody Size: 40.9 A	Classification: A
Long Pond. Little Compton			
Use Description	Use Attainment St	atus	
Fish and Wildlife habitat	Not Assessed		
Fish Consumption	Not Assessed		
Primary Contact Recreation	Not Assessed		
Secondary Contact Recreation	Not Assessed		

Final April 1, 2008 Page 30 of 92

Coastal Waters			
Tunipus Pond	RI0010048L-04	Waterbody Size: 48.2 S	Classification: A
Tunipus Pond. Little Compton			
Use Description	Use Attainment St	tatus	
Fish and Wildlife habitat	Not Assessed		
Fish Consumption	Not Assessed		
Primary Contact Recreation	Not Assessed		
Secondary Contact Recreation	Not Assessed		
Dundery Brook	RI0010048R-02A	Waterbody Size: 1.04 M	Classification: B
Dundery Brook headwaters to Meetinghous	se Lane. Little Compton		
Use Description	Use Attainment St	tatus	
Fish and Wildlife habitat	Not Assessed		
Fish Consumption	Not Assessed		
Primary Contact Recreation	Not Assessed		
Secondary Contact Recreation	Not Assessed		
Dundery Brook	RI0010048R-02B	Waterbody Size: 1.1 M	Classification: B1
Dundery Brook from Meetinghouse Lane to	o 1 mile downstream of Meetingho	ouse Lane. Little Compton	
Use Description	Use Attainment St	tatus	
Fish and Wildlife habitat	Not Assessed		
Fish Consumption	Not Assessed		
Primary Contact Recreation	Not Assessed		
Secondary Contact Recreation	Not Assessed		
Tribs East of Cold Brook	RI0010048R-03	Waterbody Size: 6.73 M	Classification: A
Tributaries East of Cold Brook. Little Com	npton		
Use Description	Use Attainment St	atus	
Fish and Wildlife habitat	Not Assessed		
Fish Consumption	Not Assessed		
Primary Contact Recreation	Not Assessed		
Secondary Contact Recreation	Not Assessed		
Sisson Brook	RI0010048R-04	Waterbody Size: 2.50 M	Classification: A
Sisson Brook. Little Compton			
Use Description	Use Attainment St	tatus	
Fish and Wildlife habitat	Not Assessed		
Fish Consumption	Not Assessed		
Primary Contact Recreation	Not Assessed		
Secondary Contact Recreation	Not Assessed		

Final April 1, 2008 Page 31 of 92

Coastal Waters			
Unnamed Trib to Tunipus	RI0010048R-05	Waterbody Size: 2.51 M	Classification: A
Pond			
Unnamed Tributary to Tunipus Pond. Little C	Compton		
Use Description	Use Attainment St	tatus	
Fish and Wildlife habitat	Not Assessed		
Fish Consumption	Not Assessed		
Primary Contact Recreation	Not Assessed		
Secondary Contact Recreation	Not Assessed		
Unnamed Trib #1	RI0010048R-06	Waterbody Size: 1.78 M	Classification: A
Unnamed Tributary #1. Little Compton			
Use Description	Use Attainment St	tatus	
Fish and Wildlife habitat	Not Assessed		
Fish Consumption	Not Assessed		
Primary Contact Recreation	Not Assessed		
Secondary Contact Recreation	Not Assessed		
Unnamed Trib #2	RI0010048R-07	Waterbody Size: 0.34 M	Classification: A
Unnamed Tributary #2. Little Compton			
Use Description	Use Attainment St	atus	
Fish and Wildlife habitat	Not Assessed		
Fish Consumption	Not Assessed		
Primary Contact Recreation	Not Assessed		
Secondary Contact Recreation	Not Assessed		
Tributaries to Briggs Marsh Pond	RI0010048R-08	Waterbody Size: 2.40 M	Classification: A
Tributaries to Briggs Marsh Pond. Little Com	pton		
Use Description	Use Attainment St	tatus	
Fish and Wildlife habitat	Not Assessed		
Fish Consumption	Not Assessed		
Primary Contact Recreation	Not Assessed		
Secondary Contact Recreation	Not Assessed		
Long Pond Tributary	RI0010048R-09	Waterbody Size: 0.50 M	Classification: A
Long Pond Tributary. Little Compton			
Use Description	Use Attainment St	atus	
Fish and Wildlife habitat	Not Assessed		
Fish Consumption	Not Assessed		
Primary Contact Recreation	Not Assessed		
Secondary Contact Recreation	Not Assessed		

Final April 1, 2008 Page 32 of 92

Coastal Waters

Round Pond Tributary RI0010048R-10 Waterbody Size: 0.40 M Classification: A

Round Pond Tributary. Little Compton

Use Description Use Attainment Status

Fish and Wildlife habitat Not Assessed
Fish Consumption Not Assessed
Primary Contact Recreation Not Assessed
Secondary Contact Recreation Not Assessed

Final April 1, 2008 Page 33 of 92

Moshassuck River Basin

Canada Pond RI0003008L-04 Waterbody Size: 17.6 A Classification: B

Canada Pond. North Providence, Providence

 Use Description
 Use Attainment Status

 Fish and Wildlife habitat
 Not Assessed

 Fish Consumption
 Not Assessed

 Primary Contact Recreation
 Not Assessed

 Secondary Contact Recreation
 Not Assessed

Moshassuck River & Tribs RI0003008R-01A Waterbody Size: 12.2 M Classification: B

Moshassuck River headwaters including tributaries, to inlet of Barney Pond. Lincoln

Use DescriptionUse Attainment StatusFish and Wildlife habitatNot AssessedFish ConsumptionNot AssessedPrimary Contact RecreationNot AssessedSecondary Contact RecreationNot Assessed

Moshassuck River & Tribs RI0003008R-01B Waterbody Size: 2.42 M Classification: B

Moshassuck River and tributaries from Barney Pond outlet to first CSO discharge point at Weeden Street Bridge. Lincoln, Central Falls, Pawtucket.

Use DescriptionUse Attainment StatusFish and Wildlife habitatNot AssessedFish ConsumptionNot AssessedPrimary Contact RecreationNot AssessedSecondary Contact RecreationNot Assessed

Threadmill Brook RI0003008R-02 Waterbody Size: 0.47 M Classification: B

Threadmill Brook. Lincoln

Use DescriptionUse Attainment StatusFish and Wildlife habitatNot AssessedFish ConsumptionNot AssessedPrimary Contact RecreationNot AssessedSecondary Contact RecreationNot Assessed

West River & Tribs RI0003008R-03A Waterbody Size: 5.04 M Classification: B

West River headwaters, including tributaries to the inlet of Wenscott Reservoir. Providence, North Providence

 Use Description
 Use Attainment Status

 Fish and Wildlife habitat
 Not Assessed

 Fish Consumption
 Not Assessed

 Primary Contact Recreation
 Not Assessed

 Secondary Contact Recreation
 Not Assessed

Final April 1, 2008 Page 34 of 92

Moshassuck River Basin

Unnamed Tribs to Olney Pond

RI0003008R-04

Waterbody Size: 0.77 M

Classification: B

Unnamed Tributaries to Olney Pond. Lincoln

Use Description	Use Attainment Status
Fish and Wildlife habitat	Not Assessed
Fish Consumption	Not Assessed
Primary Contact Recreation	Not Assessed
Secondary Contact Recreation	Not Assessed

Final April 1, 2008 Page 35 of 92

Narragansett Basin			
Unnamed Tribs to Seekonk	RI0007019R-01	Waterbody Size: 0.82 M	Classification: B
River			
Unnamed Tributaries to Seekonk River. Paw	tucket, Providence		
Use Description	Use Attainment St	atus	
Fish and Wildlife habitat	Not Assessed		
Fish Consumption	Not Assessed		
Primary Contact Recreation	Not Assessed		
Secondary Contact Recreation	Not Assessed		
Posnegansett Pond	RI0007020L-04	Waterbody Size: 13.3 A	Classification: A
Posnegansett Pond. Warwick			
Use Description	Use Attainment St	atus	
Fish and Wildlife habitat	Not Assessed		
Fish Consumption	Not Assessed		
Primary Contact Recreation	Not Assessed		
Secondary Contact Recreation	Not Assessed		
Mussuchuck Creek	RI0007020R-01	Waterbody Size: 1.55 M	Classification: B
Mussuchuck Creek. Barrington			
Use Description	Use Attainment St	atus	
Fish and Wildlife habitat	Not Assessed		
Fish Consumption	Not Assessed		
Primary Contact Recreation	Not Assessed		
Secondary Contact Recreation	Not Assessed		
Annawomscott Brook	RI0007020R-02	Waterbody Size: 3.02 M	Classification: B
Annawomscott Brook. East Providence, Bar	rrington		
Use Description	Use Attainment St	atus	
Fish and Wildlife habitat	Not Assessed		
Fish Consumption	Not Assessed		
Primary Contact Recreation	Not Assessed		
Secondary Contact Recreation	Not Assessed		
Tribs to Echo Lake	RI0007020R-03	Waterbody Size: 1.27 M	Classification: B
Tributaries to Echo Lake. Barrington			
Use Description	Use Attainment St	atus	
Fish and Wildlife habitat	Not Assessed		
Fish Consumption	Not Assessed		
Primary Contact Recreation	Not Assessed		
Secondary Contact Recreation	Not Assessed		

Final April 1, 2008 Page 36 of 92

Narragansett Basin **Unnamed Trib to Lower** RI0007020R-04 Waterbody Size: 0.44 M Classification: B **Providence River** Unnamed Tributary to Lower Providence River. Barrington Use Description Use Attainment Status Fish and Wildlife habitat Not Assessed Fish Consumption Not Assessed Primary Contact Recreation Not Assessed Secondary Contact Recreation Not Assessed Mosskettuash Brook & Tribs RI0007020R-05 Waterbody Size: 2.75 M Classification: B Mosskettuash Brook and tributaries. East Providence Use Description **Use Attainment Status** Fish and Wildlife habitat Not Assessed Fish Consumption Not Assessed Primary Contact Recreation Not Assessed Secondary Contact Recreation Not Assessed Tribs to Watchemoket Cove RI0007020R-06 Waterbody Size: 0.61 M Classification: B Tributaries to Watchemoket Cove. East Providence Use Description Use Attainment Status Fish and Wildlife habitat Not Assessed Fish Consumption Not Assessed Primary Contact Recreation Not Assessed Secondary Contact Recreation Not Assessed Tribs to Passeonkquis Cove RI0007020R-07 Waterbody Size: 1.35 M Classification: B Tributaries to Passeonkquis Cove. Warwick Use Description Use Attainment Status

Fish and Wildlife habitat Not Assessed
Fish Consumption Not Assessed
Primary Contact Recreation Not Assessed
Secondary Contact Recreation Not Assessed

Tribs to Occupessatuxet Cove RI0007020R-08

Waterbody Size: 2.47 M Classification: B

Tributaries to Occupessatuxet Cove. Warwick

Use Description	Use Attainment Status	
Fish and Wildlife habitat	Not Assessed	
Fish Consumption	Not Assessed	
Primary Contact Recreation	Not Assessed	
Secondary Contact Recreation	Not Assessed	

Final April 1, 2008 Page 37 of 92

Narragansett Basin Tribs to Barrington River RI0007021R-02 Waterbody Size: 5.63 M Classification: A Tributaries to Barrington River. Barrington **Use Attainment Status Use Description** Fish and Wildlife habitat Not Assessed Fish Consumption Not Assessed Primary Contact Recreation Not Assessed Secondary Contact Recreation Not Assessed **Unnamed Trib #1 to Palmer** Waterbody Size: 0.23 M Classification: A RI0007022R-01 River Unnamed Tributary #1 to Palmer River. Warren **Use Description** Use Attainment Status Fish and Wildlife habitat Not Assessed Fish Consumption Not Assessed Primary Contact Recreation Not Assessed Secondary Contact Recreation Not Assessed **Unnamed Trib #2 to Palmer** RI0007022R-02 Waterbody Size: 1.37 M Classification: A Unnamed Tributary #2 to Palmer River. Warren **Use Description Use Attainment Status** Fish and Wildlife habitat Not Assessed Fish Consumption Not Assessed Primary Contact Recreation Not Assessed Secondary Contact Recreation Not Assessed **Unnamed Trib #3 to Palmer** Waterbody Size: 0.71 M RI0007022R-03 Classification: A River Unnamed Tributary #3 to Palmer River. Warren **Use Attainment Status Use Description** Fish and Wildlife habitat Not Assessed Fish Consumption Not Assessed Primary Contact Recreation Not Assessed Secondary Contact Recreation Not Assessed **Tribs to Warren River** Waterbody Size: 2.45 M Classification: B RI0007023R-01 Tributaries to Warren River. Warren, Bristol **Use Description** Use Attainment Status Fish and Wildlife habitat Not Assessed Fish Consumption Not Assessed Primary Contact Recreation Not Assessed Secondary Contact Recreation Not Assessed

Final April 1, 2008 Page 38 of 92

Narragansett Basin **Tribs to Warwick Pond** RI0007024R-05 Waterbody Size: 1.47 M Classification: B Tributaries to Warwick Pond. Warwick Use Description **Use Attainment Status** Fish and Wildlife habitat Not Assessed Fish Consumption Not Assessed Not Assessed Primary Contact Recreation Secondary Contact Recreation Not Assessed Rumstick Run Waterbody Size: 0.37 M Classification: A RI0007024R-06 Rumstick Run. Barrington Use Description Use Attainment Status Fish and Wildlife habitat Not Assessed Fish Consumption Not Assessed Primary Contact Recreation Not Assessed Secondary Contact Recreation Not Assessed Unnamed Trib #1 to Upper RI0007024R-07 Waterbody Size: 0.61 M Classification: A **Narragansett Bay** Unnamed Tributary #1 to Upper Narragansett Bay. Bristol **Use Description** Use Attainment Status Fish and Wildlife habitat Not Assessed Fish Consumption Not Assessed Primary Contact Recreation Not Assessed Secondary Contact Recreation Not Assessed Tribs to Mill Gut, Colt State RI0007024R-08 Waterbody Size: 1.41 M Classification: A Park Tributaries to Mill Gut, Colt State Park. Bristol **Use Description** Use Attainment Status Fish and Wildlife habitat Not Assessed Fish Consumption Not Assessed Primary Contact Recreation Not Assessed Secondary Contact Recreation Not Assessed Unnamed Trib #2 to Upper Waterbody Size: 0.65 M Classification: A RI0007024R-09 Narragansett Bay Unnamed Tributary #2 to Upper Narragansett Bay. Bristol

Final April 1, 2008 Page 39 of 92

Use Attainment Status

Not Assessed

Not Assessed Not Assessed

Not Assessed

Use Description

Fish and Wildlife habitat

Primary Contact Recreation
Secondary Contact Recreation

Fish Consumption

Narragansett Basin			
Mary's Creek	RI0007025E-07	Waterbody Size: 0.01 S	Classification: SE
Mary's Creek. Warwick			
Use Description	Use Attainment St	tatus	
Fish and Wildlife habitat	Not Assessed		
Fish Consumption	Not Assessed		
Primary Contact Recreation	Not Assessed		
Secondary Contact Recreation	Not Assessed		
Shellfish Controlled Relay and Depuration	Not Assessed		
Cedar Brook & Tribs	RI0007025R-02	Waterbody Size: 2.02 M	Classification: B
Cedar Brook and tributaries. West Warw	rick		
Use Description	Use Attainment St	tatus	
Fish and Wildlife habitat	Not Assessed		
Fish Consumption	Not Assessed		
Primary Contact Recreation	Not Assessed		
Secondary Contact Recreation	Not Assessed		
Fosters Brook	RI0007025R-07	Waterbody Size: 0.15 M	Classification: B
Fosters Brook. Warwick			
Use Description	Use Attainment St	atus	
Fish and Wildlife habitat	Not Assessed		
Fish Consumption	Not Assessed		
Primary Contact Recreation	Not Assessed		
Secondary Contact Recreation	Not Assessed		
Oakside Street Brook	RI0007025R-08	Waterbody Size: 0.52 M	Classification: B
Oakside Street Brook. Warwick			
Use Description	Use Attainment St	tatus	
Fish and Wildlife habitat	Not Assessed		
Fish Consumption	Not Assessed		
Primary Contact Recreation	Not Assessed		
Secondary Contact Recreation	Not Assessed		
Unnamed Brook to Buttonwoods Cove	RI0007025R-10	Waterbody Size: 0.37 M	Classification: A
Unnamed Brook to Buttonwoods Cove. V	Varwick		
	Use Attainment St	atus	
Use Description Fish and Wildlife habitat	Not Assessed	aus	
Fish Consumption	Not Assessed		
Primary Contact Recreation	Not Assessed		
Secondary Contact Recreation	Not Assessed		

Final April 1, 2008 Page 40 of 92

Narragansett Basin			
Unnamed Brook to Gorton	RI0007025R-12	Waterbody Size: 1.69 M	Classification: B
Pond			
Unnamed Brook to Gorton Pond. Warwick			
Use Description	Use Attainment St	atus	
Fish and Wildlife habitat	Not Assessed		
Fish Consumption	Not Assessed		
Primary Contact Recreation	Not Assessed Not Assessed		
Secondary Contact Recreation		W. J. J. C. 20436	CI IC I
Nichols River	RI0007025R-17	Waterbody Size: 3.04 M	Classification: B
Nichols River. East Greenwich			
Use Description	Use Attainment St	atus	
Fish and Wildlife habitat	Not Assessed		
Fish Consumption	Not Assessed		
Primary Contact Recreation	Not Assessed		
Secondary Contact Recreation	Not Assessed		
Mill Pond	RI0007026L-01	Waterbody Size: 16.2 A	Classification: A
Mill Pond. Bristol			
Use Description	Use Attainment St	atus	
Fish and Wildlife habitat	Not Assessed		
Fish Consumption	Not Assessed		
Primary Contact Recreation	Not Assessed		
Secondary Contact Recreation	Not Assessed		
Walker Creek & Trib	RI0007026R-02	Waterbody Size: 1.12 M	Classification: B
Walker Creek and tributary. Bristol			
Use Description	Use Attainment St	atus	
Fish and Wildlife habitat	Not Assessed		
Fish Consumption	Not Assessed		
Primary Contact Recreation	Not Assessed		
Secondary Contact Recreation	Not Assessed		
Annaquatucket Mill Pond	RI0007027L-01	Waterbody Size: 6.30 A	Classification: B
Annaquatucket Mill Pond. North Kingstown	1		
Use Description	Use Attainment St	atus	
Fish and Wildlife habitat	Not Assessed		
Fish Consumption	Not Assessed		
Primary Contact Recreation	Not Assessed		
Secondary Contact Recreation	Not Assessed		

Final April 1, 2008 Page 41 of 92

Narragansett Basin			
Kettle Hole Pond	RI0007027L-04	Waterbody Size: 7.88 A	Classification: B
Kettle Hole Pond. North Kingstown			
Use Description	Use Attainment St	tatus	
Fish and Wildlife habitat	Not Assessed		
Fish Consumption	Not Assessed		
Primary Contact Recreation	Not Assessed		
Secondary Contact Recreation	Not Assessed		
Davol Pond	RI0007027L-05	Waterbody Size: 15.8 A	Classification: A
Davol Pond. North Kingstown			
Use Description	Use Attainment St	tatus	
Fish and Wildlife habitat	Not Assessed		
Fish Consumption	Not Assessed		
Primary Contact Recreation	Not Assessed		
Secondary Contact Recreation	Not Assessed		
Frys Pond	RI0007027L-06	Waterbody Size: 6.8 A	Classification: A
Frys Pond. North Kingstown			
Use Description	Use Attainment Si	tatus	
Fish and Wildlife habitat	Not Assessed		
Fish Consumption	Not Assessed		
Primary Contact Recreation	Not Assessed		
Secondary Contact Recreation	Not Assessed		
Annaquatucket River & Tribs	RI0007027R-01	Waterbody Size: 2.38 M	Classification: B
Annaquatucket River and tributaries. Nort	h Kingstown		
Use Description	Use Attainment Si	tatus	
Fish and Wildlife habitat	Not Assessed		
Fish Consumption	Not Assessed		
Primary Contact Recreation	Not Assessed		
Secondary Contact Recreation	Not Assessed		
Cocumcussoc Brook & Trib	s RI0007027R-03	Waterbody Size: 3.29 M	Classification: B
Cocumcussoc Brook and tributaries. North	n Kingstown		
Use Description	Use Attainment St	tatus	
Fish and Wildlife habitat	Not Assessed		
Fish Consumption	Not Assessed		
Primary Contact Recreation	Not Assessed		

Final April 1, 2008 Page 42 of 92

Not Assessed

Secondary Contact Recreation

Kettle Hole Pond to Secret Lake & Tribs

RI0007027R-04

Waterbody Size: 1.09 M

Classification: B

Kettle Hole Pond to Secret Lake and tributaries. North Kingstown

Use Description	Use Attainment Status
Fish and Wildlife habitat	Not Assessed
Fish Consumption	Not Assessed
Primary Contact Recreation	Not Assessed
Secondary Contact Recreation	Not Assessed

Pine River RI0007027R-05

Waterbody Size: 2.56 M

Classification: B

Pine River from headwaters to confluence with Mill Creek. North Kingstown

Use Description	Use Attainment Status	
Fish and Wildlife habitat	Not Assessed	
Fish Consumption	Not Assessed	
Primary Contact Recreation	Not Assessed	
Secondary Contact Recreation	Not Assessed	

Mill Creek & Tribs

RI0007027R-06

Waterbody Size: 4.33 M

Classification: B

Mill Creek and tributaries from headwaters to Camp Avenue culvert. North Kingstown

Use Description	Use Attainment Status	
Fish and Wildlife habitat	Not Assessed	
Fish Consumption	Not Assessed	
Primary Contact Recreation	Not Assessed	
Secondary Contact Recreation	Not Assessed	

Great Creek

RI0007027R-08

Waterbody Size: 0.53 M

Classification: A

Great Creek freshwater portion from headwaters to estuarine portion in Round Swamp. Jamestown

Use Description	Use Attainment Status	
Fish and Wildlife habitat	Not Assessed	
Fish Consumption	Not Assessed	
Primary Contact Recreation	Not Assessed	
Secondary Contact Recreation	Not Assessed	

Wannuchecomecut Brook & RI0007027R-09 **Tribs**

Waterbody Size: 3.16 M

Classification: A

Wannuchecomecut Brook and tributaries. North Kingstown

Use Description	Use Attainment Status
Fish and Wildlife habitat	Not Assessed
Fish Consumption	Not Assessed
Primary Contact Recreation	Not Assessed
Secondary Contact Recreation	Not Assessed

Page 43 of 92 Final April 1, 2008

Narragansett Basin **Tibbets Creek & Tribs** RI0007027R-10 Waterbody Size: 1.3 M Classification: A Tibbets Creek and tributaries. North Kingstown Use Description **Use Attainment Status** Fish and Wildlife habitat Not Assessed Fish Consumption Not Assessed Not Assessed Primary Contact Recreation Secondary Contact Recreation Not Assessed Hall Creek Waterbody Size: 0.59 M Classification: B RI0007027R-11 Hall Creek. North Kingstown Use Description Use Attainment Status Fish and Wildlife habitat Not Assessed Fish Consumption Not Assessed Primary Contact Recreation Not Assessed Secondary Contact Recreation Not Assessed Tribs to Coggeshell Cove, RI0007027R-12 Waterbody Size: 0.67 M Classification: A **Prudence Island** Tributaries to Coggeshell Cove, Prudence Island. Portsmouth **Use Description** Use Attainment Status Fish and Wildlife habitat Not Assessed Fish Consumption Not Assessed Primary Contact Recreation Not Assessed Secondary Contact Recreation Not Assessed Trib to Sheep Pen Cove, RI0007027R-13 Waterbody Size: 0.37 M Classification: A **Prudence Island** Tributary to Sheep Pen Cove, Prudence Island. Portsmouth **Use Description** Use Attainment Status Fish and Wildlife habitat Not Assessed Fish Consumption Not Assessed Primary Contact Recreation Not Assessed Secondary Contact Recreation Not Assessed **Unnamed Trib on Patience** Waterbody Size: 0.24 M Classification: A RI0007027R-14 **Island** Unnamed Tributary on Patience Island. Portsmouth **Use Description Use Attainment Status** Fish and Wildlife habitat

Final April 1, 2008 Page 44 of 92

Fish Consumption

Primary Contact Recreation Secondary Contact Recreation Not Assessed

Not Assessed Not Assessed

Not Assessed

Prudence Island Unnamed Trib #2 to West Passage

RI0007027R-15

Waterbody Size: 0.22 M

Classification: A

Prudence Island Unnamed Tributary #2 to West Passage. Portsmouth

Use Description	Use Attainment Status
Fish and Wildlife habitat	Not Assessed
Fish Consumption	Not Assessed
Primary Contact Recreation	Not Assessed
Secondary Contact Recreation	Not Assessed

Prudence Island Unnamed Trib #3 to West Passage

RI0007027R-16

Waterbody Size: 0.33 M

Classification: A

Prudence Island Unnamed Tributary #3 to West Passage. Portsmouth

Use Description	Use Attainment Status
Fish and Wildlife habitat	Not Assessed
Fish Consumption	Not Assessed
Primary Contact Recreation	Not Assessed
Secondary Contact Recreation	Not Assessed

Unnamed Trib #1 to Allen's Harbor

RI0007027R-17

Waterbody Size: 0.25 M

Classification: A

Unnamed Tributary #1 to Allen's Harbor. North Kingstown

Use Description	Use Attainment Status
Fish and Wildlife habitat	Not Assessed
Fish Consumption	Not Assessed
Primary Contact Recreation	Not Assessed
Secondary Contact Recreation	Not Assessed

Unnamed Trib #2 to Allen's Harbor

RI0007027R-18

Waterbody Size: 1.08 M

Classification: B

Unnamed Tributary #2 to Allen's Harbor. North Kingstown

Use Description	Use Attainment Status
Fish and Wildlife habitat	Not Assessed
Fish Consumption	Not Assessed
Primary Contact Recreation	Not Assessed
Secondary Contact Recreation	Not Assessed

Unnamed Trib to Duck Cove RI0007027R-19

Waterbody Size: 0.72 M

Classification: A

Unnamed Tributary to Duck Cove. North Kingstown

Use Description	Use Attainment Status
Fish and Wildlife habitat	Not Assessed
Fish Consumption	Not Assessed
Primary Contact Recreation	Not Assessed
Secondary Contact Recreation	Not Assessed

Final April 1, 2008 Page 45 of 92

Unnamed Trib #1 to West Passage

RI0007027R-20

Waterbody Size: 0.45 M

Classification: A

Unnamed Tributary #1 to West Passage. North Kingstown

Use Description	Use Attainment Status
Fish and Wildlife habitat	Not Assessed
Fish Consumption	Not Assessed
Primary Contact Recreation	Not Assessed
Secondary Contact Recreation	Not Assessed

Unnamed Trib #2 to West

RI0007027R-21

Waterbody Size: 0.43 M

Classification: A

Passage

Unnamed Tributary #2 to West Passage. Narragansett

Use Description	Use Attainment Status
Fish and Wildlife habitat	Not Assessed
Fish Consumption	Not Assessed
Primary Contact Recreation	Not Assessed
Secondary Contact Recreation	Not Assessed

Unnamed Tribs to Wesquage RI0007027R-22

Waterbody Size: 1.76 M

Classification: A

Pond

Unnamed Tributaries to Wesquage Pond. Narragansett

Use Description	Use Attainment Status
Fish and Wildlife habitat	Not Assessed
Fish Consumption	Not Assessed
Primary Contact Recreation	Not Assessed
Secondary Contact Recreation	Not Assessed

Unnamed Trib #3 to West Passage

RI0007027R-23

Waterbody Size: 0.38 M

Classification: A

Unnamed Tributary #3 to West Passage. Jamestown

Use Description	Use Attainment Status
Fish and Wildlife habitat	Not Assessed
Fish Consumption	Not Assessed
Primary Contact Recreation	Not Assessed
Secondary Contact Recreation	Not Assessed

Unnamed Trib #4 to West Passage

RI0007027R-24

Waterbody Size: 0.34 M

Classification: A

Unnamed Tributary #4 to West Passage. Jamestown

Use Description	Use Attainment Status
Fish and Wildlife habitat	Not Assessed
Fish Consumption	Not Assessed
Primary Contact Recreation	Not Assessed
Secondary Contact Recreation	Not Assessed

Final April 1, 2008 Page 46 of 92

Narragansett Basin **Unnamed Trib #5 to West** RI0007027R-25 Waterbody Size: $0.6 \, \mathrm{M}$ Classification: A **Passage** Unnamed Tributary #5 to West Passage. Jamestown **Use Description Use Attainment Status** Fish and Wildlife habitat Not Assessed Fish Consumption Not Assessed Primary Contact Recreation Not Assessed Secondary Contact Recreation Not Assessed **Unnamed Trib #6 to West** RI0007027R-26 Waterbody Size: 0.27 M Classification: A **Passage** Unnamed Tributary #6 to West Passage. Jamestown **Use Description Use Attainment Status** Fish and Wildlife habitat Not Assessed Fish Consumption Not Assessed Primary Contact Recreation Not Assessed Secondary Contact Recreation Not Assessed **Unnamed Trib #7 to West** Classification: A Waterbody Size: 0.36 M RI0007027R-27 **Passage** Unnamed Tributary #7 to West Passage. Jamestown **Use Description** Use Attainment Status Fish and Wildlife habitat Not Assessed Fish Consumption Not Assessed Primary Contact Recreation Not Assessed Secondary Contact Recreation Not Assessed **Potowomut Pond** Classification: B Waterbody Size: 18.7 A RI0007028L-01 Potowomut Pond. North Kingstown Use Description **Use Attainment Status** Fish and Wildlife habitat Not Assessed Fish Consumption Not Assessed Primary Contact Recreation Not Assessed Not Assessed Secondary Contact Recreation Mawney Brook & Tribs Waterbody Size: 3.62 M Classification: A RI0007028R-04 Mawney Brook and tributaries. East Greenwich **Use Description** Use Attainment Status Fish and Wildlife habitat Not Assessed Fish Consumption Not Assessed Primary Contact Recreation Not Assessed

Final April 1, 2008 Page 47 of 92

Not Assessed

Secondary Contact Recreation

Unnamed Trib to Potowomut RI0007028R-08 **River**

Waterbody Size: 0.3 M Classification: A

Unnamed Tributary to Potowomut River. East Greenwich

Use Description	Use Attainment Status
Fish and Wildlife habitat	Not Assessed
Fish Consumption	Not Assessed
Primary Contact Recreation	Not Assessed
Secondary Contact Recreation	Not Assessed

Mother of Hope Brook

RI0007029R-01A

Waterbody Size: 2.6 M

Classification: B

Mother of Hope Brook from the headwaters south of Greene Lane, Middletown, to Redwood Road, Portsmouth. Middletown, Portsmouth

Use Description	Use Attainment Status
Fish and Wildlife habitat	Not Assessed
Fish Consumption	Not Assessed
Primary Contact Recreation	Not Assessed
Secondary Contact Recreation	Not Assessed

Mother of Hope Brook

RI0007029R-01B

Waterbody Size: 0.24 M

Classification: B1

Mother of Hope Brook from Redwood Road, Portsmouth, to East Passage, Narragansett Bay. Portsmouth.

Use Description	Use Attainment Status
Fish and Wildlife habitat	Not Assessed
Fish Consumption	Not Assessed
Primary Contact Recreation	Not Assessed
Secondary Contact Recreation	Not Assessed

Barker Brook

RI0007029R-02

Waterbody Size: 1.63 M

Classification: A

Barker Brook. Portsmouth

Use Description	Use Attainment Status
Fish and Wildlife habitat	Not Assessed
Fish Consumption	Not Assessed
Primary Contact Recreation	Not Assessed
Secondary Contact Recreation	Not Assessed

Bloody Brook

RI0007029R-03

Waterbody Size: 1.41 M

Classification: A

Bloody Brook. Portsmouth

Use Description Use Attainment Status

Fish and Wildlife habitat Not Assessed
Fish Consumption Not Assessed
Primary Contact Recreation Not Assessed
Secondary Contact Recreation Not Assessed

Final April 1, 2008 Page 48 of 92

Melville Ponds Trib RI0007029R-04 Waterbody Size: 0.46 M Classification: A

Melville Ponds Tributary. Portsmouth

 Use Description
 Use Attainment Status

 Fish and Wildlife habitat
 Not Assessed

 Fish Consumption
 Not Assessed

Primary Contact Recreation Not Assessed
Secondary Contact Recreation Not Assessed

Mill Creek, Prudence Island RI0007029R-05 Waterbody Size: 0.94 M Classification: A

RI0007029R-06

RI0007029R-07

Waterbody Size: 0.98 M

Waterbody Size: 0.34 M

Classification: A

Classification: A

Mill Creek, Prudence Island. Portsmouth

 Use Description
 Use Attainment Status

 Fish and Wildlife habitat
 Not Assessed

 Fish Consumption
 Not Assessed

 Primary Contact Recreation
 Not Assessed

 Secondary Contact Recreation
 Not Assessed

Prudence Island Unnamed Trib #1 to Upper East Passage

Prudence Island Unnamed Tributary #1 to Upper East Passage. Portsmouth

Use DescriptionUse Attainment StatusFish and Wildlife habitatNot AssessedFish ConsumptionNot AssessedPrimary Contact RecreationNot AssessedSecondary Contact RecreationNot Assessed

Hog Island Unnamed Tributary to Upper East Passage

Hog Island Unnamed Tributary to Upper East Passage. Bristol

Use Description	Use Attainment Status
Fish and Wildlife habitat	Not Assessed
Fish Consumption	Not Assessed
Primary Contact Recreation	Not Assessed
Secondary Contact Recreation	Not Assessed

Final April 1, 2008 Page 49 of 92

Unnamed Trib #1 to East Passage

RI0007029R-08

Waterbody Size: 0.45 M

Classification: A

Unnamed Tributary #1 to East Passage. Portsmouth

Use Description	Use Attainment Status
Fish and Wildlife habitat	Not Assessed
Fish Consumption	Not Assessed
Primary Contact Recreation	Not Assessed
Secondary Contact Recreation	Not Assessed

Unnamed Trib #2 to East Passage

RI0007029R-09

Waterbody Size: 0.43 M

Classification: A

Unnamed Tributary #2 to East Passage. Middletown

Use Description	Use Attainment Status
Fish and Wildlife habitat	Not Assessed
Fish Consumption	Not Assessed
Primary Contact Recreation	Not Assessed
Secondary Contact Recreation	Not Assessed

Unnamed Trib #3 to East Passage

RI0007029R-10

Waterbody Size: 0.68 M

Classification: A

Unnamed Tributary #3 to East Passage. Middletown

Use Description	Use Attainment Status
Fish and Wildlife habitat	Not Assessed
Fish Consumption	Not Assessed
Primary Contact Recreation	Not Assessed
Secondary Contact Recreation	Not Assessed

Unnamed Trib #4 to East Passage

RI0007029R-11

Waterbody Size: 0.19 M

Classification: A

Unnamed Tributary #4 to East Passage. Jamestown

Use Description	Use Attainment Status
Fish and Wildlife habitat	Not Assessed
Fish Consumption	Not Assessed
Primary Contact Recreation	Not Assessed
Secondary Contact Recreation	Not Assessed

Unnamed Trib to Newport Harbor

RI0007030R-01

Waterbody Size: 1.01 M

Classification: B

Unnamed Tributary to Newport Harbor. Newport

Use Description	Use Attainment Status
Fish and Wildlife habitat	Not Assessed
Fish Consumption	Not Assessed
Primary Contact Recreation	Not Assessed
Secondary Contact Recreation	Not Assessed

Final April 1, 2008 Page 50 of 92

Narragansett Basin **Founders Brook** RI0007032R-01 Waterbody Size: 1.00 M Classification: A Fonders Brook. Portsmouth Use Description **Use Attainment Status** Fish and Wildlife habitat Not Assessed Fish Consumption Not Assessed Primary Contact Recreation Not Assessed Secondary Contact Recreation Not Assessed **Unnamed Trib #1 to Mt.** Waterbody Size: 0.61 M Classification: B RI0007032R-02 **Hope Bay** Unnamed Tributary #1 to Mt. Hope Bay. Warren **Use Description** Use Attainment Status Fish and Wildlife habitat Not Assessed Fish Consumption Not Assessed Primary Contact Recreation Not Assessed Secondary Contact Recreation Not Assessed **Unnamed Trib #2 to Mt.** RI0007032R-03 Waterbody Size: 0.59 M Classification: A **Hope Bay** Unnamed Tributary #2 to Mt. Hope Bay. Bristol **Use Description** Use Attainment Status Fish and Wildlife habitat Not Assessed Fish Consumption Not Assessed Primary Contact Recreation Not Assessed Secondary Contact Recreation Not Assessed Unnamed Trib #3 to Mt. RI0007032R-04 Waterbody Size: 0.67 M Classification: A **Hope Bay** Unnamed Tributary #3 to Mt. Hope Bay. Bristol **Use Attainment Status Use Description** Fish and Wildlife habitat Not Assessed Fish Consumption Not Assessed Primary Contact Recreation Not Assessed Secondary Contact Recreation Not Assessed **Unnamed Trib #4 to Mt.** Waterbody Size: 0.91 M Classification: A RI0007032R-05 **Hope Bay** Unnamed Tributary #4 to Mt. Hope Bay. Bristol

Final April 1, 2008 Page 51 of 92

Use Attainment Status

Not Assessed

Not Assessed

Not Assessed

Not Assessed

Use Description

Fish and Wildlife habitat

Primary Contact Recreation

Secondary Contact Recreation

Fish Consumption

Unnamed Trib #5 to Mt. Hope Bay

RI0007032R-06

Waterbody Size: 0.28 M

Classification: A

Unnamed Tributary #5 to Mt. Hope Bay. Portsmouth

Use Description	Use Attainment Status
Fish and Wildlife habitat	Not Assessed
Fish Consumption	Not Assessed
Primary Contact Recreation	Not Assessed
Secondary Contact Recreation	Not Assessed

Unnamed Trib #6 to Mt. Hope Bay

RI0007032R-07

Waterbody Size: 0.19 M

Classification: A

Unnamed Tributary #6 to Mt. Hope Bay. Portsmouth

Use Description	Use Attainment Status
Fish and Wildlife habitat	Not Assessed
Fish Consumption	Not Assessed
Primary Contact Recreation	Not Assessed
Secondary Contact Recreation	Not Assessed

Unnamed Trib #7 to Mt. Hope Bay

RI0007032R-08

Waterbody Size: 0.32 M

Classification: A

Unnamed Tributary #7 to Mt. Hope Bay. Portsmouth

Use Description	Use Attainment Status
Fish and Wildlife habitat	Not Assessed
Fish Consumption	Not Assessed
Primary Contact Recreation	Not Assessed
Secondary Contact Recreation	Not Assessed

Unnamed Trib #8 to Mt. Hope Bay

RI0007032R-09

Waterbody Size: 0.59 M

Classification: B

Unnamed Tributary #8 to Mt. Hope Bay. Tiverton

Use Description	Use Attainment Status
Fish and Wildlife habitat	Not Assessed
Fish Consumption	Not Assessed
Primary Contact Recreation	Not Assessed
Secondary Contact Recreation	Not Assessed

Tribs to Kickemuit River

RI0007033R-01

Waterbody Size: 1.72 M

Classification: A

Tributaries to Kickemuit River. Warren

Use Description	Use Attainment Status
Fish and Wildlife habitat	Not Assessed
Fish Consumption	Not Assessed
Primary Contact Recreation	Not Assessed
Secondary Contact Recreation	Not Assessed

Final April 1, 2008 Page 52 of 92

Tribs to Kickemuit Reservoir RI0007034R-02 (Warren Reservoir)

Tributaries to Kickemuit Reservoir (Warren Reservoir). Warren

Use Description	Use Attainment Status
Fish and Wildlife habitat	Not Assessed
Fish Consumption	Not Assessed
Primary Contact Recreation	Not Assessed
Public Drinking Water Supply	Not Assessed
Secondary Contact Recreation	Not Assessed

Tribs to South Easton Pond RI0007035R-05

Waterbody Size: 1.00 M Classification: AA

Classification: AA

Waterbody Size: 0.49 M

Tributaries to South Easton Pond. Middletown

Use Description	Use Attainment Status
Fish and Wildlife habitat	Not Assessed
Fish Consumption	Not Assessed
Primary Contact Recreation	Not Assessed
Public Drinking Water Supply	Not Assessed
Secondary Contact Recreation	Not Assessed

Sisson Pond Brook RI0007035R-06 Waterbody Size: 0.35 M Classification: AA

Sisson Pond Brook. Portsmouth

Use Description	Use Attainment Status
Fish and Wildlife habitat	Not Assessed
Fish Consumption	Not Assessed
Primary Contact Recreation	Not Assessed
Public Drinking Water Supply	Not Assessed
Secondary Contact Recreation	Not Assessed

Unnamed Trib to Lawton Valley Reservoir

RI0007035R-07

Waterbody Size: 0.35 M Classification: AA

Unnamed Tributary to Lawton Valley Reservoir. Portsmouth

Use Description	Use Attainment Status
Fish and Wildlife habitat	Not Assessed
Fish Consumption	Not Assessed
Primary Contact Recreation	Not Assessed
Public Drinking Water Supply	Not Assessed
Secondary Contact Recreation	Not Assessed

Final April 1, 2008 Page 53 of 92

Sucker Brook RI0007037R-01 Waterbody Size: 0.87 M Classification: A

Sucker Brook. Tiverton

Use DescriptionUse Attainment StatusFish and Wildlife habitatNot AssessedFish ConsumptionNot AssessedPrimary Contact RecreationNot AssessedSecondary Contact RecreationNot Assessed

Unnamed Trib to Stafford RI0007037R-02 Waterbody Size: 0.79 M Classification: A **Pond**

Unnamed Tributary to Stafford Pond. Tiverton

Use DescriptionUse Attainment StatusFish and Wildlife habitatNot AssessedFish ConsumptionNot AssessedPrimary Contact RecreationNot AssessedSecondary Contact RecreationNot Assessed

Unnamed Trib #1 to South RI0007037R-03 Waterbody Size: 2.55 M Classification: A Watuppa Pond, MA

Unnamed Tributary #1 to South Watuppa Pond, MA. Tiverton

Use DescriptionUse Attainment StatusFish and Wildlife habitatNot AssessedFish ConsumptionNot AssessedPrimary Contact RecreationNot AssessedSecondary Contact RecreationNot Assessed

Unnamed Trib #2 to South RI0007037R-04 Waterbody Size: 0.55 M Classification: A Watuppa Pond

Unnamed Tributary #2 to South Watuppa Pond, MA. Tiverton

Use Description	Use Attainment Status
Fish and Wildlife habitat	Not Assessed
Fish Consumption	Not Assessed
Primary Contact Recreation	Not Assessed
Secondary Contact Recreation	Not Assessed

Final April 1, 2008 Page 54 of 92

Pawcatuck River Basin			
Thirty Acre Pond	RI0008039L-12	Waterbody Size: 15.2 A	Classification: B
Thirty Acre Pond. South Kingstown			
Use Description	Use Attainment S	Status	
Fish and Wildlife habitat	Not Assessed	l	
Fish Consumption	Not Assessed	I	
Primary Contact Recreation	Not Assessed	1	
Secondary Contact Recreation	Not Assessed	[
Yawgoo Mill Pond	RI0008039L-16	Waterbody Size: 16.4 A	Classification: A
Yawgoo Mill Pond. Exeter			
Use Description	Use Attainment S	tatus	
Fish and Wildlife habitat	Not Assessed	I	
Fish Consumption	Not Assessed	1	
Primary Contact Recreation	Not Assessed	I	
Secondary Contact Recreation	Not Assessed	I	
James Pond	RI0008039L-20	Waterbody Size: 23.7 A	Classification: A
James Pond. Exeter			
Use Description	Use Attainment S	tatus	
Fish and Wildlife habitat	Not Assessed	I	
Fish Consumption	Not Assessed	l	
Primary Contact Recreation	Not Assessed	I	
Secondary Contact Recreation	Not Assessed	l	
The Reservoir	RI0008039L-21	Waterbody Size: 21.5 A	Classification: A
The Reservoir. Exeter			
Use Description	Use Attainment S	status	
Fish and Wildlife habitat	Not Assessed	 [
Fish Consumption	Not Assessed	Í	
Primary Contact Recreation	Not Assessed	1	
Secondary Contact Recreation	Not Assessed	I	
Maple Lake	RI0008039L-22	Waterbody Size: 14.4 A	Classification: A
Maple Lake. Charlestown		•	
Use Description	Use Attainment S	Status	
Fish and Wildlife habitat	Not Assessed	<u></u> i	
Fish Consumption	Not Assessed		
Primary Contact Recreation	Not Assessed		
Secondary Contact Recreation	Not Assessed		

Final April 1, 2008 Page 55 of 92

Pawcatuck River Basin			
Grass Pond	RI0008039L-23	Waterbody Size: 8.26 A	Classification: A
Grass Pond. Richmond			
Use Description	Use Attainment St	atus	
Fish and Wildlife habitat	Not Assessed		
Fish Consumption	Not Assessed		
Primary Contact Recreation	Not Assessed		
Secondary Contact Recreation	Not Assessed		
Saw Mill Pond	RI0008039L-24	Waterbody Size: 7.97 A	Classification: B
Saw Mill Pond. Charlestown			
Use Description	Use Attainment St	atus	
Fish and Wildlife habitat	Not Assessed		
Fish Consumption	Not Assessed		
Primary Contact Recreation	Not Assessed		
Secondary Contact Recreation	Not Assessed		
Dawley Pond	RI0008039L-25	Waterbody Size: 9.65 A	Classification: A
Dawley Pond. Exeter			
Use Description	Use Attainment St	atus	
Fish and Wildlife habitat	Not Assessed		
Fish Consumption	Not Assessed		
Primary Contact Recreation	Not Assessed		
Secondary Contact Recreation	Not Assessed		
Alewife Brook	RI0008039R-01	Waterbody Size: 1.08 M	Classification: B
Alewife Brook. South Kingstown			
Use Description	Use Attainment St	atus	
Fish and Wildlife habitat	Not Assessed		
Fish Consumption	Not Assessed		
Primary Contact Recreation	Not Assessed		
Secondary Contact Recreation	Not Assessed		
Ashaway River & Tribs	RI0008039R-02B	Waterbody Size: 1.08 M	Classification: B
Ashaway River and tributaries from the A	shaway Road highway bridge to its	confluence with the Pawcatuck	River. Hopkinton
Use Description	Use Attainment St	atus	
Fish and Wildlife habitat	Not Assessed		
Fish Consumption	Not Assessed		
Primary Contact Recreation	Not Assessed		
Secondary Contact Recreation	Not Assessed		

Final April 1, 2008 Page 56 of 92

Pawcatuck River Basin Cedar Swamp Brook & Tribs RI0008039R-04 Waterbody Size: 3.74 M Classification: B Cedar Swamp Brook and tributaries. Charlestown Use Description **Use Attainment Status** Fish and Wildlife habitat Not Assessed Fish Consumption Not Assessed Not Assessed Primary Contact Recreation Secondary Contact Recreation Not Assessed Chipuxet River & Tribs Waterbody Size: 3.36 M Classification: A RI0008039R-06A Chipuxet River headwaters including tributaries, to the entrance of Yawgoo Mill Pond. North Kingstown, Exeter **Use Description** Use Attainment Status Fish and Wildlife habitat Not Assessed Fish Consumption Not Assessed Primary Contact Recreation Not Assessed Secondary Contact Recreation Not Assessed Genessee Brook & Tribs RI0008039R-08 Waterbody Size: 1.44 M Classification: B Genessee Brook and tributaries. South Kingstown Use Attainment Status Use Description Fish and Wildlife habitat Not Assessed Fish Consumption Not Assessed Not Assessed Primary Contact Recreation Secondary Contact Recreation Not Assessed **Mastuxet Brook & Tribs** Waterbody Size: 2.64 M Classification: B RI0008039R-11 Mastuxet Brook and tributaries. Westerly **Use Attainment Status Use Description** Fish and Wildlife habitat Not Assessed Fish Consumption Not Assessed Primary Contact Recreation Not Assessed Secondary Contact Recreation Not Assessed McGowan Brook RI0008039R-12 Waterbody Size: 0.77 M Classification: B McGowan Brook. Westerly **Use Description** Use Attainment Status Fish and Wildlife habitat Not Assessed Fish Consumption Not Assessed Primary Contact Recreation Not Assessed Secondary Contact Recreation Not Assessed

Final April 1, 2008 Page 57 of 92

Mile Brook	RI0008039R-14	Waterbody Size: 1.97 M	Classification: B
Mile Brook. Hopkinton			
Use Description	Use Attainment St	tatus	
Fish and Wildlife habitat	Not Assessed		
Fish Consumption	Not Assessed		
Primary Contact Recreation	Not Assessed		
Secondary Contact Recreation	Not Assessed		
Mink Brook	RI0008039R-15	Waterbody Size: 1.63 M	Classification: B
Mink Brook. South Kingstown			
Use Description	Use Attainment St	tatus	
Fish and Wildlife habitat	Not Assessed		
Fish Consumption	Not Assessed		
Primary Contact Recreation	Not Assessed		
Secondary Contact Recreation	Not Assessed		
Poquiant Brook & Tribs	RI0008039R-20	Waterbody Size: 2.93 M	Classification: B
Poquiant Brook and tributaries. Charlestor	wn		
Use Description	Use Attainment St	atus	
Fish and Wildlife habitat	Not Assessed		
Fish Consumption	Not Assessed		
Primary Contact Recreation	Not Assessed		
Secondary Contact Recreation	Not Assessed		
Queens River	RI0008039R-21B	Waterbody Size: 0.97 M	Classification: A
Queens River from its entrance into Bear S	wamp to its confluence with Quee	ens Fort Brook. Exeter	
Use Description	Use Attainment St	tatus	
Fish and Wildlife habitat	Not Assessed		
Fish Consumption	Not Assessed		
Primary Contact Recreation	Not Assessed		
Secondary Contact Recreation	Not Assessed		
Sodom Brook	RI0008039R-22	Waterbody Size: 3.77 M	Classification: A
Sodom Brook. Exeter			
Use Description	Use Attainment St	atus	
Fish and Wildlife habitat	Not Assessed		
Fish Consumption	Not Assessed		
Primary Contact Recreation	Not Assessed		
Secondary Contact Recreation	Not Assessed		

Final April 1, 2008 Page 58 of 92

Pawcatuck River Basin White Horn Brook RI0008039R-27A Waterbody Size: 1.13 M Classification: A White Horn Brook headwaters to Route 138. South Kingstown **Use Attainment Status** Use Description Fish and Wildlife habitat Not Assessed Fish Consumption Not Assessed Primary Contact Recreation Not Assessed Secondary Contact Recreation Not Assessed White Horn Brook & Tribs Waterbody Size: 4.69 M Classification: B RI0008039R-27B White Horn Brook and tributaries from Route 138 to the wetlands associated with and due east of, Worden Pond. South Kingstown Use Attainment Status Use Description Fish and Wildlife habitat Not Assessed Fish Consumption Not Assessed Primary Contact Recreation Not Assessed Secondary Contact Recreation Not Assessed **Pendock River** RI0008039R-29 Waterbody Size: 1.02 M Classification: A Pendock River. West Greenwich, Exeter Use Attainment Status Use Description Fish and Wildlife habitat Not Assessed Fish Consumption Not Assessed Not Assessed Primary Contact Recreation Secondary Contact Recreation Not Assessed **Dutemple Brook** Classification: A RI0008039R-30 Waterbody Size: 1.83 M Dutemple Brook. Exeter **Use Attainment Status** Use Description Fish and Wildlife habitat Not Assessed Fish Consumption Not Assessed Not Assessed Primary Contact Recreation Secondary Contact Recreation Not Assessed Queens Fort Brook RI0008039R-31A Waterbody Size: 2.40 M Classification: A Queens Fort Brook headwaters to 3/4 mile south of Victory Highway (Route 102). Exeter **Use Description** Use Attainment Status Fish and Wildlife habitat Not Assessed Fish Consumption Not Assessed

Final April 1, 2008 Page 59 of 92

Not Assessed

Not Assessed

Primary Contact Recreation

Secondary Contact Recreation

Pawcatuck River Basin

Queens Fort Brook & Tribs RI0008039R-31B Waterbody Size: 4.22 M Classification: B

Queens Fort Brook and tributaries from 3/4 mile south of Victory Highway (Route 102) to the confluence with the Queens River.

 Use Description
 Use Attainment Status

 Fish and Wildlife habitat
 Not Assessed

 Fish Consumption
 Not Assessed

 Primary Contact Recreation
 Not Assessed

 Secondary Contact Recreation
 Not Assessed

Rake Factory Brook RI0008039R-32 Waterbody Size: 1.17 M Classification: B

Rake Factory Brook. Exeter, South Kingstown

 Use Description
 Use Attainment Status

 Fish and Wildlife habitat
 Not Assessed

 Fish Consumption
 Not Assessed

 Primary Contact Recreation
 Not Assessed

 Secondary Contact Recreation
 Not Assessed

Reuben Brown Brook RI0008039R-33 Waterbody Size: 1.60 M Classification: A

Reuben Brown Brook. Exeter

 Use Description
 Use Attainment Status

 Fish and Wildlife habitat
 Not Assessed

Fish Consumption Not Assessed
Primary Contact Recreation Not Assessed
Secondary Contact Recreation Not Assessed

Aguntaug Brook RI0008039R-35 Waterbody Size: 0.58 M Classification: B

Aguntaug Brook. Westerly

Use Description Use Attainment Status

Fish and Wildlife habitat

Fish Consumption

Not Assessed

Primary Contact Recreation

Not Assessed

Secondary Contact Recreation

Not Assessed

Parmenter Brook & Tribs RI0008039R-37 Waterbody Size: 4.09 M Classification: A

Not Assessed

Parmenter Brook and tributaries. Hopkinton

Secondary Contact Recreation

 Use Description
 Use Attainment Status

 Fish and Wildlife habitat
 Not Assessed

 Fish Consumption
 Not Assessed

 Primary Contact Recreation
 Not Assessed

Final April 1, 2008 Page 60 of 92

Pawcatuck River Basin			
Wine Brook	RI0008039R-38	Waterbody Size: 1.00 M	Classification: A
Wine Brook. Hopkinton			
Use Description	Use Attainment St	atus	
Fish and Wildlife habitat	Not Assessed		
Fish Consumption	Not Assessed		
Primary Contact Recreation	Not Assessed		
Secondary Contact Recreation	Not Assessed		
Unnamed Trib to Chapman Pond	RI0008039R-40	Waterbody Size: 0.50 M	Classification: B
Unnamed Tributary to Chapman Pond. Wester	erly		
Use Description	Use Attainment St	atus	
Fish and Wildlife habitat	Not Assessed		
Fish Consumption	Not Assessed		
Primary Contact Recreation	Not Assessed		
Secondary Contact Recreation	Not Assessed		
Carolina Trout Pond	RI0008040L-02	Waterbody Size: 3.30 A	Classification: A
Carolina Trout Pond. Richmond			
Use Description	Use Attainment St	atus	
Fish and Wildlife habitat	Not Assessed		
Fish Consumption	Not Assessed		
Primary Contact Recreation	Not Assessed		
Secondary Contact Recreation	Not Assessed		
Blue Pond	RI0008040L-03	Waterbody Size: 93.9 A	Classification: B
Blue Pond. Hopkinton			
Use Description	Use Attainment St	atus	
Fish and Wildlife habitat	Not Assessed		
Fish Consumption	Not Assessed		
Primary Contact Recreation	Not Assessed		
Secondary Contact Recreation	Not Assessed		
Ell Pond	RI0008040L-05	Waterbody Size: 4.9 A	Classification: B
Ell Pond. Hopkinton			
Use Description	Use Attainment St	atus	
Fish and Wildlife habitat	Not Assessed		
Fish Consumption	Not Assessed		
Primary Contact Recreation	Not Assessed		
Secondary Contact Recreation	Not Assessed		

Final April 1, 2008 Page 61 of 92

Pawcatuck River Basin			
Grassy Pond	RI0008040L-08	Waterbody Size: 22.6 A	Classification: A
Grassy Pond. Hopkinton			
Use Description	Use Attainment St	tatus	
Fish and Wildlife habitat	Not Assessed		
Fish Consumption	Not Assessed		
Primary Contact Recreation	Not Assessed		
Secondary Contact Recreation	Not Assessed		
Moscow Pond	RI0008040L-09	Waterbody Size: 16.5 A	Classification: B
Moscow Pond. Hopkinton			
Use Description	Use Attainment St	tatus	
Fish and Wildlife habitat	Not Assessed		
Fish Consumption	Not Assessed		
Primary Contact Recreation	Not Assessed		
Secondary Contact Recreation	Not Assessed		
Tippencansett Pond	RI0008040L-17	Waterbody Size: 57.9 A	Classification: A
Tippencansett Pond. West Greenwich			
Use Description	Use Attainment St	tatus	
Fish and Wildlife habitat	Not Assessed		
Fish Consumption	Not Assessed		
Primary Contact Recreation	Not Assessed		
Secondary Contact Recreation	Not Assessed		
Tillinghast Pond	RI0008040L-19	Waterbody Size: 40.7 A	Classification: A
Tillinghast Pond. West Greenwich			
Use Description	Use Attainment St	tatus	
Fish and Wildlife habitat	Not Assessed		
Fish Consumption	Not Assessed		
Primary Contact Recreation	Not Assessed		
Secondary Contact Recreation	Not Assessed		
Hazard Pond	RI0008040L-21	Waterbody Size: 16 A	Classification: A
Hazard Pond. West Greenwich			
Use Description	Use Attainment St	tatus	
Fish and Wildlife habitat	Not Assessed		
Fish Consumption	Not Assessed		
Primary Contact Recreation	Not Assessed		
Secondary Contact Recreation	Not Assessed		

Final April 1, 2008 Page 62 of 92

Pawcatuck River Basin			
Frying Pan Pond	RI0008040L-22	Waterbody Size: 16.5 A	Classification: B
Frying Pan Pond. Richmond, Hopkinton			
Use Description	Use Attainment St	atus	
Fish and Wildlife habitat	Not Assessed		
Fish Consumption	Not Assessed		
Primary Contact Recreation	Not Assessed		
Secondary Contact Recreation	Not Assessed		
Canob Pond	RI0008040L-23	Waterbody Size: 12.9 A	Classification: B
Canob Pond. Richmond			
Use Description	Use Attainment St	atus	
Fish and Wildlife habitat	Not Assessed		
Fish Consumption	Not Assessed		
Primary Contact Recreation	Not Assessed		
Secondary Contact Recreation	Not Assessed		
Diamond Brook & Tribs	RI0008040R-06	Waterbody Size: 1.22 M	Classification: B
Diamond Brook and tributaries. Richmond			
Use Description	Use Attainment St	atus	
Fish and Wildlife habitat	Not Assessed		
Fish Consumption	Not Assessed		
Primary Contact Recreation	Not Assessed		
Secondary Contact Recreation	Not Assessed		
Flat River	RI0008040R-08	Waterbody Size: 2.6 M	Classification: A
Flat River. West Greenwich, Exeter			
Use Description	Use Attainment St	atus	
Fish and Wildlife habitat	Not Assessed		
Fish Consumption	Not Assessed		
Primary Contact Recreation	Not Assessed		
Secondary Contact Recreation	Not Assessed		
Grassy Brook & Tribs	RI0008040R-09	Waterbody Size: 2.08 M	Classification: A
Grassy Brook and tributaries. Hopkinton			
Use Description	Use Attainment St	atus	
Fish and Wildlife habitat	Not Assessed		
Fish Consumption	Not Assessed		
Primary Contact Recreation	Not Assessed		
Secondary Contact Recreation	Not Assessed		

Final April 1, 2008 Page 63 of 92

Log House Brook	RI0008040R-11	Waterbody Size: 1.58 M	Classification: B
Log House Brook. Hopkinton			
Use Description	Use Attainment St	atus	
Fish and Wildlife habitat	Not Assessed		
Fish Consumption	Not Assessed		
Primary Contact Recreation	Not Assessed		
Secondary Contact Recreation	Not Assessed		
Factory Brook	RI0008040R-19	Waterbody Size: 0.62 M	Classification: A
Factory Brook. West Greenwich			
Use Description	Use Attainment St	atus	
Fish and Wildlife habitat	Not Assessed		
Fish Consumption	Not Assessed		
Primary Contact Recreation	Not Assessed		
Secondary Contact Recreation	Not Assessed		
White Brook	RI0008040R-20	Waterbody Size: 0.58 M	Classification: A
White Brook. West Greenwich			
Use Description	Use Attainment St	atus	
Fish and Wildlife habitat	Not Assessed		
Fish Consumption	Not Assessed		
Primary Contact Recreation	Not Assessed		
Secondary Contact Recreation	Not Assessed		
Unnamed Trib to Breakheart Pond	RI0008040R-21	Waterbody Size: 1.34 M	Classification: A
Unnamed Tributary to Breakheart Pond. Exete	er		
Use Description	Use Attainment St	atus	
Fish and Wildlife habitat	Not Assessed		
Fish Consumption	Not Assessed		
Primary Contact Recreation	Not Assessed		
Secondary Contact Recreation	Not Assessed		
Moonshine Creek	RI0008040R-22	Waterbody Size: 0.25 M	Classification: B
Moonshine Creek. Richmond			
Use Description	Use Attainment St	atus	
Fish and Wildlife habitat	Not Assessed	·	
Fish Consumption	Not Assessed		
Primary Contact Recreation	Not Assessed		
Secondary Contact Recreation	Not Assessed		

Final April 1, 2008 Page 64 of 92

Pawcatuck River Basin

Glade Brook RI0008040R-24 Waterbody Size: 0.41 M Classification: A

Glade Brook. Hopkinton

Use Description Use Attainment Status

Fish and Wildlife habitat Not Assessed
Fish Consumption Not Assessed
Primary Contact Recreation Not Assessed
Secondary Contact Recreation Not Assessed

Final April 1, 2008 Page 65 of 92

Pawtuxet River Basin			
Milbrook Pond	RI0006012L-03	Waterbody Size: 21.7 A	Classification: A
Milbrook Pond. Exeter			
Use Description	Use Attainment St	tatus	
Fish and Wildlife habitat	Not Assessed		
Fish Consumption	Not Assessed		
Primary Contact Recreation	Not Assessed		
Secondary Contact Recreation	Not Assessed		
Capwell Mill Pond	RI0006012L-04	Waterbody Size: 23.9 A	Classification: A
Capwell Mill Pond. West Greenwich			
Use Description	Use Attainment St	tatus	
Fish and Wildlife habitat	Not Assessed	-	
Fish Consumption	Not Assessed		
Primary Contact Recreation	Not Assessed		
Secondary Contact Recreation	Not Assessed		
Bear Brook & Tribs	RI0006012R-01	Waterbody Size: 6.46 M	Classification: A
Bear Brook and tributaries. West Greenwich	h		
Use Description	Use Attainment St	tatus	
Fish and Wildlife habitat	Not Assessed		
Fish Consumption	Not Assessed		
Primary Contact Recreation	Not Assessed		
Secondary Contact Recreation	Not Assessed		
Raccoon Brook	RI0006012R-06	Waterbody Size: 2.3 M	Classification: A
Raccoon Brook. West Greenwich			
Use Description	Use Attainment St	tatus	
Fish and Wildlife habitat	Not Assessed		
Fish Consumption	Not Assessed		
Primary Contact Recreation	Not Assessed		
Secondary Contact Recreation	Not Assessed		
Mud Bottom Brook	RI0006012R-07	Waterbody Size: 0.83 M	Classification: A
Mud Bottom Brook. West Greenwich			
Use Description	Use Attainment St	tatus	
Fish and Wildlife habitat	Not Assessed		
Fish Consumption	Not Assessed		
Primary Contact Recreation	Not Assessed		
Secondary Contact Recreation	Not Assessed		

Final April 1, 2008 Page 66 of 92

Pawtuxet River Basin			
Coventry Reservoir (Stump	RI0006013L-03	Waterbody Size: 168 A	Classification: B
Pond)			
Coventry Reservoir (Stump Pond). Coventry	У		
Use Description	Use Attainment St	atus	
Fish and Wildlife habitat	Not Assessed		
Fish Consumption	Not Assessed		
Primary Contact Recreation	Not Assessed		
Secondary Contact Recreation	Not Assessed		
Carr Pond (Coventry)	RI0006013L-13	Waterbody Size: 10.2 A	Classification: B
Carr Pond. Coventry			
Use Description	Use Attainment St	atus	
Fish and Wildlife habitat	Not Assessed		
Fish Consumption	Not Assessed		
Primary Contact Recreation	Not Assessed		
Secondary Contact Recreation	Not Assessed		
Hall Pond	RI0006013L-14	Waterbody Size: 33.5 A	Classification: B
Hall Pond. Coventry			
Use Description	Use Attainment St	atus	
Fish and Wildlife habitat	Not Assessed		
Fish Consumption	Not Assessed		
Primary Contact Recreation	Not Assessed		
Secondary Contact Recreation	Not Assessed		
Boyd Brook	RI0006013R-01	Waterbody Size: 2.7 M	Classification: B
Boyd Brook. Scituate, Coventry			
Use Description	Use Attainment St	atus	
Fish and Wildlife habitat	Not Assessed		
Fish Consumption	Not Assessed		
Primary Contact Recreation	Not Assessed		
Secondary Contact Recreation	Not Assessed		
Flat River & Tribs	RI0006013R-02	Waterbody Size: 3.63 M	Classification: B
Flat River and tributaries. Coventry			
Use Description	Use Attainment St	atus	
Fish and Wildlife habitat	Not Assessed		
Fish Consumption	Not Assessed		
Primary Contact Recreation	Not Assessed		
Secondary Contact Recreation	Not Assessed		

Final April 1, 2008 Page 67 of 92

Pawtuxet River Basin			
McCuster Brook & Tribs	RI0006013R-03	Waterbody Size: 4 M	Classification: B
McCuster Brook and tributaries. Coventry			
Use Description	Use Attainment St	atus	
Fish and Wildlife habitat	Not Assessed		
Fish Consumption	Not Assessed		
Primary Contact Recreation	Not Assessed		
Secondary Contact Recreation	Not Assessed		
Negro Sawmill Brook	RI0006013R-04	Waterbody Size: 1.63 M	Classification: B
Negro Sawmill Brook. Coventry			
Use Description	Use Attainment St	atus	
Fish and Wildlife habitat	Not Assessed		
Fish Consumption	Not Assessed		
Primary Contact Recreation	Not Assessed		
Secondary Contact Recreation	Not Assessed		
Pierce Brook & Tribs	RI0006013R-05	Waterbody Size: 3.88 M	Classification: B
Pierce Brook and tributaries. Scituate, Cove	ntry		
Use Description	Use Attainment St	atus	
Fish and Wildlife habitat	Not Assessed		
Fish Consumption	Not Assessed		
Primary Contact Recreation	Not Assessed		
Secondary Contact Recreation	Not Assessed		
Pine Swamp Brook	RI0006013R-06	Waterbody Size: 1.73 M	Classification: B
Pine Swamp Brook. Foster, Coventry			
Use Description	Use Attainment St	atus	
Fish and Wildlife habitat	Not Assessed		
Fish Consumption	Not Assessed		
Primary Contact Recreation	Not Assessed		
Secondary Contact Recreation	Not Assessed		
Poor Farm Brook & Tribs	RI0006013R-07	Waterbody Size: 2.59 M	Classification: B
Poor Farm Brook and tributaries. Coventry			
Use Description	Use Attainment St	atus	
Fish and Wildlife habitat	Not Assessed		
Fish Consumption	Not Assessed		
Primary Contact Recreation	Not Assessed		
Secondary Contact Recreation	Not Assessed		

Final April 1, 2008 Page 68 of 92

Pawtuxet River Basin

Quidneck Brook & Tribs

RI0006013R-08A

Waterbody Size: 4.54 M

Classification: B

Quidneck Brook headwaters and tributaries, excluding Quidneck Reservoir, to Coventry Reservoir (Stump Pond). Coventry

Use Description	Use Attainment Status
Fish and Wildlife habitat	Not Assessed
Fish Consumption	Not Assessed
Primary Contact Recreation	Not Assessed
Secondary Contact Recreation	Not Assessed

Quidneck Brook & Tribs

RI0006013R-08B

Waterbody Size: 0.47 M

Classification: B

Quidneck Brook from the outlet of Coventry Reservoir (Stump Pond) to Flat River Reservoir. Coventry

Use Description	Use Attainment Status
Fish and Wildlife habitat	Not Assessed
Fish Consumption	Not Assessed
Primary Contact Recreation	Not Assessed
Secondary Contact Recreation	Not Assessed

Whaley Brook & Tribs

RI0006013R-09

Waterbody Size: 1.91 M

Classification: B

Whaley Brook and tributaries. Foster, Coventry

Use Description	Use Attainment Status	
Fish and Wildlife habitat	Not Assessed	
Fish Consumption	Not Assessed	
Primary Contact Recreation	Not Assessed	
Secondary Contact Recreation	Not Assessed	

Turkey Meadow Brook & Tribs

RI0006013R-10

Waterbody Size: 2.86 M

Classification: B

Turkey Meadow Brook and tributaries. Scituate, Coventry

Use Description	Use Attainment Status	
Fish and Wildlife habitat	Not Assessed	
Fish Consumption	Not Assessed	
Primary Contact Recreation	Not Assessed	
Secondary Contact Recreation	Not Assessed	

Unnamed Trib #1 to Flat River Reservoir

RI0006013R-11

Waterbody Size: 0.63 M

Classification: B

Unnamed Tributary #1 to Flat River Reservoir. Coventry

Use Description	Use Attainment Status	
Fish and Wildlife habitat	Not Assessed	
Fish Consumption	Not Assessed	
Primary Contact Recreation	Not Assessed	
Secondary Contact Recreation	Not Assessed	

Final April 1, 2008 Page 69 of 92

Pawtuxet River Basin

Unnamed Trib #2 to Flat River Reservoir

RI0006013R-12

Waterbody Size: 0.36 M

Classification: B

Unnamed Tributary #2 to Flat River Reservoir. Coventry

Use Description	Use Attainment Status
Fish and Wildlife habitat	Not Assessed
Fish Consumption	Not Assessed
Primary Contact Recreation	Not Assessed
Secondary Contact Recreation	Not Assessed

Unnamed Trib #3 to Flat River Reservoir

RI0006013R-13

Waterbody Size: 0.46 M

Classification: B

Unnamed Tributary #3 to Flat River Reservoir. Coventry

Use Description	Use Attainment Status
Fish and Wildlife habitat	Not Assessed
Fish Consumption	Not Assessed
Primary Contact Recreation	Not Assessed
Secondary Contact Recreation	Not Assessed

Unnamed Trib #4 to Flat River Reservoir

RI0006013R-14

Waterbody Size: 0.92 M

Classification: B

Unnamed Tributary #4 to Flat River Reservoir. Coventry

Use Description	Use Attainment Status	
Fish and Wildlife habitat	Not Assessed	
Fish Consumption	Not Assessed	
Primary Contact Recreation	Not Assessed	
Secondary Contact Recreation	Not Assessed	

Unnamed Trib to Stump Pond

RI0006013R-15

Waterbody Size: 0.36 M

Classification: B

Unnamed Tributary to Stump Pond. Coventry

Use Description	Use Attainment Status	
Fish and Wildlife habitat	Not Assessed	
Fish Consumption	Not Assessed	
Primary Contact Recreation	Not Assessed	
Secondary Contact Recreation	Not Assessed	

Matteson Pond

RI0006014L-05

Waterbody Size: 12.2 A

Classification: B

Matteson Pond. West Warwick

Use Description	Ose Attainment Status	
Fish and Wildlife habitat	Not Assessed	
Fish Consumption	Not Assessed	
Primary Contact Recreation	Not Assessed	
Secondary Contact Recreation	Not Assessed	

Final April 1, 2008 Page 70 of 92

Pawtuxet River Basin			
Middle Dam Pond	RI0006014L-06	Waterbody Size: 7.41 A	Classification: B
Middle Dam Pond. Coventry			
Use Description	Use Attainment St	atus	
Fish and Wildlife habitat	Not Assessed		
Fish Consumption	Not Assessed		
Primary Contact Recreation	Not Assessed		
Secondary Contact Recreation	Not Assessed		
Huron Pond	RI0006014L-07	Waterbody Size: 7.6 A	Classification: B
Huron Pond. Coventry			
Use Description	Use Attainment St	atus	
Fish and Wildlife habitat	Not Assessed		
Fish Consumption	Not Assessed		
Primary Contact Recreation	Not Assessed		
Secondary Contact Recreation	Not Assessed		
Phelps Pond	RI0006014L-08	Waterbody Size: 5.41 A	Classification: B
Phelps Pond. West Greenwich			
Use Description	Use Attainment St	atus	
Fish and Wildlife habitat	Not Assessed		
Fish Consumption	Not Assessed		
Primary Contact Recreation	Not Assessed		
Secondary Contact Recreation	Not Assessed		
Hawkinson Brook & Tribs	RI0006014R-01	Waterbody Size: 2.20 M	Classification: B
Hawkinson Brook and tributaries. West Wa	rwick		
Use Description	Use Attainment St	atus	
Fish and Wildlife habitat	Not Assessed		
Fish Consumption	Not Assessed		
Primary Contact Recreation	Not Assessed		
Secondary Contact Recreation	Not Assessed		
Mishnock River & Tribs	RI0006014R-02	Waterbody Size: 3.54 M	Classification: B
Mishnock River and tributaries. West Green			
Use Description	Use Attainment St	atus	
Fish and Wildlife habitat	Not Assessed		
Fish Consumption	Not Assessed		
Primary Contact Recreation	Not Assessed		
Secondary Contact Recreation	Not Assessed		

Final April 1, 2008 Page 71 of 92

Pawtuxet River Basin **Old Hickory Brook** RI0006014R-03 Waterbody Size: 2.20 M Classification: B Old Hickory Brook. West Greenwich, Coventry Use Description **Use Attainment Status** Fish and Wildlife habitat Not Assessed Fish Consumption Not Assessed Not Assessed Primary Contact Recreation Not Assessed Secondary Contact Recreation Pawtuxet River South Branch RI0006014R-04A Waterbody Size: 5.34 M Classification: B Pawtuxet River South Branch from the Flat River Reservoir dam to the Quidnick Dye Mill dam. Coventry **Use Description** Use Attainment Status Fish and Wildlife habitat Not Assessed Fish Consumption Not Assessed Primary Contact Recreation Not Assessed Secondary Contact Recreation Not Assessed **Tribs to Tiogue Lake** RI0006014R-05 Waterbody Size: 1.35 M Classification: B Tributaries to Tiogue Lake. Coventry Use Attainment Status Use Description Fish and Wildlife habitat Not Assessed Fish Consumption Not Assessed Not Assessed Primary Contact Recreation Secondary Contact Recreation Not Assessed **Unnamed Trib #1 to South** Waterbody Size: 0.86 M Classification: B RI0006014R-06 **Branch Pawtuxet River** Unnamed Tributary #1 to South Branch Pawtuxet River. Coventry **Use Description Use Attainment Status** Fish and Wildlife habitat Not Assessed Fish Consumption Not Assessed Primary Contact Recreation Not Assessed Secondary Contact Recreation Not Assessed **Unnamed Trib #2 to South** Waterbody Size: 0.41 M Classification: B RI0006014R-07

Unnamed Tributary #2 to South Branch Pawtuxet River. Coventry

Branch Pawtuxet River

Use Description	Use Attainment Status	
Fish and Wildlife habitat	Not Assessed	
Fish Consumption	Not Assessed	
Primary Contact Recreation	Not Assessed	
Secondary Contact Recreation	Not Assessed	

Final April 1, 2008 Page 72 of 92

Pawtuxet River Basin				
Unnamed Trib #3 to South Branch Pawtuxet River	RI0006014R-08	Waterbody Size: 0.79	9 M C	lassification: B
Unnamed Tributary #3 to South Branch Pawti	uxet River. Coventry			
Use Description	Use Attainment St	atus		
Fish and Wildlife habitat	Not Assessed			
Fish Consumption	Not Assessed			
Primary Contact Recreation	Not Assessed			
Secondary Contact Recreation	Not Assessed			
Westconnaug Reservoir	RI0006015L-03	Waterbody Size: 184	A C	lassification: AA
Westconnaug Reservoir. Foster, Scituate				
Use Description	Use Attainment St	atus		
Fish and Wildlife habitat	Not Assessed			
Fish Consumption	Not Assessed			
Primary Contact Recreation	Not Assessed			
Public Drinking Water Supply	Not Assessed			
Secondary Contact Recreation	Not Assessed			
Shippee Saw Mill Pond	RI0006015L-05	Waterbody Size: 8.19	A C	lassification: AA
Shippee Saw Mill Pond. Foster				
Use Description	Use Attainment St	atus		
Fish and Wildlife habitat	Not Assessed			
Fish Consumption	Not Assessed			
Primary Contact Recreation	Not Assessed			
Public Drinking Water Supply	Not Assessed			
Secondary Contact Recreation	Not Assessed			
Barden Reservoir	RI0006015L-06	Waterbody Size: 247	7 A C	lassification: AA
Barden Reservoir. Foster, Scituate				
Use Description	Use Attainment St	atus		
Fish and Wildlife habitat	Not Assessed			
Fish Consumption	Not Assessed			
Primary Contact Recreation	Not Assessed			
Public Drinking Water Supply	Not Assessed			
Secondary Contact Recreation	Not Assessed			

Final April 1, 2008 Page 73 of 92

Brush Meadow Pond	D1000<0151 00	W . 1 1 C' 10 2 A	Cl 'C' '. AA
	RI0006015L-09	Waterbody Size: 10.3 A	Classification: AA
Brush Meadow Pond. Foster, Scituate			
Use Description	Use Attainment St	atus	
Fish and Wildlife habitat	Not Assessed		
Fish Consumption	Not Assessed		
Primary Contact Recreation	Not Assessed		
Public Drinking Water Supply	Not Assessed		
Secondary Contact Recreation	Not Assessed		
Pine Swamp Pond	RI0006015L-11	Waterbody Size: 37 A	Classification: AA
Pine Swamp Pond. Scituate			
Use Description	Use Attainment St	atus	
Fish and Wildlife habitat	Not Assessed		
Fish Consumption	Not Assessed		
Primary Contact Recreation	Not Assessed		
Public Drinking Water Supply	Not Assessed		
Secondary Contact Recreation	Not Assessed		
Betty Pond	RI0006015L-12	Waterbody Size: 24.0 A	Classification: AA
Betty Pond. Scituate			
Use Description	Use Attainment St	atus	
Fish and Wildlife habitat	Not Assessed		
Fish Consumption	Not Assessed		
Primary Contact Recreation	Not Assessed		
Public Drinking Water Supply	Not Assessed		
Secondary Contact Recreation	Not Assessed		
Kimball Reservoir	RI0006015L-14	Waterbody Size: 27.9 A	Classification: AA
Kimball Reservoir. Johnston			
Use Description	Use Attainment St	atus	
Fish and Wildlife habitat	Not Assessed		
Fish Consumption	Not Assessed		
Primary Contact Recreation	Not Assessed		
Public Drinking Water Supply	Not Assessed		
Secondary Contact Recreation	Not Assessed		

Final April 1, 2008 Page 74 of 92

Allen Richard Brook	D10006015D 01	Waterlands Cinc. 1 00 M	Classification: AA
	RI0006015R-01	Waterbody Size: 1.09 M	Classification: AA
Allen Richard Brook. Glocester			
Use Description	Use Attainment St	atus	
Fish and Wildlife habitat	Not Assessed		
Fish Consumption	Not Assessed		
Primary Contact Recreation	Not Assessed		
Public Drinking Water Supply	Not Assessed		
Secondary Contact Recreation	Not Assessed		
Bullhead Brook	RI0006015R-05	Waterbody Size: 1.25 M	Classification: AA
Bullhead Brook. Scituate			
Use Description	Use Attainment St	atus	
Fish and Wildlife habitat	Not Assessed		
Fish Consumption	Not Assessed		
Primary Contact Recreation	Not Assessed		
Public Drinking Water Supply	Not Assessed		
Secondary Contact Recreation	Not Assessed		
Hannah Brook	RI0006015R-09	Waterbody Size: 1.39 M	Classification: A
Hannah Brook. Glocester			
Use Description	Use Attainment St	atus	
Fish and Wildlife habitat	Not Assessed	_	
Fish Consumption	Not Assessed		
Primary Contact Recreation	Not Assessed		
Public Drinking Water Supply	Not Assessed		
Secondary Contact Recreation	Not Assessed		
Killy Brook	RI0006015R-13	Waterbody Size: 2.82 M	Classification: A
Killy Brook. Glocester, Foster			
Use Description	Use Attainment St	atus	
Fish and Wildlife habitat	Not Assessed		
Fish Consumption	Not Assessed		
Primary Contact Recreation	Not Assessed		
Public Drinking Water Supply	Not Assessed		
Secondary Contact Recreation	Not Assessed		

Final April 1, 2008 Page 75 of 92

Pawtuxet River Basin			
King Brook	RI0006015R-14	Waterbody Size: 1.27 M	Classification: AA
King Brook. Scituate			
Use Description	Use Attainment St	tatus	
Fish and Wildlife habitat	Not Assessed		
Fish Consumption	Not Assessed		
Primary Contact Recreation	Not Assessed		
Public Drinking Water Supply	Not Assessed		
Secondary Contact Recreation	Not Assessed		
Mosquitohawk Brook & Tribs	RI0006015R-18	Waterbody Size: 6.96 M	Classification: AA
Mosquitohawk Brook and tributaries. Glo	ocester, Scituate		
Use Description	Use Attainment Si	atus	
Fish and Wildlife habitat	Not Assessed		
Fish Consumption	Not Assessed		
Primary Contact Recreation	Not Assessed		
Public Drinking Water Supply	Not Assessed		
Secondary Contact Recreation	Not Assessed		
Soak Hide Brook	RI0006015R-24	Waterbody Size: 1.33 M	Classification: AA
Soak Hide Brook. Scituate			
Use Description	Use Attainment Si	tatus	
Fish and Wildlife habitat	Not Assessed		
Fish Consumption	Not Assessed		
Primary Contact Recreation	Not Assessed		
Public Drinking Water Supply	Not Assessed		
Secondary Contact Recreation	Not Assessed		
Swamp Brook	RI0006015R-26	Waterbody Size: 2.17 M	Classification: AA
Swamp Brook. Scituate			
Use Description	Use Attainment St	tatus	
Fish and Wildlife habitat	Not Assessed		
Fish Consumption	Not Assessed		
Primary Contact Recreation	Not Assessed		
Public Drinking Water Supply	Not Assessed		

Final April 1, 2008 Page 76 of 92

Not Assessed

Secondary Contact Recreation

Pawtuxet River Basin

Hunt Brook RI0006015R-31 Waterbody Size: 1.12 M Classification: AA

Hunt Brook. Glocester

 Use Description
 Use Attainment Status

 Fish and Wildlife habitat
 Not Assessed

 Fish Consumption
 Not Assessed

 Primary Contact Recreation
 Not Assessed

Public Drinking Water Supply

Not Assessed

Secondary Contact Recreation

Not Assessed

Not Assessed

Potterville Brook & Tribs RI0006015R-32 Waterbody Size: 2.87 M Classification: AA

Potterville Brook and tributaries. Foster, Scituate

 Use Description
 Use Attainment Status

 Fish and Wildlife habitat
 Not Assessed

 Fish Consumption
 Not Assessed

 Primary Contact Recreation
 Not Assessed

 Public Drinking Water Supply
 Not Assessed

RI0006015R-33

Waterbody Size: 1.18 M

Classification: AA

Secondary Contact Recreation Not Assessed

Unnamed Tribs to Ponagansett Reservoir

Unnamed Tributaries to Ponagansett Reservoir. Glocester

Use DescriptionUse Attainment StatusFish and Wildlife habitatNot AssessedFish ConsumptionNot AssessedPrimary Contact RecreationNot AssessedPublic Drinking Water SupplyNot AssessedSecondary Contact RecreationNot Assessed

Huntington Brook RI0006015R-34 Waterbody Size: 0.77 M Classification: AA

Not Assessed

Not Assessed

Huntington Brook. Foster

Public Drinking Water Supply

Secondary Contact Recreation

Use DescriptionUse Attainment StatusFish and Wildlife habitatNot AssessedFish ConsumptionNot AssessedPrimary Contact RecreationNot Assessed

Final April 1, 2008 Page 77 of 92

Pawtuxet River Basin

Unnamed Tribs to Westconnaug Reservoir

RI0006015R-35

Waterbody Size: 2.47 M

Classification: AA

Unnamed Tributaries to Westconnaug Reservoir. Foster

Use Description	Use Attainment Status
Fish and Wildlife habitat	Not Assessed
Fish Consumption	Not Assessed
Primary Contact Recreation	Not Assessed
Public Drinking Water Supply	Not Assessed
Secondary Contact Recreation	Not Assessed

Unnamed Tribs to Scituate Reservoir

RI0006015R-36

Waterbody Size: 7.66 M

Classification: AA

Unnamed Tributaries to Scituate Reservoir. Scituate

Use Description	Use Attainment Status
Fish and Wildlife habitat	Not Assessed
Fish Consumption	Not Assessed
Primary Contact Recreation	Not Assessed
Public Drinking Water Supply	Not Assessed
Secondary Contact Recreation	Not Assessed

Unnamed Tribs to Bettey Pond

RI0006015R-37

Waterbody Size: 1.09 M

Classification: AA

Unnamed Tributaries to Bettey Pond. Cranston, Scituate

Use Description	Use Attainment Status
Fish and Wildlife habitat	Not Assessed
Fish Consumption	Not Assessed
Primary Contact Recreation	Not Assessed
Public Drinking Water Supply	Not Assessed
Secondary Contact Recreation	Not Assessed

Black Rock Reservoir

RI0006016L-01

Waterbody Size: 21.9 A Cla

Classification: B

Black Rock Reservoir. Coventry

Use Description	Use Attainment Status	
Fish and Wildlife habitat	Not Assessed	
Fish Consumption	Not Assessed	
Primary Contact Recreation	Not Assessed	
Secondary Contact Recreation	Not Assessed	

Final April 1, 2008 Page 78 of 92

Pawtuxet River Basin			
Fones Pond	RI0006016L-03	Waterbody Size: 6.33 A	Classification: B
Fones Pond. Coventry			
Use Description	Use Attainment St	tatus	
Fish and Wildlife habitat	Not Assessed		
Fish Consumption	Not Assessed		
Primary Contact Recreation	Not Assessed		
Secondary Contact Recreation	Not Assessed		
Black Rock Brook & Tribs	RI0006016R-01	Waterbody Size: 2.06 M	Classification: B
Black Rock Brook and tributaries. Coventry			
Use Description	Use Attainment St	tatus	
Fish and Wildlife habitat	Not Assessed		
Fish Consumption	Not Assessed		
Primary Contact Recreation	Not Assessed		
Secondary Contact Recreation	Not Assessed		
Clarke Brook	RI0006016R-02	Waterbody Size: 1.19 M	Classification: B
Clarke Brook. Cranston			
Use Description	Use Attainment St	tatus	
Fish and Wildlife habitat	Not Assessed		
Fish Consumption	Not Assessed		
Primary Contact Recreation	Not Assessed		
Secondary Contact Recreation	Not Assessed		
Colvin Brook	RI0006016R-03	Waterbody Size: 1.55 M	Classification: B
Colvin Brook. Scituate			
Use Description	Use Attainment St	tatus	
Fish and Wildlife habitat	Not Assessed		
Fish Consumption	Not Assessed		
Primary Contact Recreation	Not Assessed		
Secondary Contact Recreation	Not Assessed		
Cranberry Brook	RI0006016R-04	Waterbody Size: 2.43 M	Classification: B
Cranberry Brook. Scituate			
Use Description	Use Attainment St	tatus	
Fish and Wildlife habitat	Not Assessed	-	
Fish Consumption	Not Assessed		
Primary Contact Recreation	Not Assessed		
Secondary Contact Recreation	Not Assessed		

Final April 1, 2008 Page 79 of 92

Pawtuxet River Basin

Lippet Brook & Tribs

RI0006016R-05

Waterbody Size: 5.96 M

Classification: B

Lippet Brook and tributaries. Cranston, West Warwick

Use Description	Use Attainment Status	
Fish and Wildlife habitat	Not Assessed	
Fish Consumption	Not Assessed	
Primary Contact Recreation	Not Assessed	
Secondary Contact Recreation	Not Assessed	

Pawtuxet River North Branch

RI0006016R-06C

Waterbody Size: 3.11 M

Classification: B

Pawtuxet River North Branch from the Arkwright Dam to the confluence of the North and South Branches of the Pawtuxet River at Riverpoint. Scituate, Coventry Cranston

Use Description	Use Attainment Status
Fish and Wildlife habitat	Not Assessed
Fish Consumption	Not Assessed
Primary Contact Recreation	Not Assessed
Secondary Contact Recreation	Not Assessed

Burlingame Brook

RI0006016R-07

Waterbody Size: 0.97 M

Classification: B

Burlingame Brook. Coventry, Scituate

Use Description	Use Attainment Status	
Fish and Wildlife habitat	Not Assessed	
Fish Consumption	Not Assessed	
Primary Contact Recreation	Not Assessed	
Secondary Contact Recreation	Not Assessed	

Unnamed Trib #1 to North Branch Pawtuxet River

RI0006016R-08

Waterbody Size: 1.4 M

Classification: A

Unnamed Tributary #1 to North Branch Pawtuxet River. Scituate, Coventry

Use Description	Use Attainment Status
Fish and Wildlife habitat	Not Assessed
Fish Consumption	Not Assessed
Primary Contact Recreation	Not Assessed
Secondary Contact Recreation	Not Assessed

Unnamed Trib #2 to North Branch Pawtuxet River

RI0006016R-09

Waterbody Size: 0.59 M

Classification: A

Unnamed Tributary #2 to North Branch Pawtuxet River. Scituate

Use Description	Use Attainment Status
Fish and Wildlife habitat	Not Assessed
Fish Consumption	Not Assessed
Primary Contact Recreation	Not Assessed
Secondary Contact Recreation	Not Assessed

Final April 1, 2008 Page 80 of 92

Pawtuxet River Basin

Unnamed Trib #3 to North Branch Pawtuxet River

RI0006016R-10

Waterbody Size: 1.45 M

Classification: A

Unnamed Tributary #3 to North Branch Pawtuxet River. Coventry

Use Description	Use Attainment Status
Fish and Wildlife habitat	Not Assessed
Fish Consumption	Not Assessed
Primary Contact Recreation	Not Assessed

Unnamed Trib #4 to North Branch Pawtuxet River

Secondary Contact Recreation

RI0006016R-11

Not Assessed

Waterbody Size: 0.56 M

Classification: A

Unnamed Tributary #4 to North Branch Pawtuxet River. Coventry, Cranston

Use Description	Use Attainment Status
Fish and Wildlife habitat	Not Assessed
Fish Consumption	Not Assessed
Primary Contact Recreation	Not Assessed
Secondary Contact Recreation	Not Assessed

Unnamed Trib #5 to North Branch Pawtuxet River

RI0006016R-12

Waterbody Size: 0.58 M

Classification: A

Unnamed Tributary #5 to North Branch Pawtuxet River. West Warwick

Use Description	Use Attainment Status
Fish and Wildlife habitat	Not Assessed
Fish Consumption	Not Assessed
Primary Contact Recreation	Not Assessed
Secondary Contact Recreation	Not Assessed

Meshanticut Pond

RI0006017L-01

Waterbody Size: 12.3 A

Classification: B

Meshanticut Pond. Cranston

Use Description	Use Attainment Status
Fish and Wildlife habitat	Not Assessed
Fish Consumption	Not Assessed
Primary Contact Recreation	Not Assessed
Secondary Contact Recreation	Not Assessed

Tongue Pond

RI0006017L-10

Waterbody Size: 5.44 A

Classification: B

Tongue Pond. Cranston

Use Description Use Attainment Status

Fish and Wildlife habitat

Not Assessed
Fish Consumption

Not Assessed
Primary Contact Recreation

Not Assessed
Secondary Contact Recreation

Not Assessed

Final April 1, 2008 Page 81 of 92

Pawtuxet River Basin **Furnace Hill Brook & Tribs** RI0006017R-01 Waterbody Size: 10.9 M Classification: B Furnace Hill Brook and tributaries. Johnston, Cranston **Use Attainment Status** Use Description Fish and Wildlife habitat Not Assessed Fish Consumption Not Assessed Primary Contact Recreation Not Assessed Secondary Contact Recreation Not Assessed Lakewood Brook Waterbody Size: 0.55 M Classification: B RI0006017R-05 Lakewood Brook. Warwick Use Description Use Attainment Status Fish and Wildlife habitat Not Assessed Fish Consumption Not Assessed Primary Contact Recreation Not Assessed Secondary Contact Recreation Not Assessed **Unnamed Trib #1 to Main** RI0006017R-06 Waterbody Size: 0.92 M Classification: B Stem Pawtuxet River Unnamed Tributary #1 to Main Stem Pawtuxet River. Cranston, Warwick **Use Description** Use Attainment Status Fish and Wildlife habitat Not Assessed Fish Consumption Not Assessed Primary Contact Recreation Not Assessed Secondary Contact Recreation Not Assessed **Unnamed Trib #2 to Main** RI0006017R-07 Waterbody Size: 0.43 M Classification: B Stem Pawtuxet River Unnamed Tributary #2 to Main Stem Pawtuxet River. Cranston Use Attainment Status **Use Description** Fish and Wildlife habitat Not Assessed Fish Consumption Not Assessed Primary Contact Recreation Not Assessed Secondary Contact Recreation Not Assessed **Dyer Pond** Waterbody Size: 6.98 A Classification: B RI0006018L-07 Dyer Pond. Cranston Use Description Use Attainment Status Fish and Wildlife habitat Not Assessed Fish Consumption Not Assessed Primary Contact Recreation Not Assessed

Final April 1, 2008 Page 82 of 92

Not Assessed

Secondary Contact Recreation

Pawtuxet River Basin

Stone Pond RI0006018L-08 Waterbody Size: 6.14 A Classification: B

Stone Pond. Cranston

Use DescriptionUse Attainment StatusFish and Wildlife habitatNot AssessedFish ConsumptionNot AssessedPrimary Contact RecreationNot AssessedSecondary Contact RecreationNot Assessed

Dry Brook & Tribs

RI0006018R-02A

Waterbody Size: 1.59 M

Classification: B

Dry Brook and tributaries from the outlet of Oak Swamp Reservoir to a point 0.3 miles below Almy Reservoir at the discharge point of Medical Homes of R.I., excluding Almy Reservoir. Johnston

Use Description	Use Attainment Status		
Fish and Wildlife habitat	Not Assessed		
Fish Consumption	Not Assessed		
Primary Contact Recreation	Not Assessed		
Secondary Contact Recreation	Not Assessed		

Dry Brook & Tribs

RI0006018R-02B

Waterbody Size: 1.84 M

Classification: B1

Dry Brook and tributaries from a point 0.3 miles below Almy Reservoir to its confluence with the Pocasset River. Johnston

Use Description	Use Attainment Status
Fish and Wildlife habitat	Not Assessed
Fish Consumption	Not Assessed
Primary Contact Recreation	Not Assessed
Secondary Contact Recreation	Not Assessed

Pocasset River & Tribs

RI0006018R-03A

Waterbody Size: 17.3 M

Classification: B

Pocasset River and tributaries from the headwaters to the inlet of Printworks Pond. Cranston, Johnston

Use Description	Use Attainment Status
Fish and Wildlife habitat	Not Assessed
Fish Consumption	Not Assessed
Primary Contact Recreation	Not Assessed
Secondary Contact Recreation	Not Assessed

Unnamed Tribs to Simmons RIO **Reservoir**

RI0006018R-05

Waterbody Size: 2.13 M

Classification: B

Unnamed Tributaries to Simmons Reservoir. Johnston, Cranston

Use Description	Use Attainment Status
Fish and Wildlife habitat	Not Assessed
Fish Consumption	Not Assessed
Primary Contact Recreation	Not Assessed
Secondary Contact Recreation	Not Assessed

Final April 1, 2008 Page 83 of 92

Thames River Basin			
Unnamed Trib to Beach Pond	RI0005010R-01	Waterbody Size: 0.84 M	Classification: B
Unnamed Tributary to Beach Pond. Exeter			
Use Description	Use Attainment St	atus	
Fish and Wildlife habitat	Not Assessed		
Fish Consumption	Not Assessed		
Primary Contact Recreation	Not Assessed		
Secondary Contact Recreation	Not Assessed		
Whitford Pond	RI0005011L-04	Waterbody Size: 38.3 A	Classification: A
Whitford Pond. Coventry			
Use Description	Use Attainment St	atus	
Fish and Wildlife habitat	Not Assessed		
Fish Consumption	Not Assessed		
Primary Contact Recreation	Not Assessed		
Secondary Contact Recreation	Not Assessed		
Great Grass Pond	RI0005011L-05	Waterbody Size: 50.8 A	Classification: A
Great Grass Pond. Coventry, West Greenwich	1		
Use Description	Use Attainment St	atus	
Fish and Wildlife habitat	Not Assessed		
Fish Consumption	Not Assessed		
Primary Contact Recreation	Not Assessed		
Secondary Contact Recreation	Not Assessed		
Clark Pond	RI0005011L-06	Waterbody Size: 20.4 A	Classification: A
Clark Pond. Foster			
Use Description	Use Attainment St	atus	
Fish and Wildlife habitat	Not Assessed		
Fish Consumption	Not Assessed		
Primary Contact Recreation	Not Assessed		
Secondary Contact Recreation	Not Assessed		
Briggs Pond	RI0005011L-07	Waterbody Size: 10.6 A	Classification: A
Briggs Pond. Coventry			
Use Description	Use Attainment St	atus	
Fish and Wildlife habitat	Not Assessed		
Fish Consumption	Not Assessed		
Primary Contact Recreation	Not Assessed		
Secondary Contact Recreation	Not Assessed		

Final April 1, 2008 Page 84 of 92

Thames River Basin			
Koszela Pond	RI0005011L-08	Waterbody Size: 6.24 A	Classification: A
Koszela Pond. Coventry			
Use Description	Use Attainment St	atus	
Fish and Wildlife habitat	Not Assessed	_	
Fish Consumption	Not Assessed		
Primary Contact Recreation	Not Assessed		
Secondary Contact Recreation	Not Assessed		
Little Grass Pond	RI0005011L-09	Waterbody Size: 8.21 A	Classification: A
Little Grass Pond. Coventry			
Use Description	Use Attainment St	atus	
Fish and Wildlife habitat	Not Assessed		
Fish Consumption	Not Assessed		
Primary Contact Recreation	Not Assessed		
Secondary Contact Recreation	Not Assessed		
Warwick Brook & Tribs	RI0005011R-02	Waterbody Size: 2.8 M	Classification: A
Warwick Brook and tributaries. Coventry			
Use Description	Use Attainment St	atus	
Fish and Wildlife habitat	Not Assessed		
Fish Consumption	Not Assessed		
Primary Contact Recreation	Not Assessed		
Secondary Contact Recreation	Not Assessed		
Roaring Brook & Tribs	RI0005011R-04	Waterbody Size: 8.23 M	Classification: A
Roaring Brook and tributaries. Coventry			
Use Description	Use Attainment St	atus	
Fish and Wildlife habitat	Not Assessed		
Fish Consumption	Not Assessed		
Primary Contact Recreation	Not Assessed		
Secondary Contact Recreation	Not Assessed		
West Meadow Brook & Trib	os RI0005011R-05	Waterbody Size: 5.58 M	Classification: A
West Meadow Brook and tributaries. Foste	er		
Use Description	Use Attainment St	atus	
Fish and Wildlife habitat	Not Assessed		
Fish Consumption	Not Assessed		
Primary Contact Recreation	Not Assessed		
Secondary Contact Recreation	Not Assessed		

Final April 1, 2008 Page 85 of 92

Thames River Basin				
Quanduck Brook & Tribs Quanduck Brook and tributaries. Foster	RI0005011R-06	Waterbody Size:	6.95 M	Classification: A
Use Description	Use Attainment St	tatus		
Fish and Wildlife habitat	Not Assessed			
Fish Consumption	Not Assessed			
Primary Contact Recreation	Not Assessed			
Secondary Contact Recreation	Not Assessed			
Salisbury Brook & Tribs	RI0005011R-07	Waterbody Size:	1.82 M	Classification: A
Salisbury Brook and tributaries. Foster				
Use Description	Use Attainment St	atus		
Fish and Wildlife habitat	Not Assessed			
Fish Consumption	Not Assessed			
Primary Contact Recreation	Not Assessed			
Secondary Contact Recreation	Not Assessed			
Vaughn Brook	RI0005011R-08	Waterbody Size:	0.27 M	Classification: A
Vaughn Brook. Coventry				
Use Description	Use Attainment St	tatus		
Fish and Wildlife habitat	Not Assessed			
Fish Consumption	Not Assessed			
Primary Contact Recreation	Not Assessed			
Secondary Contact Recreation	Not Assessed			
Sawmill Brook & Tribs	RI0005011R-09	Waterbody Size:	3.62 M	Classification: A
Sawmill Brook and tributaries. Coventry				
Use Description	Use Attainment St	atus		
Fish and Wildlife habitat	Not Assessed			
Fish Consumption	Not Assessed			
Primary Contact Recreation	Not Assessed			
Secondary Contact Recreation	Not Assessed			
Unnamed Trib to Koszela	RI0005011R-10	Waterbody Size:	2.20 M	Classification: A
Pond				
Unnamed Tributary to Koszela Pond. Cover	ntry			
Use Description	Use Attainment St	tatus		
Fish and Wildlife habitat	Not Assessed			
Fish Consumption	Not Assessed			
Primary Contact Recreation	Not Assessed			

Final April 1, 2008 Page 86 of 92

Thames River Basin			
Cedar Swamp Pond Cedar Swamp Pond. Burrillville	RI0005047L-05	Waterbody Size: 7.78 A	Classification: B
Use Description	Use Attainment St	atus	
Fish and Wildlife habitat	Not Assessed		
Fish Consumption	Not Assessed		
Primary Contact Recreation	Not Assessed		
Secondary Contact Recreation	Not Assessed		
Killingly Pond	RI0005047L-07	Waterbody Size: 46.9 A	Classification: B
Killingly Pond. Glocester			
Use Description	Use Attainment St	atus	
Fish and Wildlife habitat	Not Assessed		
Fish Consumption	Not Assessed		
Primary Contact Recreation	Not Assessed		
Secondary Contact Recreation	Not Assessed		
Hawkins Pond	RI0005047L-09	Waterbody Size: 11.3 A	Classification: B
Hawkins Pond. Glocester			
Use Description	Use Attainment St	atus	
Fish and Wildlife habitat	Not Assessed		
Fish Consumption	Not Assessed		
Primary Contact Recreation	Not Assessed		
Secondary Contact Recreation	Not Assessed		
Wilbur Pond	RI0005047L-10	Waterbody Size: 22.8 A	Classification: B
Wilbur Pond. Burrillville			
Use Description	Use Attainment St	atus	
Fish and Wildlife habitat	Not Assessed		
Fish Consumption	Not Assessed		
Primary Contact Recreation	Not Assessed		
Secondary Contact Recreation	Not Assessed		
Brown Brook & Tribs	RI0005047R-01	Waterbody Size: 3.27 M	Classification: B
Brown Brook and tributaries. Glocester,	Burrillville		
Use Description	Use Attainment St	atus	
Fish and Wildlife habitat	Not Assessed		
Fish Consumption	Not Assessed		
Primary Contact Recreation	Not Assessed		
Secondary Contact Recreation	Not Assessed		

Final April 1, 2008 Page 87 of 92

Thames River Basin			
Mowry Meadow Brook & Tribs	RI0005047R-03	Waterbody Size: 5.03 M	Classification: E
Mowry Meadow Brook and tributaries (Shar	dy Oak Brook). Glocester		
Use Description	Use Attainment Si	tatus	
Fish and Wildlife habitat	Not Assessed		
Fish Consumption	Not Assessed		
Primary Contact Recreation	Not Assessed		
Secondary Contact Recreation	Not Assessed		
Croff Farm Brook	RI0005047R-04	Waterbody Size: 1.25 M	Classification: B
Croff Farm Brook. Burrillville			
Use Description	Use Attainment Status		
Fish and Wildlife habitat	Not Assessed		
Fish Consumption	Not Assessed		
Primary Contact Recreation	Not Assessed		
Secondary Contact Recreation	Not Assessed		
Cold Spring Brook	RI0005047R-05	Waterbody Size: 0.57 M	Classification: B
Cold Spring Brook. Burrillville			
Use Description	Use Attainment Si	tatus	
Fish and Wildlife habitat	Not Assessed		
Fish Consumption	Not Assessed		
Primary Contact Recreation	Not Assessed		
Secondary Contact Recreation	Not Assessed		
Leeson Brook	RI0005047R-06	Waterbody Size: 0.7 M	Classification: B
Leeson Brook. Burrillville			
Use Description	Use Attainment Si	tatus	
Fish and Wildlife habitat	Not Assessed		
Fish Consumption	Not Assessed		
Primary Contact Recreation	Not Assessed		
Secondary Contact Recreation	Not Assessed		
Unnamed Trib to Killingly	RI0005047R-07	Waterbody Size: 0.76 M	Classification: B
Pond	. F. 4		
Unnamed Tributary to Killingly Pond. Gloc			
Use Description Fish and Wildlife habitat	Use Attainment Status Not Assessed		
Fish Consumption	Not Assessed		
Primary Contact Recreation	Not Assessed		
Secondary Contact Recreation	Not Assessed		

Final April 1, 2008 Page 88 of 92

Thames River Basin **Cady Brook** RI0005047R-08 Waterbody Size: 5.88 M Classification: B Cady Brook. Glocester Use Description **Use Attainment Status** Fish and Wildlife habitat Not Assessed Fish Consumption Not Assessed Primary Contact Recreation Not Assessed Secondary Contact Recreation Not Assessed **Unnamed Tribs to Bowdish** Waterbody Size: 1.80 M Classification: B RI0005047R-09 Reservoir Unnamed Tributaries to Bowdish Reservoir. Burrillville, Glocester Use Description Use Attainment Status Fish and Wildlife habitat Not Assessed Fish Consumption Not Assessed Primary Contact Recreation Not Assessed Secondary Contact Recreation Not Assessed **Unnamed Trib to Lake** RI0005047R-10 Waterbody Size: 1.04 M Classification: B Washington Unnamed Tributary to Lake Washington. Glocester **Use Description Use Attainment Status** Fish and Wildlife habitat Not Assessed Fish Consumption Not Assessed Primary Contact Recreation Not Assessed Secondary Contact Recreation Not Assessed **Unnamed Tribs to Wilbur** RI0005047R-11 Waterbody Size: 1.34 M Classification: B **Pond** Unnamed Tributaries to Wilbur Pond. Burrillville **Use Attainment Status Use Description** Fish and Wildlife habitat Not Assessed Fish Consumption Not Assessed Primary Contact Recreation Not Assessed Not Assessed Secondary Contact Recreation **Unnamed Tribs to Wakefield** RI0005047R-12 Waterbody Size: 1.04 M Classification: B Unnamed Tributaries to Wakefield Pond. Burrillville Use Description Use Attainment Status Fish and Wildlife habitat Not Assessed

Final April 1, 2008 Page 89 of 92

Not Assessed

Not Assessed

Not Assessed

Fish Consumption

Primary Contact Recreation

Secondary Contact Recreation

Thames River Basin

Unnamed Trib to Five Mile River

RI0005047R-13

Waterbody Size: 0.33 M

Classification: B

Unnamed Tributary to Five Mile River. Burrillville

Use Description	Use Attainment Status
Fish and Wildlife habitat	Not Assessed
Fish Consumption	Not Assessed
Primary Contact Recreation	Not Assessed
Secondary Contact Recreation	Not Assessed

Unnamed tributaries to Mowry Meadow Brook

RI0005047R-14

Waterbody Size: 1.97 M

Classification: B

Unnamed tributaries through White's Pond to confluence with Mowry Meadow Brook. Glocester

Use Description	Use Attainment Status
Fish and Wildlife habitat	Not Assessed
Fish Consumption	Not Assessed
Primary Contact Recreation	Not Assessed
Secondary Contact Recreation	Not Assessed

Final April 1, 2008 Page 90 of 92

Woonasquatucket River Ba	sin		
Harris Pond	RI0002007L-09	Waterbody Size: 10.1 A	Classification: B
Harris Pond. Smithfield			
Use Description	Use Attainment St	atus	
Fish and Wildlife habitat	Not Assessed		
Fish Consumption	Not Assessed		
Primary Contact Recreation	Not Assessed		
Secondary Contact Recreation	Not Assessed		
Mountaindale Reservoir	RI0002007L-10	Waterbody Size: 10.4 A	Classification: B
Mountaindale Reservoir. Smithfield			
Use Description	Use Attainment St	atus	
Fish and Wildlife habitat	Not Assessed		
Fish Consumption	Not Assessed		
Primary Contact Recreation	Not Assessed		
Secondary Contact Recreation	Not Assessed		
Hawkins Brook & Tribs	RI0002007R-04	Waterbody Size: 2.87 M	Classification: B
Hawkins Brook and tributaries. Smithfield			
Use Description	Use Attainment St	atus	
Fish and Wildlife habitat	Not Assessed		
Fish Consumption	Not Assessed		
Primary Contact Recreation	Not Assessed		
Secondary Contact Recreation	Not Assessed		
Reaper Brook	RI0002007R-06	Waterbody Size: 1.46 M	Classification: B
Reaper Brook. Smithfield			
Use Description	Use Attainment St	atus	
Fish and Wildlife habitat	Not Assessed		
Fish Consumption	Not Assessed		
Primary Contact Recreation	Not Assessed		
Secondary Contact Recreation	Not Assessed		
Shincott Brook & Tribs	RI0002007R-07	Waterbody Size: 4.03 M	Classification: B
Shincott Brook and tributaries. Glocester, S	mithfield		
Use Description	Use Attainment St	atus	
Fish and Wildlife habitat	Not Assessed		
Fish Consumption	Not Assessed		
Primary Contact Recreation	Not Assessed		
Secondary Contact Recreation	Not Assessed		

Final April 1, 2008 Page 91 of 92

Woonasquatucket River Basin **Stillwater River & Tribs** RI0002007R-09 Waterbody Size: 6.11 M Classification: B Stillwater River and tributaries. Smithfield Use Description **Use Attainment Status** Fish and Wildlife habitat Not Assessed Fish Consumption Not Assessed Primary Contact Recreation Not Assessed Secondary Contact Recreation Not Assessed **Unnamed Tribs to Stillwater** RI0002007R-12 Waterbody Size: 4.24 M Classification: B **Pond** Unnamed Tributaries to Stillwater Pond. Smithfield **Use Description** Use Attainment Status Fish and Wildlife habitat Not Assessed Fish Consumption Not Assessed Primary Contact Recreation Not Assessed Secondary Contact Recreation Not Assessed **Unnamed Tribs to** RI0002007R-13 Waterbody Size: 2.67 M Classification: B Woonasquatucket Reservoir Unnamed Tributaries to Woonasquatucket Reservoir. Johnston **Use Description** Use Attainment Status Fish and Wildlife habitat Not Assessed Fish Consumption Not Assessed Primary Contact Recreation Not Assessed Secondary Contact Recreation Not Assessed **Unnamed Tribs to** Classification: B RI0002007R-16 Waterbody Size: 5.24 M Georgiaville Pond Unnamed Tributaries to Georgiaville Pond. Smithfield Use Attainment Status **Use Description** Fish and Wildlife habitat Not Assessed Fish Consumption Not Assessed Primary Contact Recreation Not Assessed Secondary Contact Recreation Not Assessed Airport Creek Waterbody Size: 0.69 M Classification: B RI0002007R-17 Airport Creek. Smithfield **Use Description** Use Attainment Status Fish and Wildlife habitat Not Assessed Fish Consumption Not Assessed Primary Contact Recreation Not Assessed Secondary Contact Recreation Not Assessed

Final April 1, 2008 Page 92 of 92

2008 Category 4A Waters

Waters for which a TMDL has been Approved

Coastal Waters

Sakonnet River RI0010031E-01A Waterbody Size: 0.3 S Classification: SA

Sakonnet River waters in the vicinity of Portsmouth Park north of a line extending from the southwesternmost corner of the Stone Bridge in Tiverton to the easternmost extension of Morningside Lane in Portsmouth. Portsmouth, Tiverton

The Cove, Island Park		RI0010031E-03B	Waterbody Size: 0.2 S	S Classification: SA	
Shellfish Consumption	Not Supporting	Fecal Coliform		4/7/2005	
Secondary Contact Recreation	Not Assessed				
Primary Contact Recreation	Not Assessed				
Fish Consumption	Not Assessed				
Fish and Wildlife habitat	Not Assessed				
Use Description	Use Attainment Status	Cause/Impairme	nt	TMDL Approval Date	Comment

The Cove, Island Park south of a line from the southern end of Hummock Point to the RIDEM Range marker located at the eastern extremity of a point of land on the western shore of The Cove. Portsmouth

Use Description	Use Attainment Status	Cause/Impairment	TMDL Approval Date	Comment
Fish and Wildlife habitat	Not Assessed			
Fish Consumption	Fully Supporting			
Primary Contact Recreation	Fully Supporting			
Secondary Contact Recreation	Fully Supporting			
Shellfish Consumption	Not Supporting	Fecal Coliform	4/7/2005	

Final April 1, 2008 Page 1 of 21

Coastal Waters

Ninigret Pond RI0010043E-04B Waterbody Size: 0.2 S Classification: SA

Ninigret Pond waters, including Tockwotten Cove, east of a line from the DEM Range marker located on the shore directly eastward of pole number 16-1 at the end of Starrett Drive, to the DEM Range marker located at the end of Florence Avenue, and west of the breachway entrance to Green Hill Pond. Charlestown

Use Description	Use Attainment Status	Cause/Impairm		IDL val Date	Comment
Fish and Wildlife habitat	Not Assessed				
Fish Consumption	Fully Supporting				
Primary Contact Recreation	Fully Supporting				
Secondary Contact Recreation	Fully Supporting				
Shellfish Consumption	Not Supporting	Fecal Coliform	2/16/2	2006	
Factory Pond Stream &		RI0010043R-02	Waterbody Size: 1.1 M	Classification: A	
Factory Pond Stream and tributa	ries. South Kingstown				
			TM	IDL	

Use Description	Use Attainment Status	Cause/Impairment	Approval Date	Comment
Fish and Wildlife habitat	Not Assessed			
Fish Consumption	Not Assessed			
Primary Contact Recreation	Not Supporting	Fecal Coliform	2/16/2006	
Secondary Contact Recreation	Not Supporting	Fecal Coliform	2/16/2006	
	·		·	·

Teal Pond Stream RI0010043R-04 Waterbody Size: 0.4 M Classification: A

Teal Pond Stream. South Kingstown

			TMDL	
Use Description	Use Attainment Status	Cause/Impairment	Approval Date	Comment
Fish and Wildlife habitat	Not Assessed			
Fish Consumption	Not Assessed			
Primary Contact Recreation	Not Supporting	Fecal Coliform	2/16/2006	
Secondary Contact Recreation	Not Supporting	Fecal Coliform	2/16/2006	

Final April 1, 2008 Page 2 of 21

Coastal Waters

Secondary Contact Recreation

Not Supporting

RI0010044E-01A Waterbody Size: 0.9 S Classification: SA **Pettaquamscutt River** Pettaquamscutt (Narrow) River exclusive of the waters noted below, from the headwaters at the end of Gilbert Stuart Stream to the mouth of the river including Pettaquamscutt Cove. North Kingstown, South Kingstown, Narragansett **TMDL** Approval Date Use Description Use Attainment Status Cause/Impairment Comment Fish and Wildlife habitat **Fully Supporting** Fish Consumption **Fully Supporting** Primary Contact Recreation **Fully Supporting** Secondary Contact Recreation **Fully Supporting** Shellfish Consumption Fecal Coliform 4/29/2002 Not Supporting **Pettaquamscutt River** RI0010044E-01B Waterbody Size:).002 S Classification: SA{b} Pettaquamscutt (Narrow) River waters in the vicinity of the marina at Middle Bridge. Narragansett **TMDL** Approval Date Use Description Use Attainment Status Cause/Impairment Comment Fish and Wildlife habitat **Fully Supporting** Fish Consumption **Fully Supporting** Primary Contact Recreation **Fully Supporting** Secondary Contact Recreation **Fully Supporting** Fecal Coliform 4/29/2002 Shellfish Consumption Not Supporting RI0010044R-03 Waterbody Size: 2.1 M Classification: A **Crooked Brook** Crooked Brook. Narragansett **TMDL** Approval Date Use Description Use Attainment Status Cause/Impairment **Comment** Fish and Wildlife habitat **Fully Supporting** Fish Consumption Not Assessed Primary Contact Recreation Fecal Coliform 2/19/2003 Not Supporting

2/19/2003

Final April 1, 2008 Page 3 of 21

Fecal Coliform

Mumford Brook	1	RI0010044R-10	Waterbody Size: 0.3 M	Classification: A	
Mumford Brook. South Kingstov	wn, Narragansett				
Use Description	Use Attainment Status	Cause/Impairment		TMDL pproval Date	Comment
Fish and Wildlife habitat	Not Assessed				
Fish Consumption	Not Assessed				
Primary Contact Recreation	Not Supporting	Fecal Coliform		4/29/2002	
Secondary Contact Recreation	Not Supporting	Fecal Coliform		4/29/2002	
Indian Lake]	RI0010045L-04	Waterbody Size: 260 A	Classification: B	
Indian Lake. South Kingstown					
U D window	II Adding and States	Common / Instrument	A	TMDL pproval Date	Communit
Use Description	Use Attainment Status	Cause/Impairment	A	pprovai Daie	Comment
Fish and Wildlife habitat	Fully Supporting			12/20/2007	
Fish Consumption	Not Supporting	Mercury in Fish Tissue		12/20/2007	
Primary Contact Recreation	Fully Supporting				
Secondary Contact Recreation	Fully Supporting				
Mitchell Brook]	RI0010045R-03A	Waterbody Size: 1.6 M	Classification: B	
Mitchell Brook headwaters to the	e Rose Hill Landfill property. South	Kingstown			
Use Description	Use Attainment Status	Cause/Impairment		TMDL pproval Date	Comment
Fish and Wildlife habitat	Not Assessed				
Fish Consumption	Not Assessed				
Primary Contact Recreation	Not Supporting	Fecal Coliform		7/31/2003	

Final April 1, 2008 Page 4 of 21

Coastal Waters					
Rocky Brook & Tribs		RI0010045R-04	Waterbody Size: 4	4 M Classification: B	
Rocky Brook and tributaries. So	outh Kingstown				
Use Description	Use Attainment Status	Cause/Impairment		TMDL Approval Date	Comment
Fish and Wildlife habitat	Not Assessed				
Fish Consumption	Not Assessed				
Primary Contact Recreation	Not Supporting	Fecal Coliform		7/31/2003	
Secondary Contact Recreation	Not Supporting	Fecal Coliform		7/31/2003	
Almy Pond		RI0010047L-01	Waterbody Size: 50	O A Classification: A	
Almy Pond. Newport					
Use Description	Use Attainment Status	Cause/Impairment		TMDL Approval Date	Comment
Fish and Wildlife habitat	Not Supporting	Phosphorus (Total)		9/27/2007	
Fish Consumption	Not Assessed				
Primary Contact Recreation	Fully Supporting				
Secondary Contact Recreation	Fully Supporting				

Final April 1, 2008 Page 5 of 21

Brickyard Pond		RI0007020L-02	Waterbody Size:	84 A	Classification: B	
Brickyard Pond. Barrington						
					MDL	
Use Description	Use Attainment Status	Cause/Impairment		Appro	val Date	Comment
Fish and Wildlife habitat	Not Supporting	Phosphorus (Total)		9/27/	2007	
		Oxygen, Dissolved		9/27/	2007	
Fish Consumption	Not Assessed					
Primary Contact Recreation	Fully Supporting					
Secondary Contact Recreation	Fully Supporting					
Barrington River		RI0007021E-01A	Waterbody Size:	1 S	Classification: SA	
•	l Dam in East Providence to the Eas	t Bay Bike Path trestle in Barrington app	roximately 2500 feet	north of the co	nfluence with the Palmer River. E	ast Providence, Barrington
C		,	•		MDL	
Use Description	Use Attainment Status	Cause/Impairment		Appro	val Date	Comment
Use Description Fish and Wildlife habitat	Not Assessed	Cause/Impairment		Appro	val Date	Comment
		Cause/Impairment		Appro	val Date	Comment
Fish and Wildlife habitat	Not Assessed	Cause/Impairment		Appro	val Date	Comment
Fish and Wildlife habitat Fish Consumption	Not Assessed Fully Supporting	<u>Cause/Impairment</u>		<u>Appro</u>	val Date	Comment
Fish and Wildlife habitat Fish Consumption Primary Contact Recreation	Not Assessed Fully Supporting Fully Supporting	Cause/Impairment Fecal Coliform		<u>Appro</u> 9/30/		Comment
Fish and Wildlife habitat Fish Consumption Primary Contact Recreation Secondary Contact Recreation	Not Assessed Fully Supporting Fully Supporting Fully Supporting Not Supporting		Waterbody Size:			Comment
Fish and Wildlife habitat Fish Consumption Primary Contact Recreation Secondary Contact Recreation Shellfish Consumption	Not Assessed Fully Supporting Fully Supporting Fully Supporting Not Supporting	Fecal Coliform	Waterbody Size:	9/30/	2002	Comment
Fish and Wildlife habitat Fish Consumption Primary Contact Recreation Secondary Contact Recreation Shellfish Consumption Warwick Pond	Not Assessed Fully Supporting Fully Supporting Fully Supporting Not Supporting	Fecal Coliform	Waterbody Size:	9/30/ 85 A	2002	Comment
Fish and Wildlife habitat Fish Consumption Primary Contact Recreation Secondary Contact Recreation Shellfish Consumption Warwick Pond	Not Assessed Fully Supporting Fully Supporting Fully Supporting Not Supporting	Fecal Coliform	Waterbody Size:	9/30/ 85 A	2002 Classification: B	Comment
Fish and Wildlife habitat Fish Consumption Primary Contact Recreation Secondary Contact Recreation Shellfish Consumption Warwick Pond Warwick Pond. Warwick	Not Assessed Fully Supporting Fully Supporting Fully Supporting Not Supporting	Fecal Coliform RI0007024L-02	Waterbody Size:	9/30/ 85 A	2002 Classification: B ADL val Date	
Fish and Wildlife habitat Fish Consumption Primary Contact Recreation Secondary Contact Recreation Shellfish Consumption Warwick Pond Warwick Pond. Warwick Use Description	Not Assessed Fully Supporting Fully Supporting Fully Supporting Not Supporting	Fecal Coliform RI0007024L-02 Cause/Impairment	Waterbody Size:	9/30/ 85 A <i>TM</i> <i>Appro</i>	2002 Classification: B ADL val Date 2007	
Fish and Wildlife habitat Fish Consumption Primary Contact Recreation Secondary Contact Recreation Shellfish Consumption Warwick Pond Warwick Pond. Warwick Use Description	Not Assessed Fully Supporting Fully Supporting Fully Supporting Not Supporting	Fecal Coliform RI0007024L-02 Cause/Impairment Phosphorus (Total)	Waterbody Size:	9/30/ 85 A TN Appro 9/27/	2002 Classification: B ADL val Date 2007	
Fish and Wildlife habitat Fish Consumption Primary Contact Recreation Secondary Contact Recreation Shellfish Consumption Warwick Pond Warwick Pond Warwick Pond. Warwick Use Description Fish and Wildlife habitat	Not Assessed Fully Supporting Fully Supporting Fully Supporting Not Supporting Vse Attainment Status Not Supporting	Fecal Coliform RI0007024L-02 Cause/Impairment Phosphorus (Total)	Waterbody Size:	9/30/ 85 A TN Appro 9/27/	2002 Classification: B ADL val Date 2007	

Final April 1, 2008 Page 6 of 21

Gorton Pond Gorton Pond. Warwick		RI0007025L-01	Waterbody Size:	58 A	Classifica	ation: B	
Use Description	Use Attainment Status	Cause/Impairment			TMDL Approval Date		Comment
Fish and Wildlife habitat	Not Supporting	Excess Algal Growth			9/27/2007		
		Non-Native Aquatic Plants				No TMDL required. In pollutant.	mpairment is not a
		Phosphorus (Total)			9/27/2007		
		Oxygen, Dissolved			9/27/2007		
Fish Consumption	Fully Supporting						
Primary Contact Recreation	Fully Supporting						
Secondary Contact Recreation	Fully Supporting						
Dark Entry Brook		RI0007025R-04	Waterbody Size:	2.1 M	1 Classifica	ntion: B	
Dark Entry Brook. Warwick, Ea	st Greenwich						
					TMDL		
Use Description	Use Attainment Status	Cause/Impairment		_	Approval Date		Comment
Fish and Wildlife habitat	Not Assessed						
Fish Consumption	Not Assessed						
Primary Contact Recreation	Not Supporting	Fecal Coliform			2/16/2006		
Secondary Contact Recreation	Not Supporting	Fecal Coliform			2/16/2006		
Tuscatucket Brook		RI0007025R-05	Waterbody Size:	1.3 M	1 Classifica	ntion: A	
Tuscatucket Brook. Warwick							
					<i>TMDL</i>		
Use Description	Use Attainment Status	Cause/Impairment			Approval Date		Comment
Fish and Wildlife habitat	Not Assessed						
Fish Consumption	Not Assessed						
Primary Contact Recreation	Not Supporting	Fecal Coliform			2/16/2006		

Final April 1, 2008 Page 7 of 21

Narragansett Basin	1					
Baker Creek Baker Creek. Warwick		RI0007025R-06	Waterbody Size:	0.5 M	Classification: A	
Use Description	Use Attainment Status	Cause/Impairment			ADL val Date	Comment
Fish and Wildlife habitat	Not Assessed					
Fish Consumption	Not Assessed					
Primary Contact Recreation	Not Supporting	Fecal Coliform		2/16/	2006	
Secondary Contact Recreation	Not Supporting	Fecal Coliform		2/16/	2006	
Southern Creek (Carpo	enter Brook)	RI0007025R-09	Waterbody Size:	1.4 M	Classification: A	
Southern Creek (Carpenter Broo						
· · · ·	,			TA	MDL	
Use Description	Use Attainment Status	Cause/Impairment			val Date	Comment
Fish and Wildlife habitat	Not Assessed					
Fish Consumption	Not Assessed					
Primary Contact Recreation	Not Supporting	Fecal Coliform		2/16/	2006	
Secondary Contact Recreation	Not Supporting	Fecal Coliform		2/16/	2006	
Greenwood Creek		RI0007025R-11	Waterbody Size:	0.6 M	Classification: B	
Greenwood Creek. Warwick						
				$T\lambda$	MDL	
Use Description	Use Attainment Status	Cause/Impairment			val Date	Comment
Fish and Wildlife habitat	Not Assessed					
Fish Consumption	Not Assessed					
Primary Contact Recreation	Not Supporting	Fecal Coliform		2/16/	2006	
Secondary Contact Recreation	Not Supporting	Fecal Coliform		2/16/	2006	

Final April 1, 2008 Page 8 of 21

Narragansett Basin					
Gorton Pond Trib Gorton Pond Tributary. Warwick	ς.	RI0007025R-13	Waterbody Size: 0.4 M	M Classification: B	
Use Description	Use Attainment Status	Cause/Impairment		TMDL Approval Date	Comment
Fish and Wildlife habitat	Not Assessed	Cause/Impairment		IIpprovid Date	Соттен
Fish Consumption	Not Assessed				
Primary Contact Recreation	Not Supporting	Fecal Coliform		2/16/2006	
Secondary Contact Recreation	Not Supporting	Fecal Coliform		2/16/2006	
Mill Brook		RI0007025R-14	Waterbody Size: 0.4 M	Classification: B	
Mill Brook. Warwick					
				TMDL	
Use Description	Use Attainment Status	Cause/Impairment		Approval Date	Comment
Fish and Wildlife habitat	Not Assessed				
Fish Consumption	Not Assessed				
Primary Contact Recreation	Not Supporting	Fecal Coliform		2/16/2006	
Secondary Contact Recreation	Not Supporting	Fecal Coliform		2/16/2006	
Saddle Brook		RI0007025R-16	Waterbody Size: 3.0 M	Classification: B	
Saddle Brook. West Warwick, W	Varwick, East Greenwich.				
				TMDL	
Use Description	Use Attainment Status	Cause/Impairment		Approval Date	Comment
Fish and Wildlife habitat	Not Assessed				
Fish Consumption	Not Assessed				
Primary Contact Recreation	Not Supporting	Fecal Coliform		2/16/2006	
Secondary Contact Recreation	Not Supporting	Fecal Coliform		2/16/2006	

Final April 1, 2008 Page 9 of 21

Narragansett Basin	l				
Fry Brook & Tribs		RI0007028R-02	Waterbody Size: 7.2 M	Classification: B	
Fry Brook and tributaries. West	Warwick, East Greenwich				
Use Description	Use Attainment Status	Cause/Impairment	TMI Approve		Comment
Fish and Wildlife habitat	Not Assessed				
Fish Consumption	Not Assessed				
Primary Contact Recreation	Not Supporting	Fecal Coliform	1/25/20	001	
Secondary Contact Recreation	Not Supporting	Fecal Coliform	1/25/20	001	
Hunt River		RI0007028R-03A	Waterbody Size: 5.4 M	Classification: A	
Hunt River headwaters to French	htown Road. East Greenwich, Nor	th Kingstown			
Use Description	Use Attainment Status	Cause/Impairment	TMI Approve	-	Comment
Fish and Wildlife habitat	Not Assessed				
Fish Consumption	Not Assessed				
Primary Contact Recreation	Not Supporting	Fecal Coliform	1/25/20	001	
Secondary Contact Recreation	Not Supporting	Fecal Coliform	1/25/20	001	
Hunt River & Tribs		RI0007028R-03B	Waterbody Size: 1.3 M	Classification: B	
Hunt River and tributaries from	Frenchtown Road to the Brown and	d Sharpe discharge point located approxir	nately 0.55 miles downstream of French	htown Road. East Greenwich, N	North Kingstown
Use Description	Use Attainment Status	Cause/Impairment	TMI Approve		Comment
Fish and Wildlife habitat	Not Assessed				

1/25/2001

1/25/2001

Final April 1, 2008 Page 10 of 21

Fecal Coliform

Fecal Coliform

Fish Consumption

Primary Contact Recreation

Secondary Contact Recreation

Not Assessed

Not Supporting

Not Supporting

Narragansett Basin

Hunt River RI0007028R-03C Waterbody Size: 1.0 M Classification: B1

Hunt River from the Brown and Sharpe discharge point located approximately 0.55 miles downstream of Frenchtown Road, to Austin Road. East Greenwich, North Kingstown

TMDL
Approval Date _____ Comme

Use Description	Use Attainment Status	Cause/Impairme	ent Approv	al Date	Comment
Fish and Wildlife habitat	Fully Supporting				
Fish Consumption	Not Assessed				
Primary Contact Recreation	Not Supporting	Fecal Coliform	1/25/20	001	
Secondary Contact Recreation	Not Supporting	Fecal Coliform	1/25/20	001	
Scrabbletown Brook		RI0007028R-06	Waterbody Size: 3.2 M	Classification: A	

Scrabbletown Brook. East Greenwich, North Kingstown

Use Description	Use Attainment Status	Cause/Impairment	TMDL Approval Date	Comment
Fish and Wildlife habitat	Not Assessed	•	<u> </u>	
Fish Consumption	Not Assessed			
Primary Contact Recreation	Not Supporting	Fecal Coliform	1/25/2001	
Secondary Contact Recreation	Not Supporting	Fecal Coliform	1/25/2001	

Final April 1, 2008 Page 11 of 21

1 tall againsett Dasiii	Narra	gansett	Basin
-------------------------	-------	---------	-------

Kickemuit Reservoir (V	Warren Reservoir)	RI0007034L-01	Waterbody Size: 4	2 A Classi	fication: AA
Kickemuit Reservoir (Warren Re	eservoir). Warren				
Use Description	Use Attainment Status	Cause/Impairment		TMDL Approval Date	Comment
Fish and Wildlife habitat	Not Supporting	Taste and Odor		9/28/2006	
		Excess Algal Growth		9/28/2006	
		Turbidity		9/28/2006	
		Phosphorus (Total)		9/28/2006	
Fish Consumption	Not Assessed				
Primary Contact Recreation	Not Supporting	Fecal Coliform		9/28/2006	
Public Drinking Water Supply	Not Supporting	Taste and Odor		9/28/2006	These surface water impairments should not be interpreted as violations of the Safe Drinking Water Act (SDWA) standards since the water is treated at the BCWA water treatment plant prior to distribution and the finished water is monitored separately for compliance with SDWA standards.
		Excess Algal Growth		9/28/2006	
		Turbidity		9/28/2006	
		Phosphorus (Total)		9/28/2006	
Secondary Contact Recreation	Not Supporting	Fecal Coliform		9/28/2006	
North Easton Pond (Gr	reen End Pond)	RI0007035L-03	Waterbody Size: 11	0 A Classi	fication: AA
North Easton Pond (Green End I	Pond). Middletown, Newport				
Use Description	Use Attainment Status	Cause/Impairment		TMDL Approval Date	Comment
Fish and Wildlife habitat	Not Supporting	Other flow regime alteration	ns		Impairment associated with water level fluctuations.
		Excess Algal Growth		9/27/2007	
		Phosphorus (Total)		9/27/2007	
Fish Consumption	Not Assessed				
Primary Contact Recreation	Not Assessed				
Public Drinking Water Supply	Fully Supporting				
Secondary Contact Recreation	Not Assessed				

Final April 1, 2008 Page 12 of 21

Narragansett Basin

Stafford Pond RI0007037L-01 Waterbody Size: 480 A Classification: AA

Stafford Pond. Tiverton

Use Description	Use Attainment Status	Cause/Impairment	TMDL Approval Date	Comment
Fish and Wildlife habitat	Not Supporting	Excess Algal Growth	3/23/1999	
		Phosphorus (Total)	3/23/1999	
		Oxygen, Dissolved	3/23/1999	
Fish Consumption	Not Assessed			
Primary Contact Recreation	Fully Supporting			
Public Drinking Water Supply	Fully Supporting			
Secondary Contact Recreation	Fully Supporting			

Final April 1, 2008 Page 13 of 21

Watchaug Pond		RI0008039L-02	Waterbody Size:	570 A	Classification: B	
Watchaug Pond. Charlestown						
Use Description	Use Attainment Status	Cause/Impairment			MDL oval Date	Comment
Fish and Wildlife habitat	Fully Supporting	Cause/Impairment				Commen
Fish Consumption	Not Supporting	Mercury in Fish Tissue		12/20)/2007	
Primary Contact Recreation	Fully Supporting	,				
Secondary Contact Recreation	Fully Supporting					
Meadowbrook Pond (S	andy Pond)	RI0008039L-05	Waterbody Size:	23 A	Classification: A	
Meadowbrook Pond (Sandy Pon	•					
•				TA	MDL	
Use Description	Use Attainment Status	Cause/Impairment			oval Date	Comment
Fish and Wildlife habitat	Fully Supporting					
Fish Consumption	Not Supporting	Mercury in Fish Tissue		12/20	/2007	
Primary Contact Recreation	Fully Supporting					
Secondary Contact Recreation	Fully Supporting					
Tucker Pond		RI0008039L-08	Waterbody Size:	93 A	Classification: B	
Tucker Pond. South Kingstown						
				TA	MDL	
Use Description	Use Attainment Status	Cause/Impairment		Appro	oval Date	Comment
Fish and Wildlife habitat	Not Supporting	Non-Native Aquatic Plants			No TM polluta	IDL required. Impairment is not a nt.
Fish Consumption	Not Supporting	Mercury in Fish Tissue		12/20	/2007	
Primary Contact Recreation	Fully Supporting					
Secondary Contact Recreation	Fully Supporting					

Final April 1, 2008 Page 14 of 21

Larkin Pond		RI0008039L-11	Waterbody Size:	42 A	Classification:	В
Larkin Pond. South Kingstown						
				TMDI		
Use Description	Use Attainment Status	Cause/Impairment		Approval	<u>Date</u>	Comment
Fish and Wildlife habitat	Not Supporting	Non-Native Aquatic Plants				TMDL required. Impairment is not a lutant.
Fish Consumption	Not Supporting	Mercury in Fish Tissue		12/20/200	07	
Primary Contact Recreation	Not Assessed					
Secondary Contact Recreation	Not Assessed					
Barber Pond		RI0008039L-14	Waterbody Size:	28 A	Classification:	В
Barber Pond. South Kingstown						
Use Description	Use Attainment Status	Cause/Impairment		TMDI Approval		Comment
Fish and Wildlife habitat	Not Supporting	Non-Native Aquatic Plants	_			TMDL required. Impairment is not a lutant.
		Oxygen, Dissolved		6/26/200	4	
Fish Consumption	Not Assessed					
Primary Contact Recreation	Fully Supporting					
Secondary Contact Recreation	Fully Supporting					
Yawgoo Pond		RI0008039L-15	Waterbody Size: 14	40 A	Classification:	A
Yawgoo Pond. Exeter, South King	gstown					
Use Description	Use Attainment Status	Cause/Impairment		TMDI Approval		Comment
Use Description		Phosphorus (Total)		- 11		Comment
Tital, and Williams, 1, 1, 1, 1, 1, 4		PROSPROTUS (TOTAL)		6/26/200	4	
Fish and Wildlife habitat	Not Supporting	_		6/26/200	4	
Fish and Wildlife habitat	Not Supporting	Oxygen, Dissolved		6/26/200		
		Oxygen, Dissolved Excess Algal Growth		6/26/200	4	
Fish and Wildlife habitat Fish Consumption Primary Contact Recreation	Not Supporting Not Supporting Fully Supporting	Oxygen, Dissolved			4	

Final April 1, 2008 Page 15 of 21

Alton Pond		RI0008040L-01	Waterbody Size:	44 A	Classification: B	
Alton Pond. Hopkinton		MOOOOO+OL OI				
7 mon 1 ond. 110pkinton				TI	MDL	
Use Description	Use Attainment Status	Cause/Impairment			oval Date	Comment
Fish and Wildlife habitat	Fully Supporting		_			
Fish Consumption	Not Supporting	Mercury in Fish Tissue		12/20	/2007	
Primary Contact Recreation	Fully Supporting					
Secondary Contact Recreation	Fully Supporting					
Ashville Pond		RI0008040L-04	Waterbody Size:	26 A	Classification: B	
Ashville Pond. Hopkinton						
				TA	MDL	
Use Description	Use Attainment Status	Cause/Impairment		Appro	oval Date	Comment
Fish and Wildlife habitat	Not Assessed					
Fish Consumption	Not Supporting	Mercury in Fish Tissue		12/20	/2007	
Primary Contact Recreation	Not Assessed					
Secondary Contact Recreation	Not Assessed					
Wincheck Pond		RI0008040L-06	Waterbody Size:	150 A	Classification: B	
Wincheck Pond. Hopkinton						
				TA	MDL	
Use Description	Use Attainment Status	Cause/Impairment		Appro	oval Date	Comment
Fish and Wildlife habitat	Not Supporting	Non-Native Aquatic Plants			No TMDL re pollutant.	equired. Impairment is not a
Fish Consumption	Not Supporting	Mercury in Fish Tissue		12/20	/2007	
Primary Contact Recreation	Fully Supporting					
Secondary Contact Recreation	Fully Supporting					

Final April 1, 2008 Page 16 of 21

Yawgoog Pond		RI0008040L-07	Waterbody Size:	160 A	Classification: AA	
Yawgoog pond. Hopkinton						
					<i>IDL</i>	
Use Description	Use Attainment Status	Cause/Impairment		Appro	val Date	Comment
Fish and Wildlife habitat	Not Assessed					
Fish Consumption	Not Supporting	Mercury in Fish Tissue		12/20/	2007	
Primary Contact Recreation	Fully Supporting					
Public Drinking Water Supply	Fully Supporting					
Secondary Contact Recreation	Fully Supporting					
Locustville Pond		RI0008040L-10	Waterbody Size:	82 A	Classification: B	
Locustville Pond. Hopkinton						
				TM	<i>IDL</i>	
Use Description	Use Attainment Status	Cause/Impairment		Appro	val Date	Comment
Fish and Wildlife habitat	Not Supporting	Non-Native Aquatic Plants			No TM pollutar	DL required. Impairment is not a nt.
Fish Consumption	Not Supporting	Mercury in Fish Tissue		12/20/	2007	
Primary Contact Recreation	Fully Supporting					
Secondary Contact Recreation	Fully Supporting					
Wyoming Pond		RI0008040L-11	Waterbody Size:	34 A	Classification: B	
Wyoming Pond. Hopkinton						
					TDL .	
Use Description	Use Attainment Status	Cause/Impairment		Appro	val Date	Comment
Fish and Wildlife habitat	Fully Supporting					
Fish Consumption	Not Supporting	Mercury in Fish Tissue		12/20/	2007	
Fish Consumption Primary Contact Recreation	Not Supporting Fully Supporting	Mercury in Fish Tissue		12/20/	2007	

Final April 1, 2008 Page 17 of 21

Pawcatuck River B	asin					
Browning Mill Pond (A	,	RI0008040L-13	Waterbody Size:	50 A	Classification: B	
Use Description	Use Attainment Status	Cause/Impairment			TMDL pproval Date	Comment
Fish and Wildlife habitat	Fully Supporting					
Fish Consumption	Not Supporting	Mercury in Fish Tissue		1	2/20/2007	
Primary Contact Recreation	Fully Supporting					
Secondary Contact Recreation	Fully Supporting					
Boone Lake		RI0008040L-14	Waterbody Size:	46 A	Classification: B	
Boone Lake. Exeter						
					TMDL	
Use Description	Use Attainment Status	Cause/Impairment		A_{I}	pproval Date	Comment
Fish and Wildlife habitat	Fully Supporting					
Fish Consumption	Not Supporting	Mercury in Fish Tissue		1	2/20/2007	
Primary Contact Recreation	Fully Supporting					
Secondary Contact Recreation	Fully Supporting					
Eisenhower Lake		RI0008040L-16	Waterbody Size:	55 A	Classification: A	
Eisenhower Lake. West Green	wich					
					TMDL	
Use Description	Use Attainment Status	Cause/Impairment		A_{I}	pproval Date	Comment
Fish and Wildlife habitat	Not Assessed					
Fish Consumption	Not Supporting	Mercury in Fish Tissue		1	2/20/2007	
Primary Contact Recreation	Not Assessed					
Secondary Contact Recreation	Not Assessed					

Final April 1, 2008 Page 18 of 21

Pawtuxet River Basi	in				
Quidnick Reservoir Quidneck Reservoir. Coventry		RI0006013L-04	Waterbody Size: 170	0 A Classifica	ation: B
Use Description	Use Attainment Status	Cause/Impairment		TMDL Approval Date	Comment
Fish and Wildlife habitat	Not Assessed				
Fish Consumption	Not Supporting	Mercury in Fish Tissue		12/20/2007	
Primary Contact Recreation	Fully Supporting				
Secondary Contact Recreation	Fully Supporting				
Tiogue Lake		RI0006014L-02	Waterbody Size: 23	0 A Classific	ation: B
Tiogue Lake. Coventry					
				TMDL	
Use Description	Use Attainment Status	Cause/Impairment		Approval Date	Comment
Fish and Wildlife habitat	Not Supporting	Nonnative Fish, Shellfish, o	or Zooplankton		No TMDL required. Impairment is not a pollutant.
		Non-Native Aquatic Plants			No TMDL required. Impairment is not a pollutant.
Fish Consumption	Not Supporting	Mercury in Fish Tissue		12/20/2007	
Primary Contact Recreation	Fully Supporting				
Secondary Contact Recreation	Fully Supporting				
Upper Dam Pond		RI0006014L-04	Waterbody Size: 20	0 A Classific	ation: B
Upper Dam Pond. Coventry					
Use Description	Use Attainment Status	Cause/Impairment		TMDL Approval Date	Comment
Fish and Wildlife habitat	Not Supporting	Phosphorus (Total)		9/27/2007	
Fish Consumption	Not Assessed				
Primary Contact Recreation	Fully Supporting				
Secondary Contact Recreation	Fully Supporting				

Final April 1, 2008 Page 19 of 21

Pawtuxet River Bas	sin				
J.L. Curran Reservoir Reservoir)	(Fiskeville	RI0006016L-02	Waterbody Size:	46 A Classification: B	
J.L. Curran Reservoir (Fiskeville	e Reservoir). Cranston				
()	, ,			TMDL	
Use Description	Use Attainment Status	Cause/Impairment		Approval Date	Comment
Fish and Wildlife habitat	Not Assessed		_		
Fish Consumption	Not Supporting	Mercury in Fish Tissue		12/20/2007	
Primary Contact Recreation	Not Assessed				
Secondary Contact Recreation	Not Assessed				
Spectacle Pond		RI0006017L-07	Waterbody Size:	39 A Classification: B	
Spectacle Pond. Cranston					
				TMDL	
Use Description	Use Attainment Status	Cause/Impairment		Approval Date	Comment
Fish and Wildlife habitat	Not Supporting	Phosphorus (Total)		9/27/2007	
		Excess Algal Growth		9/27/2007	
Fish Consumption	Not Assessed				
Primary Contact Recreation	Fully Supporting				
Secondary Contact Recreation	Fully Supporting				
Sand Pond (N. of Airpo	ort)	RI0006017L-09	Waterbody Size:	12 A Classification: B	
Sand Pond (North of Airport). V	,				
Use Description	Use Attainment Status	Cause/Impairment		TMDL Approval Date	Comment
Fish and Wildlife habitat	Not Supporting	Phosphorus (Total)		9/27/2007	
		Oxygen, Dissolved		9/27/2007	
Fish Consumption	Not Assessed				
Primary Contact Recreation	Fully Supporting				
Secondary Contact Recreation	Fully Supporting				

Final April 1, 2008 Page 20 of 21

Woonasquatucket River Basin

Assapumpset Brook & Tribs

RI0002007R-01

Waterbody Size: 5.9 M

Classification: B

Assapumpset Brook and tributaries. Johnston

Use Description	Use Attainment Status	Cause/Impairment	App
and Wildlife habitat	Not Assessed		

TMDL
pproval Date

Comment

Fish and wilding habitat	Not Assessed		
Fish Consumption	Not Assessed		
Primary Contact Recreation	Not Supporting	Fecal Coliform	7/3/2007
Secondary Contact Recreation	Not Supporting	Fecal Coliform	7/3/2007

Woonasquatucket River & Tribs

RI0002007R-10A

Waterbody Size: 6.5 M

Classification: B

Woonasquatucket River headwaters including tributaries to Georgiaville Pond, excluding reservoirs and ponds. North Smithfield, Smithfield

			TMDL	
Use Description	Use Attainment Status	Cause/Impairment	Approval Date	Comment
Fish and Wildlife habitat	Not Supporting	Zinc	7/3/2007	
Fish Consumption	Not Assessed			

Primary Contact Recreation Fully Supporting
Secondary Contact Recreation Fully Supporting

Final April 1, 2008 Page 21 of 21

2008 Category 4C Waters

Waters Impaired but Not by a Pollutant

Carls Pond Carls Pond. Cumberland	RI0001006L-08	Waterbody Size: 6.90 A	Classification: A
Use Description	Use Attainment Status	Cause/Impairment	Comment
Fish and Wildlife habitat	Not Supporting	Non-Native Aquatic Plants	No TMDL required. Impairment is not a pollutant.
Fish Consumption	Not Assessed		
Primary Contact Recreation	Not Assessed		
Secondary Contact Recreation	Not Assessed		
Clear River & Tribs	RI0001002R-05C	Waterbody Size: 9.74 M	Classification: B
	2 mile upstream of Wilson Reservoir to 1 mile	upstream of confluence with the Chepachet River (ups	stream of the Burrillville WWTF discharge point). Gloceste
Use Description	Use Attainment Status	Cause/Impairment	Comment
Use Description Fish and Wildlife habitat	Use Attainment Status Not Supporting	Cause/Impairment Non-Native Aquatic Plants	Comment No TMDL required. Impairment is not a pollutant.
			No TMDL required. Impairment is not a
Fish and Wildlife habitat	Not Supporting		No TMDL required. Impairment is not a
Fish and Wildlife habitat Fish Consumption	Not Supporting Not Assessed		No TMDL required. Impairment is not a
Fish and Wildlife habitat Fish Consumption Primary Contact Recreation	Not Supporting Not Assessed Not Assessed Not Assessed Pervoir) RI0001002L-03		No TMDL required. Impairment is not a
Fish and Wildlife habitat Fish Consumption Primary Contact Recreation Secondary Contact Recreation Echo Lake (Pascoag Reserve)	Not Supporting Not Assessed Not Assessed Not Assessed Pervoir) RI0001002L-03	Non-Native Aquatic Plants	No TMDL required. Impairment is not a pollutant.
Fish and Wildlife habitat Fish Consumption Primary Contact Recreation Secondary Contact Recreation Echo Lake (Pascoag Reservoir). B	Not Supporting Not Assessed Not Assessed Not Assessed Pervoir) RI0001002L-03 urrillville, Glocester	Non-Native Aquatic Plants Waterbody Size: 349 A	No TMDL required. Impairment is not a pollutant. Classification: B
Fish and Wildlife habitat Fish Consumption Primary Contact Recreation Secondary Contact Recreation Echo Lake (Pascoag Reservoir). B Use Description	Not Supporting Not Assessed Not Assessed Not Assessed Pervoir) RI0001002L-03 Pervoir Use Attainment Status	Non-Native Aquatic Plants Waterbody Size: 349 A Cause/Impairment	No TMDL required. Impairment is not a pollutant. Classification: B Comment No TMDL required. Impairment is not a
Fish and Wildlife habitat Fish Consumption Primary Contact Recreation Secondary Contact Recreation Echo Lake (Pascoag Reservoir). B Use Description Fish and Wildlife habitat	Not Supporting Not Assessed Not Assessed Not Assessed Pervoir) RI0001002L-03 Pervoir Use Attainment Status Not Supporting	Non-Native Aquatic Plants Waterbody Size: 349 A Cause/Impairment	No TMDL required. Impairment is not a pollutant. Classification: B Comment No TMDL required. Impairment is not a

Final April 1, 2008 Page 1 of 14

Keech Pond Keech Pond. Glocester	RI0001002L-11	Waterbody Size: 49.2 A	Classification: B
Use Description	Use Attainment Status	Cause/Impairment	Comment
Fish and Wildlife habitat	Not Supporting	Non-Native Aquatic Plants	No TMDL required. Impairment is not a pollutant.
Fish Consumption	Not Assessed		
Primary Contact Recreation	Fully Supporting		
Secondary Contact Recreation	Fully Supporting		
Smith & Sayles Reservoir Smith & Sayles Reservoir. Glocester	RI0001002L-07	Waterbody Size: 173 A	Classification: B
Use Description	Use Attainment Status	Cause/Impairment	Comment
Fish and Wildlife habitat	Not Supporting	Non-Native Aquatic Plants	No TMDL required. Impairment is not a pollutant.
Fish Consumption	Not Assessed		
Primary Contact Recreation	Fully Supporting		
Secondary Contact Recreation	Fully Supporting		
Spring Lake (Herring Pond) Spring Lake (Herring Pond). Burrillville	RI0001002L-04	Waterbody Size: 94.8 A	Classification: B
Use Description	Use Attainment Status	Cause/Impairment	Comment
Fish and Wildlife habitat	Not Supporting	Non-Native Aquatic Plants	No TMDL required. Impairment is not a pollutant.
Fish Consumption	Not Assessed		
Primary Contact Recreation	Fully Supporting		
Secondary Contact Recreation	Fully Supporting		

Final April 1, 2008 Page 2 of 14

\mathbf{D}^{1}	lackstone	Divor	Dagin
ы	iacksione	Kiver	Basin

Tarkiln Pond RI0001002L-08 Waterbody Size: 22.9 A Classification: B

Tarkiln Pond. North Smithfield

 Use Description
 Use Attainment Status
 Cause/Impairment
 Comment

Fish and Wildlife habitat Not Supporting Non-Native Aquatic Plants No TMDL required. Impairment is not a pollutant.

Fish Consumption Not Assessed

Primary Contact Recreation Fully Supporting

Secondary Contact Recreation Fully Supporting

Final April 1, 2008 Page 3 of 14

Asa Pond Asa Pond. South Kingstown	RI0010045L-02	Waterbody Size: 23.8 A	Classification: B
Use Description	Use Attainment Status	Cause/Impairment	Comment
Fish and Wildlife habitat	Not Supporting	Non-Native Aquatic Plants	No TMDL required. Impairment is not a pollutant.
Fish Consumption	Fully Supporting		
Primary Contact Recreation	Fully Supporting		
Secondary Contact Recreation	Fully Supporting		
Long Pond Long Pond. South Kingstown	RI0010043L-07	Waterbody Size: 39.4 A	Classification: A
Use Description	Use Attainment Status	Cause/Impairment	Comment
Fish and Wildlife habitat	Not Supporting	Non-Native Aquatic Plants	No TMDL required. Impairment is not a pollutant.
Fish Consumption	Not Assessed		
Primary Contact Recreation	Fully Supporting		
Secondary Contact Recreation	Fully Supporting		
Quicksand Pond Quicksand Pond. Little Compton	RI0010048E-02	Waterbody Size: 0.61 S	Classification: SA
Use Description	Use Attainment Status	Cause/Impairment	Comment
Fish and Wildlife habitat	Not Supporting	Non-Native Aquatic Plants	No TMDL required. Impairment is not a pollutant.
Fish Consumption	Fully Supporting		
Primary Contact Recreation	Not Assessed		
Secondary Contact Recreation	Not Assessed		
Shellfish Consumption	Not Assessed		

Final April 1, 2008 Page 4 of 14

Coastal Waters			
Silver Spring Lake Silver Spring Lake. North Kingstown	RI0010044L-02	Waterbody Size: 18.7 A	Classification: B
Use Description	Use Attainment Status	Cause/Impairment	Comment
Fish and Wildlife habitat	Not Supporting	Non-Native Aquatic Plants	No TMDL required. Impairment is not a pollutant.
Fish Consumption	Not Assessed		
Primary Contact Recreation	Fully Supporting		
Secondary Contact Recreation	Fully Supporting		
Trustom Pond Trustom Pond. South Kingstown	RI0010043E-08	Waterbody Size: 0.28 S	Classification: SA
Use Description	Use Attainment Status	Cause/Impairment	Comment
Fish and Wildlife habitat	Not Supporting	Non-Native Aquatic Plants	No TMDL required. Impairment is not a pollutant.
Fish Consumption	Fully Supporting		
Primary Contact Recreation	Not Assessed		
Secondary Contact Recreation	Not Assessed		
Shellfish Consumption	Not Assessed		

Final April 1, 2008 Page 5 of 14

	_		
Mosh	assuck	River	Basin

Olney Pond Olney Pond. Lincoln	RI0003008L-01	Waterbody Size: 129 A	Classification: B
Use Description	Use Attainment Status	Cause/Impairment	Comment
Fish and Wildlife habitat	Not Supporting	Non-Native Aquatic Plants	No TMDL required. Impairment is not a pollutant.
		Eurasian Water Milfoil, Myriophyllum spicatum	No TMDL required. Impairment is not a pollutant.
Fish Consumption	Not Assessed		
Primary Contact Recreation	Fully Supporting		
Secondary Contact Recreation	Fully Supporting		

Final April 1, 2008 Page 6 of 14

Echo Lake	RI0007020L-07	Waterbody Size: 24.4 A	Classification: B
Echo Lake. Barrington			
Use Description	Use Attainment Status	Cause/Impairment	Comment
Fish and Wildlife habitat	Not Supporting	Non-Native Aquatic Plants	No TMDL required. Impairment is not a pollutant.
Fish Consumption	Not Assessed		
Primary Contact Recreation	Not Assessed		
Secondary Contact Recreation	Not Assessed		
Gardiner Pond	RI0007035L-01	Waterbody Size: 92.4 A	Classification: AA
Gardiner Pond. Middletown			
Use Description	Use Attainment Status	Cause/Impairment	Comment
Fish and Wildlife habitat	Not Supporting	Other flow regime alterations	Impairment associated with water level fluctuations.
Fish Consumption	Not Assessed		
Primary Contact Recreation	Not Assessed		
Public Drinking Water Supply	Fully Supporting		
Secondary Contact Recreation	Not Assessed		
Lawton Valley Reservoir Lawton Valley Reservoir. Portsmouth	RI0007035L-06	Waterbody Size: 81.4 A	Classification: AA
Use Description	Use Attainment Status	Cause/Impairment	Comment
Fish and Wildlife habitat	Not Supporting	Other flow regime alterations	Impairment associated with water level fluctuations.
Fish Consumption	Not Assessed		
Primary Contact Recreation	Not Assessed		
Public Drinking Water Supply	Fully Supporting		
Secondary Contact Recreation	Not Assessed		

Final April 1, 2008 Page 7 of 14

Narragansett Basin				
Nelson Paradise Pond Nelson Paradise Pond. Middletown	RI0007035L-02	Waterbody Size: 28.9 A	Classification: AA	
Use Description	Use Attainment Status	Cause/Impairment	Comment	
Fish and Wildlife habitat	Not Supporting	Other flow regime alterations	Impairment associated with water level fluctuations.	
Fish Consumption	Not Assessed			
Primary Contact Recreation	Not Assessed			
Public Drinking Water Supply	Fully Supporting			
Secondary Contact Recreation	Not Assessed			
Saint Mary's Pond Saint Mary's Pond. Portsmouth	RI0007035L-05	Waterbody Size: 112 A	Classification: AA	
Use Description	Use Attainment Status	Cause/Impairment	Comment	
Fish and Wildlife habitat	Not Supporting	Other flow regime alterations	Impairment associated with water level fluctuations.	
Fish Consumption	Not Assessed			
Primary Contact Recreation	Not Assessed			
Public Drinking Water Supply	Fully Supporting			
Secondary Contact Recreation	Not Assessed			
Sisson Pond	RI0007035L-10	Waterbody Size: 69.1 A	Classification: AA	
Sisson Pond. Portsmouth				
Use Description	Use Attainment Status	Cause/Impairment	Comment	
Fish and Wildlife habitat	Not Supporting	Other flow regime alterations	Impairment associated with water level fluctuations.	
Fish Consumption	Not Assessed			
Primary Contact Recreation	Not Assessed			
Public Drinking Water Supply	Not Assessed			
Secondary Contact Recreation	Not Assessed			

Final April 1, 2008 Page 8 of 14

Pawcatuck River Basin			
Breakheart Pond Breakheart Pond. West Greenwich, Exe	RI0008040L-15	Waterbody Size: 43.8 A	Classification: A
Use Description	Use Attainment Status	Cause/Impairment	Comment
Fish and Wildlife habitat	Not Supporting	Non-Native Aquatic Plants	No TMDL required. Impairment is not a pollutant.
Fish Consumption	Fully Supporting		
Primary Contact Recreation	Fully Supporting		
Secondary Contact Recreation	Fully Supporting		
Pawcatuck River & Tribs	RI0008039R-18E	Waterbody Size: 13.8 M	Classification: B
	e Route 3 bridge crossing to the Route 1 l	nighway bridge at the junction of Main Street and Broad	Street in Westerly. Westerly
Use Description	Use Attainment Status	Cause/Impairment	Comment
Use Description Fish and Wildlife habitat	Use Attainment Status Not Supporting	Cause/Impairment Non-Native Aquatic Plants	Comment No TMDL required. Impairment is not a pollutant.
•			No TMDL required. Impairment is not a
Fish and Wildlife habitat	Not Supporting		No TMDL required. Impairment is not a
Fish and Wildlife habitat Fish Consumption	Not Supporting Not Assessed		No TMDL required. Impairment is not a
Fish and Wildlife habitat Fish Consumption Primary Contact Recreation	Not Assessed Not Assessed		No TMDL required. Impairment is not a
Fish and Wildlife habitat Fish Consumption Primary Contact Recreation Secondary Contact Recreation	Not Assessed Not Assessed Not Assessed	Non-Native Aquatic Plants	No TMDL required. Impairment is not a pollutant.
Fish and Wildlife habitat Fish Consumption Primary Contact Recreation Secondary Contact Recreation Worden Pond	Not Assessed Not Assessed Not Assessed	Non-Native Aquatic Plants	No TMDL required. Impairment is not a pollutant.
Fish and Wildlife habitat Fish Consumption Primary Contact Recreation Secondary Contact Recreation Worden Pond Worden Pond Worden Pond. South Kingstown	Not Supporting Not Assessed Not Assessed Not Assessed RI0008039L-07	Non-Native Aquatic Plants Waterbody Size: 1050 A	No TMDL required. Impairment is not a pollutant. Classification: B
Fish and Wildlife habitat Fish Consumption Primary Contact Recreation Secondary Contact Recreation Worden Pond Worden Pond Worden Pond. South Kingstown Use Description	Not Supporting Not Assessed Not Assessed Not Assessed RI0008039L-07 Use Attainment Status	Non-Native Aquatic Plants Waterbody Size: 1050 A Cause/Impairment	No TMDL required. Impairment is not a pollutant. Classification: B Comment No TMDL required. Impairment is not a
Fish and Wildlife habitat Fish Consumption Primary Contact Recreation Secondary Contact Recreation Worden Pond Worden Pond. South Kingstown Use Description Fish and Wildlife habitat	Not Supporting Not Assessed Not Assessed Not Assessed RI0008039L-07 Use Attainment Status Not Supporting	Non-Native Aquatic Plants Waterbody Size: 1050 A Cause/Impairment	No TMDL required. Impairment is not a pollutant. Classification: B Comment No TMDL required. Impairment is not a

Final April 1, 2008 Page 9 of 14

Flat River Reservoir (Johnson Pond)	RI0006013L-01	Waterbody Size: 647 A	Classification: B
Flat River Reservoir (Johnson Pond). Cove	entry		
Use Description	Use Attainment Status	Cause/Impairment	Comment
Fish and Wildlife habitat	Not Supporting	Non-Native Aquatic Plants	No TMDL required. Impairment is not a pollutant.
Fish Consumption	Not Assessed		
Primary Contact Recreation	Fully Supporting		
Secondary Contact Recreation	Fully Supporting		
Maple Root Pond Maple Root Pond. Coventry	RI0006013L-12	Waterbody Size: 21.7 A	Classification: B
Use Description	Use Attainment Status	Cause/Impairment	Comment
Fish and Wildlife habitat	Not Supporting	Non-Native Aquatic Plants	No TMDL required. Impairment is not a pollutant.
Fish Consumption	Not Assessed		
Primary Contact Recreation	Not Assessed		
Secondary Contact Recreation	Not Assessed		
Mishnock Lake Mishnock Lake. West Greenwich	RI0006014L-01	Waterbody Size: 47.0 A	Classification: B
Use Description	Use Attainment Status	Cause/Impairment	Comment
Fish and Wildlife habitat	Not Supporting	Nonnative Fish, Shellfish, or Zooplankton	No TMDL required. Impairment is not a pollutant.
		Non-Native Aquatic Plants	No TMDL required. Impairment is not a pollutant.
Fish Consumption	Not Assessed		
Primary Contact Recreation	Fully Supporting		
Secondary Contact Recreation	Fully Supporting		

Final April 1, 2008 Page 10 of 14

Pawtuxet River Basin

Reynolds Pond RI0006012L-05 Waterbody Size: 41.7 A Classification: A

Reynolds Pond to the Harkney Hill Road highway bridge. West Greenwich, Coventry

Use DescriptionUse Attainment StatusCause/ImpairmentCommentFish and Wildlife habitatNot SupportingNon-Native Aquatic PlantsNo TMDL required. Impairment is not a

pollutant.

Fish Consumption Not Assessed
Primary Contact Recreation Not Assessed
Secondary Contact Recreation Not Assessed

Tarbox Pond RI0006012L-02 Waterbody Size: 19.9 A Classification: A

Tarbox Pond. West Greenwich

 Use Description
 Use Attainment Status
 Cause/Impairment
 Comment

Fish and Wildlife habitat Not Supporting Non-Native Aquatic Plants No TMDL required. Impairment is not a pollutant.

Fish Consumption Not Assessed
Primary Contact Recreation Fully Supporting
Secondary Contact Recreation Fully Supporting

Final April 1, 2008 Page 11 of 14

Thames River Basin			
Beach Pond Beach Pond. Exeter	RI0005010L-01	Waterbody Size: 143 A	Classification: B
Use Description	Use Attainment Status	Cause/Impairment	Comment
Fish and Wildlife habitat	Not Supporting	Non-Native Aquatic Plants	No TMDL required. Impairment is not a pollutant.
Fish Consumption	Not Assessed		
Primary Contact Recreation	Fully Supporting		
Secondary Contact Recreation	Fully Supporting		
Bowdish Reservoir Bowdish Reservoir. Glocester	RI0005047L-03	Waterbody Size: 219 A	Classification: B
Use Description	Use Attainment Status	Cause/Impairment	Comment
Fish and Wildlife habitat	Not Supporting	Non-Native Aquatic Plants	No TMDL required. Impairment is not a pollutant.
Fish Consumption	Not Assessed		
Primary Contact Recreation	Fully Supporting		
Secondary Contact Recreation	Fully Supporting		
Wakefield Pond Wakefield Pond. Burrillville	RI0005047L-01	Waterbody Size: 75.1 A	Classification: B
Use Description	Use Attainment Status	Cause/Impairment	Comment
Fish and Wildlife habitat	Not Supporting	Non-Native Aquatic Plants	No TMDL required. Impairment is not a pollutant.
Fish Consumption	Not Assessed		
Primary Contact Recreation	Fully Supporting		
Secondary Contact Recreation	Fully Supporting		

Final April 1, 2008 Page 12 of 14

Georgiaville Pond Georgiaville Pond. Smithfield	RI0002007L-02	Waterbody Size: 96.9 A	Classification: B
Use Description	Use Attainment Status	Cause/Impairment	Comment
Fish and Wildlife habitat	Not Supporting	Non-Native Aquatic Plants	No TMDL required. Impairment is not a pollutant.
Fish Consumption	Not Assessed		
Primary Contact Recreation	Fully Supporting		
Secondary Contact Recreation	Fully Supporting		
Hawkins Pond Hawkins Pond. Smithfield, Johnston	RI0002007L-01	Waterbody Size: 24.5 A	Classification: B
Use Description	Use Attainment Status	Cause/Impairment	Comment
Fish and Wildlife habitat	Not Supporting	Non-Native Aquatic Plants	No TMDL required. Impairment is not a pollutant.
Fish Consumption	Not Assessed		
Primary Contact Recreation	Fully Supporting		
Secondary Contact Recreation	Fully Supporting		
Primrose Pond Primrose Pond. North Smithfield	RI0002007L-11	Waterbody Size: 10.4 A	Classification: B
Use Description	Use Attainment Status	Cause/Impairment	Comment
Fish and Wildlife habitat	Not Supporting	Non-Native Aquatic Plants	No TMDL required. Impairment is not a pollutant.
Fish Consumption	Not Assessed		
Primary Contact Recreation	Not Assessed		
Secondary Contact Recreation	Not Assessed		

Final April 1, 2008 Page 13 of 14

Woonasquatucket River Basin

Slack Reservoir RI0002007L-03 Waterbody Size: 134 A Classification: B

Slack Reservoir. Smithfield, Johnston

Fish Consumption

 Use Description
 Use Attainment Status
 Cause/Impairment
 Comment

 Fish and Wildlife habitat
 Not Supporting
 Non-Native Aquatic Plants
 No TMDL required. Impairment is not a

pollutant.

Primary Contact Recreation Fully Supporting
Secondary Contact Recreation Fully Supporting

Not Assessed

Final April 1, 2008 Page 14 of 14

STATE OF RHODE ISLAND

2008 303(d) LIST

LIST OF IMPAIRED WATERS

FINAL

APRIL 1, 2008

Rhode Island Department of Environmental Management Office of Water Resources 235 Promenade Street Providence, RI 02908 (401) 222 - 4700 (401) 222 - 3564 FAX

Overview and Explanation

Clean Water Act Requirements

This list of impaired waters is developed by the Rhode Island Department of Environmental Management (DEM) in response to requirements of Section 303(d) of the federal Clean Water Act (CWA). The 303(d) list is part of a process laid out in the CWA, which requires all states to do the following:

- 1. Establish water quality standards (WQS) (including Water Use Classifications and class-specific water quality criteria) for the state's surface waters;
- 2. Monitor water quality conditions of the state's waters (i.e. lakes, ponds, rivers, streams, estuaries and other marine waters);
- 3. Assess water quality conditions of the state's waters and develop biennial reports describing the water quality conditions (CWA section 305(b));
- 4. Identify and list impaired waters (that is those waters that do not meet WQS with existing required technology-based pollution controls alone) in the state's 303(d) list;
- 5. Set priority rankings (a schedule for development of total maximum daily loads (TMDLs)) for all impaired waters included on the 303(d) list;
- 6. Determine TMDLs that establish acceptable pollutant loads from both point and non point sources of pollution which allow the impaired waterbody to meet WQS for each listed waterbody and each cause of impairment;
- 7. Submit the 303(d) list and all TMDLs to U.S. Environmental Protection Agency for approval; and
- 8. Incorporate TMDLs into the state's continuing planning process.

305(b) Water Quality Assessment Process

In accordance with Section 305(b) of the CWA, states are required to survey their water quality for attainment of the fishable/swimmable goals of the Act, and to report the water quality assessments biennially (every even year). The attainment of the CWA goals is measured by determining how well waters support their designated uses (defined as the most sensitive and therefore governing water uses which the class is intended to protect). For the purposes of the 305(b) water quality assessments, seven designated uses are evaluated: fish and wildlife habitat (aquatic life use), drinking water supply, shellfish consumption, shellfish controlled relay and depuration, fish consumption, primary contact recreation and secondary contact recreation. In the assessments, use support status is determined by comparing available water quality information to the water quality standards established in the Rhode Island Water Quality Regulations. The methodology for this assessment process is outlined in RI's Consolidated Assessment and Listing Methodology (CALM), February 2007:

http://www.dem.ri.gov/programs/benviron/water/quality/surfwq/pdfs/calm.pdf). The results of this comparison are then used to categorize each waterbody's specific designated uses as "Fully Supporting", or "Not Supporting". If data is not available to evaluate a designated use, it is considered "Not Assessed". Waterbodies that are Not Supporting their criteria or designated uses as determined during the 305(b) assessment process, are placed on the state's List of Impaired Waters which is developed in accordance with Section 303(d) of the CWA.

New integrated 305(b)/303(d) Report

Prior to 2008, DEM submitted the 305(b) State of the State's Waters Report and 303(d) List of Impaired Waters as separate documents. In 2001, the USEPA issued guidance (2002 Integrated Water Quality Monitoring and Assessment Report Guidance, EPA, November 19, 2001) for states to develop and submit an Integrated Water Quality Monitoring and Assessment Report (Integrated Report). This guidance recommends for the first time that states integrate their Section 305(b) water quality assessment report and their Section 303(d) Impaired Waters List into a single document. The Integrated Report is intended to provide a streamlined approach to assessing and reporting on water quality.

The new federal guidance results in a fundamentally different scope, organization, and options for communicating about water quality than previous guidance for these individual reports. Five new categories of assessment determination replace the old 305(b) assessment terminology (fully supporting, threatened, partially supporting, not supporting) and the 303(d) List Group format previously utilized by DEM. The new format provides five lists/categories of water quality assessment information, with Category 5 being the 303(d) list of impaired waters.

Assessments may result in different use support attainment status for the different designated uses for individual waterbodies. For example, a waterbody may be Fully Supporting swimming use, but there may be insufficient data to develop an aquatic life use support status. The Integrated Report Categories are presented below with a description of how the results of the individual assessments for each designated use on a waterbody are integrated to determine the final Integrated Report Category for each waterbody. In general, the integration of assessment determinations follows a hierarchical approach where a determination of impairment for any cause (pollutant), for any of the waterbody's designated uses will result in placement of the waterbody in Category 5. Similarly, there is a hierarchical approach to placement of a waterbody into Category 4A over 4B over 4C.

Each waterbody or waterbody segment is assigned a waterbody identification number for purposes of tracking - for example, to assist with water quality assessments, mapping, reporting, or ultimately, trend analysis. The waterbodies are organized according to Rhode Island's ten major drainage basins. Based on the state's consolidated assessment and listing methodology (CALM), each surface waterbody of the state will be placed into <u>one</u> of the following five assessment categories:

- Category 1 Attaining all designated uses. Waterbodies will be placed into this Category if, in accordance with the requirements of the CALM, the assessment results indicate that the waterbody is attaining all water quality standards for all designated uses.
- Category 2 Attaining some of the designated uses; and insufficient or no data and information is available to determine if the remaining uses are attained. Waterbodies will be placed in this Category if there are data and information which, in accordance with the CALM, support a determination that some, but not all, uses are attained and attainment status of the remaining uses is unknown because there is insufficient or no data or information.
- Category 3 Insufficient or no data and information are available to determine if any designated use is attained or impaired. Waterbodies will be placed

in this Category where the data or information to support an attainment determination for any use are not sufficient, consistent with the requirements of the CALM. In general, these uses and waterbodies are considered Not Assessed.

Category 4 Impaired or threatened for one or more designated uses but does not require development of a TMDL. (Three subcategories):

- **A. TMDL has been completed.** Waterbodies will be placed in this subcategory once all TMDLs for the waterbody have been developed and approved by EPA.
- B. Other pollution control requirements are reasonably expected to result in attainment of the water quality standard in the near future. Waterbodies will be placed in this subcategory where other pollution control requirements are stringent enough to attain applicable water quality standards.
- **C. Impairment is not caused by a pollutant.** Waterbodies will be placed in this subcategory if pollution (e.g., flow) rather than a pollutant causes the impairment.

Category 5 Impaired or threatened for one or more designated uses by a pollutant(s), and requires a TMDL. This Category constitutes the 303(d) List of waters impaired or threatened by a pollutant(s) for which one or more TMDL(s) are needed.

The Integrated Report Guidance emphasizes the importance of monitoring and assessing waterbodies in each category to obtain the information needed to evaluate progress toward attainment of water quality standards, to address data gaps, and to ensure that waterbodies which currently meet water quality standards, continue to do so. While each waterbody is placed into only one of the five reporting categories, the attainment status of each designated use for each waterbody is documented to facilitate tracking of information and to assist in addressing data gaps and directing water quality monitoring efforts.

As described above, the five Integrated Report Categories represent assessment status under Section 305(b) and Category 5 represents the reporting requirements under Section 303(d) of the Clean Water Act. Only Category 5 (Impaired Waters List) of the Integrated Report is subject to US EPA approval and public participation requirements. This includes any modifications such as delistings from Category 5 to Category 4B, 4C, 1 or 2. Therefore, while all draft lists (Category 1-5 lists) were made available for public information and education purposes, RIDEM sought comments only on the Category 5 list (303(d) List of Impaired Waters).

As noted in the CALM, DEM strives to consider all readily available water quality data and related information in developing the 305(b) water quality assessments and 303(d) impaired waters listing. The primary source of data generated for assessments is developed from programs consistent with the RI Water Monitoring Strategy (http://www.ci.uri.edu/Projects/RI-Monitoring/Docs/DEM_WQ_Oct_14_05.pdf). There is a variety of data generated by programs outside of the Water Monitoring Strategy framework. The Department actively solicited submittal of such data and information for consideration in developing the 2008 305(b) water quality assessments and 303(d) Impaired Waters List. With release of the draft 2008 Integrated Lists for public review, the Department considered the 2008 assessment cycle to be completed. Any new data or information made available to the Department during the public comment period will be considered for inclusion in this cycle on a case by case basis. In general, data and information

made available at this time will be evaluated for use during the 2010 assessment cycle and development of the 2010 Integrated Report.

2008 303(d) List Overview

The 2008 303(d) List identifies waterbodies within the State, which are not currently meeting Rhode Island Water Quality Standards. This list has been compiled by DEM's Office of Water Resources (OWR) and is based upon the most recent comprehensive assessment of water quality conditions, described above.

All waters previously listed in the five Groups of the 2006 303(d) List were re-assessed in accordance with the CALM and Integrated Reporting format. With the new assessment and listing methodology and Integrated Report categories, some of the previous assessments of impairment may be revised and result in the placement of the waterbody in one of the first four categories (i.e., delisted from the 2008 303(d) List). For example, if a waterbody was listed in Group 5 for a cause of impairment which has an approved TMDL, as long as the waterbody does not have any other impairments still requiring a TMDL, that waterbody will now be placed in Category 4A (Impaired but TMDL has been approved). Following federal guidance, for the most part those waterbody impairments placed in Group 5 for a "control action functionally equivalent to a TMDL" now appear in Category 5 – and the schedule for TMDL development reflects the ongoing pollution abatement action and the plan to assess the need for a TMDL, upon its completion. Waterbodies can be moved from Category 5, and Category 4, to Category 1 if, in accordance with the CALM, recent data indicates that the waterbody is now meeting all water quality standards for all uses, or Category 2 if, in accordance with the CALM, recent data indicates that the waterbody is now meeting water quality standards for some designated uses and is not assessed for other designated uses.

The 303(d) list identifies impaired waterbodies and a scheduled time frame for development of TMDLs. As such, the 303(d) list is used to help prioritize the State's water quality monitoring and restoration planning activities. It is important to note that the scheduling is not necessarily representative of the severity of water quality impacts, but rather reflects the priority given for TMDL development with consideration to shellfishing waters, drinking water supplies and other areas identified by the public as high priority areas.

TMDL Process Overview

The goal of DEM's TMDL program is to develop and implement studies aimed at restoring impaired waterbodies to an acceptable condition that meets water quality standards and supports their designated uses (e.g., shellfish harvesting, primary contact (swimming) and aquatic life support). There are several steps that are common to the development of most TMDLs:

- Identify the impaired waterbodies and pollutant(s) not meeting water quality standards.
- Assemble and review available data and information on the waterbody and its watershed.
- Identify stakeholders having an interest in the waterbody and/or watershed.
- Identify data gaps that need to be addressed to satisfactorily characterize water quality
 conditions and pollution sources causing the identified impairment, and other factors
 affecting the extent and severity of the impairment.
- If needed, develop and implement a monitoring plan (and Quality Assurance Project Plan [QAPP]) to collect additional data to further characterize water quality and pollution sources. As part of the assessment process, pollution sources are identified and their significance assessed including point sources, such as wastewater treatment facility discharges and

stormwater outfalls, and nonpoint sources, such as septic systems and unchannelized runoff from agricultural and urbanized areas.

- Calculate current point and nonpoint source pollutant loads.
- Establish the TMDL water quality target (typically the applicable water quality standard) and estimate the allowable load of the pollutant that the waterbody can receive and still meet water quality standards (i.e., the total maximum daily load). A water quality model, based on either computer simulations or empirical equations, may be used. For bacteria TMDLs, a concentration -based approach may be applied whereby a percentage reduction in fecal coliform concentrations is determined to represent necessary pollutant reductions.
- Allocate allowable loads between point and non-point sources, and a margin of safety.
- Develop an implementation plan identifying the specific actions necessary to achieve the TMDL water quality target(s).
- Formally solicit and respond to public comments.
- Submit the draft TMDL to EPA for formal approval.

Public Participation in the TMDL Process

Public participation is vital to making the TMDL process a success. Wherever possible, DEM utilizes a "watershed approach" in developing TMDLs - evaluating watersheds as a whole, and partnering with local officials and environmental organizations to identify problem areas, collect relevant water quality data, and identify potential pollution sources and solutions. As such, in the initial stages of developing the TMDL, stakeholders can play an important role by contributing both water quality data and their in-depth local knowledge of the watershed. This information helps DEM to better characterize conditions in the waterbody and more easily identify pollution sources in the watershed.

DEM seeks input from stakeholders at key points in the TMDL development process. A public meeting is typically held at the beginning of the project to inform local officials, environmental groups, business people, property owners and other interested individuals of DEM's efforts to initiate the TMDL and to solicit their input. At the midpoint of the process, typically after supplemental water quality monitoring has been completed, another meeting may be held to discuss the monitoring results and to identify potential pollution sources and possible solutions. Finally, once a draft TMDL document is completed, it is made available for public review and comment for a 30-day public comment period, and a public meeting is held to present the TMDL report and to seek public input on the report's findings and implementation plan.

Broad Observations on the 2008 303(d) list

The 303(d) list reflects the dynamic process of water quality monitoring and restoration planning. Deletions from and additions to the list will occur as new monitoring data become available - reflecting whether water quality standards have or have not been met. The following broad observations about the 2008 303(d) list are offered to assist readers in understanding the changes from the 2006 list:

Modifications of Terminology

Moving to EPA's Integrated Format for reporting water quality assessments and impaired waters listings included the use of EPA's new National Assessment Database (ADB). Within this new database, a number of cause/impairment terms used in previous 303(d) listings, have been

changed. A general explanation of how the older 303(d) causes are now represented in the 2008 303(d) list is summarized below:

- 1. <u>Biodiversity Impacts</u> More refined cause descriptions of the biological impairment are used in the Integrated Report format. This old term is now better characterized according to the type of biological data and evaluation that led to the listing. The new cause terms used in the 2008 List include: *Aquatic Macroinvertebrate Bioassessment; Benthic Macroinvertebrate Bioassessment; Sediment Bioassay Tests; Whole Effluent Toxicity (WET) Tests*.
- 2. <u>Nutrients</u> Instead of this general term, the specific element causing the impairment is now listed. For freshwaters, *Total Phosphorus* is now listed as the cause of the impairment and for saltwaters *Total Nitrogen* is now listed as the cause of the impairment.
- 3. <u>Pathogens</u> Instead of this general term, the cause of the impairment is now listed as *Enterococcus*, *fecal coliform* or *E. coli* to reflect the actual bacteria indicator that led to the listing.
- 4. <u>Mercury</u> Listings for mercury impairments have been refined to characterize the media as fish tissue (*mercury in fish tissue*), water column (*mercury in water column*) or sediments (*mercury*).
- 5. <u>Total Toxics and Unknown Toxicity</u> These general terms are now better characterized according to the type of biological data and evaluation that led to the listing. See the table below for specific waterbodies and listings.

Waterbody Name	Waterbody ID number	2006 cause	2008 cause
Allen's Harbor	RI0007027E-01A	Total Toxics	Sediment Bioassays for Estuarine and Marine Waters
East Passage	RI0007029E-01C	Unknown Toxicity	Sediment Bioassays for Estuarine and Marine Waters
Pawcatuck River	RI0008039R-18B	Unknown Toxicity	WET tests
Latham Brook	RI0002007R-05	Unknown Toxicity	Ambient Bioassays – Chronic Aquatic Toxicity
Wood River	RI0008040R-16D	Unknown Toxicity	Ambient Bioassays – Chronic Aquatic Toxicity
Newport Harbor/Coddington Cove	RI0007030E-01A	Total Toxics	Sediment Bioassays for Estuarine and Marine Waters
Newport Harbor/Coddington Cove	RI0007030E-01D	Total Toxics	Sediment Bioassays for Estuarine and Marine Waters

Changes in Waterbody Assessment Units

Periodically it becomes apparent for the need to modify delineation of an Assessment Unit to reflect changes in assessment status. There are two instances of this which slightly change the listing on the 2008 303(d) List from the 2006 303(d) List.

- Pocasset River The Pocasset River (RI0006018R-03) was included in its entirety on the 2006 303(d) List. The river is split by a large run-of-the-river impoundment (Print Works Pond, RI0006018L-05) which has implications for differing water quality between the upper and lower reaches. Review of the data indicated that the sampling stations used to identify the impairments of lead and fecal coliform were located in the lower portion of the river. In addition, there is no data for the upper segment of the river above the pond. To track the need for future monitoring in the upper segment and to appropriately designate the impairments to the lower portion, the river was split into two assessment units/waterbody ID numbers. The upper segment, RI0006018R-03A, is considered not assessed for any designated uses and the lower segment, RI0006018R-03B, is assessed as not supporting and is on the 2008 303(d) List.
- Great Salt Pond/Trim's Pond Trim's Pond and Harbor Pond are cove areas located in the southeastern portion of Great Salt Pond on Block Island. The entire area (both Trim's Pond and Harbor Pond) is classified as SA{b} and prior to 2006 was included in the delineation of the southern portion of Great Salt Pond (RI0010046E-01B) also classified as SA{b}. During the 2006 assessment cycle, the western portion of Trim's Pond was identified as not meeting the shellfish consumption use due to exceedances of fecal coliform criteria. This western portion of Trim's Pond was assigned it's own WBID# (RI0010046E-01C), listed on the 2006 303(d) List for fecal coliform, and the size of this area was subtracted from the size of WBID# RI0010046E-01B, the lower segment of Great Salt Pond. During the 2008 assessment cycle, data indicated that Trim's Pond RI0010046E-01C was now meeting the shellfish consumption use but not meeting SA criteria at all times. In addition, the remaining section of Trim's Pond and Harbor Pond were meeting fecal coliform criteria for shellfish consumption use but were not meeting SA criteria at all times. As such, all of Trim's Pond and Harbor Pond were combined into the one WBID# RI0010046E-01C, to consolidate these lower cove areas for listing on the 2008 303(d) List and TMDL development. The associated waterbody sizes for each WBID# and the waterbody descriptions reflect the changes.

Observed Effects

The new Integrated Report format and ADB allow for tracking monitoring observations that may indicate a decline in water quality. These monitoring observations, called Observed Effects, represent responses to pollutants or other stressors causing an impairment. Such Observed Effects can include excess algal growth, chlorophyll a, taste and odor, color, sedimentation/siltation, and noxious aquatic plants. These terms were used on the 2006 303(d) List as causes of impairment. In general, on the 2008 303(d) List, these terms have been moved from causes of impairment to Observed Effects for a number of waterbodies. (Note: Two deviations to this general rule exist: (1) for waterbodies where the TMDL has been approved by US EPA or has been completed (though not yet approved by US EPA) for this cause, it is maintained as a cause to represent that the TMDL has or will address the effect; (2) for some waterbodies the impairment is not related to a pollutant (for example, non-native aquatic plants and organisms, and flow); such effects are listed as Impairments Not Caused by a Pollutant (Category 4C) as outlined below.

Many of the observed effects are responses to stressors associated with nutrient enrichment. In all cases, where the response term has been redefined as an Observed Effect, the nutrient related cause (Total Phosphorus or Total Nitrogen) has been maintained as a cause of impairment for the waterbody. The list below includes the waterbodies where a term previously characterized as a cause of impairment is now tracked as an Observed Effects in the ADB database.

Waterbody Name	Waterbody ID number	Observed Effect
Scott Pond	RI0001003L-01	Excess Algal Growth
Echo Lake (Pascoag Reservoir)	RI0001002L-03	Aquatic Plants - Native
Valley Falls Pond	RI0001003L-02	Excess Algal Growth
Almy Pond	RI0010047L-01	Excess Algal Growth
Sands Pond	RI0010046L-01	Taste and Odor
Saugatucket Pond	RI0010045L-01	Aquatic Plants - Native
Apponaug Cove	RI0007025E-01	Excess Algal Growth
Melville Ponds	RI0007029L-01	Excess Algal Growth
Prince's Pond (Tiffany Pond)	RI0007020L-06	Excess Algal Growth
Providence River	RI0007020E-01A	Excess Algal Growth
Sandy Pond (S. of Airport) (Little Pond)	RI0007024L-01	Excess Algal Growth
Seekonk River	RI0007019E-01	Excess Algal Growth
South Watson Pond	RI0007036L-02	Color
Warwick Pond	RI0007024L-02	Excess Algal Growth
Chapman Pond	RI0008039L-01	Aquatic Plants - Native
Hundred Acre Pond	RI0008039L-13	Aquatic Plants – Native, Excess Algal Growth
Fenner Pond	RI0006017L-08	Excess Algal Growth
Simmons Reservoir	RI0006018L-03	Sedimentation/Siltation, Excess Algal Growth
Slater Park Pond	RI0004009L-02	Excess Algal Growth
Lower Sprague Reservoir	RI0002007L-06	Excess Algal Growth
Woonasquatucket River & Tribs	RI0002007R-10C	Excess Algal Growth

Impairments Not Caused by a Pollutant

In some instances a waterbody may be considered impaired for causes that are not pollutants and therefore do not require a TMDL to address the impairment. Such causes include flow, aquatic plants – native and non-native aquatic plants, non-native fish, shellfish or zooplankton. Due to growing public interest, DEM, URI Watershed Watch and the Natural History Program undertook a new initiative in the summer of 2007 to survey for aquatic invasive plants in lakes and some rivers. This corresponded with the recent development of the State of Rhode Island Aquatic Invasive Species Management Plan. Information developed by this initiative has been used during this 2008 assessment cycle to identify the presence, and in many cases impairment, of waterbodies due to invasive aquatic plants and organisms. These impairments have been identified for tracking purposes and will be addressed by other programs. It is noted that the Newport water supply reservoirs included in Group 4 (Assessments made based on insufficient data and/or data that is old) of the 2006 303(d) list which have no other causes of impairment, are now placed in Category 4C (Waters impaired but not by a pollutant) given that the original listing was based upon observed water level fluctuations and not bioassessment data.

<u>Progress in Water Quality Restoration</u>

Several waterbodies and waterbody impairments have been de-listed from the 2008 303(d) List for one of four reasons as outlined in the tables below. The four reasons for de-listing an impairment are:

- 4A TMDL for the impairment has been completed and approved by EPA
- 4B Other pollution control requirements are reasonably expected to result in attainment of the water quality standard associated with the impairment
- 4C The impairment is not caused by a pollutant
- Water quality standard for the impairment is now being met

Causes De-listed Due To EPA Approval Of TMDL (4A)				
Waterbody Name	Waterbody ID number	Cause of Impairment		
Sakonnet River	RI0010031E-01A	Fecal Coliform		
The Cove, Island Park	RI0010031E-03B	Fecal Coliform		
Greenhill Pond	RI0010043E-02	Fecal Coliform		
Ninigret Pond	RI0010043E-04B	Fecal Coliform		
Factory Pond Stream & Tribs	RI0010043R-02	Fecal Coliform		
Teal Pond Stream	RI0010043R-04	Fecal Coliform		
Pettaquamscutt River	RI0010044E-01A	Fecal Coliform		
Pettaquamscutt River	RI0010044E-01B	Fecal Coliform		
Crooked Brook	RI0010044R-03	Fecal Coliform		
Mumford Brook	RI0010044R-10	Fecal Coliform		
Indian Lake	RI0010045L-04	Mercury in Fish Tissue		
Indian Run Brook & Tribs	RI0010045R-02	Fecal Coliform		
Mitchell Brook	RI0010045R-03A	Fecal Coliform		
Mitchell Brook	RI0010045R-03B	Fecal Coliform		
Rocky Brook & Tribs	RI0010045R-04	Fecal Coliform		
Saugatucket River & Tribs	RI0010045R-05B	Fecal Coliform		
Almy Pond	RI0010047L-01	Total Phosphorus		
Brickyard Pond	RI0007020L-02	Dissolved Oxygen, Total Phosphorus		
Barrington River	RI0007021E-01A	Fecal Coliform		
Runnins River & Tribs	RI0007021R-01	Fecal Coliform		
Palmer River	RI0007022E-01A	Fecal Coliform		
Warwick Pond	RI0007024L-02	Dissolved Oxygen, Total Phosphorus		
Apponaug Cove	RI0007025E-01	Fecal Coliform		
Brushneck Cove	RI0007025E-02	Fecal Coliform		

Causes De-listed Due To EPA Appr	oval Of TMDL (4A) (contin	ued)
Waterbody Name	Waterbody ID number	Cause of Impairment
Buttonwoods Cove	RI0007025E-03	Fecal Coliform
Greenwich Bay	RI0007025E-04A	Fecal Coliform
Greenwich Bay	RI0007025E-04B	Fecal Coliform
Greenwich Cove	RI0007025E-05A	Fecal Coliform
Warwick Cove	RI0007025E-06A	Fecal Coliform
Warwick Cove	RI0007025E-06B	Fecal Coliform
Gorton Pond	RI0007025L-01	Dissolved Oxygen, Total Phosphorus, Excess Algal Growth
Hardig Brook & Tribs	RI0007025R-01	Fecal Coliform
Maskerchugg River	RI0007025R-03	Fecal Coliform
Dark Entry Brook	RI0007025R-04	Fecal Coliform
Tuscatucket Brook	RI0007025R-05	Fecal Coliform
Baker Creek	RI0007025R-06	Fecal Coliform
Southern Creek (Carpenter Brook)	RI0007025R-09	Fecal Coliform
Greenwood Creek	RI0007025R-11	Fecal Coliform
Gorton Pond Trib	RI0007025R-13	Fecal Coliform
Mill Brook	RI0007025R-14	Fecal Coliform
Saddle Brook	RI0007025R-16	Fecal Coliform
Fry Brook & Tribs	RI0007028R-02	Fecal Coliform
Hunt River	RI0007028R-03A	Fecal Coliform
Hunt River & Tribs	RI0007028R-03B	Fecal Coliform
Hunt River	RI0007028R-03C	Fecal Coliform
Scrabbletown Brook	RI0007028R-06	Fecal Coliform
	111000702011 00	Taste and Odor, Excess Algal Growth,
Kickemuit Reservoir (Warren	RI0007034L-01	Fecal Coliform, Turbidity, Total
Reservoir)		Phosphorus
Upper Kickemuit River	RI0007034R-01	Fecal Coliform
North Easton Pond (Green End		Evenes Algel Crowth
Pond)	RI0007035L-03	Excess Algal Growth
North Easton Pond (Green End Pond)	RI0007035L-03	Total Phosphorus
Stafford Pond	RI0007037L-01	Excess Algal Growth, Total Phosphorus, Dissolved Oxygen
Watchaug Pond	RI0008039L-02	Mercury in Fish Tissue
Meadowbrook Pond (Sandy Pond)	RI0008039L-05	Mercury in Fish Tissue
Tucker Pond	RI0008039L-08	Mercury in Fish Tissue
Larkin Pond	RI0008039L-11	Mercury in Fish Tissue
Hundred Acre Pond	RI0008039L-13	Mercury in Fish Tissue
Barber Pond	RI0008039L-14	Dissolved Oxygen
Yawgoo Pond	RI0008039L-15	Total Phosphorus, Mercury in Fish Tissue, Dissolved Oxygen, Excess Algal Growth
Chickasheen Brook	RI0008039R-05A	Aquatic Plants – Native, Total Phosphorus
Alton Pond	RI0008040L-01	Mercury in Fish Tissue
Ashville Pond	RI0008040L-04	Mercury in Fish Tissue
Wincheck Pond	RI0008040L-06	Mercury in Fish Tissue
Yawgoog Pond	RI0008040L-07	Mercury in Fish Tissue
Locustville Pond	RI0008040L-10	Mercury in Fish Tissue
Wyoming Pond	RI0008040L-11	Mercury in Fish Tissue
Browning Mill (Arcadia) Pond	RI0008040L-13	Mercury in Fish Tissue
Boone Lake	RI0008040L-14	Mercury in Fish Tissue
Eisenhower Lake	RI0008040L-16	Mercury in Fish Tissue
Quidnick Reservoir	RI0006013L-04	Mercury in Fish Tissue
Tiogue Lake	RI0006014L-02	Mercury in Fish Tissue
Upper Dam Pond	RI0006014L-04	Total Phosphorus
J.L. Curran (Fiskeville) Reservoir	RI0006016L-02	Mercury in Fish Tissue

Causes De-listed Due To EPA Approval Of TMDL (4A) (continued)				
Waterbody Name	Waterbody ID number	Cause of Impairment		
Roger Williams Park Ponds	RI0006017L-05	Excess Algal Growth, Dissolved Oxygen, Total Phosphorus		
Mashapaug Pond	RI0006017L-06	Excess Algal Growth, Total Phosphorus, Dissolved Oxygen		
Spectacle Pond	RI0006017L-07	Excess Algal Growth, Total Phosphorus		
Sand Pond (N. of Airport)	RI0006017L-09	Dissolved Oxygen, Total Phosphorus		
Assapumpset Brook & Tribs	RI0002007R-01	Fecal Coliform		
Woonasquatucket River & Tribs	RI0002007R-10A	Zinc		
Woonasquatucket River & Tribs	RI0002007R-10B	Fecal Coliform		
Woonasquatucket River & Tribs	RI0002007R-10C	Zinc, Fecal Coliform		
Woonasquatucket River	RI0002007R-10D	Lead, Copper, Zinc		

Causes De-listed Because Attainment of Water Quality Standards is Expected Due to Implementation of Other Pollution Control Requirements (4B)				
Waterbody Name	Waterbody ID number	Cause of Impairment		
Mt. Hope Bay	RI0007032E-01A	Water Temperature, Fishes bioassessments		
Mt. Hope Bay RI0007032E-01B Water Temperature, Fishes bioassessments				
Mt. Hope Bay RI0007032E-01C Water Temperature, Fishes bioassessments				
Mt. Hope Bay	RI0007032E-01D	Water Temperature, Fishes bioassessments		

Causes De-listed Because Impairment Is Due To Non-Pollutant (4C)				
Waterbody Name	Waterbody ID number	Cause of Impairment		
Gardiner Pond	RI0007035L-01	Other flow regime alterations		
Nelson Paradise Pond	RI0007035L-02	Other flow regime alterations		
North Easton Pond (Green End Pond)	RI0007035L-03	Other flow regime alterations		
Saint Mary's Pond	RI0007035L-05	Other flow regime alterations		
Lawton Valley Reservoir	RI0007035L-06	Other flow regime alterations		
Sisson Pond	RI0007035L-10	Other flow regime alterations		
Bowdish Reservoir	RI0005047L-03	Non-Native Aquatic Plants (Exotic Species)		

Causes De-listed Because Water Quality Standard Is Now Being Met				
Waterbody Name	Waterbody ID number	Cause of Impairment		
Robin Hollow Pond	RI0001006L-04	Total Coliform		
Gilbert Stuart Stream	RI0010044R-01	Fecal Coliform		
Great Salt Pond	RI0010046E-01D	Fecal Coliform		
Pawtuxet River Main Stem	RI0006017R-03	Dissolved Oxygen		
Peters River	RI0001003R-04	Lead		
Point Judith Pond	RI0010043E-06H	Fecal Coliform		
Blackstone River	RI0001003R-01A	Lead, Ammonia (Unionized)		
Blackstone River	RI0001003R-01B	Lead, Ammonia (Unionized)		

New Impairments

New data indicate a number of new impairments - both for waterbodies not previously identified as impaired and for those previously listed for another parameter.

New Impairments included on the 2008 303(d) List				
Waterbody Name	Waterbody ID number	Cause of Impairment		
Bailey's Brook & Tribs	RI0007035R-01	Enterococcus		
Blackamore Pond	RI0006018L-06	Total Phosphorus		
Blackstone River	RI0001003R-01A & -01B	PCBs & Mercury in Fish Tissue		
Canob Brook	RI0008040R-23	Iron		
Chickasheen Brook	RI0008039R-05A	Enterococcus		
East Passage	RI0007029E-01O	Dissolved Oxygen		
Lake Washington	RI0005047L-04	Total Phosphorus		
Melville Ponds	RI0007029L-01	Total Phosphorus		
Mill River	RI0001003R-03	Fecal Coliform		
Mud Brook	RI0008039R-39	Enterococcus		
Parsonage (Knowles) Brook	RI0007024R-02	Fecal Coliform, Enterococcus		
Pawcatuck River & Tribs	RI0008039R-18D	Enterococcus		
Pawcatuck River & Tribs	RI0008039R-18C	Enterococcus		
Unnamed Tribs to Slack Reservoir	RI0002007R-15	Enterococcus		
West Passage	RI0007027E-03J	Dissolved Oxygen		
White Brook Pond	RI0008039L-26	Total Phosphorus		

2008 Category 5 Waters 303(d) List of Impaired Waters

Blackstone River Bas	sin				
Slatersville Reservoir	RI0001002	2L-09	Waterbody Size: 219 A	Waterbody	Classification: B
Slatersville Reservoir. Burrillville,	, North Smithfield				
Use Description	Use Attainment Status	Cause/Impairment	TMDL Schedule	TMDL Approval Date	Comment
Fish and Wildlife habitat	Not Supporting	Copper Lead Non-Native Aquatic Plants	2012 2012		No TMDL required. Impairment is not a pollutant.
Fish Consumption	Not Assessed				r
Primary Contact Recreation	Fully Supporting				
Secondary Contact Recreation	Fully Supporting				
Branch River & Tribs RI0001002R-01B		Waterbody Size: 4.06 M	Waterbody	Classification: B	
Branch River and tributaries from t North Smithfield	the outlet of the Slatersville Re	servoir to the confluence with the Blac	ckstone River.		
Use Description	Use Attainment Status	Cause/Impairment	TMDL Schedule	TMDL Approval Date	Comment
Fish and Wildlife habitat	Not Supporting	Aquatic Macroinvertebrate Bioassessments	2012		
		Lead	2012		
Fish Consumption	Not Assessed				
Primary Contact Recreation	Not Supporting	Fecal Coliform	2012		

2012

Final April 1, 2008 Page 1 of 53

Fecal Coliform

Not Supporting

Secondary Contact Recreation

Clear River	RI0001002	2R-05D	Waterbody Size: 0.89 M	Waterbody	Classification: B1
Clear River from the Burrillville Burrillville	WWTF discharge point to the co	nfluence with the Chepachet River.	Glocester,		
V Di-d	II A44-:	Compa/Instruction	TMDI C.I. J.I.	TMDL Approval Date	C
Use Description Fish and Wildlife habitat	Use Attainment Status Not Supporting	Cause/Impairment Aquatic Macroinvertebrate	TMDL Schedule 2012	Date	Comment
rish and whome habitat	Not Supporting	Bioassessments	2012		
		Cadmium	2012		
		Copper	2012		
		Lead	2012		
		Non-Native Aquatic Plants			No TMDL required. Impairment is not a pollutant.
Fish Consumption	Not Assessed				
Primary Contact Recreation	Fully Supporting				
Secondary Contact Recreation	Fully Supporting				
Tarkiln Brook & Tr	ibs RI0001002	2R-13B Reservoir. Burrillville, North Smithf	Waterbody Size: 0.76 M	Waterbody	Classification: B
Tarkiln Brook & Tr	ibs RI0001002		•	Waterbody TMDL Approval Date	Classification: B Comment
Tarkiln Brook & Tr	ibs RI0001002 m Route 7 crossing to Slatersville	Reservoir. Burrillville, North Smithf	ield	TMDL Approval	
Tarkiln Brook & Tri Tarkiln Brook and tributaries fro Use Description Fish and Wildlife habitat	ibs RI0001002 m Route 7 crossing to Slatersville Use Attainment Status	e Reservoir. Burrillville, North Smithf Cause/Impairment Benthic-Macroinvertebrate	TMDL Schedule	TMDL Approval	Comment
Tarkiln Brook & Tr	ibs RI0001002 m Route 7 crossing to Slatersville Use Attainment Status Not Supporting	e Reservoir. Burrillville, North Smithf Cause/Impairment Benthic-Macroinvertebrate	TMDL Schedule	TMDL Approval	Comment
Tarkiln Brook & Tri Tarkiln Brook and tributaries fro Use Description Fish and Wildlife habitat Fish Consumption Primary Contact Recreation	ibs RI0001002 m Route 7 crossing to Slatersville Use Attainment Status Not Supporting Not Assessed	e Reservoir. Burrillville, North Smithf Cause/Impairment Benthic-Macroinvertebrate	TMDL Schedule	TMDL Approval	Comment
Tarkiln Brook & Tri Tarkiln Brook and tributaries fro Use Description Fish and Wildlife habitat Fish Consumption	ibs RI0001002 m Route 7 crossing to Slatersville Use Attainment Status Not Supporting Not Assessed Not Assessed	Cause/Impairment Benthic-Macroinvertebrate Bioassessments	TMDL Schedule	TMDL Approval Date	Comment
Tarkiln Brook & Tri Tarkiln Brook and tributaries fro Use Description Fish and Wildlife habitat Fish Consumption Primary Contact Recreation Secondary Contact Recreation	ibs RI0001002 m Route 7 crossing to Slatersville Use Attainment Status Not Supporting Not Assessed Not Assessed Not Assessed	Cause/Impairment Benthic-Macroinvertebrate Bioassessments	TMDL Schedule 2012	TMDL Approval Date Waterbody	Comment Record of Decision in place.
Tarkiln Brook & Tri Tarkiln Brook and tributaries fro Use Description Fish and Wildlife habitat Fish Consumption Primary Contact Recreation Scott Pond Scott Pond Scott Pond. Lincoln	ibs RI0001002 m Route 7 crossing to Slatersville Use Attainment Status Not Supporting Not Assessed Not Assessed Not Assessed	Cause/Impairment Benthic-Macroinvertebrate Bioassessments	TMDL Schedule 2012	TMDL Approval Date	Comment Record of Decision in place.
Tarkiln Brook & Tri Tarkiln Brook and tributaries fro Use Description Fish and Wildlife habitat Fish Consumption Primary Contact Recreation Scott Pond Scott Pond Scott Pond. Lincoln Use Description	ibs RI0001002 m Route 7 crossing to Slatersville Use Attainment Status Not Supporting Not Assessed Not Assessed Not Assessed RI0001002	Cause/Impairment Benthic-Macroinvertebrate Bioassessments BL-01 Cause/Impairment Oxygen, Dissolved	TMDL Schedule 2012 Waterbody Size: 42.1 A TMDL Schedule 2008	TMDL Approval Date Waterbody	Comment Record of Decision in place. Classification: B
Tarkiln Brook & Tri Tarkiln Brook and tributaries fro Use Description Fish and Wildlife habitat Fish Consumption Primary Contact Recreation Secondary Contact Recreation Scott Pond Scott Pond Scott Pond Scott Pond Signature Primary Contact Recreation Scott Pond Scott Pond Signature Primary Contact Recreation Fish and Wildlife habitat	ibs RI0001002 m Route 7 crossing to Slatersville Use Attainment Status Not Supporting Not Assessed Not Assessed Not Assessed RI0001002 Use Attainment Status Not Supporting	Cause/Impairment Benthic-Macroinvertebrate Bioassessments 3L-01 Cause/Impairment	TMDL Schedule 2012 Waterbody Size: 42.1 A TMDL Schedule	TMDL Approval Date Waterbody	Comment Record of Decision in place. Classification: B
Tarkiln Brook & Tri Tarkiln Brook and tributaries fro Use Description Fish and Wildlife habitat Fish Consumption Primary Contact Recreation Secondary Contact Recreation Scott Pond	ibs RI0001002 m Route 7 crossing to Slatersville Use Attainment Status Not Supporting Not Assessed Not Assessed Not Assessed RI0001002	Cause/Impairment Benthic-Macroinvertebrate Bioassessments BL-01 Cause/Impairment Oxygen, Dissolved	TMDL Schedule 2012 Waterbody Size: 42.1 A TMDL Schedule 2008	TMDL Approval Date Waterbody	Comment Record of Decision in place. Classification: B

Final April 1, 2008 Page 2 of 53

To 1 1 .	D.	D .
Riackstona	R 137Ar	Racin
Blackstone	NIVCI	Dasin

Valley Falls Pond

RI0001003L-02

Waterbody Size:

38 A

Waterbody Classification: B1

Valley Falls Pond. Cumberland

				TMDL Approval	
Use Description	Use Attainment Status	Cause/Impairment	TMDL Schedule	<u>Date</u>	Comment
Fish and Wildlife habitat	Not Supporting	Aquatic Macroinvertebrate Bioassessments	2008		
		Lead	2008		
		Oxygen, Dissolved	2008		
		Phosphorus (Total)	2008		
Fish Consumption	Not Assessed				
Primary Contact Recreation	Not Supporting	Fecal Coliform	2008		
Secondary Contact Recreation	Not Supporting	Fecal Coliform	2008		

Blackstone River RI0001003R-01A Waterbody Size: 14.3 M Waterbody Classification: B1

Blackstone River from the MA-RI border to the CSO outfall located at River and Samoset Streets in Central Falls. Woonsocket, North Smithfield, Cumberland, Lincoln and Central Falls.

			TMDL Approval	
Use Attainment Status	Cause/Impairment	TMDL Schedule	Date	Comment
Not Supporting	Benthic-Macroinvertebrate Bioassessments	2008		
	Copper	2008		
	Oxygen, Dissolved	2008		
	Phosphorus (Total)	2008		
Not Supporting	Mercury in Fish Tissue	2022		
	PCB in Fish Tissue	2022		
Not Supporting	Fecal Coliform	2008		
Not Supporting	Fecal Coliform	2008		
	Not Supporting Not Supporting Not Supporting	Not Supporting Benthic-Macroinvertebrate Bioassessments Copper Oxygen, Dissolved Phosphorus (Total) Not Supporting Mercury in Fish Tissue PCB in Fish Tissue PCB in Fish Tissue	Not Supporting Benthic-Macroinvertebrate Bioassessments 2008 Copper 2008 Oxygen, Dissolved Phosphorus (Total) 2008 Not Supporting Mercury in Fish Tissue 2022 PCB in Fish Tissue 2022 Not Supporting Fecal Coliform 2008	Use Attainment StatusCause/ImpairmentTMDL ScheduleDateNot SupportingBenthic-Macroinvertebrate Bioassessments Copper2008 2008

Final April 1, 2008 Page 3 of 53

Blackstone River Basin

RI0001003R-01B

Blackstone River

Use Description	Use Attainment Status	Cause/Impairment	TMDL Schedule	TMDL Approval Date	Comment	
Fish and Wildlife habitat	Not Supporting	Benthic-Macroinvertebrate Bioassessments	2008			
		Copper	2008			
		Eurasian Water Milfoil, Myriophyllum spicatum			No TMDL required. Impairment is not a pollutant.	
		Non-Native Aquatic Plants			No TMDL required. Impairment is not a pollutant.	
		Oxygen, Dissolved	2008			
		Phosphorus (Total)	2008			
Fish Consumption	Not Supporting	Mercury in Fish Tissue	2022			
		PCB in Fish Tissue	2022			
Primary Contact Recreation	Not Supporting	Fecal Coliform	2022		Compliance with Consent Agreement fo CSO abatement expected to negate need for TMDL.	
Secondary Contact Recreation	Not Supporting	Fecal Coliform	2022		Compliance with Consent Agreement fo CSO abatement expected to negate need for TMDL.	
Mill River	RI0001003R-03		Waterbody Size: 0.92 M	Waterbody (erbody Classification: B	
Mill River. Woonsocket						
Use Description	Use Attainment Status	Cause/Impairment	TMDL Schedule	TMDL Approval Date	Comment	
2 2 2 2 2 2 2 2 2 2 2 2 2 2 2 2 2 2 2 2						
Fish and Wildlife habitat Fish Consumption	Not Supporting Not Assessed	Lead	2008			
Primary Contact Recreation	Not Supporting	Fecal Coliform	2008			
Secondary Contact Recreation	Not Supporting	Fecal Coliform	2008			
Peters River	RI000100	3R-04	Waterbody Size: 0.78 M	Waterbody (Classification: B	
Peters River. Woonsocket						
				TMDL Approval		
Use Description	Use Attainment Status	Cause/Impairment	TMDL Schedule	Date	Comment	
Fish and Wildlife habitat	Not Supporting	Copper	2008			
Fish Consumption	Not Assessed					
Primary Contact Recreation	Not Supporting	Fecal Coliform	2008			
Secondary Contact Recreation	Not Supporting	Fecal Coliform	2008			
Final April 1, 2008			_	age 4 of 53		

Waterbody Size: 1.64 M

Waterbody Classification: B1{a}

Blackstone River Ba					
Abbott Run Brook N Tribs	orth & RI0001000	6R-01A	Waterbody Size: 1.95 M	Waterbody Classif	cation: AA
Abbott Run Brook North and trib	utaries. Cumberland				
				TMDL Approval	
Use Description	Use Attainment Status	Cause/Impairment	TMDL Schedule	Date	Comment
Fish and Wildlife habitat	Not Supporting	Aquatic Macroinvertebrate Bioassessments	2012		
		Cadmium	2012		
		Copper	2012		
		Lead	2012		
Fish Consumption	Not Assessed				
Primary Contact Recreation	Fully Supporting				
Public Drinking Water Supply	Not Assessed				
Secondary Contact Recreation	Fully Supporting				
411 44 D D C C	41.0 DI000100	CD 01D	Watanhady Ci 1 CCM	Water 1 - 1 - C1 - 'C	action AA
Abbott Run Brook So	outh & RI0001000	DK-01R	Waterbody Size: 1.66 M	Waterbody Classif	cauon: AA
T:1					
Tribs					
	utaries Cumberland				
Abbott Run Brook South and trib	utaries. Cumberland			TMDL Approval	
Abbott Run Brook South and trib		Cause/Impairment	TMDI. Schodulo	TMDL Approval Date	Comment
Abbott Run Brook South and trib Use Description	Use Attainment Status	Cause/Impairment	TMDL Schedule		Comment
Abbott Run Brook South and trib		Cause/Impairment Aquatic Macroinvertebrate Bioassessments	TMDL Schedule 2012		Comment
Abbott Run Brook South and trib Use Description	Use Attainment Status	Aquatic Macroinvertebrate			Comment
Abbott Run Brook South and trib Use Description	Use Attainment Status	Aquatic Macroinvertebrate Bioassessments	2012		Comment
Abbott Run Brook South and trib Use Description	Use Attainment Status	Aquatic Macroinvertebrate Bioassessments Cadmium	2012 2012		Comment
Abbott Run Brook South and trib Use Description Fish and Wildlife habitat	Use Attainment Status Not Supporting	Aquatic Macroinvertebrate Bioassessments Cadmium	2012 2012		Comment
Abbott Run Brook South and trib Use Description Fish and Wildlife habitat Fish Consumption	Use Attainment Status Not Supporting Not Assessed	Aquatic Macroinvertebrate Bioassessments Cadmium	2012 2012		Comment
Abbott Run Brook South and trib Use Description Fish and Wildlife habitat Fish Consumption Primary Contact Recreation	Use Attainment Status Not Supporting Not Assessed Fully Supporting	Aquatic Macroinvertebrate Bioassessments Cadmium	2012 2012		Comment
Abbott Run Brook South and trib Use Description Fish and Wildlife habitat Fish Consumption Primary Contact Recreation Public Drinking Water Supply Secondary Contact Recreation	Use Attainment Status Not Supporting Not Assessed Fully Supporting Not Assessed Fully Supporting	Aquatic Macroinvertebrate Bioassessments Cadmium Lead	2012 2012		
Abbott Run Brook South and trib Use Description Fish and Wildlife habitat Fish Consumption Primary Contact Recreation Public Drinking Water Supply Secondary Contact Recreation Long Brook & Tribs	Use Attainment Status Not Supporting Not Assessed Fully Supporting Not Assessed Fully Supporting RI0001000	Aquatic Macroinvertebrate Bioassessments Cadmium Lead	2012 2012 2012	Date	
Abbott Run Brook South and trib Use Description Fish and Wildlife habitat Fish Consumption Primary Contact Recreation Public Drinking Water Supply Secondary Contact Recreation	Use Attainment Status Not Supporting Not Assessed Fully Supporting Not Assessed Fully Supporting RI0001000	Aquatic Macroinvertebrate Bioassessments Cadmium Lead	2012 2012 2012	Waterbody Classif	
Abbott Run Brook South and trib Use Description Fish and Wildlife habitat Fish Consumption Primary Contact Recreation Public Drinking Water Supply Secondary Contact Recreation Long Brook & Tribs Long Brook and tributaries. Cumil	Use Attainment Status Not Supporting Not Assessed Fully Supporting Not Assessed Fully Supporting RI0001006 berland	Aquatic Macroinvertebrate Bioassessments Cadmium Lead	2012 2012 2012 Waterbody Size: 4.94 M	Waterbody Classif	cation: AA
Abbott Run Brook South and trib Use Description Fish and Wildlife habitat Fish Consumption Primary Contact Recreation Public Drinking Water Supply Secondary Contact Recreation Long Brook & Tribs	Use Attainment Status Not Supporting Not Assessed Fully Supporting Not Assessed Fully Supporting RI0001000	Aquatic Macroinvertebrate Bioassessments Cadmium Lead	2012 2012 2012	Waterbody Classif	
Abbott Run Brook South and trib Use Description Fish and Wildlife habitat Fish Consumption Primary Contact Recreation Public Drinking Water Supply Secondary Contact Recreation Long Brook & Tribs Long Brook and tributaries. Cuml Use Description	Use Attainment Status Not Supporting Not Assessed Fully Supporting Not Assessed Fully Supporting RI0001006 berland	Aquatic Macroinvertebrate Bioassessments Cadmium Lead	2012 2012 2012 Waterbody Size: 4.94 M	Waterbody Classif	cation: AA
Abbott Run Brook South and trib Use Description Fish and Wildlife habitat Fish Consumption Primary Contact Recreation Public Drinking Water Supply Secondary Contact Recreation Long Brook & Tribs Long Brook and tributaries. Cuml Use Description Fish and Wildlife habitat	Use Attainment Status Not Supporting Not Assessed Fully Supporting Not Assessed Fully Supporting RI0001000 berland Use Attainment Status Fully Supporting	Aquatic Macroinvertebrate Bioassessments Cadmium Lead	2012 2012 2012 Waterbody Size: 4.94 M	Waterbody Classif	cation: AA
Abbott Run Brook South and trib Use Description Fish and Wildlife habitat Fish Consumption Primary Contact Recreation Public Drinking Water Supply Secondary Contact Recreation Long Brook & Tribs Long Brook and tributaries. Cuml Use Description Fish and Wildlife habitat Fish Consumption	Not Assessed Fully Supporting RI0001006 berland Use Attainment Status Fully Supporting RI0001006 Fully Supporting	Aquatic Macroinvertebrate Bioassessments Cadmium Lead 6R-02 Cause/Impairment	2012 2012 2012 Waterbody Size: 4.94 M TMDL Schedule	Waterbody Classif	cation: AA
Abbott Run Brook South and trib Use Description Fish and Wildlife habitat Fish Consumption Primary Contact Recreation Public Drinking Water Supply Secondary Contact Recreation Long Brook & Tribs Long Brook and tributaries. Cuml Use Description Fish and Wildlife habitat Fish Consumption Primary Contact Recreation	Use Attainment Status Not Supporting Not Assessed Fully Supporting Not Assessed Fully Supporting RI0001006 berland Use Attainment Status Fully Supporting Not Assessed Not Supporting	Aquatic Macroinvertebrate Bioassessments Cadmium Lead	2012 2012 2012 Waterbody Size: 4.94 M	Waterbody Classif	cation: AA
Abbott Run Brook South and trib Use Description Fish and Wildlife habitat Fish Consumption Primary Contact Recreation Public Drinking Water Supply Secondary Contact Recreation Long Brook & Tribs Long Brook and tributaries. Cuml Use Description Fish and Wildlife habitat Fish Consumption	Not Assessed Fully Supporting RI0001006 berland Use Attainment Status Fully Supporting RI0001006 Fully Supporting	Aquatic Macroinvertebrate Bioassessments Cadmium Lead 6R-02 Cause/Impairment	2012 2012 2012 Waterbody Size: 4.94 M TMDL Schedule	Waterbody Classif	cation: AA

Final April 1, 2008 Page 5 of 53

Blackstone River B			W. 1 1 0' 0 6634	W	C**
East Sneech Brook	RI000100	6R-03	Waterbody Size: 2.66 M	Waterbody Classi	fication: AA
East Sneech Brook. Cumberland	1				
Use Description	Use Attainment Status	Cause/Impairment	TMDL Schedule	TMDL Approval Date	Comment
Fish and Wildlife habitat	Fully Supporting				
Fish Consumption	Not Assessed				
Primary Contact Recreation	Not Supporting	Escherichia coli	2016		
Public Drinking Water Supply	Not Assessed				
Secondary Contact Recreation	Not Supporting	Escherichia coli	2016		
Ash Swamp Brook &			2016 Waterbody Size: 3.06 M	Waterbody Classi	fication: AA
Ash Swamp Brook &	& Tribs RI000100			Waterbody Classi	fication: AA
·	& Tribs RI000100			TMDL Approval	fication: AA
Ash Swamp Brook &	& Tribs RI000100			·	fication: AA Comment
Ash Swamp Brook &	& Tribs RI0001000 es. Cumberland	6R-04	Waterbody Size: 3.06 M	TMDL Approval	
Ash Swamp Brook & Ash Swamp Brook and tributarie Use Description	R Tribs RI0001000 es. Cumberland Use Attainment Status	6R-04	Waterbody Size: 3.06 M	TMDL Approval	
Ash Swamp Brook & Ash Swamp Brook and tributarie Use Description Fish and Wildlife habitat	RI0001000 es. Cumberland Use Attainment Status Fully Supporting	6R-04	Waterbody Size: 3.06 M	TMDL Approval	
Ash Swamp Brook & Ash Swamp Brook and tributarie Use Description Fish and Wildlife habitat Fish Consumption	Ex Tribs RI0001000 es. Cumberland Use Attainment Status Fully Supporting Not Assessed	6R-04 Cause/Impairment	Waterbody Size: 3.06 M TMDL Schedule	TMDL Approval	

Final April 1, 2008 Page 6 of 53

Coastal Waters					
Greenhill Pond	RI001004	3E-02	Waterbody Size: 0.66 S	Waterbody Classif	ication: SA
Green Hill Pond. South Kingstov	wn and Charlestown				
Use Description	Use Attainment Status	Cause/Impairment	TMDL Schedule	TMDL Approval Date	Comment
Fish and Wildlife habitat Fish Consumption Primary Contact Recreation Secondary Contact Recreation	Not Supporting Fully Supporting Fully Supporting Fully Supporting	Oxygen, Dissolved	2008		
Shellfish Consumption	Not Supporting	Fecal Coliform		2/16/2006	
Point Judith Pond	RI001004	3E-06B	Waterbody Size: 0.08 S	Waterbody Classif	ication: SB
Narragansett, South Kingstown		r at Route 1, downstream to Can Bouy		TMDL Approval Date	
Use Description Fish and Wildlife habitat	Use Attainment Status Not Assessed	Cause/Impairment	TMDL Schedule	Date	Comment
Fish Consumption	Fully Supporting				
Primary Contact Recreation	Not Supporting	Fecal Coliform	2008		
Secondary Contact Recreation	Not Supporting	Fecal Coliform	2008		
Shellfish Controlled Relay and Depuration	Not Supporting	Fecal Coliform	2008		
Point Judith Pond	RI001004	3E-06C	Waterbody Size: 0.29 S	Waterbody Classif	ication: SA
	the flagpole at the northwest ex	st of a line from Buttonwood Point to the tremity of Betty Hull Point excluding the			
				TMDL Approval	
Use Description	Use Attainment Status	Cause/Impairment	TMDL Schedule	Date	Comment
Fish and Wildlife habitat	Not Assessed				
Fish Consumption	Fully Supporting				
Primary Contact Recreation	Fully Supporting				
Secondary Contact Recreation	Fully Supporting				
Shellfish Consumption	Not Supporting	Fecal Coliform	2008		

Final April 1, 2008 Page 7 of 53

Coastal Waters					
Point Judith Pond	RI001004	3E-06D	Waterbody Size: 0.009 S	Waterbody	Classification: SA{b}
Marina: Marina Perimeter Plan",	dated August 1994 by Coastal E ning wall, 221 feet seaward, and	a as shown on the plan entitled "Billin ngineering Group, Inc., east of a line f west of a line from the flagpole, 280 fe	rom the	THE	
Use Description	Use Attainment Status	Cause/Impairment	TMDL Schedule	TMDL Approval Date	Comment
Fish and Wildlife habitat	Not Assessed	<u>Cause/Impairment</u>	1MDL Scheaule	- Duit	Comment
Fish Consumption	Fully Supporting				
Primary Contact Recreation	Fully Supporting				
Secondary Contact Recreation	Fully Supporting				
Shellfish Consumption	Not Supporting	Fecal Coliform	2008		
Point Judith Pond	Point Judith Pond RI0010043E-06K Point Judith Pond waters in the vicinity of Champlin's Cove, north of a line from the westernmost exter		Waterbody Size: 0.02 S	Waterbody	Classification: SA
Drive to the easternmost extension	on of Flint Stone Road, located o	n Harbor Island. Narragansett	•	TMDL Approval	_
Use Description	Use Attainment Status	Cause/Impairment	TMDL Schedule	<u>Date</u>	Comment
Fish and Wildlife habitat	Not Assessed				
Fish Consumption	Fully Supporting				
Primary Contact Recreation	Fully Supporting				
Secondary Contact Recreation	Fully Supporting	F 10.1%	2000		
Shellfish Consumption	Not Supporting	Fecal Coliform	2008		
Saugatucket Pond	RI001004	5L-01	Waterbody Size: 40.7 A	Waterbody	Classification: B
Saugatucket Pond. South Kingst	town				
Use Description	Use Attainment Status	Cause/Impairment	TMDL Schedule	TMDL Approval Date	<u>Comment</u>
Fish and Wildlife habitat	Not Supporting	Benthic-Macroinvertebrate	2016		Record of Decision in place for Rosehill

2016

Landfill.

Final April 1, 2008 Page 8 of 53

Bioassessments

Not Assessed

Fully Supporting

Fully Supporting

Fish Consumption

Primary Contact Recreation

Secondary Contact Recreation

Phosphorus (Total)

Indian Run Brook &	cook & Tribs RI0010045R-02		Waterbody Size: 4.94 M	Waterbody Classification: B	
Indian Run Brook and tributaries	s. South Kingstown				
	, and the second			TMDL Approval	
Use Description	Use Attainment Status	Cause/Impairment	TMDL Schedule	Date	Comment
Fish and Wildlife habitat	Not Supporting	Copper	2008		
		Lead	2008		
		Zinc	2008		
ish Consumption	Not Assessed				
Primary Contact Recreation	Not Supporting	Fecal Coliform		7/31/2003	
econdary Contact Recreation	Not Supporting	Fecal Coliform		7/31/2003	
Mitchell Brook	RI001004:	5R-03B	Waterbody Size: 0.68 M	Waterbody	Classification: B
Mitchell Brook from the Rose Hi	ill Landfill to the confluence with	the Saugatucket River. South Kingsto	own		
				TMDL Approval	
se Description	Use Attainment Status	Cause/Impairment	TMDL Schedule	Date	Comment
Fish and Wildlife habitat	Not Supporting	Benthic-Macroinvertebrate Bioassessments	2016		Record of Decision in place for Rosehill Landfill.
		Iron	2016		Record of Decision in place for Rosehill Landfill.
Fish Consumption	Not Assessed				
Primary Contact Recreation	Not Supporting	Fecal Coliform		7/31/2003	
econdary Contact Recreation	Not Supporting	Fecal Coliform		7/31/2003	
Saugatucket River &	Tribs RI001004:	5R-05B	Waterbody Size: 4.01 M	Waterbody	Classification: B
Saugatucket River and Tributarie Kingstown	es from the Rose Hill Landfill pro	perty to the dam at Main Street in Wal	kefield. South		
Kingstown				TMDL Approval	
Ise Description	Use Attainment Status	Cause/Impairment	TMDL Schedule	Date	Comment
ish and Wildlife habitat	Not Supporting	Aquatic Macroinvertebrate	2016		Record of Decision in place for Rosehill
	** *	Bioassessments			Landfill.
		Benthic-Macroinvertebrate	2016		Record of Decision in place for Rosehill
		Bioassessments Iron	2016		Landfill. Record of Decision in place for Rosehill
		- 	2010		Landfill.
ish Consumption	Fully Supporting				
Primary Contact Recreation	Not Supporting	Fecal Coliform		7/31/2003	

7/31/2003

Final April 1, 2008 Page 9 of 53

Fecal Coliform

Secondary Contact Recreation

Not Supporting

Saugatucket River	RI001004:	5R-05C	Waterbody Size: 0.24 M	Waterbody Classif	ication: SB
augatucket River from the Mair	Street Dam in Wakefield to the	Route 1 overpass. South Kingstown			
se Description	Use Attainment Status	Cause/Impairment	TMDL Schedule	TMDL Approval Date	Comment
sh and Wildlife habitat	Not Assessed				
ish Consumption	Fully Supporting				
rimary Contact Recreation	Not Supporting	Fecal Coliform	2008		
econdary Contact Recreation	Not Supporting	Fecal Coliform	2008		
hellfish Controlled Relay and epuration	Not Supporting	Fecal Coliform	2008		
Great Salt Pond, Tri	m's Pond RI001004	6E-01C	Waterbody Size: 0.11 S	Waterbody Classif	ication: SA{b}
and Harbor Pond					
Trim's Pond and Harbor Pond. N	New Shoreham			TMDI Assess	
To a Th and a t a t a c	The Augsternau Gran			TMDL Approval Date	
Ise Description ish and Wildlife habitat	Use Attainment Status	Cause/Impairment	TMDL Schedule	Duit	Comment
	Fully Supporting				
ish Consumption	Fully Supporting				
rimary Contact Recreation	Fully Supporting				
econdary Contact Recreation	Fully Supporting	F 10.10			
nellfish Consumption	Not Supporting	Fecal Coliform	2016		
hellfish Consumption Sands Pond	RI001004		Waterbody Size: 12.7 A	Waterbody Classif	ication: AA
					ication: AA
Sands Pond Sands Pond. New Shoreham	RI0010046	5L-01	Waterbody Size: 12.7 A	TMDL Approval	
Sands Pond					ication: AA Comment
Sands Pond Sands Pond. New Shoreham	RI0010046	5L-01 Cause/Impairment	Waterbody Size: 12.7 A	TMDL Approval	
Sands Pond Sands Pond. New Shoreham Use Description	RI0010046	5L-01	Waterbody Size: 12.7 A TMDL Schedule	TMDL Approval	
Sands Pond Sands Pond. New Shoreham Use Description	RI0010046	Cause/Impairment Chlorophyll-a Excess Algal Growth	Waterbody Size: 12.7 A TMDL Schedule 2008	TMDL Approval	
Sands Pond Sands Pond. New Shoreham Use Description	RI0010046	5L-01 Cause/Impairment Chlorophyll-a	Waterbody Size: 12.7 A TMDL Schedule 2008 2008	TMDL Approval	
Sands Pond Sands Pond. New Shoreham See Description Sish and Wildlife habitat	RI0010046	Cause/Impairment Chlorophyll-a Excess Algal Growth Phosphorus (Total)	Waterbody Size: 12.7 A TMDL Schedule 2008 2008 2008	TMDL Approval	
Sands Pond Sands Pond. New Shoreham Use Description ish and Wildlife habitat	RI0010040 Use Attainment Status Not Supporting Not Assessed	Cause/Impairment Chlorophyll-a Excess Algal Growth Phosphorus (Total)	Waterbody Size: 12.7 A TMDL Schedule 2008 2008 2008	TMDL Approval	
Sands Pond Sands Pond. New Shoreham See Description ish and Wildlife habitat ish Consumption rimary Contact Recreation	RI0010040 <u>Use Attainment Status</u> Not Supporting Not Assessed Not Assessed	Cause/Impairment Chlorophyll-a Excess Algal Growth Phosphorus (Total) Turbidity	Waterbody Size: 12.7 A TMDL Schedule 2008 2008 2008	TMDL Approval	
Sands Pond Sands Pond. New Shoreham Use Description ish and Wildlife habitat	RI0010040 Use Attainment Status Not Supporting Not Assessed	Cause/Impairment Chlorophyll-a Excess Algal Growth Phosphorus (Total) Turbidity Chlorophyll-a	Waterbody Size: 12.7 A TMDL Schedule 2008 2008 2008 2008	TMDL Approval	
Sands Pond Sands Pond. New Shoreham See Description ish and Wildlife habitat ish Consumption rimary Contact Recreation	RI0010040 <u>Use Attainment Status</u> Not Supporting Not Assessed Not Assessed	Cause/Impairment Chlorophyll-a Excess Algal Growth Phosphorus (Total) Turbidity Chlorophyll-a Excess Algal Growth	Waterbody Size: 12.7 A TMDL Schedule 2008 2008 2008 2008 2008	TMDL Approval	
Sands Pond Sands Pond. New Shoreham See Description ish and Wildlife habitat ish Consumption rimary Contact Recreation	RI0010040 <u>Use Attainment Status</u> Not Supporting Not Assessed Not Assessed	Cause/Impairment Chlorophyll-a Excess Algal Growth Phosphorus (Total) Turbidity Chlorophyll-a	Waterbody Size: 12.7 A TMDL Schedule 2008 2008 2008 2008	TMDL Approval	

Final April 1, 2008 Page 10 of 53

Coastal Waters					
Lily Pond	RI001004	7L-02	Waterbody Size: 29.1 A	Waterbody	Classification: A
Lily Pond. Newport					
Use Description	Use Attainment Status	Cause/Impairment	TMDL Schedule	TMDL Approval Date	Comment
Fish and Wildlife habitat	Not Supporting	Non-Native Aquatic Plants			No TMDL required. Impairment is not a pollutant.
		Phosphorus (Total)	2016		•
Fish Consumption	Not Assessed				
Primary Contact Recreation	Fully Supporting				
Secondary Contact Recreation	Fully Supporting				
Round Pond (Little	Compton) RI001004	8L-02	Waterbody Size: 34.2 A	Waterbody	Classification: A
Round Pond. Little Compton					
				TOTAL TOTAL 1	
Use Description	Use Attainment Status	Cause/Impairment	TMDL Schedule	TMDL Approval Date	Comment
		Cause/Impairment Phosphorus (Total)	TMDL Schedule 2016		Comment
Fish and Wildlife habitat	Use Attainment Status Not Supporting Not Assessed				Comment
Use Description Fish and Wildlife habitat Fish Consumption Primary Contact Recreation	Not Supporting				Comment

Final April 1, 2008 Page 11 of 53

Moshassuck River I					
Barney Pond	RI000300	8L-02	Waterbody Size: 23.8 A	Waterbody	Classification: B
Barney Pond. Lincoln					
Use Description	Use Attainment Status	Cause/Impairment	TMDL Schedule	TMDL Approval Date	Comment
Fish and Wildlife habitat	Not Supporting	Non-Native Aquatic Plants			No TMDL required. Impairment is not a pollutant.
Fish Consumption Primary Contact Recreation Secondary Contact Recreation	Not Assessed Not Assessed Not Assessed	Phosphorus (Total)	2016		·
Moshassuck River &	Tribs RI000300	8R-01C	Waterbody Size: 4.53 M	Waterbody	Classification: B{a}
Moshassuck River and tributaries the Woonasquatucket River. Cen		oint at Weeden Street Bridge to the core	fluence with		
				TMDL Approval	
Use Description	Use Attainment Status	Cause/Impairment	TMDL Schedule	Date	Comment
Fish and Wildlife habitat	Not Assessed				
	Not Assessed				
Fish Consumption Primary Contact Recreation	Not Assessed Not Supporting	Fecal Coliform	2022		Compliance with Consent Agreement fo CSO abatement expected to negate need for TMDL.
		Fecal Coliform Fecal Coliform	2022 2022		CSO abatement expected to negate need
Primary Contact Recreation	Not Supporting	Fecal Coliform		Waterbody	CSO abatement expected to negate need for TMDL. Compliance with Consent Agreement fo CSO abatement expected to negate need
Primary Contact Recreation Secondary Contact Recreation West River & Tribs West River and tributaries from to CSO discharge point located sou	Not Supporting Not Supporting RI000300 the outlet of Wenscott Reservoir,	Fecal Coliform	2022 Waterbody Size: 9.04 M	Waterbody	CSO abatement expected to negate need for TMDL. Compliance with Consent Agreement fo CSO abatement expected to negate need for TMDL.
Primary Contact Recreation Secondary Contact Recreation West River & Tribs West River and tributaries from the secondary contact Recreation	Not Supporting Not Supporting RI000300 the outlet of Wenscott Reservoir,	Fecal Coliform 8R-03B including Geneva and Whipple ponds	2022 Waterbody Size: 9.04 M	Waterbody TMDL Approval	CSO abatement expected to negate need for TMDL. Compliance with Consent Agreement fo CSO abatement expected to negate need for TMDL.
Primary Contact Recreation Secondary Contact Recreation West River & Tribs West River and tributaries from the CSO discharge point located sou Providence	Not Supporting Not Supporting RI000300 the outlet of Wenscott Reservoir,	Fecal Coliform 8R-03B including Geneva and Whipple ponds	2022 Waterbody Size: 9.04 M	·	CSO abatement expected to negate need for TMDL. Compliance with Consent Agreement fo CSO abatement expected to negate need for TMDL.
Primary Contact Recreation Secondary Contact Recreation West River & Tribs West River and tributaries from to CSO discharge point located sou Providence Use Description	Not Supporting Not Supporting RI000300 the outlet of Wenscott Reservoir, th of the Branch Avenue crossing	Fecal Coliform 8R-03B including Geneva and Whipple ponds g, off of Vandewater Street. North Pro-	Waterbody Size: 9.04 M , to the first vidence,	TMDL Approval	CSO abatement expected to negate need for TMDL. Compliance with Consent Agreement fo CSO abatement expected to negate need for TMDL. Classification: B
Primary Contact Recreation Secondary Contact Recreation West River & Tribs West River and tributaries from to CSO discharge point located sou	Not Supporting Not Supporting RI000300 the outlet of Wenscott Reservoir, th of the Branch Avenue crossing	Fecal Coliform 8R-03B including Geneva and Whipple ponds g, off of Vandewater Street. North Pro-	Waterbody Size: 9.04 M , to the first vidence,	TMDL Approval	CSO abatement expected to negate need for TMDL. Compliance with Consent Agreement fo CSO abatement expected to negate need for TMDL. Classification: B
Primary Contact Recreation Secondary Contact Recreation West River & Tribs West River and tributaries from to CSO discharge point located sou Providence Use Description Fish and Wildlife habitat	Not Supporting RI000300 the outlet of Wenscott Reservoir, th of the Branch Avenue crossing Use Attainment Status Not Assessed	Fecal Coliform 8R-03B including Geneva and Whipple ponds g, off of Vandewater Street. North Pro-	Waterbody Size: 9.04 M , to the first vidence,	TMDL Approval	CSO abatement expected to negate need for TMDL. Compliance with Consent Agreement fo CSO abatement expected to negate need for TMDL. Classification: B

Final April 1, 2008 Page 12 of 53

Moshassuck River Basin

West River & Tribs RI0003008R-03C Waterbody Size: 3.39 M Waterbody Classification: B{a}

West River and tributaries from the first CSO discharge point located south of the Branch Avenue crossing, off of Vandewater Street to the confluence with the Moshassuck River. Providence

Use Description	Use Attainment Status	Cause/Impairment	TMDL Schedule	TMDL Approval Date	Comment
Fish and Wildlife habitat	Not Assessed				
Fish Consumption	Not Assessed				
Primary Contact Recreation	Not Supporting	Fecal Coliform	2022		Compliance with Consent Agreement for CSO abatement expected to negate need for TMDL.
Secondary Contact Recreation	Not Supporting	Fecal Coliform	2022		Compliance with Consent Agreement for CSO abatement expected to negate need for TMDL.

Final April 1, 2008 Page 13 of 53

Narragansett Basin

Depuration

Seekonk River RI0007019E-01 Waterbody Size: 1.01 S Waterbody Classification: SB1{a}

Seekonk River from the Slater Mill Dam at Main Street in Pawtucket to India Point in Providence. Pawtucket, Providence and East Providence.

Use Description	Use Attainment Status	Cause/Impairment	TMDL Schedule	TMDL Approval Date	Comment
Fish and Wildlife habitat	Not Supporting	Nitrogen (Total)	2016	_	Determine need for TMDL post WWTF upgrades.
		Oxygen, Dissolved	2016		Determine need for TMDL post WWTF upgrades.
Fish Consumption	Fully Supporting				
Primary Contact Recreation	Not Supporting	Fecal Coliform	2022		Compliance with Consent Agreement for CSO abatement expected to negate need for TMDL.
Secondary Contact Recreation	Not Supporting	Fecal Coliform	2022		Compliance with Consent Agreement for CSO abatement expected to negate need for TMDL.

Providence River RI0007020E-01A Waterbody Size: 4.73 S Waterbody Classification: SB{a}

Providence River south of a line from a point on shore due east of Naushon Avenue in Warwick to the western terminus of Beach Road in East Providence and north of a line from Conimicut Point in Warwick to Old Tower at Nayatt Point in Barrington. East Providence, Warwick, Barrington

				TMDL Approval	
Use Description	Use Attainment Status	Cause/Impairment	TMDL Schedule	Date	Comment
Fish and Wildlife habitat	Not Supporting	Nitrogen (Total)	2016		Determine need for TMDL post WWTF upgrades.
		Oxygen, Dissolved	2016		Determine need for TMDL post WWTF upgrades.
Fish Consumption	Fully Supporting				
Primary Contact Recreation	Not Supporting	Fecal Coliform	2022		Compliance with Consent Agreement for CSO abatement expected to negate need for TMDL.
Secondary Contact Recreation	Not Supporting	Fecal Coliform	2022		Compliance with Consent Agreement for CSO abatement expected to negate need for TMDL.
Shellfish Controlled Relay and	Fully Supporting				

Final April 1, 2008 Page 14 of 53

Narragansett Basin

Providence River	RI000702	0E-01B	Waterbody Size: 3.61 S	Waterbody (Classification: SB1{a}
south of a line from India Point to	o Bold Point (across the mouth ovenue in Warwick to the western	Voonasquatucket Rivers in Providence f the Seekonk River), to a line extending terminus of Beach Road in East Providents ston and Warwick	ng from a point		
				TMDL Approval	
Use Description	Use Attainment Status	Cause/Impairment	TMDL Schedule	Date	Comment
Fish and Wildlife habitat	Not Supporting	Nitrogen (Total)	2016		Determine need for TMDL post WWTF upgrades.
		Oxygen, Dissolved	2016		Determine need for TMDL post WWTF upgrades.
Fish Consumption	Fully Supporting				
Primary Contact Recreation	Not Supporting	Fecal Coliform	2022		Compliance with Consent Agreement for CSO abatement expected to negate need for TMDL.
Secondary Contact Recreation	Not Supporting	Fecal Coliform	2022		Compliance with Consent Agreement for CSO abatement expected to negate need for TMDL.
Prince's Pond (Tiffan	ny Pond) RI000702	0L-06	Waterbody Size: 8.08 A	Waterbody (Classification: A
Prince's Pond (Tiffany Pond). Ba	arrington				
	6			TMDL Approval	
Use Description	Use Attainment Status	Cause/Impairment	TMDL Schedule	Date	Comment
Fish and Wildlife habitat	Not Supporting	Oxygen, Dissolved	2016		
		Phosphorus (Total)	2016		
Fish Consumption	Not Assessed				
Primary Contact Recreation	Fully Supporting				
Secondary Contact Recreation	Fully Supporting				
Runnins River & Tr	ibs RI000702	1R-01	Waterbody Size: 5.18 M	Waterbody (Classification: B
Runnins River and tributaries fro Providence	om the MA-RI border to the Mobi	l Dam in East Providence. Providence	, East		
				TMDL Approval	
Use Description	Use Attainment Status	Cause/Impairment	TMDL Schedule	Date	Comment
Fish and Wildlife habitat	Not Supporting	Benthic-Macroinvertebrate Bioassessments	2012		
		Lead	2012		
		Oxygen, Dissolved	2012		
Fish Consumption	Not Assessed				
Primary Contact Recreation	Not Supporting	Fecal Coliform		9/30/2002	
Secondary Contact Recreation	Not Supporting	Fecal Coliform		9/30/2002	

Final April 1, 2008 Page 15 of 53

	T							. 7	$\overline{}$		•	•
1	M.	arı	ra	α	วท	C	Δt	t	к	า	C 1	ın
1	N.	<i>a</i> i i	11	20	11	1.7	C.			"		

Palmer River	RI000702	2E-01A	Waterbody Size: 0.73 S	Waterbody (Classification: SA
Palmer River from the MA-RI be confluence with the Barrington R	•	restle in Warren, approximately 2500 f	feet north of the		
Use Description	Use Attainment Status	Cause/Impairment	TMDL Schedule	TMDL Approval Date	Comment
Fish and Wildlife habitat	Not Supporting	Nitrogen (Total)	2016		Determine need for TMDL post WWTF
		Oxygen, Dissolved	2016		upgrades. Determine need for TMDL post WWTF upgrades.
ish Consumption	Fully Supporting				
rimary Contact Recreation	Not Supporting	Fecal Coliform		5/15/2002	
econdary Contact Recreation	Not Supporting	Fecal Coliform		5/15/2002	
Shellfish Consumption	Not Supporting	Fecal Coliform		5/15/2002	
Upper Narragansett	Bay RI000702	4E-01	Waterbody Size: 14.9 S	Waterbody (Classification: SA
	, to a line from Warwick Point in	ncluding waters south of a line from A Warwick through Providence Point on tol, Portsmouth, Warren			
				TMDL Approval	
Use Description	Use Attainment Status	Cause/Impairment	TMDL Schedule	<u>Date</u>	Comment
Fish and Wildlife habitat	Not Supporting	Nitrogen (Total)	2016		Determine need for TMDL post WWTF upgrades.
		Oxygen, Dissolved	2016		Determine need for TMDL post WWTF upgrades.
Fish Consumption	Fully Supporting				
Primary Contact Recreation	Fully Supporting				
Secondary Contact Recreation	Fully Supporting				
Shellfish Consumption	Not Supporting	Fecal Coliform	2022		Compliance with Consent Agreement for CSO abatement expected to negate need for TMDL.
Old Mill Creek	RI000702	4E-02	Waterbody Size: 0.03 S	Waterbody (Classification: SA
Old Mill Creek. Warwick					
				TMDI Annroval	
Use Description	Use Attainment Status	Cause/Impairment	TMDL Schedule	TMDL Approval Date	Comment
•	Use Attainment Status Not Assessed	Cause/Impairment	TMDL Schedule		Comment
Fish and Wildlife habitat Fish Consumption		Cause/Impairment	TMDL Schedule		Comment
Fish and Wildlife habitat Fish Consumption	Not Assessed	Cause/Impairment	TMDL Schedule		Comment
Fish and Wildlife habitat Fish Consumption Primary Contact Recreation Secondary Contact Recreation	Not Assessed Not Assessed	Cause/Impairment	TMDL Schedule		Comment

Final April 1, 2008 Page 16 of 53

Sandy Pond (S. of Ai (Little Pond)	rport) RI000702	4L-01	Waterbody Size: 28.3 A	Waterbody Classifi	cation: B
Sandy Pond (Little Pond, south of	of airport). Warwick				
				TMDL Approval	
Use Description Fish and Wildlife habitat	Use Attainment Status	Cause/Impairment	TMDL Schedule	<u>Date</u>	Comment
	Fully Supporting				
Fish Consumption	Not Assessed	E 10 10	2016		
Primary Contact Recreation	Not Supporting	Fecal Coliform	2016		
Secondary Contact Recreation	Not Supporting	Fecal Coliform	2016		
Buckeye Brook & Ti	ribs RI000702	4R-01	Waterbody Size: 3.69 M	Waterbody Classifi	cation: B
Buckeye Brook and tributaries.	Warwick				
				TMDL Approval	
Use Description	Use Attainment Status	Cause/Impairment	TMDL Schedule	Date	Comment
Fish and Wildlife habitat	Not Supporting	Benthic-Macroinvertebrate Bioassessments	2010		
Fish Consumption	Not Assessed	Dioassessments			
Primary Contact Recreation	Not Supporting	Enterococcus	2008		
		Fecal Coliform	2008		
Secondary Contact Recreation	Not Supporting	Enterococcus	2008		
secondary contact recreation	riot supporting	Fecal Coliform	2008		
Parsonage (Knowles) Brook RI000702	4R-02	Waterbody Size: 0.74 M	Waterbody Classifi	cation: B
Parsonage (Knowles) Brook. W	•				
				TMDL Approval	
Use Description	Use Attainment Status	Cause/Impairment	TMDL Schedule	Date	Comment
•		•			
Fish and Wildlife habitat	Not Assessed				
Fish Consumption	Not Assessed				
Primary Contact Recreation	Not Supporting	Enterococcus	2008		
		Fecal Coliform	2008		
Secondary Contact Recreation	Not Supporting	Enterococcus	2008		
		Fecal Coliform	2008		

Final April 1, 2008 Page 17 of 53

Lockwood Brook &	Tribs RI000702	4R-03	Waterbody Size: 2.13 M	Waterbody	Classification: B
ockwood Brook and tributaries.	. Warwick				
Ise Description	Use Attainment Status	Cause/Impairment	TMDL Schedule	TMDL Approval Date	Comment
Fish and Wildlife habitat	Not Assessed				
ish Consumption	Not Assessed				
Primary Contact Recreation	Not Supporting	Enterococcus	2008		
		Fecal Coliform	2008		
Secondary Contact Recreation	Not Supporting	Enterococcus	2008		
		Fecal Coliform	2008		
Warner Brook	RI000702	4R-04	Waterbody Size: 0.94 M	Waterbody	Classification: B
Warner Brook. Warwick					
				TMDL Approval	
Ise Description	Use Attainment Status	Cause/Impairment	TMDL Schedule	Date	Comment
ish and Wildlife habitat	Not Assessed				
ish Consumption	Not Assessed				
Primary Contact Recreation	Not Supporting	Enterococcus	2008		
•	11 0	Fecal Coliform	2008		
Secondary Contact Recreation	Not Supporting	Enterococcus	2008		
,,		Fecal Coliform	2008		
Apponaug Cove	RI000702.	5E-01	Waterbody Size: 0.32 S	Waterbody	Classification: SB
Apponaug Cove waters north and		range marker located at the end of Nej	ptune Lane in		
Chepiwanoxet to the RIDEM ran	ige marker located at Cedar Tree	Point. Warwick		TMDL Approval	
Ise Description	Use Attainment Status	Cause/Impairment	TMDL Schedule	Date	Comment
Fish and Wildlife habitat	Not Supporting	Nitrogen (Total)	2016		Determine need for TMDL post SAM
	11 0	<i>c</i> . ,			Plan implementation and WWTF upgrades.
		Oxygen, Dissolved	2016		Determine need for TMDL post SAM Plan implementation and WWTF upgrades.
ish Consumption	Fully Supporting				
rimary Contact Recreation	Not Supporting	Fecal Coliform		2/16/2006	
Secondary Contact Recreation	Not Supporting	Fecal Coliform		2/16/2006	
hellfish Controlled Relay and	Fully Supporting				

Final April 1, 2008 Page 18 of 53

Depuration

Narragansett Basin						
Brushneck Cove	RI000702	RI0007025E-02		Waterbody Classification: SA		
Brushneck Cove. Warwick				TMDL Approval		
Use Description	Use Attainment Status	Cause/Impairment	TMDL Schedule	<u>Date</u>	Comment	
Fish and Wildlife habitat	Not Supporting	Nitrogen (Total)	2016		Determine need for TMDL post SAM Plan implementation and WWTF upgrades.	
		Oxygen, Dissolved	2016		Determine need for TMDL post SAM Plan implementation and WWTF upgrades.	
Fish Consumption	Fully Supporting					
rimary Contact Recreation	Fully Supporting					
Secondary Contact Recreation	Fully Supporting					
hellfish Consumption	Not Supporting	Fecal Coliform		2/16/2006		
Buttonwoods Cove	RI000702	5E-03	Waterbody Size: 0.08 S	Waterbody	Classification: SA	
Buttonwoods Cove. Warwick						
				TMDL Approval		
Use Description	Use Attainment Status	Cause/Impairment	TMDL Schedule	Date	Comment	
Fish and Wildlife habitat	Not Supporting	Nitrogen (Total)	2016		Determine need for TMDL post SAM Plan implementation and WWTF	
		Oxygen, Dissolved	2016		upgrades. Determine need for TMDL post SAM Plan implementation and WWTF upgrades.	
Fish Consumption	Fully Supporting				16	
Primary Contact Recreation	Fully Supporting					
Secondary Contact Recreation	Fully Supporting					
Shellfish Consumption	Not Supporting	Fecal Coliform		2/16/2006		

Final April 1, 2008 Page 19 of 53

Narragansett Basin

Greenwich Bay

RI0007025E-04A

Waterbody Size: 3.04 S

Waterbody Classification: SA

Greenwich Bay waters north and west of a line from the eastern extremity of Sandy Pt. on Potowomut Neck, East Greenwich, to the flag pole located at the Warwick Country Club on Warwick Neck, east of a line from the northerly point of Long Point to the southerly point of Chepiwanoxet Point, and east of a line from the northern extremity of Chepiwanoxet Point to the extension of Cooper Road located in the Buttonwoods section of Warwick. Warwick, East Greenwich

Use Description	Use Attainment Status	Cause/Impairment	TMDL Schedule	Date	Comment
Fish and Wildlife habitat	Not Supporting	Nitrogen (Total)	2016		Determine need for TMDL post SAM Plan implementation and WWTF upgrades.
		Oxygen, Dissolved	2016		Determine need for TMDL post SAM Plan implementation and WWTF upgrades.
Fish Consumption	Fully Supporting				
Primary Contact Recreation	Fully Supporting				
Secondary Contact Recreation	Fully Supporting				
Shellfish Consumption	Not Supporting	Fecal Coliform		2/16/2006	

Greenwich Bay RI0007025E-04B

Waterbody Size: 0.46 S Waterbody Classification: SA

TMDL Approval

Greenwich Bay waters west of a line from the northern extremity of Chepiwanoxet Point to the extension of Cooper Road located in the Buttonwoods section of Warwick, and east of a line from the RIDEM range marker located at the end of Neptune Lane in Chepiwanoxet to the RIDEM range marker located at Cedar Tree Point. Warwick

				TMDL Approval	
Use Description	Use Attainment Status	Cause/Impairment	TMDL Schedule	Date	Comment
Fish and Wildlife habitat	Not Supporting	Nitrogen (Total)	2016		Determine need for TMDL post SAM Plan implementation and WWTF upgrades.
		Oxygen, Dissolved	2016		Determine need for TMDL post SAM Plan implementation and WWTF upgrades.
Fish Consumption	Fully Supporting				
Primary Contact Recreation	Fully Supporting				
Secondary Contact Recreation	Fully Supporting				
Shellfish Consumption	Not Supporting	Fecal Coliform		2/16/2006	

Final April 1, 2008 Page 20 of 53

Narragansett Basin					
Greenwich Cove	RI000702	5E-05A	Waterbody Size: 0.3 S	Waterbody Classification: SB1	
Greenwich Cove south of Long F	Point. East Greenwich, Warwick				
Use Description	Use Attainment Status	Cause/Impairment	TMDL Schedule	TMDL Approval Date	Comment
Fish and Wildlife habitat	Not Supporting	Nitrogen (Total)	2016		Determine need for TMDL post SAM Plan implementation and WWTF upgrades.
		Oxygen, Dissolved	2016		Determine need for TMDL post SAM Plan implementation and WWTF upgrades.
Fish Consumption	Fully Supporting				
Primary Contact Recreation	Not Supporting	Fecal Coliform		2/16/2006	
Secondary Contact Recreation	Not Supporting	Fecal Coliform		2/16/2006	
Greenwich Cove	RI000702	5E-05B	Waterbody Size: 0.15 S	Waterbody Classification: SB	
Greenwich Cove north of Long P southerly point of Chepiwanoxet		g from the northerly point of Long Poir rwick	nt to the		
				TMDL Approval	
Use Description	Use Attainment Status	Cause/Impairment	TMDL Schedule	Date	Comment
Fish and Wildlife habitat	Not Supporting	Nitrogen (Total)	2016		Determine need for TMDL post SAM Plan implementation and WWTF upgrades.
		Oxygen, Dissolved	2016		Determine need for TMDL post SAM Plan implementation and WWTF upgrades.
Fish Consumption	Fully Supporting				
rimary Contact Recreation	Fully Supporting				
Secondary Contact Recreation	Fully Supporting				
Shellfish Controlled Relay and Depuration	Fully Supporting				

Final April 1, 2008 Page 21 of 53

Narragansett Basin

Warwick Cove RI0007025E-06A Waterbody Size: 0.2 S Waterbody Classification: SB

Warwick Cove north of a line from the easternmost extension of Burr Avenue on Horse Neck to the westernmost extension of Meadow Avenue on the east shore. Warwick

				TMDL Approvai	
Use Description	Use Attainment Status	Cause/Impairment	TMDL Schedule	Date	Comment
Fish and Wildlife habitat	Not Supporting	Nitrogen (Total)	2016		Determine need for TMDL post SAM Plan implementation and WWTF upgrades.
		Oxygen, Dissolved	2016		Determine need for TMDL post SAM Plan implementation and WWTF upgrades.
Fish Consumption	Fully Supporting				
Primary Contact Recreation	Not Supporting	Fecal Coliform		2/16/2006	
Secondary Contact Recreation	Not Supporting	Fecal Coliform		2/16/2006	
Shellfish Controlled Relay and Depuration	Fully Supporting				
	•	·		•	<u> </u>

TMDI. Approval

Warwick Cove RI0007025E-06B Waterbody Size: 0.03 S Waterbody Classification: SA

Warwick Cove south of a line from the easternmost extension of Burr Avenue on Horse Neck to the southernmost point of the Harbor Light marina parking lot on the east shore and north of a line from the southeastern most riprap jetty at the entrance of Warwick Cove, located at the southeastern end of Oakland Beach to the southern (landward) end of Dorr's Dock on Warwick Neck, excluding the waters noted in RI0007025E-06C. Warwick

				TMDL Approval	
Use Description	Use Attainment Status	Cause/Impairment	TMDL Schedule	Date	Comment
Fish and Wildlife habitat	Not Supporting	Nitrogen (Total)	2016	_	Determine need for TMDL post SAM Plan implementation and WWTF upgrades.
		Oxygen, Dissolved	2016		Determine need for TMDL post SAM Plan implementation and WWTF upgrades.
Fish Consumption	Fully Supporting				
Primary Contact Recreation	Fully Supporting				
Secondary Contact Recreation	Fully Supporting				
Shellfish Consumption	Not Supporting	Fecal Coliform		2/16/2006	

Final April 1, 2008 Page 22 of 53

Hardig Brook & Trib	ns RI000702:	5R-01	Waterbody Size: 5.48 M	Waterbody Classific	cation: B
Hardig Brook and tributaries. We	est Warwick, Warwick				
				TMDL Approval	
Use Description	Use Attainment Status	Cause/Impairment	TMDL Schedule	Date	Comment
Fish and Wildlife habitat	Not Supporting	Benthic-Macroinvertebrate Bioassessments	2012		
		Lead	2012		
Fish Consumption	Not Assessed				
Primary Contact Recreation	Not Supporting	Fecal Coliform		2/16/2006	
Secondary Contact Recreation	Not Supporting	Fecal Coliform		2/16/2006	
Maskerchugg River	RI000702	5R-03	Waterbody Size: 4.00 M	Waterbody Classific	cation: B
Maskerchugg River. Warwick, E	ast Greenwich				
				TMDL Approval	
Use Description	Use Attainment Status	Cause/Impairment	TMDL Schedule	Date	Comment
Fish and Wildlife habitat	Not Supporting	Cadmium	2012		
	•	Copper	2012		
		Lead	2012		
Fish Consumption	Not Assessed				
Primary Contact Recreation	Not Supporting	Fecal Coliform		2/16/2006	
Secondary Contact Recreation	Not Supporting	Fecal Coliform		2/16/2006	
Silver Creek	RI000702	6R-01	Waterbody Size: 1.73 M	Waterbody Classific	cation: B
Silver Creek. Bristol					
				TMDL Approval	
Use Description	Use Attainment Status	Cause/Impairment	TMDL Schedule	Date	Comment
Fish and Wildlife habitat	Not Supporting	Benthic-Macroinvertebrate Bioassessments	2012		
Fish Consumption	Not Assessed				
Primary Contact Recreation	Not Assessed				

Final April 1, 2008 Page 23 of 53

Narragansett Basin Waterbody Size: 0.09 S Waterbody Classification: SA{b} Allen's Harbor RI0007027E-01A Allen's Harbor waters north of a line extending from the westernmost indentation of the cove which is immediately north of the easternmost curve of Westcott Road to the northernmost point of land on the south side of the mouth of Allen's Harbor. North Kingstown TMDL Approval Date Use Description **Use Attainment Status** Cause/Impairment TMDL Schedule Comment Fish and Wildlife habitat Not Assessed Fish Consumption **Fully Supporting** Primary Contact Recreation **Fully Supporting** Secondary Contact Recreation **Fully Supporting** Shellfish Consumption 2012 Not Supporting Sediment Bioassays for Estuarine and Marine Water **Bissel Cove** RI0007027E-02A Waterbody Size: 0.11 S Waterbody Classification: SA Bissel Cove waters west of a line from the RIDEM Range marker on the north shore of Bissel Cove in the vicinity of 'The Homestead", to the range marker on the southern shore of Bissel Cove. North Kingstown TMDL Approval Date Use Description **Use Attainment Status** Cause/Impairment TMDL Schedule Comment Fish and Wildlife habitat Not Assessed **Fully Supporting** Fish Consumption Primary Contact Recreation Not Assessed Secondary Contact Recreation Not Assessed 2012 Shellfish Consumption Not Supporting Fecal Coliform Waterbody Size: 6.05 S Waterbody Classification: SA RI0007027E-03J **West Passage** West Passage waters south of a line from the eastern extremity of Sandy Point on Potowomut Neck, East Greenwich, to the flagpole located at the Warwick Country club on Warwick Neck; south of a line from the southernmost extremity of Warwick Point on Warwick Neck, to the northernmost point on Prudence Island (Providence Point); north of a line extending from the shore in the vicinity of High Bank Ave, North Kingstown, running due east through buoy N"6" and terminating at the shoreline of Prudence Island. Warwick, East Greenwich, North Kingstown, Portsmouth. TMDL Approval Date **Comment** Use Description **Use Attainment Status** Cause/Impairment TMDL Schedule Fish and Wildlife habitat Determine need for TMDL post WWTF Not Supporting Oxygen, Dissolved 2016 upgrades.

Final April 1, 2008 Page 24 of 53

Fish Consumption

Primary Contact Recreation

Shellfish Consumption

Secondary Contact Recreation

Fully Supporting

Fully Supporting

Fully Supporting

Fully Supporting

Narragansett Basin					
Wickford Harbor	RI000702	7E-04B	Waterbody Size: 0.34 S	Waterbody Cla	assification: SB
northern extremity of Big Rock P	Point to the southern extremity of	f Mill Creek, west of a line extending f Cornelius Island, and west and south oint 1000 feet north of Calf Neck. North	of a line		
Use Description	Use Attainment Status	Cause/Impairment	TMDL Schedule	TMDL Approval Date	Comment
Fish and Wildlife habitat	Not Supporting	Oxygen, Dissolved	2012	Built	Соттен
Fish Consumption	Fully Supporting	on gen, Disserved	2012		
Primary Contact Recreation	Fully Supporting				
Secondary Contact Recreation	Fully Supporting				
Shellfish Controlled Relay and Depuration	Fully Supporting				
Belleville Ponds RI0007027L-02		Waterbody Size: 130 A	Waterbody Cla	Waterbody Classification: B	
Belleville Ponds. North Kingstov	wn				
· ·				TMDL Approval	
Use Description	Use Attainment Status	Cause/Impairment	TMDL Schedule	Date	Comment
Fish and Wildlife habitat	Not Supporting	Non-Native Aquatic Plants			No TMDL required. Impairment is not a pollutant.
		Phosphorus (Total)	2008		
Fish Consumption	Fully Supporting				
Primary Contact Recreation	Fully Supporting				
Secondary Contact Recreation	Fully Supporting				
Frenchtown Brook &	k Tribs RI000702	8R-01	Waterbody Size: 8.55 M	Waterbody Cla	assification: A
Frenchtown Brook and tributaries	s. West Greenwich, East Greenv	vich			
T D 14	T7 4 *			TMDL Approval Date	
Use Description	Use Attainment Status	Cause/Impairment	TMDL Schedule	Date	<u>Comment</u>
Fish and Wildlife habitat	Not Assessed				
Fish Consumption	Not Assessed				
Primary Contact Recreation	Not Supporting	Fecal Coliform	2016		
Secondary Contact Recreation	Not Supporting	Fecal Coliform	2016		

Final April 1, 2008 Page 25 of 53

Narragansett Basin					
Sandhill Brook & Ti	ribs RI000702	8R-05	Waterbody Size: 5.15 M	Waterbody	Classification: B
Sandhill Brook and tributaries. I	North Kingstown				
Use Description	Use Attainment Status	Cause/Impairment	TMDL Schedule	TMDL Approval Date	Comment
Fish and Wildlife habitat Fish Consumption	Fully Supporting Not Assessed				
Primary Contact Recreation Secondary Contact Recreation	Not Supporting Not Supporting	Fecal Coliform Fecal Coliform	2016 2016		
Pierce Brook	RI000702	8R-07	Waterbody Size: 1.69 M	Waterbody	Classification: B
Pierce Brook. East Greenwich					
Use Description	Use Attainment Status	Cause/Impairment	TMDL Schedule	TMDL Approval Date	Comment
Fish and Wildlife habitat	Not Assessed				
Fish Consumption	Not Assessed				
Primary Contact Recreation	Not Supporting	Fecal Coliform	2016		
Secondary Contact Recreation	Not Supporting	Fecal Coliform	2016		
East Passage	RI000702	9E-01C	Waterbody Size: 0.03 S	Waterbody	Classification: SA
East Passage waters in the vicini	ty of McAlister Point. Middletov	vn			
Use Description	Use Attainment Status	Cause/Impairment	TMDL Schedule	TMDL Approval Date	Comment
Fish and Wildlife habitat	Not Supporting	Sediment Bioassays for Estuarine and Marine Water	2012		Remedial Action Plan in place for McAllister Point landfill.
Fish Consumption	Not Assessed				
Primary Contact Recreation	Not Supporting	Sediment Bioassays for Estuarine and Marine Water	2012		Remedial Action Plan in place for McAllister Point landfill.
Secondary Contact Recreation	Not Supporting	Sediment Bioassays for Estuarine and Marine Water	2012		Remedial Action Plan in place for McAllister Point landfill.
Shellfish Consumption	Not Supporting	Sediment Bioassays for Estuarine and Marine Water	2012		Remedial Action Plan in place for McAllister Point landfill.

Final April 1, 2008 Page 26 of 53

Narragansett Basin					
East Passage	RI000702	9E-01O	Waterbody Size: 1.57 S	Waterbody Classification: SA	
East Passage waters south of a li Point, Bristol; north of a line ext Point, Prudence Island. Portsmo	ending from the southernmost tip	nce Island to the southernmost tip of P of Popasquash Point to the southernm	opasquash oost tip of Gull		
T. D. 177	T. Au		THE CALL	TMDL Approval Date	
Use Description Fish and Wildlife habitat	Use Attainment Status Not Supporting	Cause/Impairment Oxygen, Dissolved	TMDL Schedule 2016	Date	Comment Determine need for TMDL post WWTF
rish and whome habitat	Not Supporting	Oxygen, Dissolved	2016		upgrades.
Fish Consumption	Fully Supporting				10
Primary Contact Recreation	Fully Supporting				
Secondary Contact Recreation	Fully Supporting				
Shellfish Consumption	Fully Supporting				
Potter Cove	RI0007029E-03		Waterbody Size: 0.15 S	Waterbody Classification: SA{b}	
Potter Cove. Prudence Island, Po	ortsmouth				
Use Description	Use Attainment Status	Cause/Impairment	TMDL Schedule	TMDL Approval Date	Comment
ese Description	Ose Mulliment Status	Cause/Impai/ment	TMDE Schedute		Commen
Fish and Wildlife habitat	Not Supporting	Oxygen, Dissolved	2016		Determine need for TMDL post WWTF upgrades.
Fish Consumption	Fully Supporting				
Primary Contact Recreation	Fully Supporting				
Secondary Contact Recreation	Fully Supporting				
Shellfish Consumption	Fully Supporting				
Melville Ponds	RI000702	9L-01	Waterbody Size: 13.6 A	Waterbody	Classification: A
Melville Ponds. Portsmouth					
				TMDL Approval	
Use Description	Use Attainment Status	Cause/Impairment	TMDL Schedule	Date	Comment
Fish and Wildlife habitat	Not Supporting	Phosphorus (Total)	2022		
Fish Consumption	Not Supporting Not Assessed	i nospiiotus (Totai)	2022		
Primary Contact Recreation	Fully Supporting				
Timary Contact Recreation	rany supporting				

Final April 1, 2008 Page 27 of 53

Secondary Contact Recreation

Fully Supporting

Narragansett Basin

Newport Harbor/Coddington RI0007030E-01A **Cove**

Waterbody Size: 0.75 S

Waterbody Classification: SB

TMDI Annroval

Coddington Cove waters north of a line from buoy (FLR) bell 14 to Bishop Rock and southeast of a line from buoy (FLR) bell 14 through Nun buoy 16 at Coddington point and its extension to the end of the Coddington Cove breakwater. Newport, Middletown

				TMDL Approvai	
Use Description	Use Attainment Status	Cause/Impairment	TMDL Schedule	Date	Comment
Fish and Wildlife habitat	Not Supporting	Sediment Bioassays for Estuarine	2016		Hazardous waste site remedial action
		and Marine Water			plan.
Fish Consumption	Fully Supporting				

Fish Consumption Fully Supporting
Primary Contact Recreation Fully Supporting
Secondary Contact Recreation Fully Supporting
Shellfish Controlled Relay and Depuration Fully Supporting

 $\textbf{Newport Harbor/Coddington} \quad RI0007030E\text{-}01D$

Fully Supporting Fully Supporting

Fully Supporting

Waterbody Size: 0.15 S

Waterbody Classification: SB

Cove

Coaster's Harbor waters east of a line from Bishop Rock to the northernmost point of Coaster's Harbor Island and north of the Training Station Road bridge. Newport

				TMDL Approval	
Use Description	Use Attainment Status	Cause/Impairment	TMDL Schedule	Date	Comment
Fish and Wildlife habitat	Not Supporting	Sediment Bioassays for Estuarine and Marine Water	2016		Hazardous waste site remedial action plan.
Fish Consumption	Fully Supporting				

Depuration

Primary Contact Recreation

Secondary Contact Recreation Shellfish Controlled Relay and

Final April 1, 2008 Page 28 of 53

Narragansett Basin

Mt. Hope Bay

RI0007032E-01A

Waterbody Size: 4.28 S

Waterbody Classification: SA

TMDL Approval

THE A

Mt. Hope Bay south and west of the MA/RI border, and east of a line from Touisset Point to the channel marker buoy R "4" and south and east of a line from buoy R "4" to the southernmost landward end of Bristol Point and south of a line from Bristol Point to the Hog Island shoal light, to the southwestern extremity of Arnold Point in Portsmouth where a RIDEM range marker has been established; and west of a line from the end of Gardiner's Neck Road, Swansea to buoy N"2, through buoy C"3" to Common Fence Point, Portsmouth, excluding the waters defined in RI0007032E-01E. Warren, Portsmouth

Use Description	Use Attainment Status	Cause/Impairment	TMDL Schedule	Date	Comment
Fish and Wildlife habitat	Not Supporting	Fishes Bioassessments			NPDES permit for Brayton Point issued.
					Category 4B.
		Nitrogen (Total)	2012		
		Oxygen, Dissolved	2012		
		Temperature, water			NPDES permit for Brayton Point issued. Category 4B.
Fish Consumption	Fully Supporting				
Primary Contact Recreation	Fully Supporting				
Secondary Contact Recreation	Fully Supporting				
Shellfish Consumption	Fully Supporting				

Mt. Hope Bay RI0007032E-01B Waterbody Size: 2.01 S Waterbody Classification: SA

Mt. Hope Bay waters north and west of a line from the southernmost landward end of Bristol Point to buoy R "4" and west of a line from buoy R "4" to the DEM range marker on Touisset Point, and south of the Bristol Narrows. Bristol, Warren

				TMDL Approval	
Use Description	Use Attainment Status	Cause/Impairment	TMDL Schedule	Date	Comment
Fish and Wildlife habitat	Not Supporting	Fishes Bioassessments			NPDES permit for Brayton Point issued. Category 4B.
		Nitrogen (Total)	2012		
		Oxygen, Dissolved	2012		
		Temperature, water			NPDES permit for Brayton Point issued. Category 4B.
Fish Consumption	Fully Supporting				
Primary Contact Recreation	Fully Supporting				
Secondary Contact Recreation	Fully Supporting				
Shellfish Consumption	Not Supporting	Fecal Coliform	2010		

Final April 1, 2008 Page 29 of 53

Narragansett Basin

Mt. Hope Bay

RI0007032E-01C

Waterbody Size: 3.05 S

Waterbody Classification: SB

TMDL Approval

Mt. Hope Bay waters south of a line from Borden's Wharf, Tiverton, to buoy R "4" and west of a line from buoy R "4" to Brayton Point, Somerset, MA., and east of a line from the end of Gardiner's Neck Road in Swansea to buoy N "2", through buoy C "3" to Common Fence Point, Portsmouth, and north of a line from Portsmouth to Tiverton at the railroad bridge at "The Hummocks" on the northeast point of Portsmouth. Portsmouth, Tiverton

			-	TIPPIO IN	
Use Description	Use Attainment Status	Cause/Impairment	TMDL Schedule	Date	Comment
Fish and Wildlife habitat	Not Supporting	Fishes Bioassessments			NPDES permit for Brayton Point issued. Category 4B
		Nitrogen (Total)	2012		
		Oxygen, Dissolved	2012		
		Temperature, water			NPDES permit for Brayton Point issued. Category 4B.
Fish Consumption	Fully Supporting				
Primary Contact Recreation	Not Supporting	Fecal Coliform	2010		
Secondary Contact Recreation	Not Supporting	Fecal Coliform	2010		
Shellfish Controlled Relay and Depuration	Fully Supporting				
Mt. Hope Bay	RI000703	2E-01D	Waterbody Size: 0.48 S	Waterboo	dy Classification: SB1

Mt. Hope Bay waters south and west of the MA-RI border and north of a line from Borden's Wharf, Tiverton to buoy R "4" and east of a line from buoy R "4" to Brayton Point in Somerset, MA. Tiverton.

				TMDL Approval	
Use Description	Use Attainment Status	Cause/Impairment	TMDL Schedule	Date	Comment
Fish and Wildlife habitat	Not Supporting	Fishes Bioassessments		_	NPDES permit for Brayton Point issued. Category 4B.
		Nitrogen (Total)	2012		
		Oxygen, Dissolved	2012		
		Temperature, water			NPDES permit for Brayton Point issued. Category 4B.
Fish Consumption	Fully Supporting				
Primary Contact Recreation	Not Supporting	Fecal Coliform	2010		
Secondary Contact Recreation	Not Supporting	Fecal Coliform	2010		

Final April 1, 2008 Page 30 of 53

	RI0007033	3E-01A	Waterbody Size: 0.7 S	Waterbody Class	ification: SA
excluding the waters described be	street bridge (Route 103) in Warrelow. Bristol, Warren	ren, south to the river mouth at "Bristo	1 Narrows"		
U Di-di	II 444-i	C/I	TMDL Schedule	TMDL Approval Date	C
Use Description Fish and Wildlife habitat	Use Attainment Status Not Assessed	Cause/Impairment	1MDL Schedule	Duit	Comment
Fish Consumption	Fully Supporting				
Primary Contact Recreation	Fully Supporting				
Secondary Contact Recreation	Fully Supporting				
Shellfish Consumption	Not Supporting	Fecal Coliform	2010		
Kickemuit River	RI0007033	3E-01B	Waterbody Size: 0.07 S	Waterbody Class	ification: SA{b}
Use Description	Use Attainment Status	Cause/Impairment	TMDL Schedule	TMDL Approval Date	Comment
Fish and Wildlife habitat	Not Assessed				
Fish Consumption	Fully Supporting				
Primary Contact Recreation	Fully Supporting				
	Fully Supporting				
Secondary Contact Recreation	37 . 0	E 10.10	2010		
•	Not Supporting	Fecal Coliform	2010		
•	RI0007033		Waterbody Size: 0.09 S	Waterbody Class	ification: SA{b}
Kickemuit River Kickemuit River west of a line fro brick stack located at 426 Metacon from the eastern extension of Sher	RI0007033 om the DEM range marker locate m Avenue in Warren (formally k rman Avenue in Bristol to the w	3E-01C and on the western tip of Little Neck in a common as the Carol Cable Building), no estern extension of Chase Avenue Tou	Waterbody Size: 0.09 S Touisset to the orth of a line isset, and south	Waterbody Class	ification: SA{b}
Kickemuit River west of a line fro brick stack located at 426 Metacon from the eastern extension of Sher	RI0007033 om the DEM range marker locate m Avenue in Warren (formally k rman Avenue in Bristol to the w	3E-01C and on the western tip of Little Neck in a	Waterbody Size: 0.09 S Touisset to the orth of a line isset, and south	Waterbody Class TMDL Approval	ification: SA{b}

2010

Final April 1, 2008 Page 31 of 53

Fecal Coliform

Fish Consumption

Primary Contact Recreation

Shellfish Consumption

Secondary Contact Recreation

Fully Supporting

Fully Supporting

Fully Supporting

Not Supporting

Narragansett Basin					
Upper Kickemuit Ri	ver RI000703	4R-01	Waterbody Size: 1.15 M	Waterbody Classif	fication: AA
Upper Kickemuit River from the	Kickemuit (Warren) Reservoir n	orth to the RI-MA border. Warren			
				TMDL Approval	
Use Description	Use Attainment Status	Cause/Impairment	TMDL Schedule	Date	Comment
Fish and Wildlife habitat	Not Supporting	Benthic-Macroinvertebrate Bioassessments	2012		
Fish Consumption	Not Assessed				
Primary Contact Recreation	Not Supporting	Fecal Coliform		9/28/2006	
Public Drinking Water Supply	Not Assessed				
Secondary Contact Recreation	Not Supporting	Fecal Coliform		9/28/2006	
Bailey's Brook & Tribs RI0007035R-01		Waterbody Size: 4.75 M	Waterbody Classif	ication: AA	
Bailey's Brook and tributaries. M	iddletown				
				TMDL Approval	
Use Description	Use Attainment Status	Cause/Impairment	TMDL Schedule	Date	Comment
Fish and Wildlife habitat	Not Supporting	Benthic-Macroinvertebrate Bioassessments	2012		
		Lead	2012		
Fish Consumption	Not Assessed				
Primary Contact Recreation	Not Supporting	Enterococcus	2012		
Public Drinking Water Supply	Not Assessed				
Secondary Contact Recreation	Not Supporting	Enterococcus	2012		
Maidford River	RI000703	5R-02A	Waterbody Size: 3.21 M	Waterbody Classif	fication: AA
Maidford River from the headwa	ters to the confluence with Parad	ise Brook. Middletown			
				TMDL Approval	
Use Description	Use Attainment Status	Cause/Impairment	TMDL Schedule	Date	Comment
Fish and Wildlife habitat	Not Supporting	Benthic-Macroinvertebrate Bioassessments	2012		
		Lead	2012		
Fish Consumption	Not Assessed				
Primary Contact Recreation	Not Supporting	Fecal Coliform	2012		
Public Drinking Water Supply	Not Assessed				
Secondary Contact Recreation	Not Supporting	Fecal Coliform	2012		

Final April 1, 2008 Page 32 of 53

Maidford River	RI000703	5R-02B	Waterbody Size: 1.09 M	Waterbody Classif	ication: AA
Maidford River from the conflue	ence with Paradise Brook to the e	nd of the river at Third Beach, Middlet	town.		
		, , , , , , , , , , , , , , , , , , , ,		TMDL Approval	
Use Description	Use Attainment Status	Cause/Impairment	TMDL Schedule	Date	Comment
Fish and Wildlife habitat	Not Supporting	Benthic-Macroinvertebrate Bioassessments	2012		
Fish Consumption	Not Assessed				
Primary Contact Recreation	Not Supporting	Fecal Coliform	2012		
Public Drinking Water Supply	Not Assessed				
Secondary Contact Recreation	Not Supporting	Fecal Coliform	2012		
Paradise Brook	RI000703	5R-03	Waterbody Size: 2.52 M	Waterbody Classif	ication: AA
Paradise Brook. Middletown					
				TMDL Approval	
Use Description	Use Attainment Status	Cause/Impairment	TMDL Schedule	Date	Comment
Fish and Wildlife habitat	Not Assessed				
Fish Consumption	Not Assessed				
Primary Contact Recreation	Not Supporting	Fecal Coliform	2012		
Public Drinking Water Supply	Not Assessed				
Secondary Contact Recreation	Not Supporting	Fecal Coliform	2012		
Lawton Brook	RI000703	5R-04	Waterbody Size: 0.38 M	Waterbody Classif	ication: A
Lawton Brook. Portsmouth					
				TMDL Approval	
Use Description	Use Attainment Status	Cause/Impairment	TMDL Schedule	<u>Date</u>	Comment
Fish and Wildlife habitat	Not Supporting	Benthic-Macroinvertebrate Bioassessments	2012		
Fish Consumption	Not Assessed				
Primary Contact Recreation	Not Assessed				
Secondary Contact Recreation	Not Assessed				

Final April 1, 2008 Page 33 of 53

Narragansett Basin					
Jamestown Brook	RI000703	6R-01	Waterbody Size: 1.43 M	Waterbody Classis	fication: AA
Jamestown Brook. Jamestown					
Use Description	Use Attainment Status	Cause/Impairment	TMDL Schedule	TMDL Approval Date	Comment
Fish and Wildlife habitat	Not Supporting	Benthic-Macroinvertebrate Bioassessments	2012		
		Copper	2012		
		Iron	2012		
		Lead	2012		
Fish Consumption	Not Assessed				
Primary Contact Recreation	Not Supporting	Fecal Coliform	2012		
Public Drinking Water Supply	Not Assessed				
Secondary Contact Recreation	Not Supporting	Fecal Coliform	2012		

Final April 1, 2008 Page 34 of 53

Tidal Pawcatuck River	DIOOOOO				
	· K10008038	BE-01A	Waterbody Size: 0.32 S	Waterbody Classif	ication: SB1
Tidal Pawcatuck River from Route 1	highway bridge to Pawcatuc	k Rock. Westerly			
Use Description	Use Attainment Status	Cause/Impairment	TMDL Schedule	TMDL Approval Date	Comment
Fish and Wildlife habitat Fish Consumption	Not Supporting Fully Supporting	Oxygen, Dissolved	2010		
Primary Contact Recreation Secondary Contact Recreation	Not Supporting Not Supporting	Fecal Coliform Fecal Coliform	2010 2010		
Tidal Pawcatuck River	RI0008038	BE-01B	Waterbody Size: 0.69 S	Waterbody Classif	ication: SB
Tidal Pawcatuck River from Pawcat	uck Rock to a line from Rhod	es Point, RI to Pawcatuck Point, CT.	Westerly		
Use Description	Use Attainment Status	Cause/Impairment	TMDL Schedule	TMDL Approval Date	Comment
Fish and Wildlife habitat	Fully Supporting				
Fish Consumption	Fully Supporting				
Primary Contact Recreation	Not Supporting	Fecal Coliform	2010		
Secondary Contact Recreation	Not Supporting	Fecal Coliform	2010		
Shellfish Controlled Relay and Depuration	Not Supporting	Fecal Coliform	2010		
Little Narragansett Ba	y RI0008038	BE-02A	Waterbody Size: 0.79 S	Waterbody Classif	ication: SA
		Point in Connecticut to Rhodes Point in	n Rhode		
Island, excluding the area described	below. Westerly			TMDL Approval	
Use Description	Use Attainment Status	Cause/Impairment	TMDL Schedule	Date	Comment
Fish and Wildlife habitat	Not Assessed	Сиизе/Ітринтені	IMDL Schedule		Commen
Fish Consumption	Fully Supporting				
Primary Contact Recreation	Fully Supporting				
Secondary Contact Recreation	Fully Supporting				
Secondary Contact Recreation	Not Supporting	Fecal Coliform	2010		

Final April 1, 2008 Page 35 of 53

Pawcatuck River Ba	asin				
Little Narragansett l	Bay RI000803	8E-02B	Waterbody Size: 0.31 S	Waterbody	Classification: SA{b}
		a line from the northernmost extension h side of the mouth of Fosters Cove.			
Use Description	Use Attainment Status	Cause/Impairment	TMDL Schedule	TMDL Approval Date	Comment
Fish and Wildlife habitat	Not Assessed				
Fish Consumption	Fully Supporting				
Primary Contact Recreation	Fully Supporting				
Secondary Contact Recreation	Fully Supporting	F1 C-1:f	2010		
Shellfish Consumption	Not Supporting	Fecal Coliform	2010		
Chapman Pond	RI000803	9L-01	Waterbody Size: 173 A	Waterbody	Classification: B
Chapman Pond. Westerly					
•				TMDL Approval	
Use Description	Use Attainment Status	Cause/Impairment	TMDL Schedule	Date	Comment
Fish and Wildlife habitat	Not Supporting	Eurasian Water Milfoil,			No TMDL required. Impairment is not a
		Myriophyllum spicatum			pollutant.
		Lead	2016		
		Non-Native Aquatic Plants			No TMDL required. Impairment is not a pollutant.
Fish Consumption	Fully Supporting				pontant.
Primary Contact Recreation	Fully Supporting				
Secondary Contact Recreation	Fully Supporting				
Hundred Acre Pond	RI000803	9L-13	Waterbody Size: 84.2 A	Waterbody	Classification: B
Hundred Acre Pond. South King	rstown				
	9**** ··			TMDL Approval	
Use Description	Use Attainment Status	Cause/Impairment	TMDL Schedule	Date	Comment
Fish and Wildlife habitat	Not Supporting	Oxygen, Dissolved	2016		
Fish Consumption	Not Supporting	Mercury in Fish Tissue		12/20/2007	
Primary Contact Recreation	Fully Supporting	•			
Secondary Contact Recreation	Fully Supporting				

Final April 1, 2008 Page 36 of 53

Pawcatuck River Ba	nsin				
White Brook Pond	RI000803	9L-26	Waterbody Size: 6.4 A	Waterbody Classif	ication: B
White Brook Pond. Richmond Use Description	Use Attainment Status	Cause/Impairment	TMDL Schedule	TMDL Approval Date	Comment
Fish and Wildlife habitat Fish Consumption Primary Contact Recreation Secondary Contact Recreation	Not Supporting Not Assessed Fully Supporting Fully Supporting	Phosphorus (Total)	2016		
Ashaway River & Tr	ribs RI000803	9R-02A	Waterbody Size: 1.77 M	Waterbody Classif	ication: A
Ashaway River headwaters inclu-	ding tributaries, south to the Ash Use Attainment Status	away Road highway bridge. Hopkinto Cause/Impairment	nTMDL Schedule	TMDL Approval Date	Comment
Fish and Wildlife habitat	Not Supporting	Cadmium Copper Lead	2016 2016 2016		
Fish Consumption Primary Contact Recreation Secondary Contact Recreation	Not Assessed Fully Supporting Fully Supporting	2000	2010		
Chickasheen Brook	RI000803	9R-05A	Waterbody Size: 1.59 M	Waterbody Classif	ication: A
Chickasheen Brook headwaters to	o Yawgoo Pond. Exeter				
Use Description	Use Attainment Status	Cause/Impairment	TMDL Schedule	TMDL Approval Date	Comment
Fish and Wildlife habitat	Not Supporting	Aquatic Plants - Native Phosphorus (Total)		6/26/2004 6/26/2004	
Fish Consumption	Not Assessed				
Primary Contact Recreation	Not Supporting	Enterococcus	2016		
Secondary Contact Recreation	Not Supporting	Enterococcus	2016		

Final April 1, 2008 Page 37 of 53

Chipuxet River & T	ribs RI0008039	9R-06B	Waterbody Size: 8.16 M	Waterbody Classif	ication: B
Chipuxet River and tributaries fr Kingstown	rom outlet of Yawgoo Mill Pond t	to the entrance of Hundred Acre Pond. E	xeter, South		
Use Description	Use Attainment Status	Cause/Impairment	TMDL Schedule	TMDL Approval Date	Comment
Fish and Wildlife habitat	Not Supporting	Benthic-Macroinvertebrate Bioassessments	2016		Comment
		Cadmium	2016		
		Copper	2016		
		Lead	2016		
Fish Consumption	Not Assessed				
Primary Contact Recreation	Fully Supporting				
Secondary Contact Recreation	Fully Supporting				
Meadow Brook & T. Meadow Brook and tributaries fr		ence with the Pawcatuck River. Richmon	Waterbody Size: 9.96 M	Waterbody Classif TMDL Approval	
			•	•	Comment
Meadow Brook and tributaries for	rom the headwaters to the conflue	ence with the Pawcatuck River. Richmon	d	TMDL Approval	
Meadow Brook and tributaries for the description	rom the headwaters to the conflue Use Attainment Status	ence with the Pawcatuck River. Richmon	d	TMDL Approval	
Meadow Brook and tributaries for the description Fish and Wildlife habitat	Tom the headwaters to the confluence Use Attainment Status Fully Supporting Not Assessed Not Supporting	ence with the Pawcatuck River. Richmon Cause/Impairment Fecal Coliform	TMDL Schedule	TMDL Approval	
Meadow Brook and tributaries for the Meadow Brook and the Meadow Brook and tributaries for the Meadow Brook and the Meadow Brook Broo	To the headwaters to the confluence of the headwaters of the headwaters to the confluence of the headwaters of the headw	ence with the Pawcatuck River. Richmon	TMDL Schedule	TMDL Approval	
Meadow Brook and tributaries for the Meadow Brook and tributaries for the Meadow Brish and Wildlife habitat Fish Consumption Primary Contact Recreation	Tom the headwaters to the confluence Use Attainment Status Fully Supporting Not Assessed Not Supporting Not Supporting	ence with the Pawcatuck River. Richmon Cause/Impairment Fecal Coliform Fecal Coliform	TMDL Schedule	TMDL Approval	Comment
Meadow Brook and tributaries for Use Description Fish and Wildlife habitat Fish Consumption Primary Contact Recreation Secondary Contact Recreation Pawcatuck River &	Tribs RI000803	ence with the Pawcatuck River. Richmon Cause/Impairment Fecal Coliform Fecal Coliform	TMDL Schedule 2016 2016 Waterbody Size: 2.16 M	TMDL Approval Date	Comment
Meadow Brook and tributaries for Use Description Fish and Wildlife habitat Fish Consumption Primary Contact Recreation Secondary Contact Recreation Pawcatuck River & Pawcatuck River and tributaries	Tribs RI000803	Cause/Impairment Fecal Coliform Fecal Coliform Fecal Coliform	TMDL Schedule 2016 2016 Waterbody Size: 2.16 M	TMDL Approval Date	Comment
Meadow Brook and tributaries for Use Description Fish and Wildlife habitat Fish Consumption Primary Contact Recreation Secondary Contact Recreation Pawcatuck River & Pawcatuck River and tributaries	Tribs RI000803	Cause/Impairment Fecal Coliform Fecal Coliform Fecal Coliform	TMDL Schedule 2016 2016 Waterbody Size: 2.16 M	TMDL Approval Date Waterbody Classif	Comment
Meadow Brook and tributaries for Use Description Fish and Wildlife habitat Fish Consumption Primary Contact Recreation Secondary Contact Recreation Pawcatuck River & Pawcatuck River and tributaries Richmond, Charlestown	Tribs RI0008039 Trom the headwaters to the confluence Use Attainment Status Fully Supporting Not Assessed Not Supporting Not Supporting Tribs RI0008039 from the dam at Kenyon to the beautiful to the status of the sta	Cause/Impairment Fecal Coliform Fecal Coliform 9R-18B eginning of the Carolina Mill Pond in Carolina	2016 2016 Waterbody Size: 2.16 M	TMDL Approval Date Waterbody Classif	Comment ication: B1
Meadow Brook and tributaries for Use Description Fish and Wildlife habitat Fish Consumption Primary Contact Recreation Secondary Contact Recreation Pawcatuck River & Pawcatuck River and tributaries Richmond, Charlestown Use Description	Tribs RI0008039 Tom the headwaters to the confluence of the confl	Cause/Impairment Pecal Coliform Fecal Coliform Pecal Coliform Fecal Coliform Grant Cause/Impairment	2016 2016 Waterbody Size: 2.16 M	TMDL Approval Date Waterbody Classif	Comment ication: B1
Meadow Brook and tributaries for Use Description Fish and Wildlife habitat Fish Consumption Primary Contact Recreation Secondary Contact Recreation Pawcatuck River & Pawcatuck River and tributaries Richmond, Charlestown Use Description Fish and Wildlife habitat	Tribs RI0008039 Tribs RI0008039 Form the dam at Kenyon to the better the confluence of the confluenc	Cause/Impairment Pecal Coliform Fecal Coliform Pecal Coliform Fecal Coliform Grant Cause/Impairment	2016 2016 Waterbody Size: 2.16 M	TMDL Approval Date Waterbody Classif	Comment ication: B1

Final April 1, 2008 Page 38 of 53

Pawcatuck River &	Tribs RI000803	9R-18C	Waterbody Size: 14.2 M	Waterbody Classif	ication: B
		Mill Pond to the Bradford Dyeing Ass	•	·	
	ond, Charlestown, Hopkinton, Wo		sociales		
				TMDL Approval	
se Description	Use Attainment Status	Cause/Impairment	TMDL Schedule	Date	Comment
sh and Wildlife habitat	Fully Supporting				
sh Consumption	Not Assessed	-	2015		
imary Contact Recreation	Not Supporting	Enterococcus	2016		
condary Contact Recreation	Not Supporting	Enterococcus	2016		
Pawcatuck River &	Tribs RI000803	9R-18D	Waterbody Size: 5.53 M	Waterbody Classif	ication: B1
awcatuck River and tributaries	from the Bradford Dyeing Assoc	iates WWTF discharge point to the Ro	uite 3 bridge		
rossing. Hopkinton, Westerly	nom the Bladford Dyellig Assoc	inco ii ii 11 discharge point to the Ro	ate 5 offuge		
				TMDL Approval	
se Description	Use Attainment Status	Cause/Impairment	TMDL Schedule	Date	Comment
sh and Wildlife habitat	Not Supporting	Benthic-Macroinvertebrate	2016		
-1. C	NI-4 A d	Bioassessments			
sh Consumption	Not Assessed	Enterococcus	2016		
imary Contact Recreation	Not Supporting	Emerococcus	2016		
conders Contest Postestion	Not Supporting	Entarogogus			
condary Contact Recreation	Not Supporting	Enterococcus	2016		
Comaquag Brook &				Waterbody Classif	ication: A
Tomaquag Brook &	Tribs RI000803		2016	Waterbody Classif	ication: A
•	Tribs RI000803		2016		ication: A
Tomaquag Brook &	Tribs RI000803 . Hopkinton	9R-24	2016 Waterbody Size: 9.35 M	Waterbody Classif TMDL Approval Date	
Tomaquag Brook &	Tribs RI000803		2016	TMDL Approval	ication: A Comment
Tomaquag Brook &	Tribs RI000803 . Hopkinton	9R-24	2016 Waterbody Size: 9.35 M	TMDL Approval	
Tomaquag Brook & Comaquag Brook and tributaries are Description	Tribs RI000803 . Hopkinton <u>Use Attainment Status</u>	9R-24	2016 Waterbody Size: 9.35 M	TMDL Approval	
Tomaquag Brook & Comaquag Brook and tributaries are Description sh and Wildlife habitat sh Consumption imary Contact Recreation	Tribs RI000803 . Hopkinton <u>Use Attainment Status</u> Fully Supporting	9R-24 Cause/Impairment Fecal Coliform	2016 Waterbody Size: 9.35 M TMDL Schedule	TMDL Approval	
Tomaquag Brook & Comaquag Brook and tributaries se Description sh and Wildlife habitat sh Consumption	Tribs RI000803 Hopkinton Use Attainment Status Fully Supporting Not Assessed	9R-24 Cause/Impairment	2016 Waterbody Size: 9.35 M TMDL Schedule	TMDL Approval	
Tomaquag Brook & Comaquag Brook and tributaries are Description sh and Wildlife habitat sh Consumption imary Contact Recreation	Tribs RI000803 Hopkinton Use Attainment Status Fully Supporting Not Assessed Not Supporting	9R-24 Cause/Impairment Fecal Coliform Fecal Coliform	2016 Waterbody Size: 9.35 M TMDL Schedule	TMDL Approval	Comment
Tomaquag Brook & Comaquag Brook and tributaries are Description sh and Wildlife habitat sh Consumption imary Contact Recreation accordary Contact Recreation would Brook	Tribs RI000803 Hopkinton Use Attainment Status Fully Supporting Not Assessed Not Supporting Not Supporting RI000803	9R-24 Cause/Impairment Fecal Coliform Fecal Coliform	2016 Waterbody Size: 9.35 M TMDL Schedule 2016 2016	TMDL Approval Date	Comment
Tomaquag Brook & Comaquag Brook and tributaries are Description sh and Wildlife habitat sh Consumption imary Contact Recreation accordary Contact Recreation	Tribs RI000803 Hopkinton Use Attainment Status Fully Supporting Not Assessed Not Supporting Not Supporting RI000803	9R-24 Cause/Impairment Fecal Coliform Fecal Coliform	2016 Waterbody Size: 9.35 M TMDL Schedule 2016 2016	TMDL Approval Date Waterbody Classif	Comment
Tomaquag Brook & Comaquag Brook and tributaries are Description sh and Wildlife habitat sh Consumption imary Contact Recreation accordary Contact Recreation would Brook	Tribs RI000803 Hopkinton Use Attainment Status Fully Supporting Not Assessed Not Supporting Not Supporting RI000803	9R-24 Cause/Impairment Fecal Coliform Fecal Coliform	2016 Waterbody Size: 9.35 M TMDL Schedule 2016 2016	TMDL Approval Date	Comment
Tomaquag Brook & Comaquag Brook & Comaquag Brook and tributaries are Description Sh and Wildlife habitat sh Consumption imary Contact Recreation condary Contact Recreation Mud Brook Mud Brook Mud Brook. Exeter, South Kings See Description	Tribs RI000803 . Hopkinton <u>Use Attainment Status</u> Fully Supporting Not Assessed Not Supporting Not Supporting RI000803 stown	PR-24 Cause/Impairment Fecal Coliform Fecal Coliform 9R-39	2016 Waterbody Size: 9.35 M TMDL Schedule 2016 2016 Waterbody Size: 0.69 M	TMDL Approval Date Waterbody Classif	Comment ication: B
Tomaquag Brook & Comaquag Brook & Comaquag Brook and tributaries are Description Sh and Wildlife habitat sh Consumption imary Contact Recreation accordary Contact Recreation Mud Brook Mud Brook Mud Brook Exeter, South Kings See Description Sh and Wildlife habitat	Tribs RI000803 . Hopkinton <u>Use Attainment Status</u> Fully Supporting Not Assessed Not Supporting Not Supporting RI000803 stown <u>Use Attainment Status</u> Fully Supporting	PR-24 Cause/Impairment Fecal Coliform Fecal Coliform 9R-39	2016 Waterbody Size: 9.35 M TMDL Schedule 2016 2016 Waterbody Size: 0.69 M	TMDL Approval Date Waterbody Classif	Comment ication: B
Tomaquag Brook & Comaquag Brook & Comaquag Brook and tributaries are Description Sh and Wildlife habitat sh Consumption imary Contact Recreation accordary Contact Recreation will be Brook. Mud Brook Mud Brook See Description Sh and Wildlife habitat sh Consumption	Tribs RI000803 Hopkinton Use Attainment Status Fully Supporting Not Assessed Not Supporting Not Supporting RI000803 stown Use Attainment Status Fully Supporting Not Assessed	PR-24 Cause/Impairment Fecal Coliform Fecal Coliform 9R-39 Cause/Impairment	2016 Waterbody Size: 9.35 M TMDL Schedule 2016 2016 Waterbody Size: 0.69 M TMDL Schedule	TMDL Approval Date Waterbody Classif	Comment ication: B
Tomaquag Brook & Comaquag Brook & Comaquag Brook and tributaries are Description Sh and Wildlife habitat sh Consumption imary Contact Recreation accordary Contact Recreation Mud Brook Mud Brook Mud Brook Exeter, South Kings See Description Sh and Wildlife habitat	Tribs RI000803 . Hopkinton <u>Use Attainment Status</u> Fully Supporting Not Assessed Not Supporting Not Supporting RI000803 stown <u>Use Attainment Status</u> Fully Supporting	PR-24 Cause/Impairment Fecal Coliform Fecal Coliform 9R-39	2016 Waterbody Size: 9.35 M TMDL Schedule 2016 2016 Waterbody Size: 0.69 M	TMDL Approval Date Waterbody Classif	Comment ication: B

Final April 1, 2008 Page 39 of 53

Pawcatuck River Ba	nsin				
Deep Pond (Exeter)	RI000804	0L-12	Waterbody Size: 2.44 A	Waterbody Classifi	ication: A
Deep Pond. Exeter					
Use Description	Use Attainment Status	Cause/Impairment	TMDL Schedule	TMDL Approval Date	Comment
Fish and Wildlife habitat	Not Supporting	Oxygen, Dissolved Phosphorus (Total)	2016 2016		
Fish Consumption	Not Assessed	P ()			
Primary Contact Recreation	Not Assessed				
Secondary Contact Recreation	Not Assessed				
Brushy Brook & Tri	bs RI000804	0R-03B	Waterbody Size: 2.66 M	Waterbody Classifi	ication: B
Brushy Brook and tributaries from		of Locustville Pond Honkinton			
Brushy Brook and tributaries from	in Sawiiin Road to the chiralice	or Educativine Folia. Tropkinton		TMDL Approval	
Use Description	Use Attainment Status	Cause/Impairment	TMDL Schedule	Date	Comment
Fish and Wildlife habitat	Fully Supporting				
Fish Consumption	Not Assessed				
Primary Contact Recreation	Not Supporting	Fecal Coliform	2016		
Secondary Contact Recreation	Not Supporting	Fecal Coliform	2016		
Canonchet Brook &	Tribs RI000804	0R-04A	Waterbody Size: 5.31 M	Waterbody Classifi	ication: B
Canonchet Brook headwaters inc	luding tributaries, excluding all	oonds, to Route 3 in Hopkinton. Hopk	inton		
				TMDL Approval	
Use Description	Use Attainment Status	Cause/Impairment	TMDL Schedule	Date	Comment
Fish and Wildlife habitat	Not Supporting	Copper	2016		
		Iron	2016		
Fish Consumption	Not Assessed				
Primary Contact Recreation	Fully Supporting				
Secondary Contact Recreation	Fully Supporting				

Final April 1, 2008 Page 40 of 53

Canonchet Brook &	Tribs RI000804	0R-04B	Waterbody Size: 4.54 M	Waterbody Classifi	cation: B
Canonchet Brook and tributaries	from Route 3 in Hopkinton to the	e confluence with the Wood River. Ho	pkinton		
	1			TMDL Approval	
Use Description	Use Attainment Status	Cause/Impairment	TMDL Schedule	Date	Comment
Fish and Wildlife habitat	Not Supporting	Benthic-Macroinvertebrate Bioassessments	2016		
		Cadmium	2016		
		Copper	2016		
		Lead	2016		
Fish Consumption	Not Assessed				
Primary Contact Recreation	Not Supporting	Enterococcus	2016		
Secondary Contact Recreation	Not Supporting	Enterococcus	2016		
Coney Brook & Trib	s RI000804	0R-05	Waterbody Size: 3.91 M	Waterbody Classifi	cation: A
Coney Brook and tributaries. We	est Greenwich				
,				TMDL Approval	
Use Description	Use Attainment Status	Cause/Impairment	TMDL Schedule	Date	Comment
Fish and Wildlife habitat	Not Supporting	Compos	2016		
Fish Consumption	Not Assessed	Copper	2010		
Primary Contact Recreation	Fully Supporting				
Secondary Contact Recreation	Fully Supporting Fully Supporting				
Secondary Contact Recreation					
Wood River & Tribs	RI000804	0R-16D	Waterbody Size: 3.89 M	Waterbody Classifi	cation: B
Wood River and tributaries from	the Alton Pond dam to the confl	uence with the Pawcatuck River. Rich	hmond,		
Hopkinton, Charlestown					
				TMDL Approval	
Use Description	Use Attainment Status	Cause/Impairment	TMDL Schedule	Date	Comment
Fish and Wildlife habitat	Not Supporting	Ambient Bioassays Chronic Aquatic Toxicity	2010		
		Benthic-Macroinvertebrate Bioassessments	2010		
Fish Consumption	Not Assessed				
Fish Consumption Primary Contact Recreation	Not Assessed Fully Supporting				

Final April 1, 2008 Page 41 of 53

Pawcatuck River Ba	asin				
Baker Brook	RI0008040R-18		Waterbody Size: 1.36 M	Waterbody Classif	fication: B
Baker Brook. Richmond					
Use Description	Use Attainment Status	Cause/Impairment	TMDL Schedule	TMDL Approval Date	Comment
Fish and Wildlife habitat	Fully Supporting				
Fish Consumption	Not Assessed				
Primary Contact Recreation	Not Supporting	Fecal Coliform	2016		
Secondary Contact Recreation	Not Supporting	Fecal Coliform	2016		
Canob Brook	RI000804	0R-23	Waterbody Size: 0.29 M	Waterbody Classif	fication: B
Canob Brook. Richmond					
				TMDL Approval	
Use Description	Use Attainment Status	Cause/Impairment	TMDL Schedule	Date	Comment
Fish and Wildlife habitat	Not Supporting	Iron	2022		
Fish Consumption	Not Assessed				
Primary Contact Recreation	Not Assessed				
Secondary Contact Recreation	Not Assessed				

Final April 1, 2008 Page 42 of 53

Pawtuxet River Basi	n				
Pawtuxet River Soutl	h Branch RI0006014	4R-04B	Waterbody Size: 4.59 M	Waterbody Classif	ication: B1
Pawtuxet River South Branch from Pawtuxet River. Coventry, West		its confluence with the North Branch	of the		
Use Description Fish and Wildlife habitat	Use Attainment Status Not Supporting	Cause/Impairment Lead	TMDL Schedule 2012	TMDL Approval Date	Comment
Fish Consumption Primary Contact Recreation Secondary Contact Recreation	Not Assessed Not Assessed Not Assessed				
Moswansicut Stream	RI0006013	5R-16	Waterbody Size: 0.09 M	Waterbody Classif	ication: AA
Moswansicut Stream. Scituate Use Description	Use Attainment Status	Cause/Impairment	TMDL Schedule	TMDL Approval Date	Comment
Fish and Wildlife habitat Fish Consumption Primary Contact Recreation Public Drinking Water Supply	Fully Supporting Not Assessed Not Supporting Not Assessed	Fecal Coliform	2012		
Secondary Contact Recreation	Not Supporting	Fecal Coliform	Waterbody Size: 0.49 M	Waterbody Classif	ication: A
Pawtuxet River North Pawtuxet River North Branch from			Waterbody Size. 0.47 M	Waterbody Classif.	editon. 11
Use Description	Use Attainment Status	Cause/Impairment	TMDL Schedule	TMDL Approval Date	Comment
Fish and Wildlife habitat Fish Consumption Primary Contact Recreation Secondary Contact Recreation	Not Assessed Not Supporting Not Assessed Not Assessed	Mercury in Fish Tissue	2012		
Pawtuxet River Nortl	h Branch RI0006016	6R-06B	Waterbody Size: 3.73 M	Waterbody Classif	ication: B
Pawtuxet River North Branch from Scituate, Cranston, Coventry	m 0.5 mile downstream of the Ga	niner Memorial Dam to the Arkwright	Dam.		
Use Description Fish and Wildlife habitat Fish Consumption Primary Contact Recreation Secondary Contact Recreation	Use Attainment Status Not Supporting Not Supporting Not Assessed Not Assessed	Cause/Impairment Lead Mercury in Fish Tissue	TMDL Schedule 2012 2012	TMDL Approval Date	Comment

Final April 1, 2008 Page 43 of 53

Three Ponds	RI0006017	7L-02	Waterbody Size: 21.4 A	Waterbody	Classification: B
Three Ponds. Warwick Use Description	Use Attainment Status	Cause/Impairment	TMDL Schedule	TMDL Approval Date	Comment
Ose Description	Ose Audinmeni Status	Сиизе/Ітрин тені	TMDL Schedute	2000	Соттеп
Fish and Wildlife habitat	Not Supporting	Copper	2012		
		Lead	2012		
		Non-Native Aquatic Plants			No TMDL required. Impairment is not a pollutant.
		Oxygen, Dissolved	2012		ponumic.
		Phosphorus (Total)	2012		
Fish Consumption	Not Assessed	-			
Primary Contact Recreation	Fully Supporting				
Secondary Contact Recreation	Fully Supporting				
Roger Williams Parl	k Ponds RI000601	7L-05	Waterbody Size: 114 A	Waterbody	Classification: B
Roger Williams Park Ponds. Pr	ovidence				
				TMDL Approval	
Use Description	Use Attainment Status	Cause/Impairment	TMDL Schedule	Date	Comment
Fish and Wildlife habitat	Not Supporting	Excess Algal Growth		9/27/2007	
		Non-Native Aquatic Plants			No TMDL required. Impairment is not a
		-			pollutant.
		Oxygen, Dissolved		9/27/2007	
		Phosphorus (Total)		9/27/2007	
Fish Consumption	Not Assessed	F 16.1%	2012		
Primary Contact Recreation	Not Supporting	Fecal Coliform Fecal Coliform	2012 2012		
Secondary Contact Recreation	Not Supporting	recai Comorni	2012		
Mashapaug Pond	RI0006017	7L-06	Waterbody Size: 76.7 A	Waterbody	Classification: B
Mashapaug Pond. Providence					
				TMDL Approval	
Use Description	Use Attainment Status	Cause/Impairment	TMDL Schedule	Date	Comment
Fish and Wildlife habitat	Not Supporting	Excess Algal Growth		9/27/2007	
		Oxygen, Dissolved		9/27/2007	
		Phosphorus (Total)		9/27/2007	
Fish Consumption	Not Supporting	PCB in Fish Tissue	2016		
Primary Contact Recreation	Not Supporting	Fecal Coliform	2016		
Secondary Contact Recreation	Not Supporting	Fecal Coliform	2016		

Final April 1, 2008 Page 44 of 53

Fenner Pond	nner Pond RI0006017L-08		Waterbody Size: 19.5 A	Waterbody C	lassification: B
Fenner Pond. Cranston				TMDL Approval	
Use Description	Use Attainment Status	Cause/Impairment	TMDL Schedule	Date	Comment
Fish and Wildlife habitat Fish Consumption Primary Contact Recreation Secondary Contact Recreation	Not Supporting Not Assessed Fully Supporting Fully Supporting	Phosphorus (Total)	2012		
Pawtuxet River Mai	n Stem RI000601	7R-03	Waterbody Size: 11.0 M	Waterbody C	lassification: B1
Pawtuxet River from the conflue Pawtuxet. West Warwick, Warv		ches at Riverpoint to the Pawtuxet Cov	e Dam at	TMDL Approval	
Use Description	Use Attainment Status	Cause/Impairment	TMDL Schedule	Date	Comment
Fish and Wildlife habitat	Not Supporting	Benthic-Macroinvertebrate Bioassessments	2012		
		Cadmium	2012		
		Non-Native Aquatic Plants			No TMDL required. Impairment is not a pollutant.
		Phosphorus (Total)	2012		
Fish Consumption	Not Supporting	Mercury in Fish Tissue	2012		
Primary Contact Recreation	Not Supporting	Fecal Coliform	2012		
Secondary Contact Recreation	Not Supporting	Fecal Coliform	2012		
	aree Pond Brook RI0006017R-04			Waterbody C	I:£:t: D
Three Pond Brook	RI000601	7R-04	Waterbody Size: 2.04 M	waterbody C.	lassification: B
Three Pond Brook Three Pond Brook. Warwick	RI000601	7R-04	Waterbody Size: 2.04 M	•	lassification: B
Three Pond Brook. Warwick			•	TMDL Approval	
	RI000601	7R-04 <u>Cause/Impairment</u>	Waterbody Size: 2.04 M TMDL Schedule	•	Comment
Three Pond Brook. Warwick Use Description			•	TMDL Approval	
Three Pond Brook. Warwick Use Description Fish and Wildlife habitat	Use Attainment Status	Cause/Impairment	TMDL Schedule	TMDL Approval	
Three Pond Brook. Warwick	Use Attainment Status Not Supporting	Cause/Impairment	TMDL Schedule	TMDL Approval	

Final April 1, 2008 Page 45 of 53

Pawtuxet River Bas	in				
Simmons Reservoir	RI0006018L-03		Waterbody Size: 109 A	Waterbody Classif	ication: B
Simmons Reservoir. Johnston Use Description	Use Attainment Status	Cause/Impairment	TMDL Schedule	TMDL Approval Date	Comment
Fish and Wildlife habitat	Not Supporting	Phosphorus (Total) Turbidity	2012 2012		
Fish Consumption Primary Contact Recreation Secondary Contact Recreation	Fully Supporting Not Assessed Not Assessed				
Print Works Pond	RI0006018	8L-05	Waterbody Size: 26.3 A	Waterbody Classif	ication: B
Print Works Pond. Cranston Use Description	Use Attainment Status	Cause/Impairment	TMDL Schedule	TMDL Approval Date	Comment
Fish and Wildlife habitat	Not Supporting	Chloride Lead Total Suspended Solids (TSS)	2012 2012 2012		
Fish Consumption	Not Assessed	Total Suspended Solids (133)	2012		
Primary Contact Recreation Secondary Contact Recreation	Not Supporting Not Supporting	Fecal Coliform Fecal Coliform	2012 2012		
Blackamore Pond	RI0006018	8L-06	Waterbody Size: 20.4 A	Waterbody Classif	ication: B
Blackamore Pond. Cranston				TMDL Approval	
Use Description	Use Attainment Status	Cause/Impairment	TMDL Schedule	Date	Comment
Fish and Wildlife habitat Fish Consumption Primary Contact Recreation Secondary Contact Recreation	Not Supporting Not Assessed Fully Supporting Fully Supporting	Phosphorus (Total)	2016		

Final April 1, 2008 Page 46 of 53

Cedar Swamp Brool	k & Tribs RI000601	3R-01	Waterbody Size: 3.47 M	Waterbody Classif	ication: B
Cedar Swamp Brook and tributa	ries. Johnston				
Use Description	Use Attainment Status	Cause/Impairment	TMDL Schedule	TMDL Approval Date	Comment
Fish and Wildlife habitat	Not Supporting	Iron	2012		
	11 0	Oxygen, Dissolved	2012		
Fish Consumption	Not Assessed				
Primary Contact Recreation	Not Supporting	Fecal Coliform	2012		
Secondary Contact Recreation	Not Supporting	Fecal Coliform	2012		
Pocasset River & Tr	ribs RI0006018	BR-03B	Waterbody Size: 4.46 M	Waterbody Classif	ication: B
Pocasset River and tributaries fr	om the outlet of Printworks Pond	to the confluence with the Pawtuxet R	iver Cranston		
t ocusset Kiver and tributaries fiv	on the outlet of Timeworks Fond	to the communice with the rawtaxet R	iver. Cranston	TMDL Approval	
Use Description	Use Attainment Status	Cause/Impairment	TMDL Schedule	Date	Comment
Fish and Wildlife habitat	Not Supporting	Lead	2012		
	Not Assessed				
Fish Consumption Primary Contact Recreation	Not Assessed Not Supporting	Fecal Coliform	2012		
Fish Consumption		Fecal Coliform Fecal Coliform	2012 2012		
Fish Consumption Primary Contact Recreation	Not Supporting Not Supporting	Fecal Coliform		Waterbody Classif	ication: B
Fish Consumption Primary Contact Recreation Secondary Contact Recreation	Not Supporting Not Supporting Tribs RI0006018	Fecal Coliform	2012	Waterbody Classif	ication: B
Fish Consumption Primary Contact Recreation Secondary Contact Recreation Simmons Brook & T	Not Supporting Not Supporting Tribs RI0006018	Fecal Coliform	2012	Waterbody Classif TMDL Approval	ication: B
Fish Consumption Primary Contact Recreation Secondary Contact Recreation Simmons Brook & T	Not Supporting Not Supporting Tribs RI0006018	Fecal Coliform	2012	·	ication: B Comment
Fish Consumption Primary Contact Recreation Secondary Contact Recreation Simmons Brook & T Simmons Brook and tributaries.	Not Supporting Not Supporting Tribs RI0006013 Johnston	Fecal Coliform BR-04	Waterbody Size: 2.79 M	TMDL Approval	
Fish Consumption Primary Contact Recreation Secondary Contact Recreation Simmons Brook & T Simmons Brook and tributaries. Use Description	Not Supporting Not Supporting Pribs RI0006013 Johnston Use Attainment Status	Fecal Coliform BR-04	Waterbody Size: 2.79 M	TMDL Approval	
Fish Consumption Primary Contact Recreation Secondary Contact Recreation Simmons Brook & T Simmons Brook and tributaries. Use Description Fish and Wildlife habitat	Not Supporting Not Supporting Tribs RI0006013 Johnston <u>Use Attainment Status</u> Not Assessed	Fecal Coliform BR-04	Waterbody Size: 2.79 M	TMDL Approval	

Final April 1, 2008 Page 47 of 53

Turner Reservoir	RI0004009L-01A		Waterbody Size: 130 A	Waterbody Classif	ication: B1
Turner Reservoir North of Newr	nan Avenue Dam. East Provider	nce			
				TMDL Approval	
Use Description	Use Attainment Status	Cause/Impairment	TMDL Schedule	<u>Date</u>	Comment
Fish and Wildlife habitat	Not Supporting	Copper	2010		
	•	Lead	2010		
		Oxygen, Dissolved	2010		
		Phosphorus (Total)	2010		
Fish Consumption	Not Assessed	• • •			
Primary Contact Recreation	Not Supporting	Fecal Coliform	2010		
Secondary Contact Recreation	Not Supporting	Fecal Coliform	2010		
Turner Reservoir	RI000400	9L-01B	Waterbody Size: 85.1 A	Waterbody Classif	ication: B
Turner Reservoir South of News	nan Avenue Dam. East Provider	nce			
Tunior Reservoir Bount of Frew	IMITITORIA DAME DASCITO (IGG)			TMDL Approval	
Use Description	Use Attainment Status	Cause/Impairment	TMDL Schedule	Date	Comment
Fish and Wildlife habitat	Not Supporting	Copper	2010		
		Lead	2010		
		Oxygen, Dissolved	2010		
		Phosphorus (Total)	2010		
Fish Consumption	Not Assessed	,			
Primary Contact Recreation	Not Supporting	Fecal Coliform	2010		
Secondary Contact Recreation	Not Supporting	Fecal Coliform	2010		
Slater Park Pond	RI000400	9L-02	Waterbody Size: 21.4 A	Waterbody Classif	ication: B1
Slater Park Pond Pawtucket				TMDL Approval	
Slater Park Pond. Pawtucket					~ .
Slater Park Pond. Pawtucket Use Description	Use Attainment Status	Cause/Impairment	TMDL Schedule	Date	Comment
Use Description				<u>Date</u>	Comment
Use Description Fish and Wildlife habitat	Not Supporting	Cause/Impairment Phosphorus (Total)	TMDL Schedule 2010	Date	Comment
				Date	Comment

Final April 1, 2008 Page 48 of 53

Omega Pond	RI0004009L-03		Waterbody Size: 33.2 A	Waterbody	Classification: B
Omega Pond. East Providence					
				TMDL Approval	
Use Description	Use Attainment Status	Cause/Impairment	TMDL Schedule	Date	Comment
ish and Wildlife habitat	Not Supporting	Copper	2010		
		Lead	2010		
		Phosphorus (Total)	2010		
ish Consumption	Not Assessed				
Primary Contact Recreation	Not Assessed				
Secondary Contact Recreation	Not Assessed				
Ten Mile River & Ti	ribs RI0004009	9R-01A	Waterbody Size: 3.09 M	Waterbody	Classification: B1
Γen Mile River and tributaries fr	om the MA-RI border to the inlet	to Turner Reservoir North, excluding	Slater Park		
Pond. Pawtucket		,			
				TMDL Approval	
Ise Description	Use Attainment Status	Cause/Impairment	TMDL Schedule	Date	Comment
ish and Wildlife habitat	Not Supporting	Cadmium	2010		
		Copper	2010		
		Lead	2010		
		Non-Native Aquatic Plants			No TMDL required. Impairment is not a pollutant.
Fish Consumption	Not Assessed				ponutant.
Primary Contact Recreation	Not Assessed				
Secondary Contact Recreation	Not Assessed				
				Waterbody	Classification: B
Tom Mile Disses & To	.:L ~ DI0004000	ND A1D	Waterbody Size: 3.15 M		
Ten Mile River & T	ribs RI0004009	9R-01B	Waterbody Size: 3.15 M	Waterbody	Classification. B
		PR-01B outh to the Omega Pond inlet. East Pr			Classification. B
Ten Mile River and tributaries d	ownstream of Turner Reservoir So	outh to the Omega Pond inlet. East Pr	ovidence	TMDL Approval	
Ten Mile River and tributaries d					Comment
Ten Mile River and tributaries description	ownstream of Turner Reservoir So	outh to the Omega Pond inlet. East Pr	ovidence	TMDL Approval	
Ten Mile River and tributaries description	ownstream of Turner Reservoir Source Use Attainment Status	outh to the Omega Pond inlet. East Pr Cause/Impairment Benthic-Macroinvertebrate	ovidence TMDL Schedule	TMDL Approval	
Ten Mile River and tributaries description	ownstream of Turner Reservoir Source Use Attainment Status	Cause/Impairment Benthic-Macroinvertebrate Bioassessments	TMDL Schedule 2010	TMDL Approval	
Ten Mile River and tributaries de Use Description Fish and Wildlife habitat	ownstream of Turner Reservoir Source Use Attainment Status	Cause/Impairment Benthic-Macroinvertebrate Bioassessments Copper	TMDL Schedule 2010 2010	TMDL Approval	
Ten Mile River & Tome Ten Mile River and tributaries de Use Description Fish and Wildlife habitat Fish Consumption Primary Contact Recreation	ownstream of Turner Reservoir So <u>Use Attainment Status</u> Not Supporting	Cause/Impairment Benthic-Macroinvertebrate Bioassessments Copper	TMDL Schedule 2010 2010	TMDL Approval	

Final April 1, 2008 Page 49 of 53

Thames River Basin	n				
Lake Washington	RI000504	RI0005047L-04		Waterbody Classification: B	
Lake Washington. Glocester				TMDL Approval	
Ise Description	Use Attainment Status	Cause/Impairment	TMDL Schedule	Date	Comment
rish and Wildlife habitat	Not Supporting	Non-Native Aquatic Plants			No TMDL required. Impairment is not a pollutant.
		Phosphorus (Total)	2016		
Fish Consumption	Not Assessed				
Primary Contact Recreation	Fully Supporting				
Secondary Contact Recreation	Fully Supporting				
Keach Brook & Trib	each Brook & Tribs RI0005047R-02		Waterbody Size: 5.23 M	Waterbody	Classification: B
Keach Brook and tributaries. Bu	urrillville				
Ise Description	Use Attainment Status	Cause/Impairment	TMDL Schedule	TMDL Approval Date	Comment
Fish and Wildlife habitat	Not Supporting	Benthic-Macroinvertebrate Bioassessments	2012		
		Cadmium	2012		
		Lead	2012		
:-1- C	Not Assessed				
isn Consumption					
Fish Consumption Primary Contact Recreation	Fully Supporting				

Final April 1, 2008 Page 50 of 53

Woonasquatucket R	iver Basin				
Lower Sprague Rese	rvoir RI000200	7L-06	Waterbody Size: 25.1 A	Waterbody Classification: B	
Lower Sprague Reservoir. Smith	hfield				
Use Description	Use Attainment Status	Cause/Impairment	TMDL Schedule	TMDL Approval Date	Comment
Fish and Wildlife habitat Fish Consumption Primary Contact Recreation Secondary Contact Recreation	Not Supporting Not Assessed Fully Supporting Fully Supporting	Phosphorus (Total)	2016		
Latham Brook & Tr	ibs RI000200	7R-05	Waterbody Size: 3.97 M	Waterbody	Classification: B
Latham Brook and tributaries. St				TMDL Approval	
Use Description	Use Attainment Status	Cause/Impairment	TMDL Schedule	Date	Comment
Fish and Wildlife habitat	Not Supporting	Ambient Bioassays Chronic Aquatic Toxicity Benthic-Macroinvertebrate	2012 2012		Record of Decision in place for Davis Industrial landfill. Record of Decision in place for Davis
		Bioassessments	2012		Industrial landfill.
Fish Consumption	Not Assessed				
Primary Contact Recreation	Not Assessed				
Secondary Contact Recreation	Not Assessed				
Woonasquatucket Ri Tribs	Woonasquatucket River & RI0002007R-10B Tribs		Waterbody Size: 4.60 M	Waterbody	Classification: B
Woonasquatucket River includin point at Esmond Mill Drive. Sm		le Pond outlet to the Smithfield WWTI	F discharge		
Use Description	Use Attainment Status	Cause/Impairment	TMDL Schedule	TMDL Approval Date	Comment
Fish and Wildlife habitat	Not Supporting	Mercury in Water Column	2016		
Fish Consumption	Not Assessed	-			
Primary Contact Recreation	Not Supporting	Fecal Coliform		7/3/2007	
i illiary Colitact Recreation	1 tot bupporting			11012001	

Final April 1, 2008 Page 51 of 53

Woonasquatucket River Basin

Woonasquatucket River & Tribs

RI0002007R-10C

Waterbody Size: 4.94 M

Waterbody Classification: B1

Woonasquatucket River and tributaries from the Smithfield WWTF discharge point at Esmond Mill Drive to the CSO outfall at Glenbridge Avenue in Providence. Smithfield, North Providence, Providence, Johnston

				TMDL Approval	
Use Description	Use Attainment Status	Cause/Impairment	TMDL Schedule	Date	Comment
Fish and Wildlife habitat	Not Supporting	Dioxin (including 2,3,7,8-TCDD)	2016		
		Mercury	2016		
		Oxygen, Dissolved	2016		
		Polychlorinated biphenyls	2016		
		Zinc		7/3/2007	
Fish Consumption	Not Supporting	Dioxin (including 2,3,7,8-TCDD)	2016		
		Mercury in Fish Tissue	2016		
		PCB in Fish Tissue	2016		
Primary Contact Recreation	Not Supporting	Fecal Coliform		7/3/2007	
Secondary Contact Recreation	Not Supporting	Fecal Coliform		7/3/2007	

Woonasquatucket River

RI0002007R-10D

Waterbody Size: 3.48 M

Waterbody Classification: B1{a}

Woonasquatucket River from the CSO outfall at Glenbridge Avenue to the confluence with the Moshassuck River. Providence

Use Description	Use Attainment Status	Cause/Impairment	TMDL Schedule	TMDL Approval Date	Comment
Fish and Wildlife habitat	Not Supporting	Benthic-Macroinvertebrate Bioassessments	2016		
		Copper		7/3/2007	
		Dioxin (including 2,3,7,8-TCDD)	2016		
		Lead		7/3/2007	
		Mercury	2016		
		Oxygen, Dissolved	2016		
		Polychlorinated biphenyls	2016		
		Zinc		7/3/2007	
Fish Consumption	Not Supporting	Dioxin (including 2,3,7,8-TCDD)	2016		
		Mercury in Fish Tissue	2016		
		PCB in Fish Tissue	2016		
Primary Contact Recreation	Not Supporting	Fecal Coliform	2022		Compliance with Consent Agreement for CSO abatement expected to negate need for TMDL.
Secondary Contact Recreation	Not Supporting	Fecal Coliform	2022		Compliance with Consent Agreement for CSO abatement expected to negate need for TMDL.

Final April 1, 2008 Page 52 of 53

Woonasquatucket R	iver Basin				
Nine Foot Brook & T	Tribs RI000200	7R-11	Waterbody Size: 4.77 M	Waterbody Classif	ication: B
Nine Foot Brook and tributaries.	Smithfield, Glocester				
Use Description	Use Attainment Status	Cause/Impairment	TMDL Schedule	TMDL Approval Date	Comment
Fish and Wildlife habitat	Not Supporting	Benthic-Macroinvertebrate Bioassessments	2016		
Fish Consumption	Not Assessed				
Primary Contact Recreation	Fully Supporting				
Secondary Contact Recreation	Fully Supporting				
Unnamed Tribs to Sl Reservoir	ack RI000200	7R-15	Waterbody Size: 1.21 M	Waterbody Classif	ication: B
Unnamed Tributaries to Slack Re	servoir. Johnston, Smithfield				
Use Description	Use Attainment Status	Cause/Impairment	TMDL Schedule	TMDL Approval Date	Comment
ish and Wildlife habitat	Fully Supporting	Cause/Impairment	1 MDL Schedule		Comment
ish Consumption	Not Assessed				
rimary Contact Recreation	Not Supporting	Enterococcus	2016		
econdary Contact Recreation	Not Supporting	Enterococcus	2016		

Final April 1, 2008 Page 53 of 53

2008 Final Delisting Document

1. Gilbert Stuart Stream (RI0010044R-01)

Pathogens – Gilbert Stuart Stream was listed on the 2004 303(d) list for exceedances of the fecal coliform criteria for Class A waterbodies (20 MPN/100 ml and <10% of the samples can exceed 200 MPN/100 ml). The 2001 Pettaquamscutt (Narrow) River TMDL addressed the bacteria impairments to Gilbert Stuart Stream. The TMDL identified an outhouse located within thirty-five feet of the stream. The use of this outhouse has now been abandoned.

During the 2006 triennial review of the Water Quality Regulations, drinking water supplies were reclassified as Class AA and the fecal coliform criteria of 20 MPN/100 ml was established as a drinking water use bacteria criteria to be applied at the terminal reservoir of drinking water supplies. The swimming use bacteria criteria are applied at all waters. Fecal coliform data may still be used to evaluate the swimming use as the state transitions to the new swimming use bacteria indicator, Enterococcus.

Since Gilbert Stuart Stream is a Class A waterbody, it is evaluated for the swimming use bacteria criteria. Recent fecal coliform data collected by the URI Watershed Watch volunteers shows that the stream now meets the swimming use fecal coliform standard (geometric mean - 200 MPN/100 ml and <10% of the samples collected can exceed 400 MPN/100 ml).

DATE	Fecal Coliform
	Concentration (MPN/100 ml)
May-03	35
Jun-03	28
Jul-03	46
Aug-03	24
Sep-03	150
May-04	55
Jun-04	54
Jul-04	18
Aug-04	38
Sep-04	182
May-05	16
Jul-05	32
Aug-05	14
Sep-05	60
May-06	46
Jun-06	83
Jul-06	22
Aug-06	30
Sep-06	54
Geometric Mean	40.5 MPN/100 ml
	<0% of the samples > 400
n = 19	MPN/100 ml

2. Robin Hollow Pond (RI0001006L-04)

Total Coliform - Robin Hollow Pond was originally listed for total coliform bacteria in 1998 using available total coliform bacteria data. Since this parameter is no longer a routinely useful or applied bacteria criteria and is not associated with any designated uses, RIDEM removed the total coliform criteria during the 2006 triennial review of the Water Quality Regulations. RIDEM no longer collects total coliform data. The Pawtucket Water Supply Board (PWSB) however collects E. coli data for Robin Hollow Pond. Data from the PWSB is available for 2000 through 2002. Although the state adopted Enterococcus, as opposed to E. coli, for the swimming use bacteria indicator, applying EPA's criteria for E. coli to evaluate the data is consistent with CWA protocol. Evaluation of the data (annual geometric means) from the past 3 most recent years show that Robin Hollow Pond is still meeting the bacteria (E. coli) criteria for swimming use (geometric mean = 126 EC/100 ml). The preponderance of data indicates the meeting the criteria overall – noting that the highest concentrations were not observed during the swimming season.

PWSB E, coli data for Robin Hollow Pond

F WSB E. Coll data for Robin Hollow Folid				
Date	E. coli concentration			
Bute	(EC/100 ml)			
11/6/2002	0			
9/10/2002	22			
7/9/2002	0			
5/7/2002	0			
3/5/2002	500			
1/8/2002	110			
9/11/2001	50			
7/10/2001	4			
5/8/2001	17			
1/9/2001	23			
11/13/2000	750			
9/12/2000	20			
7/11/2000	7.2			
5/16/2000	64			
1/11/2000	75			
Geometric Mean (2000)	55.3			
Geometric Mean (2001)	16.7			
Geometric Mean (2002)	10.3			

3. Great Salt Pond (Payne's Dock) (RI0010046E-01D)

• Fecal Coliform - Great Salt Pond in the vicinity of Payne's dock was first listed for fecal coliform in 2006. While the area was meeting the shellfish consumption status for Seasonally Approved areas, the area was not meeting SA fecal coliform criteria at all times. Specifically, the area met the geometric mean fecal coliform criteria of 14 MPN/100 ml however, did not meet the variability portion of the criteria (<10% of the samples collected can be > 49 MPN/100 ml) when evaluating the 15 most recent sampling points (ie., collected even during the summer when the area is closed to shellfishing). Review of the most recent 15 data points collected by RIDEM's Shellfish Monitoring Program, shows that the area is meeting both the geometric mean and variability portion of the SA criteria.

Date	Fecal Coliform concentration (MPN/100 ml)				
9/8/06	23				
10/2/06	43				
11/10/06	2				
12/8/06	2				
1/26/07	4				
3/9/07	2				
3/28/07	2				
5/1/07	2				
5/24/07	2				
6/22/07	15				
7/17/07	43				
8/15/07	23				
9/14/07	4				
10/16/07	0/16/07 2				
11/20/07					
Geometric Mean	5.23				
n = 15	0% of the samples >49 MPN/100 ml				

4. Pawtuxet River Main Stem (RI0006017R-03)

Dissolved Oxygen - The dissolved oxygen impairment on the Pawtuxet River Main Stem has been listed on the state's 303(d) list since 1994. Based upon intensive chemical monitoring in late 1980s and application of a DO and metals water quality model to the Pawtuxet River, a waste load allocation was completed which concluded that (seasonal) advanced treatment at the three municipal WWTF (Warwick, West Warwick and Cranston) would be required to enable the Pawtuxet River to attain the DO std of 5.0 mg/l (at 7Q10 low flow). The validated QUAL II model used to establish TSS, BOD and ammonia limits necessary to restore water quality in the River, assumed the following conservative conditions: 7Q10 flow of the receiving water, discharge facilities design flow, and pollutant loading from tributaries and nonpoint sources. Although a RIPDES permit was not re-issued for the Clariant Corporation WWTF, its wastewater flow and pollution contributions were also included in the modeling analysis. Though the model and water quality data supporting model development are dated, there is no new information to suggest that the model is not accurate, or that there are significant new sources of pollutants that would impact DO, and thus the WLA is still considered valid. (Source: Pawtuxet River Waste Load Allocation Strategy for the Development of RIPES Permit Limits, prepared by RIDEM, Division of Water Resources, May 1988)

In May 1989 DEM re-issued RIPDES permits (West Warwick WWTF's RIPDES Permit No. RI0100153; Warwick RIPDES Permit No. RI0100234; Cranston RIPDES Permit No. RI0100013) which required that the communities construct advanced treatment facilities to reduce the discharge of organic materials and ammonia (limit of 2 mg/l), and evaluate alternatives to reduce the discharge of metals. In order to establish interim limitations and provide schedules for evaluating alternatives for attaining compliance, DEM entered Consent Decrees with each community in November 1990 that established schedules for the design and construction of the advanced treatment alternatives, along with a wide variety of investigations including evaluation of non-point source impacts. The RIPDES permits were re-issued on June 1, 2000 and all three of their Consent Decrees were modified on December 8, 2000. The most significant change was the addition of seasonal limits for total phosphorus of 1 mg/l and total nitrogen of 8 mg/l. The Consent Agreements established deadlines for completion of the facilities upgrades to comply with the BOD, TSS, Ammonia, Total Nitrogen and Total Phosphorus limits.

Construction of advanced treatment upgrades has now been completed at all three municipal wastewater treatment facilities [Warwick WWTF (November 2004), W. Warwick WWTF (July 2005), and Cranston WWTF (January 2006)] and all three facilities are in-compliance with relevant permit limits as shown in the following table.

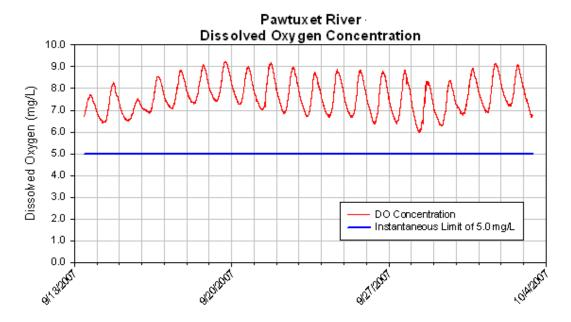
RIDEM deployment of a continuous read YSI probe at the model predicted "sag point" in the river in late summer 2007 (September 13- October 3, 2007) during low flow conditions (i.e. near 7Q10 flow) documented that the Pawtuxet River is achieving compliance with dissolved oxygen criteria¹, as depicted in the graphs below (the "raw" data are available upon request). Given that the river has demonstrated compliance at this location (worst case location) during low flow conditions, based upon the modeling results, it is expected that all locations are in compliance.

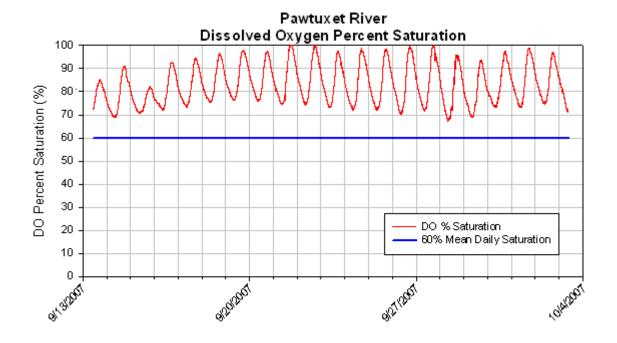
¹ Warm Water Fish Habitat - Dissolved oxygen content of not less than 60% saturation, based on a daily average, and an instantaneous minimum dissolved oxygen concentration of at least 5.0 mg/l, except as naturally occurs. The 7 day mean water column dissolved oxygen concentration shall not be less than 6 mg/l.

Discharge Monitoring Results for Cranston, Warwick, and West Warwick WWTFs for 2006 and 2007

	TS	TSS (Limit 20 mg/l)			Ammonia (Limit 2 mg/l)			Phos (Limit 1.0 mg/l)		
	Cranston	West Warwick	Warwick	Cranston	West Warwick	Warwick	Cranston	West Warwick	Warwick	
7/31/2006	6	6.3	4.4	0.4	0.1	0.4	0.4	0.6	0.4	
8/31/2006	7	4	5.4	0.7	0.5	0.6	0.6	0.53	0.6	
9/30/2006	6	5.4	5.5	1	0.7	0.7	0.9	0.5	0.7	
10/31/2006	6	4	6.1	0.5	0.2	0.6	0.7	0.56	0.5	
7/31/2007	7	3.4	3.6	1.4	0.5	0.7	0.8	0.91	0.6	
8/31/2007	7	7.6	4.7	0.6	0.4	0.3	0.7	1.1	0.8	
9/30/2007	4	7.2	4.5	0.7	0.2	0.5	0.7	0.5	0.6	
10/31/2007	7	7.7	3.9	0.5	0.6	0.9	0.8	0.3	0.8	

	СВ	CBOD (Limit 10 mg/l)					
	Cranston	West Warwick	Warwick				
7/31/2006	3	3	3				
8/31/2006	3	3	4				
9/30/2006	3	3	2.9				
10/31/2006	2	5	3.7				
7/31/2007	3	3	3.4				
8/31/2007	3	3	3.7				
9/30/2007	2	2.9	4.3				
10/31/2007	3	3.2	3.2				





5. Blackstone River (RI0001003R-01A)

• <u>Dissolved Lead (Pb)</u> – This segment of the Blackstone River was listed on RI's 2006 303(d) list for exceedances of dissolved Lead (Pb) criteria. As part of the Blackstone TMDL (BTMDL) field investigations (The Louis Berger Group, February 2008), both dry and wet weather survey samples were collected in 2005 and 2006 at multiple locations along the river. The dry weather data, presented below, indicate that there is one date with exceedances of the chronic water quality criteria and no exceedances for acute water quality criteria for dissolved Pb within this segment of the river. There were no exceedances of either acute or chronic criteria during wet weather (see details below). As described below, the one dry weather exceedance is considered an anomaly and is not expected to occur again within the three year period, and thus is in compliance with the criterion that allows one exceedance in three years.

Survey Sample	RI/MA Border	Singleton Street.	Below Thundermist Dam	Hamlet Avenue	Manville Dam	RT 116 Bridge	Lonsdale Avenue	Average Hardness	Chronic Criteria
Date			Dissolved I	Lead (Pb)	in μg/l			(mg/l)	$(\mu g/l)$
4/20/2005	0.41				0.32	0.29	0.35	47	1.20
5/11/2005	0.40				0.35	0.32	0.36	41	1.04
5/23/2005	0.46				0.42	0.39	0.36	48	1.25
7/21/2005	0.24	0.29	0.47	0.27	0.24	0.18	0.20	53	1.43
8/03/2005	0.18				< 0.10	< 0.10	< 0.10	70	2.01
8/11/2005	0.28	0.11	0.10	< 0.10	< 0.10	< 0.10	< 0.10	61	1.68
8/25/2005	0.32				0.24	0.18	0.17	63	1.77
9/14/2005	0.37	0.27	0.25	0.22	0.38	0.13	0.14	72	2.11
9/26/2005	0.29				0.21	0.24	0.27	69	1.98
10/07/2005	0.78				0.26	0.15	0.13	63	1.78
10/22/2005	1.30				1.30	1.50	1.40	37	0.89
11/29/2005	0.62				0.57	0.72	0.59	37	0.90
12/22/2005	0.52				0.46	0.48	0.48	46	1.18
1/27/2006	0.35				0.40	0.39	0.37	41	1.03
2/17/2006	0.34				0.36	0.36	0.39	44	1.13

Bold indicates exceedance in criteria

Chronic Criteria: Determined for the entire waterbody segment by date, using the average hardness by date. See table. Acute Criteria: Using the lowest average hardness observed during the project (37 mg/l), the most stringent acute criteria calculated is 23 µg/l.

Detection Limit = $0.04 \mu g/l$ (STL; ICP-MS); $0.092 \mu g/l$ (Microinorganics; EPA 1637) Quantitation Level = $0.10 \mu g/l$ (STL; ICP-MS); $0.2 \mu g/l$ (Microinorganics; EPA 1637)

Note: Freshwater aquatic life criteria for certain metals are expressed as a function of hardness because hardness can affect the toxicities of these metals. Increasing hardness has the effect of decreasing the toxicity of metals. RIDEM recently revised the minimum hardness to use in the hardness-dependent equations for freshwater metals criteria from 25 mg/l to the actual ambient hardness. The average hardness of all stations by survey date was used to calculate the dry weather acute and chronic criteria. For wet weather, chronic criteria was calculated using the average hardness for each station for all samples taken during a storm event. Acute criteria was calculated using the average hardness for all stations by run collected during the survey.

The dry weather survey conducted on October 22, 2005 was six days after the Blackstone River experienced one of the highest flows in its recent history. The peak flow at the Woonsocket USGS gage was 16,360 cfs, which places this discharge in the 0.01% probability of meeting or exceeding this discharge again (USGS Report 2006-5213). Based on Intensity-Duration-Frequency curves available for Providence (NOAA, 1977), the storm was a 60-75 year event. The mean value for dissolved Pb without the October 22^{nd} survey is $0.33 \, \mu g/l$. A total of 69 dry weather samples were taken during the course of the Blackstone River Water Quality Field Investigation.

A total of 130 wet weather samples were collected and analyzed for dissolved Pb along the Blackstone River during the course of the BTMDL project. None of the samples exceeded the acute or chronic criteria for dissolved Pb.

■ <u>Dissolved Ammonia Nitrogen (unionized)</u> – This segment of the Blackstone River was listed on RI's 2006 303(d) list for exceedances of dissolved Ammonia Nitrogen (NH₃-N) (unionized) criteria. As part of the Blackstone TMDL field investigations, samples were collected in 2005 and 2006 at multiple locations along the river. The data, presented below, indicate that there are no exceedances of the acute or chronic water quality criteria for unionized Ammonia Nitrogen (NH₃-N). These water quality improvements are at least partially attributable to upgrades at the Woonsocket Wastewater Treatment Facility.

Survey Sample	RI/MA Border	Singleton Street.	Below Thundermist Dam	Hamlet Avenue	Manville Dam	RT 116 Bridge	Lonsdale Avenue
Date		Di	ssolved Ammo	onia Nitrogen	(NH ₃ -N) in m	ng/l	
3/16/2005	0.82			0.66	0.70	< 0.20	0.41
4/20/2005	0.56				0.53	0.85	0.78
5/11/2005	0.51				0.35	0.27	0.33
5/23/2005	< 0.20				0.38	0.35	0.32
6/09/2005	0.66			0.52	0.56	0.61	0.40
6/27/2005	0.71				0.87	0.39	0.41
7/21/2005	0.48	< 0.20	0.23	0.21	0.55	0.43	0.20
8/03/2005	< 0.20				< 0.20	< 0.20	0.22
8/11/2005	0.42	< 0.20	< 0.20	< 0.20	0.47	0.37	0.36
8/25/2005	0.24				0.30	0.35	0.47
9/14/2005	0.35	0.30	0.47	0.38	0.53	0.31	0.24
9/26/2005	< 0.20				0.28	0.36	0.25
10/07/2005	< 0.20				0.21	< 0.20	< 0.20
10/22/2005	0.41				0.40	0.28	0.42
11/29/2005	0.86				0.84	0.36	0.41
12/22/2005	0.80			0.53	0.61	0.63	0.61
1/27/2006	0.23				0.36	0.46	< 0.20
2/17/2006	1.10				0.79	0.75	0.81

Average Acute Criteria with Salmonids = 24.4 mg/l See Note Below. Average Chronic Criteria for Fish Early Life Stages (ELS)-Present = 4.6 mg/l See Note Below. Detection Limit = 0.20 mg/l

Note - Calculation of Criteria

Acute Criteria – RIDEM freshwater ammonia criteria is an inverse relationship that is pH dependent. As the pH increases, the criteria decreases The average pH by survey date for this Blackstone River segment was used in the calculation of the acute criteria for dissolved Ammonia Nitrogen (NH₃-N). The average pH for the Blackstone River segment RI0001003R-01A ranged from 6.0 to 8.4, with a project average of 6.8. The more stringent acute criteria with Salmonids present was used for Ammonia Nitrogen and ranged in value from 2.6 to 32.6 mg/l, with an average calculated criteria of 24.4 mg/l for the project.

Chronic Criteria - RIDEM freshwater ammonia criteria is an inverse relationship that is temperature and pH dependent. As the temperature and pH increase, the criteria decreases The average temperature and pH by survey date for this Blackstone River segment was used in the calculation of the chronic criteria for dissolved Ammonia Nitrogen (NH₃-N). The average temperature for the Blackstone River segment RI0001003R-01A ranged from 1° to 27 °C, with a project average of 15.9 °C, with the same pH values used for the acute criteria. The more stringent Ammonia Nitrogen chronic criteria for Fish Early Life Stages-Present was used with values that ranged from 0.91 to 6.7 mg/l Ammonia Nitrogen. The average chronic criterion for all surveys was 4.6 mg/l NH₃-N.

6. Blackstone River (RI0001003R-01B)

• <u>Dissolved Lead (Pb)</u> – This segment of the Blackstone River was listed on RI's 2006 303(d) list for exceedances of dissolved Lead (Pb) criteria. As part of the Blackstone TMDL (BTMDL) field investigations (The Louis Berger Group, February 2008), both dry and wet weather survey samples were collected in 2005 and 2006 at multiple locations along the river. The dry weather data, presented below, indicate that there is one exceedance of the chronic water quality criteria and no exceedances for acute water quality criteria for dissolved Pb within this segment of the river. There were no exceedances of either acute or chronic criteria during wet weather (see details below). As described below, the one dry weather exceedance is considered an anomaly and is not expected to occur again within the three year period, and thus is in compliance with the criterion that allows one exceedance in three years.

Survey Sample	Broad Street	Slater's Mill Dam	Average Hardness	Chronic Criteria
Date	Dissolved Lea	ad (Pb) in µg/l	(mg/l)	$(\mu g/l)$
4/20/2005		0.33	47	1.20
5/11/2005		0.29	41	1.04
5/23/2005		0.38	48	1.25
7/21/2005	0.29	0.25	53	1.43
8/03/2005		< 0.10	70	2.01
8/11/2005	< 0.10	< 0.10	61	1.68
8/25/2005		0.21	63	1.77
9/14/2005	0.17	0.12	72	2.11
9/26/2005		0.23	69	1.98
10/07/2005		0.16	63	1.78
10/22/2005		1.40	37	0.89
11/29/2005		0.60	37	0.90
12/22/2005		0.46	46	1.18
1/27/2006		0.40	41	1.03
2/17/2006		0.45	44	1.13

Bold indicates exceedance in criteria

Chronic Criteria: Determined for the entire waterbody segment by date, using the average hardness by date. See table. Acute Criteria: Using the lowest average hardness observed during the project (37 mg/l), the most stringent acute criteria calculated is $23 \,\mu g/l$.

Detection Limit = $0.04 \mu g/l$ (STL; ICP-MS); $0.092 \mu g/l$ (Microinorganics; EPA 1637) Quantitation Level = $0.10 \mu g/l$ (STL; ICP-MS); $0.2 \mu g/l$ (Microinorganics; EPA 1637)

Note: Freshwater aquatic life criteria for certain metals are expressed as a function of hardness because hardness can affect the toxicities of these metals. Increasing hardness has the effect of decreasing the toxicity of metals. RIDEM recently revised the minimum hardness to use in the hardness-dependent equations for freshwater metals criteria from 25 mg/l to the actual ambient hardness. The average hardness of all stations by survey date was used to calculate the dry weather acute and chronic criteria. For wet weather, chronic criteria was calculated using the average hardness for each station for all samples taken during a storm event. Acute criteria was calculated using the average hardness for all stations by run collected during the survey.

The dry weather survey conducted on October 22, 2005 was six days after the Blackstone River experienced one of the highest flows in its recent history. The peak flow at the Woonsocket USGS gage was 16,360 cfs, which places this discharge in the 0.01% probability of meeting or exceeding this discharge again (USGS Report 2006-5213). Based on Intensity-Duration-Frequency curves available for Providence (NOAA, 1977), the storm was a 60-75 year event. The mean value for dissolved Pb without the October 22^{nd} survey is $0.33 \mu g/l$. A total of 69 dry weather samples were taken during the course of the Blackstone River Water Quality Field Investigation.

A total of 130 wet weather samples were collected and analyzed for dissolved Pb along the Blackstone River during the course of the BTMDL project. None of the samples exceeded the acute or chronic criteria for dissolved Pb.

Dissolved Ammonia Nitrogen (unionized) – This segment of the Blackstone River was listed on RI's 2006 303(d) list for exceedances of dissolved Ammonia Nitrogen (NH₃-N) (unionized) criteria. As part of the Blackstone TMDL field investigations, samples were collected in 2005 and 2006 at multiple locations on the mainstem of the river. The data, presented below, indicate that there are no exceedances of the acute or chronic water quality criteria for unionized Ammonia Nitrogen (NH₃-N). These water quality improvements are at least partially attributable to upgrades at the Woonsocket Wastewater Treatment Facility.

Survey Sample	Broad Street	Slater's Mill Dam
Date	Dissolved Ammonia Ni	trogen (NH ₃ -N) in mg/l
3/16/2005		0.49
4/20/2005		0.50
5/11/2005		0.21
5/23/2005		0.22
6/09/2005		0.34
6/27/2005		0.43
7/21/2005	< 0.20	0.22
8/03/2005		< 0.20
8/11/2005	< 0.20	0.21
8/25/2005		0.79
9/14/2005	< 0.20	0.21
9/26/2005		< 0.20
10/07/2005		< 0.20
10/22/2005		0.58
11/29/2005		0.40
12/22/2005		0.63
1/27/2006		< 0.20
2/17/2006		0.70

Average Acute Criteria with Salmonids = 24.4 mg/l See Note Below. Average Chronic Criteria for Fish Early Life Stages (ELS)-Present = 4.6 mg/l See Note Below. Detection Limit = 0.20 mg/l

Note - Calculation of Criteria

Acute Criteria – RIDEM freshwater ammonia criteria is an inverse relationship that is pH dependent. As the pH increases, the criteria decreases The average pH by survey date for this Blackstone River segment was used in the calculation of the acute criteria for dissolved Ammonia Nitrogen (NH₃-N). The average pH for the Blackstone River segment RI0001003R-01B ranged from 6.0 to 8.4, with a project average of 6.8. The more stringent acute criteria with Salmonids present was used for Ammonia Nitrogen and ranged in value from 2.6 to 32.6 mg/l, with an average calculated criteria of 24.4 mg/l for the project.

Chronic Criteria - RIDEM freshwater ammonia criteria is an inverse relationship that is temperature and pH dependent. As the temperature and pH increase, the criteria decreases The average temperature and pH by survey date for this Blackstone River segment was used in the calculation of the chronic criteria for dissolved Ammonia Nitrogen (NH₃-N). The average temperature for the Blackstone River segment RI0001003R-01B ranged from 1° to 27 °C, with a project average of 15.9 °C, with the same pH values used for the acute criteria. The more stringent Ammonia Nitrogen chronic criteria for Fish Early Life Stages-Present was used with values that ranged from 0.91 to 6.7 mg/l Ammonia Nitrogen. The average chronic criterion for all surveys was 4.6 mg/l NH₃-N.

7. **Peters River (RI0001003R-04)**

• <u>Dissolved Lead (Pb)</u> – This segment of the Peters River was listed on RI's 2006 303(d) list for exceedances of dissolved Lead (Pb) criteria. As part of the Blackstone TMDL field investigations (The Louis Berger Group, February 2008), both dry and wet weather survey samples were collected from July to December 2005 at multiple locations on Rhode Island portion of the Peters River. To evaluate the dry weather data, the average hardness of all stations by survey date on a waterbody was used to calculate the dry weather acute and chronic criteria. The dry weather data, presented below, indicate that there were no exceedances of the chronic or acute water quality criteria for dissolved Pb within this segment of the river.

Dry Weather Survey Sample Date	Diamond Hill Road (State Line)	Elm Street (Pre-culvert entry) ved Lead (Pb)	Confluence with Blackstone River in µg/l	Mean Hardness (mg/l)	Acute Criteria (μg/l)	Chronic Criteria (µg/l)
7/21/2005	0.39	0.44	NS	56	39	1.50
8/11/2005	< 0.10	0.12	0.10	74	55	2.16
9/14/2005	0.43	0.19	0.18	76	57	2.23
10/07/2005	0.23	0.32	0.18	64	46	1.80
10/22/2005	0.25	0.32	NS	48	32	1.25
12/22/2005	0.78	0.31	NS	53	36	1.42

Wet weather surveys were conducted on the RI portion of the Peters River in September and October 2005. For wet weather, chronic criteria were calculated using the average hardness of each station for all samples taken during a storm event. Acute criteria were calculated using the average hardness for all stations by run collected during the survey. In accordance with the standard (RI Water Quality Regulations, July, 2006), the four-day average (mean) concentration of a pollutant should not exceed the Chronic Criteria more than once every three years on the average. The one-hour average (mean) concentration of a pollutant should not exceed the Acute Criteria more than once every three years on the average. As can be seen the following tables, the mean dissolved lead concentrations observed at each of the three stations along the river during the wet weather surveys did not violate the chronic criteria calculated for each station. In addition, the dissolved lead concentrations collected at each station during each run did not violate the acute criteria calculated for each run.

Storm WW-02 September 15, 2005		Dissolved Lead (Pb) in µg/l								Chronic Criteria
Run No.	1	2	3	4	5	6	7	Mean*	(mg/l)	$(\mu g/l)$
Diamond Hill Road (State Line)	1.10	0.26	0.55	0.47	0.47	0.35	0.37	0.51	27	0.60
Elm Street (Pre-culvert entry)	0.19	0.34	0.31	0.38	0.41	0.52	0.34	0.36	24	0.52
Confluence with Blackstone River	0.48	0.82	0.38	0.35	0.75	0.34	0.35	0.50	24	0.52

^{*} Wet weather samples collected between 1030 and 1830 hours on September 15, 2005.

Acute Criteria for Dissolved Lead (Pb) by Waterbody and Run Peters River - Storm WW-02 - September 15, 2005									
Run No.	Run No. 1 2 3 4 5 6 7								
Mean Hardness (mg/l)	16	34	35	24	19	19	27		
Acute Criteria (µg/l)	Acute Criteria (μg/l) 8 21 22 13 10 10 15								

Storm WW-03 October 8-11, 2005		Dissolv	Mean Hardness	Chronic Criteria			
Run No.	2	3	5	7	Mean*	(mg/l)	$(\mu g/l)$
Diamond Hill Road (State Line)	0.13	0.12	0.18	0.16	0.16	52	1.47
Elm Street (Pre-culvert entry)	0.22	0.30	0.19	0.13	0.23	51	1.44
Confluence with Blackstone River	0.16	0.33	0.31	NS	0.25	56	1.59

^{*} Wet weather samples collected between 0340 hours on October 8 and 1240 hours on October 11, 2005.

Acute Criteria for Dissolved Lead (Pb) by Waterbody and Run Peters River - Storm WW-03 – October 8-11, 2005							
Run No. 2 3 5 7							
Mean Hardness (mg/l)	57	57	61	28			
Acute Criteria (µg/l)	40	40	44	16			

NS = Not Sampled. This site could not be sampled when flows in the Blackstone River exceeded 200 ft³/sec at the Woonsocket USGS gage. Detection Limit = 0.04 µg/l

Quantitation Level = $0.10 \,\mu g/l$

8. Point Judith Pond (Potter Pond Channel) (RI0010043E-06H)

• Pathogens – This segment of Point Judith Pond (Potter Pond Channel) was listed on the 2006 303(d) list for exceedances of the fecal coliform criteria for Class SA waterbodies (14 MPN/100 ml and <10% of the samples can exceed 49 MPN/100 ml). As part of the Draft Fecal Coliform TMDL for Point Judith Pond Waters (November 2007), the bacteria impairments to Potter Pond Channel were assessed. An analysis of the most recent data for station GA10-23, located in WBID# RI0010043E-06H, shows that the waterbody segment no longer violates Class SA fecal coliform criteria.

Potter Pond Channel was originally listed as impaired for fecal coliform in 1996, as data collected at Shellfish monitoring station GA10-23 located mid-channel was not meeting Class SA fecal coliform criteria. Specifically, the area met the geometric mean fecal coliform criteria, however, did not meet the variability portion of the shellfishing criteria when evaluating the 30 most recent sampling points taken from 1991 through 1995 (consistent with the NSSP-approved Shellfish Monitoring Program's data evaluation protocol). Review of the most recent 30 data points collected by RIDEM's Shellfish Monitoring Program from 2003 through 2007, shows that the area now meets the shellfishing use fecal coliform standard.

Date	Fecal Coliform Concentration fc/100 mL
Mar 26 2003	2
Apr 28 2003	3
Jun 10 2003	15
Aug 13 2003	2
Oct 9 2003	7
Dec 17 2003	2
Mar 24 2004	4
Jul 7 2004	4
Aug 17 2004	4
Sep 21 2004	15
Oct 18 2004	23
Nov 19 2004	2
Mar 30 2005	2
Apr 26 2005	4
Jun 20 2005	9
Aug 16 2005	9
Sep 22 2005	9

Date	Fecal Coliform Concentration fc/100 mL
Nov 14 2005	4
Mar 9 2006	4
Apr 28 2006	2
Jun 13 2006	4
Jul 26 2006	9
Sep 21 2006	150
Nov 15 2006	23
Apr 11 2007	2
Apr 30 2007	2
Jun 18 2007	7
Jul 25 2007	3
Sep 25 2007	23
Nov 21 2007	2
Geometric Mean	5.4
90th Percentile	23
% of samples > 49	3.3
Number of Samples	30

Appendix I.

RHODE ISLAND DEPARTMENT OF ENVIRONMENTAL MANAGEMENT 2008 INTEGRATED REPORT CATEGORY 4B DEMONSTRATIONS

MT. HOPE BAY – BIODIVERSITY IMPACTS, THERMAL MODIFICATIONS

Source of information unless otherwise noted: http://www.epa.gov/region01/braytonpoint/index.html

Identification of Segment and Statement of Problem Causing Impairment

Waterbody ID	Waterbody Name	Impairments	Pollutant Causing Impairment
RI0007032E- 01A	Mt. Hope Bay	Biodiversity Impacts, Thermal Modifications	Thermal Modifications
RI0007032E- 01B	Mt. Hope Bay	Biodiversity Impacts, Thermal Modifications	Thermal Modifications
RI0007032E- 01C	Mt. Hope Bay	Biodiversity Impacts, Thermal Modifications	Thermal Modifications
RI0007032E- 01D	Mt. Hope Bay	Biodiversity Impacts, Thermal Modifications	Thermal Modifications

Sources of pollutant causing impairment

The Brayton Point Station power plant, located on the shores of Mount Hope Bay, is the largest fossil-fuel burning power plant in New England. Mount Hope Bay expands to both Massachusetts and Rhode Island waters and provides important spawning, nursery and migratory habitat for many species of fish and is a key segment of the Narragansett Bay estuary, a designated estuary of national significance under the Clean Water Act (CWA). Brayton Point Station is owned and operated by Dominion Energy.

Under current operations, each day the Brayton Point Station withdraws nearly one billion gallons of water from the Bay and circulates it through the facility to condense the steam used to produce electricity. The water is then discharged back to the Bay at elevated temperatures of up to 95 degrees Fahrenheit, elevating temperatures in the bay ~ 1.5° F higher than other similar water bodies locally. Altering the natural temperature of the bay has degraded the habitat, making areas inhospitable to native fish species, disrupting normal fish migration, and undermining the balanced, indigenous community of fish that should exist in Mount Hope Bay. In addition to elevating water temperature, operation of the current "once-through cooling system" also damages or kills many aquatic organisms by "entrainment" and "impingement".

Final April 1, 2008

Description of Pollution Controls and How They will Achieve Water Quality Standards

Water Quality Target

The following temperature criteria applies: "No activity shall raise the temperature of the receiving waters above the recommended limit on the most sensitive receiving water use nor cause the growth of undesirable or nuisance species of biota. In no cases-shall an activity cause the temperature to exceed 83 degrees F. ... In no case shall the temperature of the receiving water be raised more than 4 degrees F (RIDEM, 2006).

In addition, the following general criteria apply:

- (1). <u>General Criteria</u> The following minimum criteria are applicable to all waters of the State, unless criteria specified for individual classes are more stringent:
- (a). At a minimum, all waters shall be free of pollutants in concentrations or combinations or from anthropogenic activities subject to these regulations that:
- i. Adversely affect the composition of fish and wildlife;
- ii. Adversely affect the physical, chemical, or biological integrity of the habitat;
- iii. Interfere with the propagation of fish and wildlife;
- iv. Adversely alter the life cycle functions, uses, processes and activities of fish and wildlife;

Point and nonpoint source loadings that when implemented will achieve WQS

As described previously, various water quality studies and trawling surveys conducted in Mt. Hope Bay have documented the cause and effect relationship between Brayton Point Station's operations and thermal modifications and biodiversity impairments in Mt. Hope Bay.

The Brayton Point NPDES Permit (No. MA0003654) specifically requires Brayton Point Station to:

- reduce total annual heat discharge to the bay by 96%, from 42 trillion BTUs/year to 1.7 trillion BTUs/year, and
- reduce water withdrawal from the bay by approximately 94%, from nearly 1 billion gallons/day to 56 million gallons/day.

Compliance with these permit limits will eliminate annual fishery losses by an estimated 94% and improve habitat quality.

The factual, scientific, legal and policy bases for the permit's thermal discharge and cooling water intake limits are set forth in:

- Clean Water Act NPDES Permitting Determinations for Brayton Point Station's Thermal Discharge and Cooling Water Intake in Somerset, MA, July 22, 2002
- Region 1's Responses to Comments Public Review of Brayton Pt. Station NPDES Permit No. MA 0003654 (October 3, 2003) http://www.epa.gov/region01/braytonpoint/index.html

Controls that will achieve WQS

To satisfy the final permit and administrative order, Dominion Energy is planning to install natural draft cooling tower technology rather than the mechanical draft cooling tower

Final April 1, 2008 2

technology. Neither the final permit nor the administrative order specifies which technology must be used to meet the permit limits. At 500 feet, the natural draft cooling towers are larger than mechanical draft cooling towers, however, the company believes that compliance based on natural draft tower technology is the preferred because of the following:

- Greater reliability due to the need for less mechanical equipment (fans, pumps, gear boxes, and heat exchangers);
- Lower adverse environment effects such as the potential for icing and fogging on the nearby highway, bridge, and other roadways.
- Experience with brackish water problematic for mechanical draft plume abatement equipment;
- Easier to mitigate potential noise impacts.

Description of requirements under which pollution controls will be implemented

On December 17, 2007, EPA and Dominion Energy reached agreement to end all National Pollutant Discharge Elimination System (NPDES) permit litigation regarding Dominion's Brayton Point Station power plant in Somerset, Massachusetts and for Dominion Energy to fully implement the contested heat and flow limits required in the Station's NPDES permit. The company has agreed to retrofit Brayton Point Station's existing "open-cycle" cooling system with a "closed-cycle" cooling system to fully comply with the strict limits specified in the October 2003 final NPDES permit (NPDES Permit No. MA 0003654) which requires approximately 95% reductions in flow and heat from current operation.

On Oct. 6, 2003, Region I renewed Brayton Point Station's CWA permit. This new permit set strict limits for the facility's withdrawal of cooling water from, and its discharges of heated wastewater to, Mount Hope Bay. The company appealed this permit to EPA's Environmental Appeals Board (EAB) on Nov. 5, 2003. On September 27, 2007 the EAB issued its decision upholding EPA's final permit. The company subsequently appealed the EAB ruling to the Federal Court in the Fourth Circuit.

EPA has issued an administrative order containing a schedule for meeting all NPDES permit limits within 36 months of obtaining all of the required construction and operating permits and approvals. Under this schedule, Brayton Point Station may comply with its NPDES permit limits as early as the spring of 2012. The administrative order sets interim effluent limits and milestones that the company will be responsible for meeting until full permit compliance is achieved. As of December 17, 2007, Dominion Power has withdrawn its legal challenges to the final permit issued in 2003 by EPA and the Commonwealth of Massachusetts.

This agreement is the result of substantial contributions to the permit by the Massachusetts Department of Environmental Protection, the Rhode Island Department of Environmental Management, the Rhode Island Attorney General's Office, Save the Bay, Conservation Law Foundation, Taunton River Watershed Alliance, Kickemuit River Council and many others.

Final April 1, 2008

Estimate or Projection of Time when WQS Will be met

See above

Schedule for Implementing Pollution Controls

See above

Monitoring Plan to Track Effectiveness of Pollution Controls

As part of the NPDES permit requirements, the permittee is required to conduct biological and hydrological monitoring each year (beginning 2008) to include profiling salinity, pH, and dissolved oxygen at six sampling stations in the Bay ranging from the plant intake and canal discharge venturi to a location south of Spar Island – located in RI waters. The permittee is required to monitor temperature at the surface and bottom at certain locations, and temperature is to be monitored continuously. In addition, the permittee is required to conduct various ichthyoplankton and finfish surveys at various times of the year and locations in the Bay. The Permitting Authority will require a review, at least annually, of sampling data and protocols and an evaluation of the need for more frequent sampling. Additional sampling locations and any other justified analytical or biological program improvements may be authorized. Prior to authorization, the permittee must seek input from biologists from MA DMF, MA DEP, MA CZM, RI DEM, NMFS, and EPA. Details of the monitoring requirements can be found in the Brayton Point Facility NPDES permit.

Final April 1, 2008 4

Appendix J.

Summary of Waterbody Impairments, TMDL Schedules, Approved TMDLs and De-Listed Impairments: Final 2008 303(d) List (See note at bottom of table for explanation of notation used in table)

WATERSHED/	CATEGORY 5					CATEGORY 4A	DE LICTED
BASIN	2008	2010	2012	2016	2022	(TMDL Approved)	DE-LISTED
Blackstone River	Blackstone River - Cu; pathogens; TP; DO; BI Valley Falls Pond – BI; Pb; DO/ TP; pathogens Mill River – Pb; pathogens Peters River – Cu;; pathogens Scott Pond -DO/ TP		Abbott Run Bk North- BI; Pb; Cu; Cd Abbott Run Bk South – BI; Pb; Cd Branch River – BI; Pb; pathogens Clear River- BI; Pb; Cu; Cd Slatersville Reservoir – Cu, Pb Tarkiln Bk – BI	Ash Swamp Brook – pathogens East Sneech Brook – pathogens Long Brook – pathogens	Blackstone R - PCBs, Hg; (Segment 1B only) - pathogens		Blackstone R. – ammonia, Pb Peters River - Pb Robin Hollow Pond – Total Coliform
Coastal Waters	Green Hill Pond - DO Saugatucket River (estuary) – pathogens. Pt Judith Pond (all segments except Potter Pond Channel) - pathogens Indian Run Brook - Cu, Pb, Zn Sands Pond - excess algae/ turbidity/ taste & odor/ phosphorus			Lily Pond - TP Round Pond -TP Saugatucket Pond – BI; TP Saugatucket River – BI; Fe Mitchell Brook – BI; Fe; Great Salt Pond - pathogens		Sakonnet River - pathogens The Cove-Island Park - pathogens Green Hill Pond - pathogens Ninigret Pond - pathogens Factory Pond Stream -pathogens Teal Pond Stream -pathogens Saugatucket River -pathogens Mitchell Brook -pathogens Rocky Brook -pathogens Indian Run - pathogens Indian Lake - Hg Pettaquamscutt River - pathogens Crooked Brook - pathogens Mumford Brook - pathogens Mumford Brook - pathogens Almy Pond - phosphorus	Great Salt Pond – pathogens Gilbert Stuart Stream – pathogens Pt Judith Pond (Potter Pond Channel segment) - pathogens
Moshassuck River				Barney Pond – TP West River (Segment 3B) - pathogens	Moshassuck River - pathogens West River (Segment 3C) – pathogens	inny rond phosphorus	
Narragansett Bay waters	Belleville Pond - TP Buckeye Bk- pathogens Parsonage Brook - pathogen Warner Bk – pathogen Lockwood Bk – pathogen Old Mill Ck -pathogens	Mount Hope Bay – pathogens Kickemuit R (estuarine) - pathogens	Mount Hope Bay (all segments) – DO; TN Hardig Brook - BI; Pb Maskerchugg River-Cu; Pb; Cd Wickford Harbor – DO Bailey Brook-BI; Pb; pathogen NEW Paradise Brook - pathogens Lawton Brook- BI Maidford River - pathogens; BI; Pb; Jamestown Bk – BI; Fe; Pb; Cu; pathogens Bissel Cove –pathogens	Upper Narragansett Bay – DO/TN Potter Cove – DO West Passage – DO NEW East Passage – DO NEW East Passage – DO NEW Newport Harbor/Coddington Cove - T Apponaug Cove –DO/TN Brushneck Cove –DO/TN Buttonwoods C- DO/TN Greenwich Bay -DO/TN Greenwich Cove - DO/TN Warwick Cove – DO/TN Seekonk River- DO/TN Providence R –DO/TN Providence R –DO/TN Prenchtown Brook- pathogens Pierce Brook- pathogens Sandhill Brook- pathogens Sandy Pond – pathogens Prince's Pond –DO/TP	Seekonk R- pathogens Providence R –pathogens Upper Narragansett Bay - pathogens	Greenwich Bay -pathogens Greenwich Cove - pathogen s Warwick Cove - pathogen Apponaug Cove -pathogens Brushneck Cove -pathogens Brutonwoods C-pathogens Hardig Brook - pathogens Tuskatucket Brook - pathogens Baker Creek - pathogens Maskerchugg River -pathogens Dark Entry Brook - pathogens Southern Creek - pathogens Saddle Brook - pathogens Saddle Brook - pathogens Gorton Pond tributary - pathogens Greenwood Creek - pathogens Brickyard Pond -DO/TP Gorton Pond - DO/TP Barrington River - pathogens Runnins River - pathogens Palmer River - pathogens	Mt Hope Bay (all segments) - BI/thermal mod (Category 4B)

Final 4/1/2008

FINAL 2008 303(d) LIST

Summary of Waterbody Impairments, TMDL Schedules, Approved TMDLs and De-Listed Impairments (See note at bottom of table for explanation of notation used in table)

WATERSHED/		CATEGORY 5				CATEGORY 4A	DE-LISTED
BASIN	2008	2010	2012	2016	2022	(TMDL Approved)	DE-LISTED
Narragansett Bay waters (cont'd)				Newport Harbor/ Coddington Cove - BI	Melville Ponds - TP ^{NEW}	Allen's Harbor - BI Fry Brook - pathogens Hunt River - pathogens Scrabbletown Bk - pathogens Kickemuit Reservoir -TP/ algae/turbidity/ taste & odor; pathogens Upper Kickemuit River - pathogens Stafford Pond – excess algae/DO/TP North Easton Pond - excess algae/TP	
Pawcatuck River		Pawcatuck River (tidal) - pathogens, DO Little Narragansett Bay - pathogens Wood River -T		Chipuxet River -Cu; Pb; Cd; BI Pawcatuck River - BI; pathogen NEW Canonchet Brook - Cu; Pb; Fe; Cd; BI; pathogens Hundred Acre Pond - DO Deep Pond - DO/TP Chapman Pond - Pb; Ashaway River - Pb; Cd; Cu Meadow Brook-pathogen Tomaquag Brook-pathogens Brushy Brook-pathogens Coney Brook - Cu Baker Brook - Cu Baker Brook - pathogens White Brook Pond - TP NEW Mud Brook - pathogens Chickasheen Bk - pathogen	Canob Brook – Fe ^{NEW}	Yawgoo Pond - TP/ DO/ excess algae; Hg Barber Pond - DO Chickasheen Brook – TP/ nox aq plants Meadowbrook Pond - Hg Wincheck Pond - Hg Yawgoog Pond - Hg Watchaug Pond - Hg Tucker Pond - Hg Larkin Pond - Hg Hundred Acre Pond- Hg Alton Pond - Hg Locustville Pond - Hg Wyoming Pond - Hg Browning Mill Pond - Hg Boone Lake - Hg Eisenhower Lake -Hg	
Pawtuxet River			Pawtuxet River South Branch - Pb Pawtuxet River North Branch - Pb, Hg Pawtuxet River (main stem) - BI; Cd; TP, Hg, pathogens Three Ponds Brook -Pb Three Ponds -Cu; Pb; DO/TP Fenner Pond - TP Cedar Swamp Bk- Fe; DO; pathogens Pocasset River -Pb; pathogens Print Works Pd - Pb; pathogens; Cl, TSS Simmons Res -TP; turbidity Simmons Brook - pathogens Moswansicut St - pathogens Roger Williams Park Ponds- pathogens	pathogens		Quidneck Reservoir – Hg Tiogue Lake -Hg J.L. Curran Reservoir -Hg Spectacle Pond – TP/excess algae Roger Williams Park Ponds – TP/DO/ excess algae Mashapaug Pond - TP/DO / excess algae Sand Pond – DO/phosphorus Upper Dam Pond - phosphorus	Pawtuxet River - DO

Final 4/1/2008 2

FINAL 2008 303(d) LIST

Summary of Waterbody Impairments, TMDL Schedules, Approved TMDLs and De-Listed Impairments

(See note at bottom of table for explanation of notation used in table)

WATERSHED/		CATEGORY 5			CATEGORY 4A	DE-LISTED	
BASIN	2008	2010	2012	2016	2022	(TMDL Approved)	DE-LISTED
Ten Mile River		Ten Mile River – Cu; Cd; Pb; BI, Turner Reservoir – Cu; Pb; DO; TP; pathogens Slater Park Pond- pathogens; TP Omega Pond – Cu; Pb; TP					
Thames River			Keach Brook - BI; Pb; Cd	Lake Washington - TP NEW			
Woonasquatucket River			Latham Bk – BI; T	Lower Sprague Res – TP Woonasquatucket River (Segments 10B, 10C, 10D) – Hg Woonasquatucket River (Segments 10C, 10D) - PCBs, dioxin; DO Woonasquatucket River (Segment 10D) – BI Nine Foot Brook – BI Unnamed Trib to Slack Reservoir - pathogens NEW	Woonasquatucket River (Segment 10D) - pathogens	Woonasquatucket River (Segments 10A, 10C, 10D) - Zn; Woonasquatucket River (Segments 10B, 10C) - pathogen Woonasquatucket River (Segment D) -Cu; Pb Assapumpset Brook - pathogens	

NOTES:

Parameters: Cu = copper; Cd = Cadmium; DO = dissolved oxygen; Fe = Iron; Hg = mercury; Pb = lead; DO = dissolved oxygen; TP = total phosphorus; TN = total nitrogen
TSS = Total Suspended Solids; Cl = Chlorides; BI= Biodiversity Impairment (includes Benthic Macroinvertebrate Bioassessments, Aquatic Macroinvertebrate Bioassessments, Whole Effluent Toxicity, Sediment
Toxicity Tests; T = Total Toxics and Unknown Toxics (includes Ambient Bioassays – Chronic Aquatic Toxicity, Sediment Bioassays for Estuarine and Marine Waters)

Final 4/1/2008 3

NEW indicates a new waterbody impairment listing from the 2006 303(d) list



News Release

RI Department of Environmental Management 235 Promenade St., Providence, RI 02908

(401) 222-2771 TDD/(401) 222-4462 www.state.ri.us/dem

For Release: October 4, 2006

Contact: Gail Mastrati 222-4700 ext. 2402

Stephanie Powell 222-4700 ext. 4418

DEM ANNOUNCES AVAILABILITY OF CONSOLIDATED ASSESSMENT AND LISTING METHODOLOGY

PROVIDENCE - The Department of Environmental Management announces that the draft Consolidated Assessment and Listing Methodology (CALM) is available for review. The CALM is intended to fulfill Rhode Island's commitment to provide a description of the decision making process for assessing the quality of surface waters in accordance with requirements of the federal Clean Water Act (CWA) Section 305(b) and for generating the list of impaired waters in accordance with requirements of CWA Section 303(d).

Section 305(b) of the CWA requires states to assess the health of their surface waters and submit biennial reports describing water quality conditions. Historically, the *Rhode Island 305(b), State of the State's Waters Report* provided information on the quality of all assessed waters in the state relative to their designated uses (swimming/recreation, shellfish consumption, aquatic life, drinking water supply, fish consumption) and the water quality criteria established in the Rhode Island Water Quality Regulations. Section 303(d) of the federal CWA requires states to develop a list of waters that do not meet water quality standards (designated uses and criteria). Any waterbody that is assessed as not meeting its water quality standards under the 305(b) process, is placed on the 303(d) List of Impaired Waters. Recent EPA guidance recommends that states integrate their Section 305(b) water quality assessment report and their Section 303(d) impaired waters list into a single document known as the Integrated Water Quality Monitoring and Assessment Report (Integrated Report)which includes a five-part integrated list format for reporting the water quality assessment status of the State's waters.

As part of this new reporting format, states are required to document the assessment and listing methodology utilized to assess the waters of the state for development of the integrated list of waterbodies. The methods the Department will use to develop the 2008 Integrated Report are described in the draft CALM. This document includes a description of the quality assurance requirements, methods used to evaluate water quality data and assess water quality standards attainment, and the rationale for the placement of waterbodies into the integrated list.

Copies of the draft CALM are available on DEM's website, http://www.dem.ri.gov/ under Offices and Divisions>Water Resources>Water Quality or by calling Carol MacAndrew of the Office of Water Resources at 222-3961 ext. 7220. The draft CALM is also available at DEM's Office of Water Resources located at 235 Promenade Street in Providence, weekdays from 8:30 a.m. to 4 p.m.

DEM's Office of Water Resources will accept comments on the draft CALM through November 3, 2006. Comments can be mailed to Connie Carey, DEM/Office of Water Resources, 235 Promenade Street, Providence, RI 02908, or they can be submitted via e-mail to connie.carey@dem.ri.gov. The CALM will be modified and finalized based on comments received.



RHODE ISLAND

DEPARTMENT OF ENVIRONMENTAL MANAGEMENT

235 Promenade Street, Providence, RI 02908-5767

TDD 401-831-5508

November 21, 2006

Mr. John Motta Environmental Monitoring Manager Narragansett Bay Commission One Service Road Providence, RI 02905

Dear Mr. Motta,

Thank you for reviewing RI's Draft Consolidated Assessment and Listing Methodology (CALM). We appreciate your input on the development of this document.

In NBC's November 3, 2006 letter it was requested that the CALM be revised to state that "old data" will only be used to trigger escalated monitoring and not be relied upon to list a waterbody as impaired. While we share NBC's concern that "old data" may no longer be representative of current conditions, there are clearly circumstances where there is no doubt that an impairment is ongoing. The CALM provides flexibility to determine on a case-by-case basis whether "old data" is representative of current conditions and gives the public the opportunity to comment on the determination when the 303(d) List of Impaired Waters is prepared.

It is important to note that in situations where monitoring data had previously been used to list an impairment but that data is now considered old, the impairment must remain on the 303(d) List unless it meets one of the six delisting reasons described in Section 7.0 of the CALM. As noted throughout the CALM, an impairment cannot be delisted based solely on the age of the data.

Thank you again for reviewing and commenting on the Draft CALM. If you have any further questions regarding water quality assessments, listings, or the new Integrated Reporting format, please don't hesitate to contact me.

Sincerely,

Connie Carey
Principal Environmental Scientist
Office of Water Resources

Cc: Angelo Liberti Elizabeth Scott Sue Kiernan



RHODE ISLAND

DEPARTMENT OF ENVIRONMENTAL MANAGEMENT

235 Promenade Street, Providence, RI 02908-5767

TDD 401-831-5508

SOLICITATION OF WATER QUALITY DATA AND INFORMATION FOR 2008 INTEGRATED REPORT – LIST OF IMPAIRED WATERS AND SURFACE WATER QUALITY ASSESSMENTS [CWA SECTION 303(d)/305(b)]

The RIDEM Office of Water Resources (OWR) is soliciting water quality data and information to use in the development of the 2008 Integrated Water Quality Monitoring and Assessment Report (Integrated Report). Previously published separately as the *Section 305(b) State of the State's Waters Report* and *Section 303(d) List of Impaired Waters*, in 2008, OWR will integrate these Clean Water Act reporting requirements into a single document. The Integrated Report presents the extent to which waters of the State are attaining water quality standards pursuant to Section 305(b) and identifies waters that are impaired and need TMDLs (total maximum daily loads) as required under Section 303(d) of the CWA.

Surface water quality data collected during the years 2004 through 2006 will be accepted until April 15, 2007 for consideration in the development of the 2008 Integrated Report. OWR strives to consider all readily available water quality data and related information in developing assessments of overall surface water quality conditions and identifying and listing impaired waters. Data must be of a certain quantity and quality to adequately meet environmental management and regulatory decision-making needs associated with these programs. Data quality requirements for use in development of the IR are outlined in the *Consolidated Assessment and Listing Methodology For 305(b) and 303(d) Integrated Water Quality Monitoring and Assessment Report (CALM)*, which can be found on DEM's website at http://www.dem.ri.gov/programs/benviron/water/quality/surfwq/pdfs/calm.pdf.

DEM is interested in receiving all types of water quality data and information for consideration in development of the 2008 IR. As outlined in the CALM, in determining if data are appropriate for use in the assessments and listings, OWR considers quality assurance/quality control, data quality objectives, monitoring design, age of data, accuracy of sampling location information, data documentation and data format in addition to other factors. If data does not meet the criteria outlined in the CALM, it is still useful and may guide future monitoring and investigation efforts designed to fill data gaps needed to conduct assessments.

Schedule

Submittal of surface water quality data and information is welcome and encouraged at any time. However, to be considered for the 2008 IR, data should be submitted to RIDEM, at the address below, by April 15, 2007. Data and information submitted after the deadline will be considered for future assessments.

What To Submit

While electronic data (Excel spreadsheet, MS Word documents, etc.) submittals are preferred, DEM will also accept data in hard copy form. Surface water data and information should include the following:

- > Contact Information:
 - o Your name and organization
 - Mailing address
 - o Email
 - o Phone number
 - ➤ Name of Waterbody(s)
 - ➤ Location information where surface water data/information was collected, including lat/long coordinates, road crossing, and city or town
 - > Surface water quality data and information (including all metadata such as dates, time of collection, measurement results, pictures, etc. See CALM)
 - ➤ Documentation of the monitoring project and design, quality assurance methods used in collecting, analyzing and reporting the data; Quality Assurance Project Plans (QAPPs), Standard Operating Procedures (SOPs), etc.

How To Send Data to DEM

All data must be submitted to DEM by April 15, 2007 for consideration in the 2008 IR. Submit surface water quality data/information and supporting documentation to DEM via the following methods:

By Mail: Eric Schneider

Office of Water Resources

RI Department of Environmental Management

235 Promenade Street Providence, RI 02908

By FAX: Eric Schneider

401-222-3564

By Email: eric.schneider@dem.ri.gov

Questions?

Contact Eric Schneider at 401-222-3961 ext. 7728, or Connie Carey at 401-222-3961 ext 7239

ANNOUNCEMENT OF AVAILABILITY OF DRAFT DOCUMENT ASSESSING QUALITY OF STATE'S WATERS AND LISTING OF IMPAIRED WATERS

The Department of Environmental Management announces that it will hold a public workshop on Tuesday, March 4, to discuss the draft 2008 303(d) List of Impaired Waters. The workshop will be held from 3 to 5 p.m. in Room 300 at DEM Headquarters, 235 Promenade Street in Providence.

The 2008 303(d) List has been prepared and is included with other lists reporting water quality assessment status in the new Integrated Report format which combines information previously presented in the State of the State's Waters Report (305(b) Report) and 303(d) List of Impaired Waters. Following federal guidance, the Integrated Report provides a streamlined approach for reporting whether water quality is sufficient to support designated uses such as for shellfish harvesting and swimming.

Consistent with federal Clean Water Act requirements, the 303(d) List developed by the Office of Water Resources identifies those waters that do not meet water quality standards for which water quality restoration studies known as Total Maximum Daily Loads (TMDLs) must be developed. The 303(d) List establishes a schedule for development of these TMDLs and as such, serves to direct water quality monitoring and restoration planning efforts in Rhode Island.

COPIES AVAILABLE

There are several different ways to obtain a copy of the draft 2008 303(d) List:

- View or download the draft 303(d) list and other Integrated Lists from DEM's Web Page http://www.dem.ri.gov under "Events" or under "Offices and Divisions" select "Water Resources" then "Water Quality"
- Pick up the draft list from the Office of Water Resources located at 235 Promenade Street, Providence between 8:30 A.M. and 4:00 P.M.
- Call Office of Water Resources at 401-222-3961 to request a copy

PUBLIC COMMENT PERIOD

DEM's Office of Water Resources is seeking comment on the draft 2008 303(d) List portion of the document only and will be accepting comments on the list through March 12, 2008. Comments may be mailed to: Elizabeth Scott, Deputy Chief, DEM/Office of Water Resources, 235 Promenade Street, Providence, RI 02903 or e-mail at elizabeth.scott@dem.ri.gov. The Office of Water Resources will respond to all comments received at the public workshop, or in writing during the public comment period; and will revise the 303(d) list, as appropriate.

Submitted by: Angelo Liberti, P.E. Chief of Surface Water Protection Office of Water Resources Contact: Gail Mastrati 222-4700 ext. 2402

Stephanie Powell 222-4700 ext. 4418

DEM ISSUES DRAFT DOCUMENT ASSESSING QUALITY OF STATE'S WATERS AND LISTING OF IMPAIRED WATERS

March 4th Public Workshop Will Be Held to Discuss List and Schedule for Water Quality Restoration Studies

PROVIDENCE - The Department of Environmental Management announces that it will hold a public workshop on Tuesday, March 4, to discuss the draft 2008 303(d) List of Impaired Waters. The workshop will be held, from 3 p.m. to 5 p.m. in Room 300 at DEM Headquarters, 235 Promenade Street in Providence.

The 2008 303(d) List has been prepared and is included with other lists reporting water quality assessment status in the new *Integrated Report* format which combines information previously presented in the *State of the State's Waters Report* (305(b) Report) and 303(d) List of *Impaired Waters*. Following federal guidance, the *Integrated Report* provides a streamlined approach for reporting whether water quality is sufficient to support designated uses such as for shellfish harvesting and swimming.

Consistent with federal Clean Water Act requirements, the 303(d) List, developed by DEM's Office of Water Resources, identifies those waters that do not meet water quality standards for which water quality restoration studies known as Total Maximum Daily Loads (TMDLs) must be developed. The 303(d) List establishes a schedule for development of those water quality restoration studies, and, as such, serves to direct water quality monitoring and restoration planning efforts in Rhode Island.

DEM is seeking comments on the 303(d) List portion of the document and will be accepting comments on the draft list through March 12. Comments can be mailed to Elizabeth Scott, Deputy Chief, Office of Water Resources, 235 Promenade Street, Providence, RI 02908, or they can be submitted via e-mail to elizabeth.scott@dem.ri.gov. The Department will respond to all comments received at the public workshop or in writing during the public comment period, and will revise the draft list as appropriate.

Copies of the draft 303(d) list are available on DEM's website, <u>www.dem.ri.gov</u>, by clicking on "Water Quality" under "Topics,"; or by calling Christine Longo of the Office of Water Resources at 222-3961. The draft list is also available at DEM's Office of Water Resources located at 235 Promenade Street in Providence, weekdays from 8:30 a.m. to 4 p.m.

Appendix N.

Response to Comments Received on the Draft 2008 303(d) List

(Note that in the interest of document brevity, comments may have been paraphrased and/or excerpted from original comments.)

RIDEM has made several revisions to the 2008 303(d) list document in response to comments received on the draft list dated February 18, 2008, as noted below. In addition, RIDEM has made other revisions to the list in an effort to have the list reflect the current data available. These revisions include the de-listing of the fecal coliform impairment for Potter Pond Channel segment of Point Judith Pond and the lead impairment for the Peters River, and the adding of a fecal coliform impairment for the Mill River and a PCB and mercury in fish tissue impairment for both segments of the Blackstone River. The public has been notified of the water quality condition of the Point Judith Pond segment as part of the public participation component of the Point Judith Pond Fecal Coliform TMDL (public workshop held December 5, 2007). The public has also been made aware of the water quality condition of the Blackstone River with release of the Blackstone River Field Investigation Report (dated February 2008) and public workshop held March 20, 2008.

Comments from Steve Winnett, US EPA

1. Clarify statement that EPA approval is required for removals from Category 5, for Category 4B or 4C status, or delisting to Categories 1 or 2 also require EPA approval.

DEM Response:

So noted, DEM will make the necessary language changes in the document.

2. EPA notes that you have decided to concentrate your listings for nutrients on the pollutant indicators total phosphorus and total nitrogen. We fully support you simplifying the listings this way, and moving the other former causes in to "Observed Effects."

DEM Response: No response required.

3. Clearly document those waters that have been sub-divided into multiple segments since the last list, especially when at least one of the sub-segments is listed. The Pocasset River & Tribs is one such listing.

DEM Response:

The Pocasset River (RI0006018R-03) was included in its entirety on the 2006 303(d) List. The river is split by a large run-of-the-river impoundment (Print Works Pond, RI0006018L-05) which has implications for differing water quality between the upper and lower reaches. Review of the data indicated that the sampling stations used to identify the impairments of lead and fecal coliform were located in the lower portion of the river. In addition, there is no data for the upper segment of the river above the pond. To track the need for future monitoring in the upper segment and to appropriately designate the impairments to the lower portion, the river was split into two assessment units/waterbody ID numbers. The upper segment, RI0006018R-03A, is considered not assessed for any designated uses and the lower segment, RI0006018R-03B, is assessed as not supporting and is on the 303(d) List. Aside from information presented in this response to comments and the 303(d) List text, there are no other assessment units that

were split or other wise altered since the 2006 List. A section has been added to the 303(d) List narrative describing these changes.

4. EPA notes that in several cases, you have included impairments on the list which did not appear in the 2006 list, and which you have not indicated are new. We refer to several aquatic plant listings, noted as belonging in category 4C: Lily, Barney, and Belleville Ponds. Please clarify their status before their listing in this cycle.

DEM Response:

All three ponds were on the 2006 303(d) List for total phosphorus impairment. Information regarding the aquatic plants was not available in 2006. Due to growing public interest, DEM, URI Watershed Watch and the Natural History Program undertook a new initiative in the summer of 2007 to survey for aquatic invasive plants in lakes and some rivers. This corresponded with the recent development of the State of Rhode Island Aquatic Invasive Species Management Plan. Information developed by this initiative has been used during this 2008 assessment cycle to identify the presence, and in many cases impairment, of waterbodies due to invasive aquatic plants and animals. The 303(d) narrative ahs been revised to include this information.

5. Latham Brook is shown in the 2008 Summary Table with impairments for cadmium and lead, although we were unable to find such listings elsewhere in either the 2006 or 2008 listing documents

DEM Response:

EPA is correct, there are no cadmium or lead impairments on Latham Brook. The 2008 Summary Table has been corrected.

6. In Category 5, for the Newport Harbor/Coddington Cove segments A and D, you have used "Sediment Bioassays for Estuarine and Marine Waters" as a cause, which covers the "biodiversity impacts" in 2006, and based on the explanation on page vi, this new term does not appear to cover the former listing for biodiversity impacts. We suggest that add the appropriate cause to this listing.

DEM Response:

It appears there is some confusion from the wording on page vi of the 303(d) narrative regarding Sediment Toxicity Tests listed under #1 and Sediment Bioassays for Estuarine and Marine Waters, listed in the table under #5. Sediment toxicity tests are the same as sediment bioassays and therefore use of this one term, Sediment Bioassays for Estuarine and Marine Waters (as available in ADB) covers both cause terms used in the 2006 303(d) List for the Newport Harbor/Coddington Cove listings. The text on page vi has been changed for consistency.

7. In general, in your proposals for delisting waterbodies, it would be helpful if you could give us some information about what was done to improve and/or restore the waterbody in question form its previously impaired condition.

DEM Response:

Where the information is available, it has or will be added to the documentation.

8. For Robin Hollow Pond, EPA cannot approve delisting this waterbody as meeting water quality standards. There are two problems. Although the geometric mean value of 126 EC/100ml has been met, as this waterbody has a designated use for swimming, at least one of the single sample maximum values would have to be used – and unfortunately, it would fail that test. RIDEM cannot use criteria it has not adopted to delist a waterbody. As RI has adopted both f. coliform and Enterococcus for bacterial indicators, it will have to use one of those indicators to judge attainment of the waterbody.

DEM Response:

The Robin Hollow Pond Total Coliform impairment is proposed for delisting. This impairment was first listed in 1998 at a time when RI's Water Quality Regulations included a Total Coliform criterion. Since this parameter is not associated with any designated uses, the Water Quality Regulations adopted by DEM in 2006 excluded the Total Coliform criterion. DEM no longer collects total coliform data. However, the Pawtucket Water Supply Board (PWSB) collects E. coli data for Robin Hollow Pond. Data from the PWSB is available for 2000 through 2002. Although the state adopted Enterococcus, as opposed to E. coli, for the swimming use bacteria indicator, applying EPA's criteria for E. coli to evaluate the data is consistent with CWA protocol. Evaluation of the data (annual geometric means) from the past 3 most recent years show that Robin Hollow Pond is meeting the bacteria (E. coli) criteria for swimming use (geometric mean = 126 EC/100 ml). The preponderance of data indicates the meeting the criteria overall – noting that the highest concentrations were not observed during the swimming season.

9. For Great Salt Pond, DEM appears to have stated that 15 most recent sampling points must be used, EPA notes that only 14 data points are shown in the table supporting this delisting proposal. EPA suggests you add another data point.

DEM Response:

The last record (11/20/07) of the data set was accidentally left off from the table in the delisting document. However the geomean and was calculated on all 15 samples results.

Date	Fecal Coliform concentration (MPN/100 ml)				
9/8/06	23				
10/2/06	43				
11/10/06	2				
12/8/06	2				
1/26/07	4				
3/9/07	2				
3/28/07	2				
5/1/07	2				
5/24/07	2				
6/22/07	15				
7/17/07	43				
8/15/07	23				
9/14/07	4				
10/16/07	2				
11/20/07	2				
Geometric Mean	5.23				
n = 15	0% of the samples >49 MPN/100 ml				

10. There are fish tissue data known to both EPA and DEM associated with the Peterson/Puritan Superfund Site on the Blackstone River that indicate that Blackstone River contain high levels of PCBs and other toxic materials. DEM should reconsider the "fully supporting" status of these water bodies for fish consumption, as noted in its Category 5 table.

DEM Response:

These fish tissue contamination data and HEALTH's decision to establish a fish consumption advisory on the Blackstone River became known to the DEM Office of Water Resources in late January 2008 – after assessments had been completed for the draft 2008 303(d) List. The final 2008 List will reflect this recent fish consumption advisory on the Blackstone River.

11. EPA will likely approve the delisting of the lead and ammonia impairments for the Blackstone River segments A and B, based on the data presented. We were concerned with the one exceedance of the chronic lead criteria in less than one year's worth of sampling since the standard is one exceedance in three years. Similar to the approval of a 4B proposal, we would like you to report back to us at the next list cycle as to the condition of these waterbodies as to any additional bacteria (lead?) sampling that has taken place.

DEM Response:

In making such determinations, DEM is sensitive to the potential of a reoccurring exceedance of metal criteria within a three-year period. In the case of the Blackstone River lead impairment, DEM reviewed dry weather data collected at five different locations during 15 surveys conducted from March 2005 – February 2006 and at multiple other sampling locations (during a minimum of 6 surveys) – as well as wet weather data available from two surveys (with samples collected over a two to 5 day period at the same locations sampled during dry weather, and found the lead criteria was exceeded on one day only. Furthermore, as explained in our delisting documentation, this one exceedance of the criteria was observed on October 22, 2005, six days after the Blackstone River experienced one of the highest flows in recent history. The peak flow at the Woonsocket USGS gage was 16,360 cfs, which places this discharge in the 0.01% probability of meeting or exceeding this discharge again (USGS Report 2006-5213). Given the range of flow and environmental conditions sampled, the sampling program's spatial and temporal extent, and the number of sample results (199) reviewed in making this determination, DEM finds these data to be more than adequate to support delisting the lead impairment. Furthermore, we find EPA's request for a 4B equivalent reporting of conditions with the next list cycle to be unnecessary in light of the extensive database supporting this delisting.

12. Based on our conversation and examination of information available in the draft TMDL for the Point Judith Pond waters, a proposal to delist Potter Pond Channel as meeting water quality standards appears to be reasonable, but we would need to see a full write up (with data) similar to those in the draft 303(d) document before we could confirm that.

DEM Response:

So noted, the full documentation will be included in the final 2008 303(d) submittal.

13. If you have done any consolidations, that should also be reported in the 303(d) list document. In that vein, I had a question about the Great Salt Pond/Trim's Pond/Harbor Pond segment (RI0010046E-01C) on this year's list. It appears to have been multiple

segments in 2006, as you added new impairments to both the Great Salt Pond and Trim' Pond in that cycle.

DEM Response:

Trim's Pond and Harbor Pond are cove areas located in the southeastern portion of Great Salt Pond on Block Island. The entire area (both Trim's Pond and Harbor Pond) is classified as SA{b} and prior to 2006 was included in the delineation of the southern portion of Great Salt Pond (RI0010046E-01B) also classified as SA{b}. During the 2006 assessment cycle, the western portion of Trim's Pond was identified as not meeting the shellfish consumption use due to exceedances of fecal coliform criteria. This western portion of Trim's Pond was assigned it's own WBID# (RI0010046E-01C), listed on the 2006 303(d) List for fecal coliform, and the size of this area was subtracted from the size of WBID# RI0010046E-01B, the lower segment of Great Salt Pond. During the 2008 assessment cycle, data indicated that Trim's Pond RI0010046E-01C was now meeting the shellfish consumption use but not meeting SA criteria at all times. In addition, the remaining section of Trim's Pond and Harbor Pond were meeting fecal coliform criteria for shellfish consumption use but were not meeting SA criteria at all times. As such, all of Trim's Pond and Harbor Pond were combined into the one WBID# RI0010046E-01C, to consolidate these lower cove areas for listing on the 2008 303(d) List and TMDL development. The associated waterbody sizes for each WBID# and the waterbody descriptions reflect the changes.

This is the only consolidation or name changes from the 2006 list not otherwise addressed in this response to comments or the 303(d) List text.

14. Please remember to detail the public involvement/participation part of the listing process (who informed and how, how many, when, where, etc.) in the listing document when you submit your final version. Also, please discuss the sources of data and information you used in developing the list, including any dates for assessment and data cutoffs that may not be in the 2007 CALM document.

DEM Response:

The new Integrated Report consists of two major parts: Narrative text and Integrated Lists. Only the draft Integrated Lists have been posted as part of the Public Participation requirement of the 303(d) List (Category 5 List). Details of the data sources, cutoff dates, dates of data used, etc, are included as chapters within the narrative text of the Integrated Report. The public participation documentation and the Integrated Lists will be included as Appendices to the Integrated Report. This format is in accordance with the EPA recommended Integrated Report outline as presented to the New England states at EPA's October 29, 2007 Integrated Report Workshop.

Comments from Ann Morrill, Kickemuit River Council

- 15. Grouped questions regarding the Kickemuit River assessments, listings, and maps:
 - a. The Conditional areas of the Kickemuit River are not delineated or explained. Not doing so discourages the public.(p.31 of 53)

- b. Is there an area of the Kickemuit River that is "supporting" conditionally? This is not clear.
- c. Instead of just two assessments, supporting & non-supporting, we preferred the old assessment terminology (fully supporting, threatened, partially supporting, not supporting). This language helped the public to understand how far the waters had to go and encouraged them to work for the goal of fully supporting.
- d. Maps of the Mt. Hope Bay so that we could understand the delineations, the Kickemuit, & the Freshwater Kickemuit River would be helpful to us to fully understand the work that has to be done. This would also help with testing of the unnamed but numbered (thanks) tributaries to Mt. Hope Bay, Kickemuit Reservoir, & the Kickemuit River.

DEM Response:

As can be seen in the Environmental Resource maps on the DEM website (http://www.dem.ri.gov/maps/index.htm) and as described on page 34 of Appendix A of the Water Quality Regulations (http://www.dem.ri.gov/pubs/regs/regs/water/h20q06.pdf), the saltwater portion of the Kickemuit River has been split into 3 assessment units (AUs) or waterbody ID numbers (WBID#s). In addition, the Integrated Lists contain a waterbody description for each AU/WBID# as the Water Quality Regulations, to assist the reader in identifying the exact location of each segment. The Assessment Units are established consistent with, and to reflect, the water quality classifications, shellfish growing area status, land use changes, assessment changes, and hydrologic drainage areas. The 3 AUs/WBID#s represent the 3 areas of different water quality classifications within the Kickemuit River. The three segments also represent the Shellfish Monitoring Programs closure status boundary lines as described in the Shellfish Closure maps published annually in May (http://www.dem.ri.gov/maps/mapfile/shellfsh.pdf). Segment RI0007033E-01A is the Class SA portion (from the Child Street Bridge in Warren, south to the river mouth at "Bristol Narrows" excluding the waters described in segments –01B and –01C below) of the Kickemuit River which is conditionally opened to shellfishing. Segment RI0007033E-01B is the Class SA{b} portion at the mouth of the river which is generally closed seasonally but is currently prohibited to shellfishing. Segment RI0007033E-01C is the Class SA {b} portion along the western shore which has a seasonal conditional closure under the Shellfish Monitoring Program.

As described on page 24 of the Consolidated Assessment and Listing Methodology (http://www.dem.ri.gov/programs/benviron/water/quality/surfwq/pdfs/calm.pdf), "Shellfish harvesting use assessments are evaluated for attainment with the Approved Status classification (i.e., no shellfishing restrictions) in accordance with the State's FDA NSSP-approved Shellfish Growing Area Monitoring Program". As such, a waterbody segment is considered Fully Supporting shellfishing use when there are no water quality related shellfishing restrictions in effect (i.e., the water has an Approved Shellfishing Status). A waterbody is considered Not Supporting the shellfish use when it has a Conditional or Prohibited closure status under the Shellfish Monitoring Program. In accordance with the new federal EPA guidelines for conducting assessments and reporting impairments, the terms "partially supporting" and "not supporting" have been combined into Not Supporting. Therefore, all 3 segments of the Kickemuit River are considered Not Supporting the Shellfishing use due to exceedances of the fecal coliform criteria, and are on the 303(d) List of Impaired Waters and scheduled for a TMDL.

Information regarding the shellfish closure status is therefore reflected in the water quality assessment information, and as noted above, further information on the shellfish

closure status of an area can be found on the Shellfish Closure maps published annually in May (http://www.dem.ri.gov/maps/mapfile/shellfsh.pdf). Maps depicting the water quality classifications and WBID#s for surface waters of the state can be found on DEM's website at http://www.dem.ri.gov/maps/index.htm.

Time constraints in finalizing the 2008 303d list prevent us from specifying within the comment field whether the use attainment status of "Not supporting shellfish consumption" is due to a conditional closure or prohibited shellfish closure classification. We will do our best to include this comment in the 2010 list.

16. We were not sure from the text just what delisted means & affects. Does it mean the water is written off or not to be included in testing any more, or it is now supporting? It should be clarified.

DEM Response:

As defined in the Consolidated Assessment and Listing Methodology (CALM), delisting is the term used to describe the process of removing a cause/impairment from the 303(d) List. When the TMDL has been developed and approved for the impairment, or the water quality standard is attained, then it can be delisted or removed from the list of impairments requiring a TMDL (Category 5). In some cases, an entire assessment unit (AU) can be delisted from the 303(d) List if all the impairments for that AU have been addressed in an approved TMDL and/or are meeting water quality standards. The Integrated Reporting format provides 5 lists or categories of water quality assessment status where each AU is placed on one of the Integrated Lists. Furthermore, the water quality assessment information for each designated use for each AU is presented on each of the Integrated Lists. Therefore, the assessment information for each AU can easily be tracked.

As noted in the 303(d) List text and CALM, the goal of the Integrated Reporting format is to emphasize the importance of monitoring and assessing waterbodies in each Category/List to obtain the information needed to evaluate progress toward attainment of water quality standards, to address data gaps, and to ensure that waterbodies which currently meet water quality standards, continue to do so. As described in DEM's statewide monitoring strategy, the goal is to comprehensively monitor and assess the state's waters regardless of whether a waterbody has been assessed as Fully Supporting or Not Supporting. Furthermore, DEM's statewide monitoring program integrates the needs of other regulatory programs within DEM, such as the Water Quality Assessment, RIPDES and TMDL Programs, into the monitoring objectives of each watershed.

17. Grouped questions relating to monitoring:

- a. The Kickemuit River Council encourages DEM to particularly test, evaluate, & pursue the improvement of the tributaries that go into the Kickemuit Reservoir. Clean water here can improve the drinking water of 3 Towns & lower the chlorine level needed. Interstate & interagency (MA DEP) cooperation is vital. It would make the Bristol County Water Company's job easier, the drinking water better, and the water that flows over the dam into the saltwater Kickemuit River better, & the water for herring coming up the new fish ladder better.
- b. We encourage testing of any tributary near the Bristol Pumping station on Mt. Hope Bay to know if upgrades are needed because of new housing developments.

DEM Response:

DEM plans to monitor water quality improvements associated with TMDL implementation efforts through the state's baseline monitoring program and where resources allow, more targeted watershed based monitoring. The Rhode Island Water Monitoring Strategy (http://www.ci.uri.edu/Projects/RI-Monitoring/Docs/DEM_WQ_Oct_14_05.pdf), published by DEM in September 2005, outlines and documents the surface water monitoring and assessment programs needed for the state to achieve its goal of comprehensively assessing the state's waters. A mix of monitoring strategies is employed to collect data from estuarine waters, freshwater rivers and streams, and lakes and ponds. The approaches include a rotating basin approach, fixed-site networks, and other variations of targeted sampling. Monitoring activities will be aligned within watersheds as much as possible to enhance the integration of data pertaining to water resource conditions within watersheds. While funding limitations have prevented full implementation of the rotating basin approach on the desired five-year schedule, DEM has been able to implement this sampling strategy on a watershed basis since 2004. The approach targets all permanent flowing streams although certain very small streams may be excluded due to physical conditions that are not appropriate for the sampling protocols being applied. The Department anticipates conducting monitoring under the rivers and streams rotating approach, in the Kickemuit River area in the fall 2009- spring 2010. At least a portion of the small tributary streams discharging to coastal waters is currently projected for monitoring in the following year (2010-2011). The schedule is subject to change based on the availability of resources.

18. KRC thanks DEM for all its wonderful help with Brayton Point. KRC does not want Brayton to burn building materials that could put more dangerous material into our air that will settle in our waters. We are against this "gasification" idea. KRC would like a stand against this "gasification" in this document, if possible.

DEM Response:

The 303(d) list is not the appropriate document for policy statements relating to proposed activities. As documents detailing the proposed activity in Massachusetts become available, DEM will review such proposals and make comments, as appropriate.

Comments from Wendy A. Waller, Esq., Save The Bay

19. After attending the public workshop on March 4, 2008, and reviewing the draft list and accompanying documents, it became clear that there is a need for more transparency and accessibility to data. Currently, the data that is available is very good; however it is often difficult to locate on the website. In light of the constrained budget and unlikelihood of a new software system, Save The Bay suggests organizing and linking this existing data and reports to watershed and/or waterbody maps on the current Department website.

DEM Response:

The Department does have an Integrated Water Quality Monitoring and Assessment Report page on the DEM website

(http://www.dem.ri.gov/programs/benviron/water/quality/surfwq/iwqmon.htm). This site does link the reader to online sites and documents associated with the 303(d) List, Consolidated Assessment and Listing Methodology, and 305(b) Water Quality Assessment Reports. The Office of Water Resources (OWR) is currently working toward reorganizing the information presented on the DEM website which should facilitate locating information

on monitoring, assessments and waterbody-types (rivers, lakes, estuarine waters), and linking the reader to associated programs and projects conducted within the OWR. Linking this information to maps is and has been a goal of the Department's and we continue to work toward that goal although constrained by limited resources. The OWR is currently finalizing development of a new database which will house ambient (raw) water data. This database, called SWIMS (State Water Information and Monitoring System) will allow for on-line submittal of water quality data. SWIMS is also compatible with EPA's data warehouse database WQX/STORET. DEM will be uploading data housed in SWIMS to WQX/STORET. Data may be extracted and downloaded from the WQX/STORET database by interested parties. DEM is aware of the state policy for providing public access to data and will continue to be working toward building the internal capacity to do so using the internet.

20. While the number of waterbody impairments continues on a downward trend, it is imperative that the local municipalities follow through by addressing the pollution abatements strategies suggested within the completed TMDLs. Save the Bay would like to offer our support to the Department and communities where assessments have been completed to implement and enforce the TMDLs.

DEM Response:

So noted, DEM looks forward to working with Save the Bay

Comments from Stephan Insana, President Buckeye Brook Coalition and Watershed Council

21. Waterbodies presently listed in groupings under "Watershed Basin" heading, should be further subdivided and listed under subheading for applicable watershed as mapped by RIDEM Strategic Planning and the Rhode Island Rivers Council.

DEM Response:

The Department is required to report to EPA at the 8, 10, and 12 digit HUC (Hydrologic Unit Code) levels for various programs. The boundary delineations for these HUC areas in Rhode Island have been established by NRCS and USGS in coordination with DEM. Under the Water Quality Assessment Program, EPA requires states to report at the very large 8 digit HUC level. The OWR created the 10 Basins for additional reporting at a level more refined for Rhode Island specific needs and interest. The 10 Watershed Basins presented in the Integrated Lists consist of a combination of 8,10, and 12 digit HUC watersheds which have been utilized within the Water Quality Regulations, 305(b) State of the State's Waters Report, previous 303(d) Impaired Waters Lists and various other programs within OWR for nearly 20 years. Other combinations of the various 8, 10, and 12 HUCs have been mapped and are utilized by other programs for their specific needs. For presenting information associated with regulatory programs in OWR, the 10 Basins will continue to be used.

22. We are grateful for the efforts of RIDEM in accelerating the TMDL pathogens schedule for Buckeye Brook, Parsonage Brook, Warner Brook, Lockwood Brook and Old Mill Creek for completion in 2008. The RIDEM schedule for Buckeye Brook TMDL for Benthic-Macroinvertebrate Bioassessments completion is 2010. It is our request that this TMDL also be completed in 2008 in light of continued stormwater discharges containing anti-icing chemicals and other pollutants into Buckeye Brook and the ongoing FAA

Environmental Impact Statement (EIS) for T.F. Green Airport Expansion. Certainly, this information would be vital in the assessment of BMP's for stormwater management, and in FAA consultant's preparation of EIS impact assessments and RIDEM and community review comments of the EIS.

DEM Response:

Field assessments in support of the watershed's pathogen TMDLs has been completed and a draft of the document has been prepared – thus it is possible for DEM to complete this TMDL in 2008. In the case of the biodiversity impairment, DEM plans to initiate the necessary field assessments this year – to include sampling in both winter and non-winter months. Spring 2009 is the earliest that we would expect sampling to be completed. DEM will work to complete the TMDL prior to 2010, however given the sampling schedule that may not be possible.

23. We recognize and appreciate the efforts of RIDEM in maintaining the listing of waterbodies under "4A – TMDL for the impairment has been completed and approved by EPA", even though not required by EPA.

DEM Response:

Following the single listing methodology, the new Integrated Reporting guidance does require states to list all assessment units in one of 5 Categories or lists of assessment information. DEM did choose to present the designated use assessment status for each designated use for each assessment unit on all the Lists to facilitate tracking this information by all interested parties. Note that in addition to the Category 4A List, there are additional impairments addressed by a TMDL which are included in Category 5.

24. Is RIDEM or others monitoring the water quality of Spring Green Pond? Request that RIDEM determine if this waterbody is impaired, and if so, schedule the completion of a TMDL.

DEM Response:

Spring Green Pond is a run-of-the-river impoundment along a tributary that flows into Warwick Pond. The impoundment/pond is not currently delineated as a separate waterbody ID from the tributary. As part of the Buckeye Brook pathogen TMDL assessment, DEM occupied a station less than 20 feet downstream from Airport Road which is located downstream of Spring Green Pond. Pathogen and in-situ field data (DO, temperature, conductivity) were collected at this location and generally found to have good water quality. These data will be reported in the Buckeye Brook Pathogen TMDL. Relative to sampling in Spring Green Pond itself, as is generally the case for impoundments which are smaller than 5 acres, and for many first and second order streams, it is not feasible to routinely collect water quality data at these locations. It is the intent of the rotating basin strategy to take into account areas of special interest as planning for monitoring in each watershed is conducted. As such, DEM will look at the feasibility of adding a station in Spring Green Pond as part of baseline monitoring efforts in this watershed. However, please be aware there is a limitation to how small of a river or stream will be sampled.

25. Request that RIDEM develop a procedure so that the public can be informed of improved (or further degraded) water quality conditions of impaired waterbodies for the purpose of assessing the effectiveness of stormwater BMPs, sewer connections and other landside improvements within watersheds, and for municipal planning purposes.

DEM Response:

Currently, DEM tracks progress in TMDL implementation efforts through Phase II Stormwater Program annual reports and ongoing communication with municipal officials. DEM plans to monitor water quality improvements associated with these implementation efforts through the state's baseline monitoring program and where resources allow, more targeted watershed based monitoring. These results will be communicated to the public through the bi-annual 305(b)/303(d) assessment and reporting process. This approach may be re-visited as implementation of corrective actions becomes more widespread. See also response to question #17.

Comments from Meg Kerr, representing the Narragansett Bay Estuary Program

26. Here is a list of information I would like to have for the NBEP status and trends report: Statistics by watershed —# miles river and # acres lakes; # miles/acres assessed; # miles/acres in Category 1, 2, 3, 4A, 4B, 4C, 5.

Sources of Impairment: For each watershed: # miles/acres not supporting due to each source of impairment. Or some summary table of major sources of impairment for the waterbody.

DEM Response:

The statistics by watershed have been added to the narrative portion of the Integrated Report. Reporting sources information at the basin level is not currently a function EPA's Assessment Database can produce. Summary tables of major causes and sources of impairment, by waterbody type, will be included in the narrative of the Integrated Report.

27. At a minimum, it would be great if you could add MILES to the tables that are now the 305(b) assessment so one could add up the numbers themselves! (since there is not a table of unassessed waters, the total miles/acres in each watershed is also an important number to have)

DEM Response:

The waterbody sizes will be added to each assessment unit/waterbody on all the lists. Please note that Category 3 is the list of unassessed waters. Waters for which we have no or insufficient data to assess any of their designated uses. In addition, every waterbody, on all lists has assessment status for each of its designated uses – including Not Assessed.

Comments from Pasquele DeLise, Bristol County Water Authority

28. A footnote should be added to clarify that when a drinking water supply is listed as impaired, it has little bearing on its drinking water quality once the water is treated in accordance with applicable rules

DEM Response:

The following footnote will be added to listing information for the Kickemuit Reservoir:

These surface water impairments should not be interpreted as violations of Safe Drinking Water Act standards since the water is treated at the BCWA water treatment plant prior to

distribution and the finished water is monitored separately for compliance with SDWA standards.

Comments from Don Pryor

28. A draft chapter for a yet-to-be published or never published National Coastal Condition Report III had a table that showed fish consumption advisories in effect for Narragansett Bay in 2004. RI was reported to have advisories in place for all estuaries and coastal marine waters for mercury and PCBs. Brown students looked into both mercury and PCB contamination and found causes for concern. Data collected probably did not have QA/QC procedure approved by EPA. Interested in knowing any estuarine/coastal samples that have been determined to be uncontaminated. EPA Superfund has analyzed fish tissue in the Blackstone (and Woonasquatucket?). Blackstone samples were determined to be contaminated. However, those data may have been made available after the cutoff for this integrated 303/305 report. Based on what I know, not supporting would be most correct for these waterbodies. Technicalities may disqualify some data but "fully supporting" needs support.

DEM Response:

As stated in the Consolidated Assessment and Listing Methodology (CALM) document, fish consumption use support is determined by consumption advisories issued by the Rhode Island Department of Health's Office of Environmental Health Risk Assessment. Consumption advisories are based on risk assessments conducted by HEALTH using fish tissue contaminant data collected from fish in RI waters

(http://www.health.ri.gov/environment/risk/fish.php). The Assessment Unit (AU) is considered fully supporting fish consumption use when fish tissue data collected in that AU, do not result in consumption advisories for any fish species or any consumer group. The AU is considered impaired for fish consumption use when there is a consumption advisory for some fish species or for consumer groups as determined from fish tissue data collected within that AU. Because the statewide freshwater advisory against consumption of fish species known to contain the most mercury, and the statewide saltwater advisory against consumption of fish species known to contain mercury and PCBs are precautionary, region-wide advisories, and not based on any actual contaminant monitoring data collected within RI waters, these advisories are not reflected in the assessment of Fish Consumption use.

Relative to fish tissue data collected by USEPA in the Blackstone and Woonasquatucket River, the Office of Water Resources became aware of the Blackstone River fish tissue data and HEALTH's fish consumption advisory in late January 2008. The final 2008 List will reflect this recent fish consumption advisory on the Blackstone River, and the Woonasquatucket River is already assessed as not supporting the fish consumption use – based upon the fish tissue data collected there.

Eugenia Marks, Audubon Society of Rhode Island

29. A comment that I will have the opportunity to raise in the future is whether the 305b list adequately identifies where sand, salt, and flow may not protect aquatic habitats from physical degradation, and for the 303d to restore the physical factors of the Nation's

waters. The physical habitat is partially being addressed through bio-diversity and other categories, but we still have a way to go.

DEM Response:

DEM acknowledges that there are gaps in the state's monitoring program as it relates to identifying impacts associated with sand (and sedimentation), salt and flow. We have moved to fill these gaps. Ongoing efforts to address these data gaps include adoption of a rivers and streams rotating basin approach to baseline monitoring including the inclusion of physical habitat assessments at biological monitoring sites, specific mention of any observed habitat problems identified through the more targeted field investigations and assessments conducted in support of TMDL development, requirement for operators of municipal separate storm sewer systems (MS4s) to monitor outfalls as part of their Phase II Stormwater Management Program minimum measures, and work to develop water withdrawal standards.