



MEMORANDUM

Proactive by Design	To:	Joseph Martella, RIDEM
	From:	Dave Rusczyk, GZA
	Cc:	Kenneth Lento, National Grid
	Date:	March 1, 2022
GEOTECHNICAL ENVIRONMENTAL ECOLOGICAL WATER CONSTRUCTION MANAGEMENT	Re:	Site Response Action Report Period February 6, 2022 through February 19, 2022 Former Tidewater Facility Pawtucket, Rhode Island RIDEM Case No. 95-022 / Site Remediation File No. SR-26-0934

SITE ACTIVITIES PERFORMED

- Charter Contracting Company, LLC (Charter) continued activities related to implementation of the remedial construction work. These activities included:
 - Continued processing of excavated materials generated in the northern portion of the Site to 6-inch minus for reuse as fill beneath the engineered cap.
 - Continued regrading of the ground surface in the northern portion of the Site in preparation for installation of the engineered cap.
 - Completion of the regrading of the riverbank in the northern portion of the Site below the Mean High Water elevation in approximately 25-foot-wide sections.
 - \circ Completion of the construction of the revetment cap in the northern portion of the Site below the Mean High Water elevation.
 - Continued installation of the revetment cap above the Mean High Water elevation in the northern portion of the Site.
 - Completion of the installation of the containment wall in the northern portion of the Site.
- Perimeter air monitoring was performed during the period covered by this report with 11 air monitoring stations (4 solar powered units located proximate to the river and 7 electrically powered units). These stations measured and recorded respirable dust and total volatile organic compounds (TVOC) concentrations continuously 24 hours per day/7 days per week with the exception of the following periods:
 - The batteries within Stations 2, 3 and 4 failed on Saturday, February 5, 2022 and were replaced on Monday, February 7, 2022.
 - The batteries within Stations 3 and 4 failed over the weekend of February 12 and 13, 2022 and were replaced on Monday, February 14, 2022.

As indicated in the attached weekly perimeter air monitoring graphs, isolated exceedances of the total volatile organic compound (0.5 ppmv) perimeter threshold level were noted during the period covered by this report as follows:



- Prior to February 16, 2022, sporadic exceedances of the TVOC perimeter threshold level (0.5 parts per million) were noted at solar powered air monitoring Stations 2, 3, and 4. Prior to February 16, 2022, the air samples screened by the solar powered stations were not preheated within each unit prior to measuring the TVOC concentrations. As a result, the TVOC concentrations measured by the solar powered stations were affected and biased high during conditions with elevated humidity/dewpoint levels or during rapid changes in humidity levels. As shown on the TVOC plots for the solar power air monitoring stations, the humidity levels as measured by the on-Site weather station ranged from approximately 30% to 95% and the sporadic elevated TVOC levels observed at these three solar powered stations during this period were attributed to these elevated humidity levels and rapid changes in humidity levels rather than Site work activities. New, updated photoionization detectors (PIDs) were installed within the 4 solar powered air monitoring stations on February 16, 2022. These newer PIDs are not affected by elevated or rapid changes in humidity levels and no exceedances of the TVOC perimeter threshold level at these stations after these new PIDs were installed.
- GZA collected ambient air samples from upwind and downwind locations on February 10, 2022 and February 17, 2022 for laboratory analysis for benzene, toluene, ethylbenzene, xylenes, and naphthalene. The analytical results from these samples indicated there were no exceedances of the project action levels. The analytical results were posted to the project website and the bulletin boards at the ends of Tidewater Street and Bowles Court and are also attached to this report.

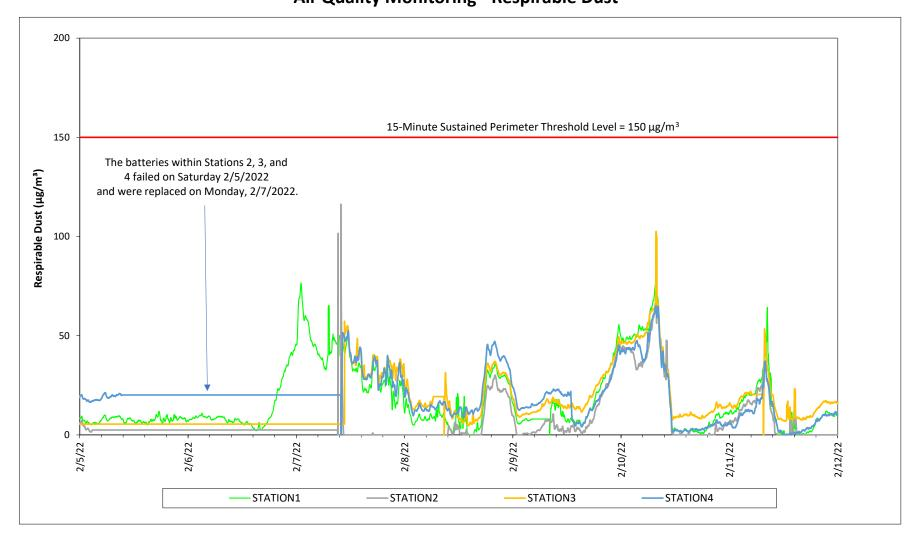
ANTICIPATED SITE ACTIVITIES TO BE PERFORMED WITHIN NEXT 2 WEEKS

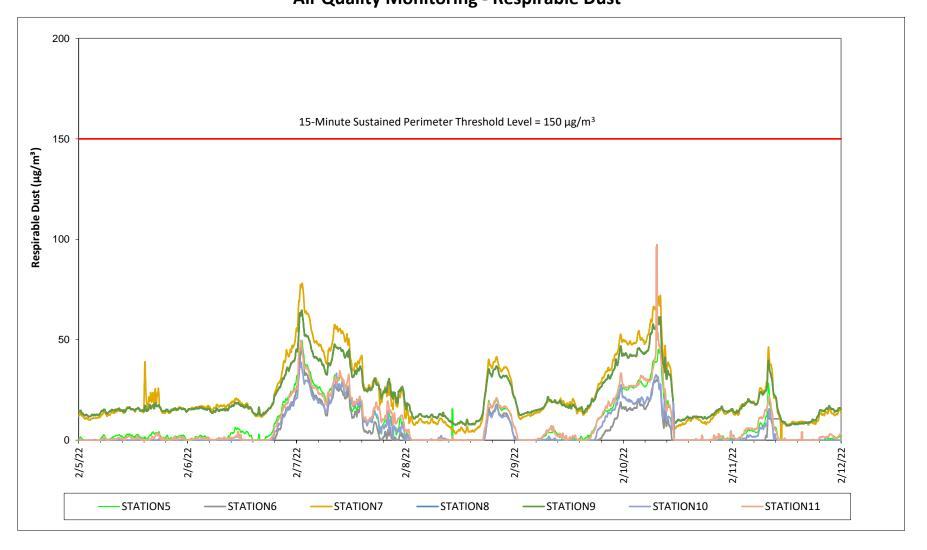
- Continued processing of on-Site materials to 6-inch minus for reuse as fill beneath the engineered cap in the northern portion of the Site.
- Continued regrading in the northern portion of the Site to the subgrade elevations for the engineered cap.
- Continued construction of the revetment cap in the northern portion of the Site above the Mean High Water elevation.

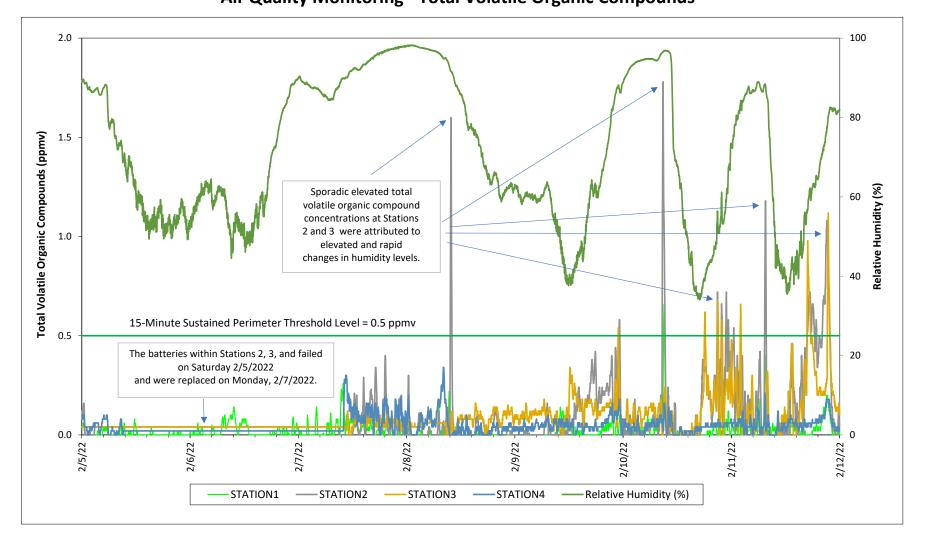
Please contact Kenneth Lento at 781-907-3655 if you have any questions or comments.

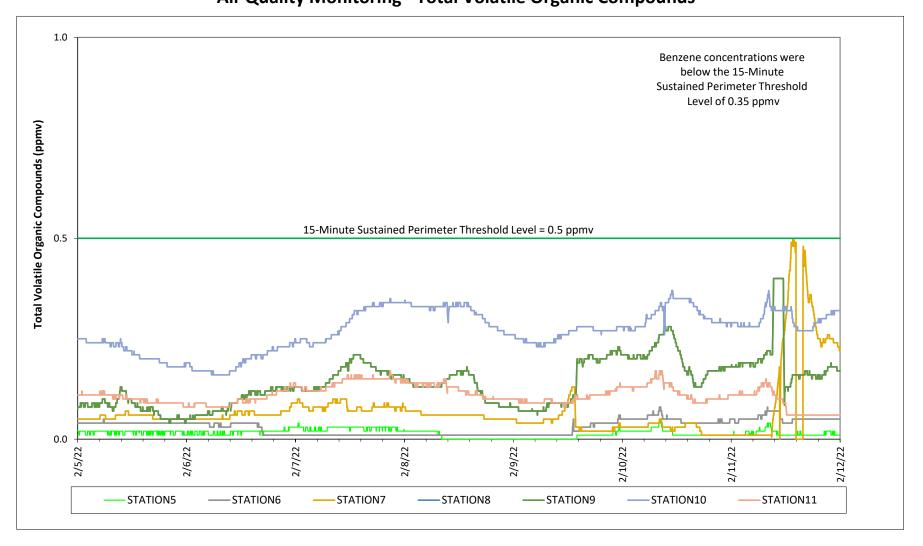
Attachments:

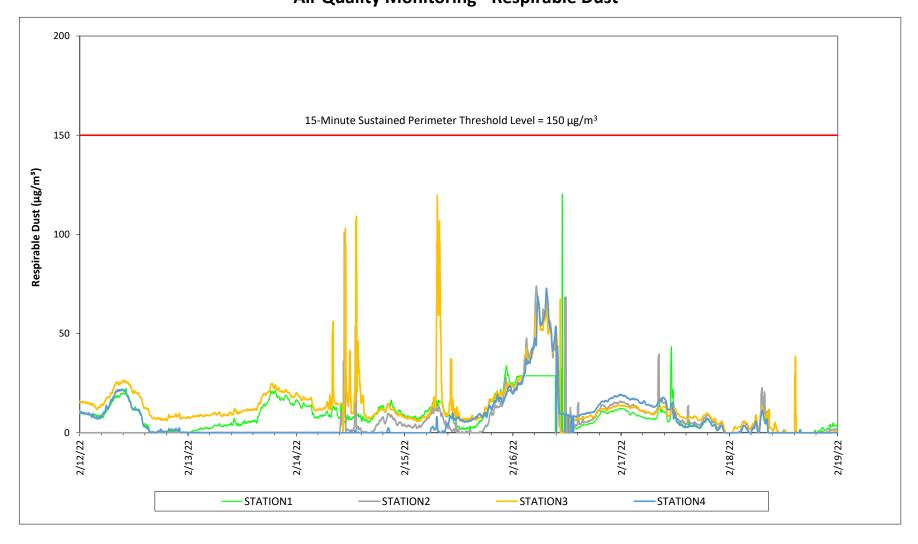
Weekly Perimeter Air Monitoring Results Air Monitoring Station Locations Weekly Ambient Air Sampling Results

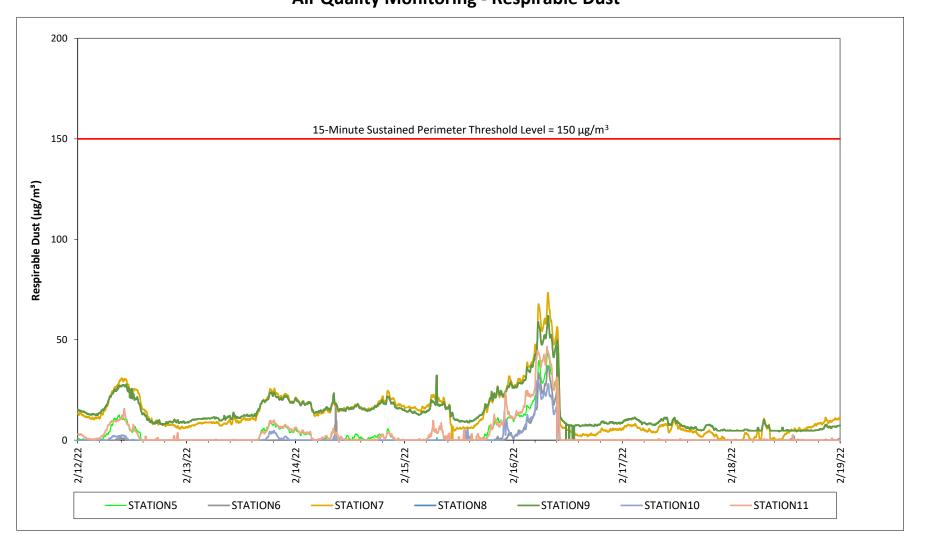


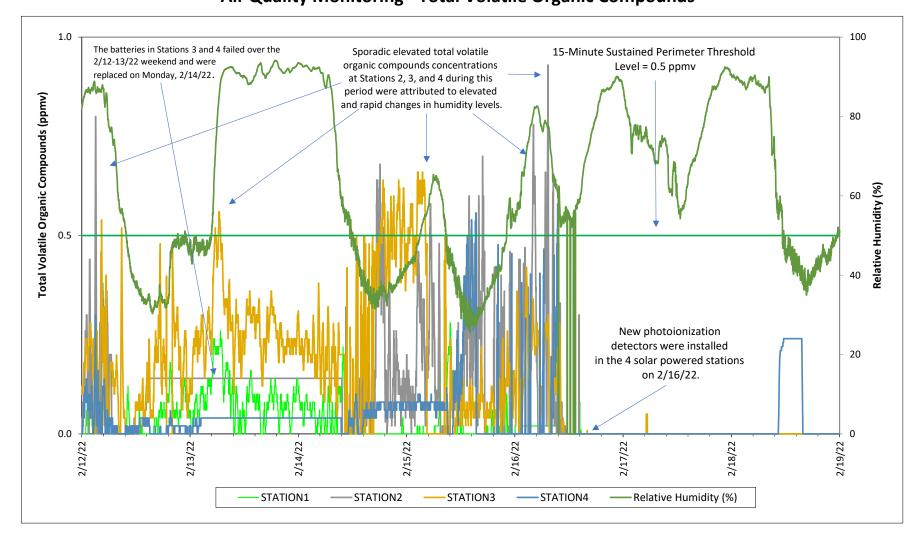


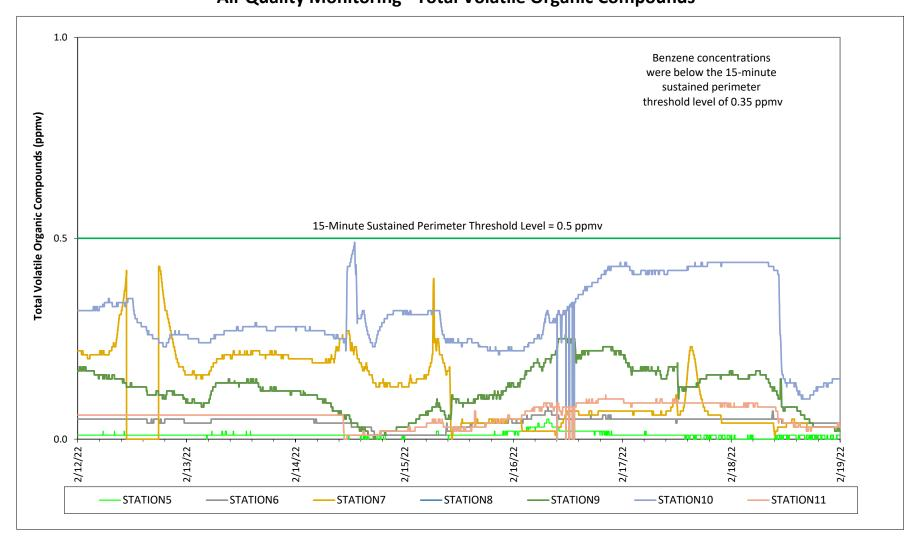


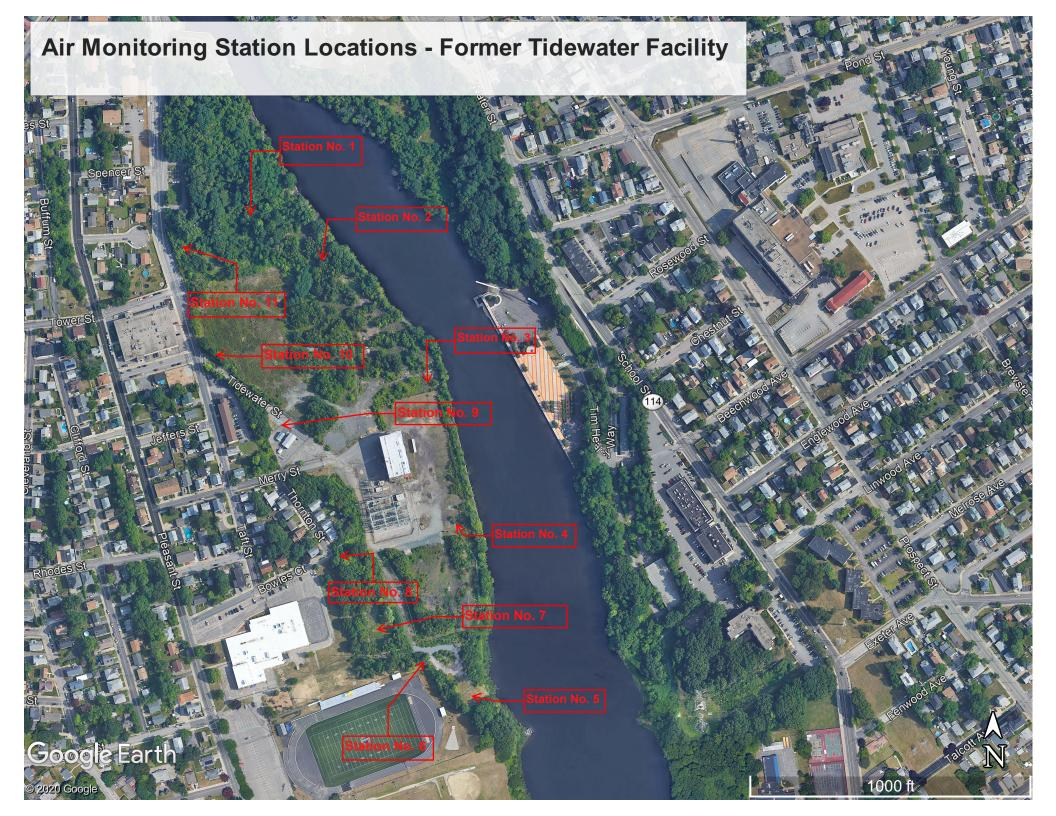












Prepared by National Grid for the Businesses and Residents Located Near the Former Tidewater Facility Weekly Ambient Air Sampling Results

Sample Date	Compounds					
	Benzene	Toluene	Ethylbenzene	Total Xylenes	Naphthalene	
			(ppb v/v)		· · ·	
12-3-20 UP STREAM	0.13	0.22	0.079	0.054	< 0.5	
12-3-20 DOWN STREAM	0.13	0.2	0.073	0.05	< 0.5	
12-10-20 UP STREAM	0.25	0.23	< 0.2	0.14	< 0.5	
12-10-20 DOWN STREAM	0.17	0.2	< 0.2	< 0.7	< 0.5	
12-16-20 UP STREAM	0.19	0.2	0.083	0.12	< 0.5	
12-16-20 DOWN STREAM	0.13	0.16	0.078	0.094	< 0.5	
12-23-20 UP STREAM	0.15	0.16	< 0.2	0.1	< 0.5	
12-23-20 DOWN STREAM	0.13	0.11	< 0.2	< 0.7	< 0.5	
12-30-20 UP STREAM	0.21	0.22	< 0.2	< 0.7	< 0.5	
12-30-20 DOWN STREAM	0.089	< 0.2	< 0.2	< 0.7	< 0.5	
1/7/21 UP STREAM	0.29	1.5	0.22	2.1	< 0.5	
1/7/21 DOWN STREAM	0.16	0.27	0.086	0.42	< 0.5	
1/14/21 UP STREAM	0.43	0.44	< 0.2	0.23	< 0.5	
1/14/21 DOWN STREAM	0.4	0.52	0.076	0.3	< 0.5	
1-21-21 UPSTREAM	0.15	0.28	0.1	< 0.7	0.24	
1-21-21 DOWNSTREAM	0.13	0.28	0.11	0.1	< 0.5	
1-28-21 UPSTREAM	0.18	0.19	< 0.2	< 0.7	< 0.5	
1-28-21 DOWNSTREAM	0.21	0.17	< 0.2	< 0.7	< 0.5	
2-4-21 UPSTREAM	0.21	1.1	0.23	1.4	0.18	
2-4-21 DOWNSTREAM	0.23	0.29	0.25	0.29	< 1.1	
	0.23	0.29	< 0.2	< 0.7	< 0.5	
2-11-21 UPSTREAM						
2-11-21 DOWNSTREAM	0.17	< 0.2	< 0.2	< 0.7	< 0.5	
2-18-21 UPSTREAM	0.46	2.8	0.11	0.25	< 0.5	
2-18-21 DOWNSTREAM	0.31	0.42	0.13	0.45	< 0.5	
2-25-21 UPSTREAM	< 0.2	0.16	< 0.2	0.16	< 0.5	
2-25-21 DOWNSTREAM	0.13	< 0.2	0.081	0.3	< 0.5	
3-4-21 UPSTREAM	0.2	0.21	< 0.2	0.18	0.27	
3-4-21 DOWNSTREAM	0.15	0.12	< 0.2	0.16	< 0.5	
3-11-21 UPSTREAM	0.18	0.17	< 0.2	0.23	0.3	
3-11-21 DOWNSTREAM	0.18	0.22	0.23	1.0	< 0.5	
3-18-21 DOWNSTREAM	0.44	1.6	0.19	0.67	< 0.5	
3-25-21 UPSTREAM	0.17	0.32	0.85	4.1	0.53	
3-25-21 DOWNSTREAM	0.33	0.67	0.16	0.57	0.27	
4-1-21 UPSTREAM	0.22	0.17	< 0.2	< 0.7	< 0.5	
4-1-21 DOWNSTREAM	0.12	0.11	< 0.2	< 0.7	< 0.5	
4-8-21 UPSTREAM	0.096	0.12	1.5	8.0	< 0.5	
4-8-21 DOWNSTREAM	0.086	0.14	0.086	0.38	0.19	
4-15-21 UPSTREAM	0.85	0.57	0.1	0.44	< 0.5	
4-15-21 DOWNSTREAM	0.11	0.11	0.26	1.20	< 0.5	
4-22-21 UPSTREAM	0.11	< 0.2	< 0.2	< 0.7	< 0.5	
4-22-21 DOWNSTREAM	0.11	0.16	< 0.2	< 0.7	< 0.5	
4-29-21 UPSTREAM	0.14	0.34	0.11	0.32	0.26	
4-29-21 DOWNSTREAM	0.19	0.39	0.11	0.37	0.27	
5-6-21 UPSTREAM	0.086	0.15	< 0.2	< 0.7	0.38	
5-6-21 DOWNSTREAM	1.0	8.4	0.21	0.69	< 0.5	
5-13-21 UPSTREAM	< 0.2	0.36	< 012	0.19	0.34	
5-13-21 DOWNSTREAM	0.12	< 0.2	< 0.2	< 0.7	< 0.5	
5-20-2021 UPSTREAM	0.38	2.5	< 0.2	< 0.7	< 0.5	
5-20-2021 DOWNSTREAM	0.16	0.56	0.3	1.40	< 0.5	
Project Action Levels	6.2	80	230	23	20	
roject Action Levels	5.2		200		20	

Prepared by National Grid for the Businesses and Residents Located Near the Former Tidewater Facility Weekly Ambient Air Sampling Results

Sample Date			Compounds		_
	Benzene	Toluene	Ethylbenzene	Total Xylenes	Naphthalen
			(ppb v/v)		1
5-27-21 UPSTREAM	0.095	0.12	0.45	2.10	0.4
5-27-21 DOWNSTREAM	0.075	0.094	< 0.2	< 0.7	< 0.5
6-3-21 UPSTREAM	< 0.2	0.16	< 0.2	< 0.7	< 0.5
6-3-21 DOWNSTREAM	0.075	0.11	< 0.2	< 0.7	< 0.5
6-10-21 UPSTREAM	< 0.2	< 0.2	< 0.2	< 0.7	< 0.5
6-10-21 DOWNSTREAM 6-17-21 UPSTREAM	< 0.2	< 0.2 0.6	< 0.2	< 0.7	< 0.5
	0.64	0.6	0.48	0.66	0.64
6-17-21 DOWNSTREAM 6-24-21 UPSTREAM	< 0.2	0.12	< 0.2	< 0.7	< 0.5
6-24-21 DOWNSTREAM	< 0.2	0.45	0.19	0.82	< 0.5
7-1-21 UPSTREAM	1.10	7.9	0.12	0.39	< 0.7
7-1-21 DOWNSTREAM	0.13	0.74	< 0.2	0.29	< 0.7
7-8-21 UPSTREAM	< 0.2	0.29	< 0.2	0.38	0.29
7-8-21 DOWNSTREAM	< 0.2	< 0.2	< 0.2	< 0.7	< 0.5
7-15-21 UPSTREAM	0.10	0.28	< 0.2	0.32	< 0.5
7-15-21 DOWNSTREAM	0.14	0.37	0.31	1.5	< 0.5
7-22-21 UPSTREAM	0.27	0.3	< 0.2	< 0.7	< 0.5
7-22-21 DOWNSTREAM	0.30	0.33	< 0.2	< 0.7	< 0.5
7-29-21 UPSTREAM	0.22	0.26	0.1	0.56	0.19
7-29-21 DOWNSTREAM	0.099	0.23	< 0.2	< 0.7	< 0.5
8-5-21 UPSTREAM	0.70	1.2	< 0.2	0.17	< 0.5
8-5-21 DOWNSTREAM	0.310	0.53	< 0.25	< 0.88	< 0.63
8-12-21 UPSTREAM	0.19	0.18	< 0.2	< 0.7	0.2
8-12-21 DOWNSTREAM	1.2	0.7	< 0.2	0.31	< 0.5
8-19-21 UPSTREAM	0.66	6.2	1.2	3.50	< 1.6
8-19-21 DOWNSTREAM	0.21	0.24	< 0.2	0.11	< 0.5
8-26-21 UPSTREAM	0.34	0.73	0.22	0.90	0.18
8-26-21 DOWNSTREAM	0.34	0.63	0.24	0.87	0.31
9-1-21 UPSTREAM	0.17	0.34	< 0.2	< 0.7	< 0.5
9-1-21 DOWNSTREAM	0.18	0.35	< 0.2	0.19	< 0.5
9-9-21 UPSTREAM	0.12	0.22	< 0.2	0.28	< 0.5
9-9-21 DOWNSTREAM	< 0.2	0.89	< 0.2	< 0.7	0.42
9-16-21 UPSTREAM	0.14	0.26	0.11	0.31	0.3
9-16-21 DOWNSTREAM	0.11	0.26	< 0.2	0.28	< 0.5
9-23-21 UPSTREAM	< 0.2	0.12	< 0.2	< 0.7	< 0.5
9-23-21 DOWNSTREAM	< 0.2	0.12	< 0.2	< 0.7	< 0.5
9-30-21 UPSTREAM	0.17	0.37	0.23	0.66	< 0.51
9-30-21 DOWNSTREAM	0.086	0.21	< 0.2	< 0.7	< 0.5
10-7-21 UPSTREAM	0.24	0.55	0.14	0.41	< 0.5
10-7-21 DOWNSTREAM	< 0.2	0.42	0.11	0.16	< 0.5
10-14-21 UPSTREAM	0.19	0.40	< 0.2	< 0.7	< 0.5
10-14-21 DOWNSTREAM	0.34	0.89	0.23	0.75	< 0.5
10-22-21 UPWIND	0.14	0.32	< 0.2	< 0.7	< 0.5
10-22-21 DOWNWIND	0.13	0.39	< 0.2	0.43	< 0.5
10-28-21 UPWIND	0.41	0.14	0.46	0.10	< 0.5
10-28-21 DOWNWIND	0.18	0.43	< 0.2	< 0.70	< 0.5
11-4-2021 UPWIND	0.20	0.31	< 0.2	< 0.70	< 0.5
11-4-2021 DOWNWIND	0.14	0.23	< 0.2	< 0.7	< 0.5
11-11-21 UPWIND	0.23	0.45	0.17	0.51	0.35
11-11-21 DOWNWIND	0.31	0.69	0.18	0.56	< 0.5
11-18-21 DOWNWIND	0.14	0.29	< 0.2	< 0.7	< 0.5
11-18-2021 UPWIND	0.29	0.54	0.32	0.26	2.4
11-23-21 DOWNWIND	0.13	0.24	< 0.2	0.33	< 0.5
11-23-21 UPWIND	0.27	1.0	< 0.2	0.30	0.23
12-02-21 DOWNWIND	0.28	0.82	0.22	1.0	0.95
12-02-21 UPWIND	0.36	0.67	< 0.2	0.42	< 0.5
12-9-21 DOWNWIND	0.17	0.27	< 0.2	< 0.7	< 0.5
12-9-21 UPWIND	0.18	0.39	0.13	0.43	< 0.5
Project Action Levels	6.2	80	230	23	20

Notes:

1. The Project Action Levels are consistent with the Air Quality Monitoring Plan developed for the Site.

2. Air samples are collected in stainless steel summa canisters over an approximately 8-hour period.

3. Air samples are analyzed by EuroFins TestAmerica of Burlington, VT.

4. Results and action levels are listed in parts per billion volume/volume (ppb v/v).

5. An upstream ambient air sample was not collected on March 18, 2021 due to a problem with the sampling equipment.

Prepared by National Grid for the Businesses and Residents Located Near the Former Tidewater Facility Weekly Ambient Air Sampling Results

Sample Date	Compounds					
	Benzene	Toluene	Ethylbenzene	Total Xylenes	Naphthalene	
	(ppb v/v)					
12-16-21 DOWNWIND	0.15	0.21	< 0.2	0.38	0.89	
12-16-21 UPWIND	0.13	0.16	< 0.2	< 0.7	< 0.5	
12-22-21 DOWNWIND	0.27	0.39	< 0.2	< 0.7	< 0.5	
12-22-21 UPWIND	0.29	0.47	0.12	< 0.5	< 0.5	
12-29-21 UPWIND	0.19	0.28	< 0.2	< 0.7	< 0.5	
12-29-21 DOWNWIND	0.26	0.53	0.19	1.0	< 0.5	
01-05-2022 UPWIND	0.28	0.38	0.14	0.38	0.2	
01-05-2022 DOWNWIND	0.40	1.10	0.16	0.5	0.71	
1-13-22 UPWIND	0.49	0.91	0.15	0.59	< 0.5	
1-13-22 DOWNWIND	0.83	1.40	0.19	0.79	< 0.5	
1-20-22 DOWNWIND	0.18	0.32	0.11	0.34	0.17	
1-20-22 UPWIND	0.14	1.40	< 0.2	< 0.7	<0.5	
UPWIND 012722	0.24	0.26	< 0.2	< 0.7	< 0.5	
DOWNWIND 012722	0.30	1.0	< 0.2	0.4	< 0.5	
2/3/22 UPWIND	0.27	0.50	0.1	0.28	< 0.5	
2/3/22 DOWNWIND	0.30	0.49	0.12	0.46	0.22	
2-10-22 UPWIND	0.17	0.27	< 0.2	< 0.7	< 0.5	
2-10-22 DOWNWIND	0.19	0.22	< 0.2	< 0.7	< 0.5	
2-17-22 UPWIND	< 0.2	0.11	< 0.2	< 0.7	< 0.5	
2-17-22 DOWNWIND	0.18	0.66	0.26	1.5	1.1	
Project Action Levels	6.2	80	230	23	20	

Notes:

1. The Project Action Levels are consistent with the Air Quality Monitoring Plan developed for the Site.

2. Air samples are collected in stainless steel summa canisters over an approximately 8-hour period.

3. Air samples are analyzed by EuroFins TestAmerica of Burlington, VT.

4. Results and action levels are listed in parts per billion volume/volume (ppb v/v).

5. An upstream ambient air sample was not collected on March 18, 2021 due to a problem with the sampling equipment.