

# GZA GeoEnvironmental, Inc.

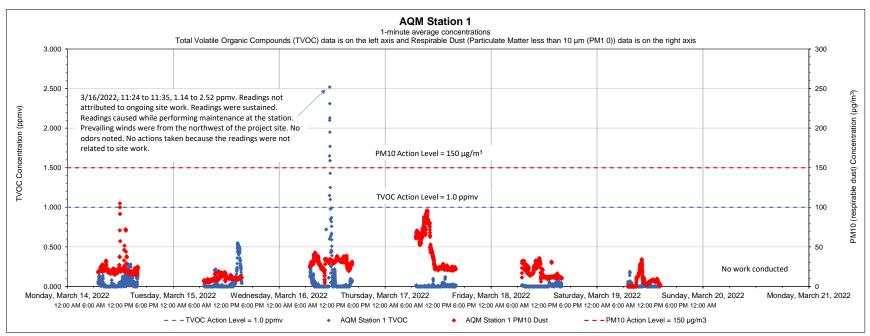
188 Valley Street, Suite 300

Provid	dence.	Rhode Island 02909			Date	e: 03/21/2022	Job N	<b>No.</b> 03.0033554.04	
		10 (fax) 401.751.8613			Atte	ntion: Mr. Joseph M	lartella		
.01.		10 (10x) 401.731.0013				•			
To:	Rhod	de Island Department of Envi	ironmenta	l Management	Re: Liquefaction Facility Project				
	Office of Land Revitalization and Sustainable Materials					STRAP Perimeter Air		onitoring (AOM)	
		agement			-	121 Terminal Road/			
	235 Promenade Street					Providence, Rhode I		Wende	
	Providence, Rhode Island 02908					Site Remediation Fil		1157	
					<del>-</del>	Site Kemediation in	10. 3N-28	-1132	
	-				_				
Ne ar	e send	ding you:							
		Shop Drawings	Х	Attached		Change Order		Samples	
				_	<u> </u>				
	(	Copy of Letter		Prints		Plans		Specifications	
		Under Separate Cover, the fo	ollowing It	ems:		via:			
low S	hipped	l:							
	X Vi	a Email		Courier	F	Regular Mail		Hand Delivered/Picked Up	
	·								
	ription	Monitoring (AQM) Results –							
Week	AC AC	QM Station 2 Graph AC	QM Station QM Station QM Station	n 4 Graph n 5 Graph	2022, 03,	10, 2022 and 03, 13, 1	2022)		
THESE	ARE TE	RANSMITTED as Checked Be	low:						
		Approval		oproved as Submitt	ted	Resubmit C	Copies for Ap	pproval	
Х	_	Your Use		oproved as Noted			ies for Distr		
	_	eguested		eturned for Correct	tions		rected Print		
	_	Review and Comment						ER LOAN TO US	
		BIDS DUE:							
	101	DIDS DOL.							
Comm	ents:								
Сору	To:	Amy Willoughby - Nation			Sign				
		William Howard - National Grid LNG LLC				Project Ma	nager		
		Drew Shelby – National G							
		Nikki Shattuck – National Grid LNG LLC							

**TRANSMITTAL** 

STRAP Perimeter Air Quality Monitoring (AQM)

121 Terminal Road / 642 Allens Avenue, Providence, Rhode Island



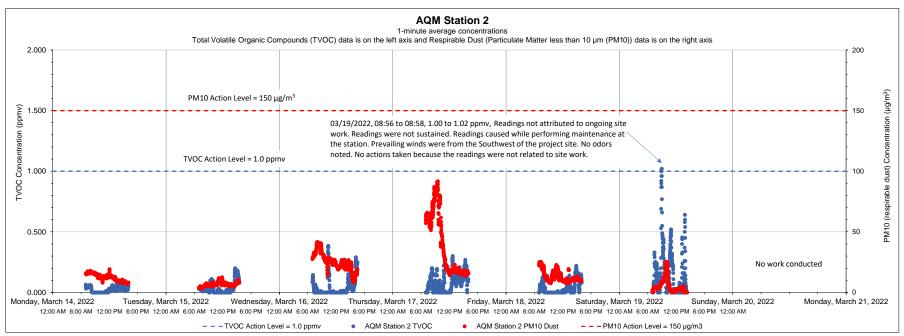
Date	Time	Constituent	Observed Range of Sustained Readings	Response Actions Performed			
3/16/2022	11:24 to 11:35	TVOC	1.14 to 2.52 ppmv	No action taken because readings were not related to site work.			
Equipment N	Equipment Notes						
None	one						

Data Summary Statistics					
TVOCs average concentration	0.04	ppm			
TVOCs maximum concentration	2.52	ppm			
TVOCs action level	1	ppm			
PM10 average concentration	22.20	μg/m³			
PM10 maximum concentration	105.04	μg/m³			
PM10 action level	150	μg/m³			

- 1) Transient readings were conducted over a one minute time period. A reading is sustained if it is held for over a five minute time period.
- 2) The location of each AQM Station is presented on the attached summary figure.
- 3) Air quality monitoring performed in accordance with the May 12, 2017 Short Term Response Action Plan (STRAP), the October 11, 2017 STRAP Addendum (including Attachment N Clarifications to the Proposed Air Monitoring Program for STRAP Activities) and the October 27, 2017 Short Term Response Action Approval Letter issued by RIDEM. Monitoring conducted during active STRAP activities.

STRAP Perimeter Air Quality Monitoring (AQM)

121 Terminal Road / 642 Allens Avenue, Providence, Rhode Island



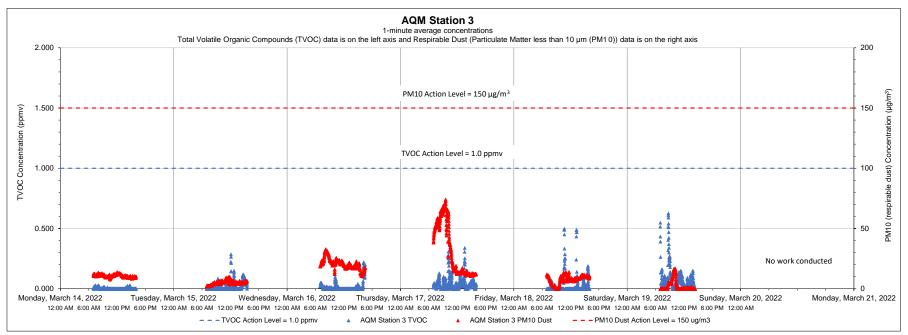
Date	Time	Constituent	Observed Range of Sustained Readings	Response Actions Performed			
None							
Equipment N	lotes						
None	lone						

Data Summary Statistics						
TVOCs average concentration	0.06	ppm				
TVOCs maximum concentration	1.02	ppm				
TVOCs action level	1	ppm				
PM10 average concentration	17.26	μg/m³				
PM10 maximum concentration	91.77	μg/m³				
PM10 action level	150	μg/m³				

- 1) Transient readings were conducted over a one minute time period. A reading is sustained if it is held for over a five minute time period.
- 2) The location of each AQM Station is presented on the attached summary figure.
- 3) Air quality monitoring performed in accordance with the May 12, 2017 Short Term Response Action Plan (STRAP), the October 11, 2017 STRAP Addendum (including Attachment N Clarifications to the Proposed Air Monitoring Program for STRAP Activities) and the October 27, 2017 Short Term Response Action Approval Letter issued by RIDEM. Monitoring conducted during active STRAP activities.

STRAP Perimeter Air Quality Monitoring (AQM)

121 Terminal Road / 642 Allens Avenue, Providence, Rhode Island



Date	Time	Constituent	Observed Range of Sustained Readings	Response Actions Performed		
None						
Equipment	Notes					
None	one					

Data Summary Statistics							
TVOCs average concentration	0.03	ppm					
TVOCs maximum concentration	0.63	ppm					
TVOCs action level	1	ppm					
PM10 average concentration	13.41	μg/m³					
PM10 maximum concentration	74.07	μg/m³					
PM10 action level	150	μg/m³					

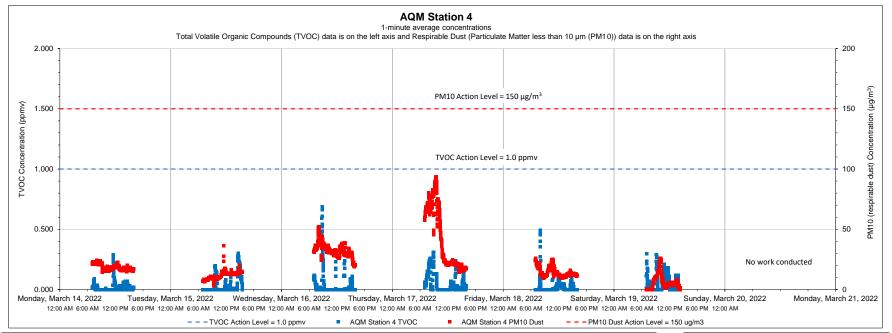
<sup>1)</sup> Transient readings were conducted over a one minute time period. A reading is sustained if it is held for over a five minute time period.

<sup>2)</sup> The location of each AQM Station is presented on the attached summary figure.

<sup>3)</sup> Air quality monitoring performed in accordance with the May 12, 2017 Short Term Response Action Plan (STRAP), the October 11, 2017 STRAP Addendum (including Attachment N - Clarifications to the Proposed Air Monitoring Program for STRAP Activities) and the October 27, 2017 Short Term Response Action Approval Letter issued by RIDEM. Monitoring conducted during active STRAP activities.

STRAP Perimeter Air Quality Monitoring (AQM)

121 Terminal Road / 642 Allens Avenue, Providence, Rhode Island



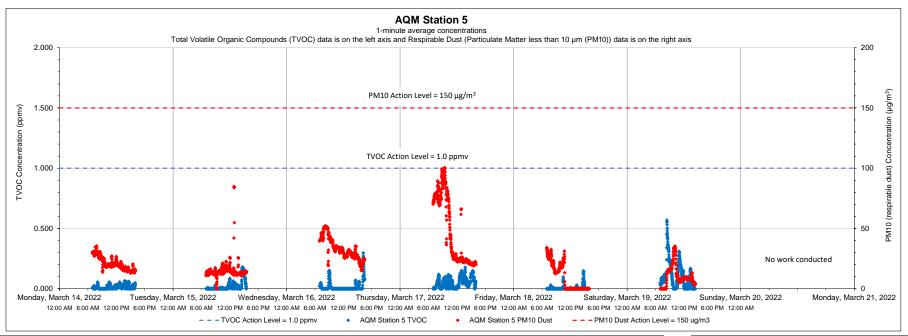
Date	Time	Constituent	Observed Range of Sustained Readings	Response Actions Performed			
None							
Equipment N	Equipment Notes						
None	None						

Data Summary Statistics						
TVOCs average concentration	0.03	ppm				
TVOCs maximum concentration	0.69	ppm				
TVOCs action level	1	ppm				
PM10 average concentration	21.03	μg/m³				
PM10 maximum concentration	93.41	μg/m³				
PM10 action level	150	μg/m³				

- 1) Transient readings were conducted over a one minute time period. A reading is sustained if it is held for over a five minute time period.
- 2) The location of each AQM Station is presented on the attached summary figure.
- 3) Air quality monitoring performed in accordance with the May 12, 2017 Short Term Response Action Plan (STRAP), the October 11, 2017 STRAP Addendum (including Attachment N Clarifications to the Proposed Air Monitoring Program for STRAP Activities) and the October 27, 2017 Short Term Response Action Approval Letter issued by RIDEM. Monitoring conducted during active STRAP activities.

STRAP Perimeter Air Quality Monitoring (AQM)

121 Terminal Road / 642 Allens Avenue, Providence, Rhode Island



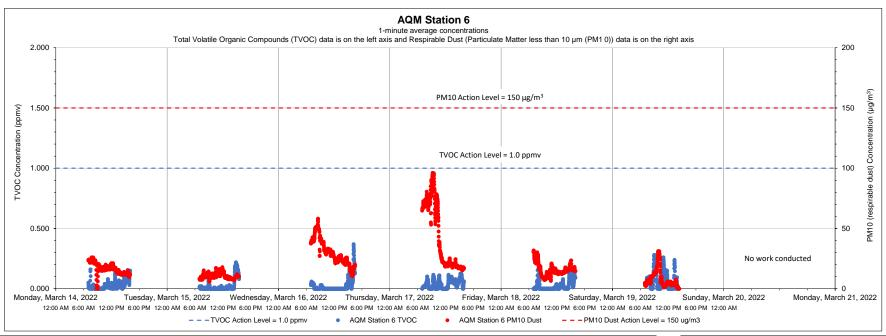
Date	Time	Constituent	Observed Range of Sustained Readings	Response Actions Performed		
None						
Equipme	nt Notes					
None	lone					

Data Summary Statistics					
TVOCs average concentration	0.03	ppm			
TVOCs maximum concentration	0.57	ppm			
TVOCs action level	1	ppm			
PM10 average concentration	22.70	μg/m³			
PM10 maximum concentration	100.56	μg/m³			
PM10 action level	150	μg/m³			

- 1) Transient readings were conducted over a one minute time period. A reading is sustained if it is held for over a five minute time period.
- 2) The location of each AQM Station is presented on the attached summary figure.
- 3) Air quality monitoring performed in accordance with the May 12, 2017 Short Term Response Action Plan (STRAP), the October 11, 2017 STRAP Addendum (including Attachment N Clarifications to the Proposed Air Monitoring Program for STRAP Activities) and the October 27, 2017 Short Term Response Action Approval Letter issued by RIDEM. Monitoring conducted during active STRAP activities.

STRAP Perimeter Air Quality Monitoring (AQM)

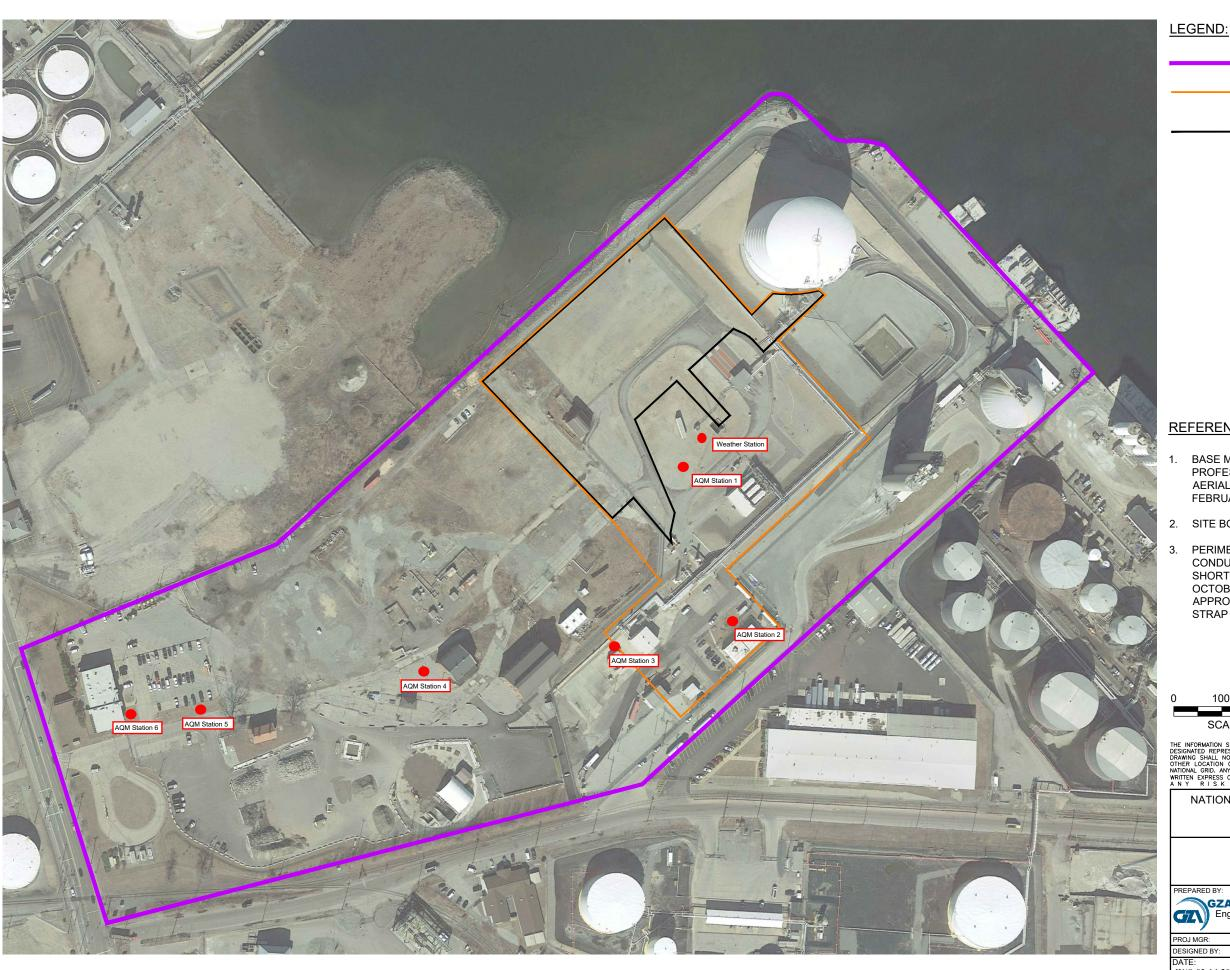
121 Terminal Road / 642 Allens Avenue, Providence, Rhode Island



Date	Time	Constituent	Observed Range of Sustained Readings	Response Actions Performed			
None							
<b>Equipment N</b>	Equipment Notes						
None							

Data Summary Statistics		
TVOCs average concentration	0.03	ppm
TVOCs maximum concentration	0.37	ppm
TVOCs action level	1	ppm
PM10 average concentration	20.82	μg/m³
PM10 maximum concentration	96.17	μg/m³
PM10 action level	150	μg/m³

- 1) Transient readings were conducted over a one minute time period. A reading is sustained if it is held for over a five minute time period.
- 2) The location of each AQM Station is presented on the attached summary figure.
- 3) Air quality monitoring performed in accordance with the May 12, 2017 Short Term Response Action Plan (STRAP), the October 11, 2017 STRAP Addendum (including Attachment N Clarifications to the Proposed Air Monitoring Program for STRAP Activities) and the October 27, 2017 Short Term Response Action Approval Letter issued by RIDEM. Monitoring conducted during active STRAP activities.



642 ALLENS AVENUE FORMER MGP SITE

PROJECT WORK SITE

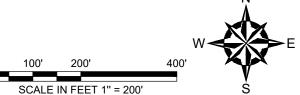
STRAP AREA (LIMITS OF GROUNDWATER AND SOIL DISTURBANCE)

AIR QUALITY MONITORING (AQM)

STATION

## REFERENCE NOTES:

- BASE MAP DEVELOPED FROM A GOOGLE
   PROFESSIONAL ELECTRONIC IMAGE FILE. DIGITAL
   AERIAL ORTHOPHOTOGRAPHY WAS PUBLISHED IN
   FEBRUARY 2018.
- 2. SITE BOUNDARIES ARE APPROXIMATE.
- 3. PERIMETER AIR MONITORING PROGRAM
  CONDUCTED AS DESCRIBED IN THE MAY 12, 2017
  SHORT TERM RESPONSE ACTION PLAN (STRAP) AND
  OCTOBER 11, 2017 STRAP ADDENDUM, WHICH WERE
  APPROVED BY RIDEM WITH THE OCTOBER 27, 2017
  STRAP APPROVAL.



THE INFORMATION SHOWN ON THE DRAWING IS SOLELY FOR USE BY NATIONAL GRID OR THE NATIONAL GRID'S DESIGNATED REPRESENTATIVE FOR THE SPECIFIC PROJECT AND LOCATION IDENTIFIED ON THE DRAWING. THE DRAWING THE DRAWING THE DRAWING THE DRAWING THE USE AT ANY OTHER LOCATION OR FOR ANY OTHER PURPOSE WITHOUT THE PRIOR WRITTEN CONSENT OF 62A AND ANTONAL GRID, ANY TRANSFER, REUSE, OR MODIFICATION TO THE DRAWING BY OTHERS, WITHOUT THE PRIOR WRITTEN EXPRESS CONSENT OF 62A AND NATIONAL GRID, WILL BE AT THE USER'S SOLE RISK AND WITHOUT ANY R IS K OR LIABLY LITY OF 62A AND NATIONAL GRID.

NATIONAL GRID FIELDS POINT LIQUEFACTION PROJECT 642 ALLENS AVENUE PROVIDENCE, RHODE ISLAND

Summary Figure Week of 03-14-2022

PREPARED BY:		PREPARED FOR:	
GZA GeoEnvironmental, Inc. Engineers and Scientists www.gza.com		national <b>grid</b>	
PROJ MGR: SDN	REVIEWED BY: MSK	CHECKED BY: MSK	FIGURE
DESIGNED BY: SDN	DRAWN BY: LDT	SCALE: AS NOTED	1
DATE:	PROJECT NO.	REVISION NO.	] <u> </u>
W/O 03-14-2022	33554.04	0	SHEET NO.