

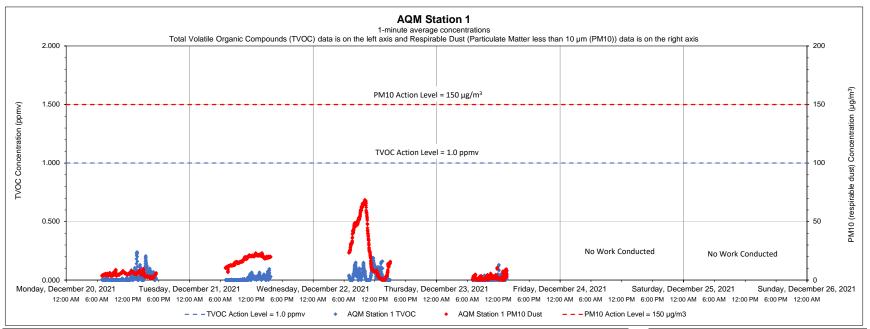
GZA GeoEnvironmental, Inc.

188 Valley Street, Suite 300

rovic	lence,	Rhode Island 02909			Date: 12/	/2//2021	JOD NO. 03.0033554.04
		0 (fax) 401.751.8613			Attention	: Mr. Joseph Martella	
		. ,					
To:	Rhod	le Island Department of Envi	ronmental	Management	Re: Lique	faction Facility Project	t
	Office	e of Land Revitalization and	Sustainabl	e Materials	STRA	P Perimeter Air Qualit	y Monitoring (AQM)
	Mana	agement			121 T	erminal Road/ 642 All	lens Avenue
	235 F	Promenade Street			Provi	dence, Rhode Island	
	Provi	idence, Rhode Island 02908			Site R	Remediation File No. SI	R-28-1152
Ve ar	e send	ding you:					
	9	Shop Drawings	Χ	Attached	Chan	nge Order	Samples
				_			
	(Copy of Letter		Prints	Plans	S	Specifications
	ι	Under Separate Cover, the fo	ollowing Ite	ems:	via:		
low S	hipped	:				_	
	X Via	a Email		Courier	Regula	r Mail	Hand Delivered/Picked Up
_							
	ription	Monitoring (AQM) Results –					
		/20/2021 (12/20/2021, 12/2	1/2021 12	1/22/2021 and 12/	23/2021)		
VVCCI			QM Station		23/2021)		
			QM Station				
			QM Station				
	Su	mmary Figure					
HESE		RANSMITTED as Checked Be			1	Describerate Control for	A
	_	Approval		proved as Submitt	ea	Resubmit Copies for Approval	
Х	_	Your Use		proved as Noted		Submit Copies for Distribution	
	_	equested	Re	turned for Correcti	ons	Return Corrected Prints	
	For Review and Comment				PRINTS RETURNED	AFTER LOAN TO US	
	FOR	BIDS DUE:					
omm	ents:						
_							
Сору То:		Amy Willoughby - Nationa	al Grid I NO	G LLC	Signed:	Sara Haunt, P.F	
Сору	То:	Amy Willoughby - Nationa William Howard - Nationa			Signed:	Sara Haupt, P.E. Project Manager	

TRANSMITTAL

Liquefaction Facility Project STRAP Perimeter Air Quality Monitoring (AQM)
121 Terminal Road / 642 Allens Avenue, Providence, Rhode Island



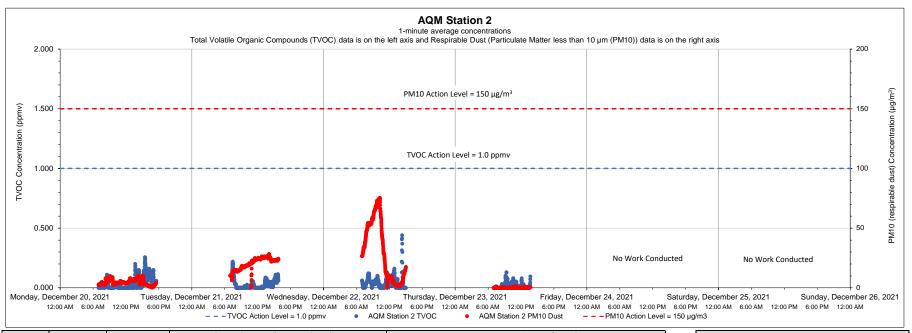
Date	Time	Constituent	Observed Range of Sustained Readings	Response Actions Performed				
None								
Equipment	Equipment Notes							
None	one							

Data Summary Statistics						
TVOCs average concentration	0.02	ppm				
TVOCs maximum concentration	0.24	ppm				
TVOCs action level	1	ppm				
PM10 average concentration	12.88	μg/m³				
PM10 maximum concentration	68.54	μg/m³				
PM10 action level	150	μg/m³				

- 1) Transient readings were conducted over a one minute time period. A reading is sustained if it is held for over a five minute time period.
- 2) The location of each AQM Station is presented on the attached summary figure.
- 3) Air quality monitoring performed in accordance with the May 12, 2017 Short Term Response Action Plan (STRAP), the October 11, 2017 STRAP Addendum (including Attachment N Clarifications to the Proposed Air Monitoring Program for STRAP Activities) and the October 27, 2017 Short Term Response Action Approval Letter issued by RIDEM. Monitoring conducted during active STRAP activities.

Liquefaction Facility Project -

STRAP Perimeter Air Quality Monitoring (AQM)
121 Terminal Road / 642 Allens Avenue, Providence, Rhode Island



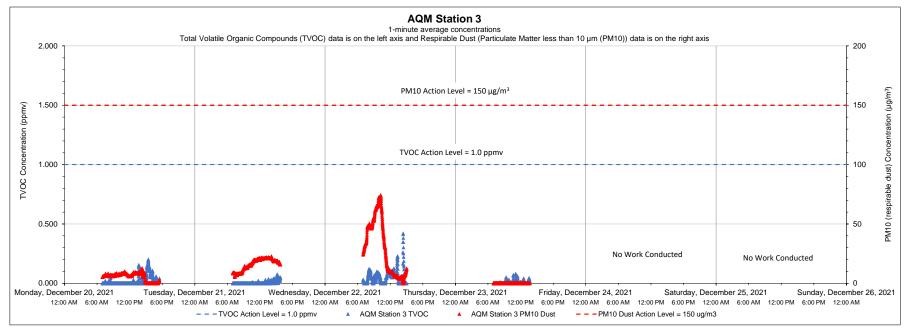
Date	Time	Constituent	Observed Range of Sustained Readings	Response Actions Performed
None				
Equipment I	Notes			
None				

Data Summary Statistics							
TVOCs average concentration	0.03	ppm					
TVOCs maximum concentration	0.44	ppm					
TVOCs action level	1	ppm					
PM10 average concentration	13.92	μg/m³					
PM10 maximum concentration	75.35	μg/m³					
PM10 action level	150	μg/m³					

- 1) Transient readings were conducted over a one minute time period. A reading is sustained if it is held for over a five minute time period.
- 2) The location of each AQM Station is presented on the attached summary figure.
- 3) Air quality monitoring performed in accordance with the May 12, 2017 Short Term Response Action Plan (STRAP), the October 11, 2017 STRAP Addendum (including Attachment N Clarifications to the Proposed Air Monitoring Program for STRAP Activities) and the October 27, 2017 Short Term Response Action Approval Letter issued by RIDEM. Monitoring conducted during active STRAP activities.

Liquefaction Facility Project -STRAP Perimeter Air Quality Monitoring (AQM)

121 Terminal Road / 642 Allens Avenue, Providence, Rhode Island



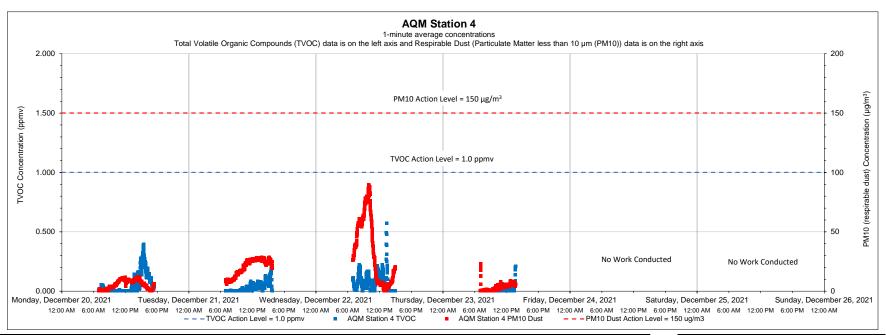
Date	Time	Constituent	Observed Range of Sustained Readings	Response Actions Performed				
None	None							
Equipment	Equipment Notes							
None	one							

Data Summary Statistics						
TVOCs average concentration	0.02	ppm				
TVOCs maximum concentration	0.42	ppm				
TVOCs action level	1	ppm				
PM10 average concentration	12.94	μg/m³				
PM10 maximum concentration	74.16	μg/m³				
PM10 action level	150	μg/m³				

- 1) Transient readings were conducted over a one minute time period. A reading is sustained if it is held for over a five minute time period.
- 2) The location of each AQM Station is presented on the attached summary figure.
- 3) Air quality monitoring performed in accordance with the May 12, 2017 Short Term Response Action Plan (STRAP), the October 11, 2017 STRAP Addendum (including Attachment N Clarifications to the Proposed Air Monitoring Program for STRAP Activities) and the October 27, 2017 Short Term Response Action Approval Letter issued by RIDEM. Monitoring conducted during active STRAP activities.

Liquefaction Facility Project -STRAP Perimeter Air Quality Monitoring (AQM)

121 Terminal Road / 642 Allens Avenue, Providence, Rhode Island

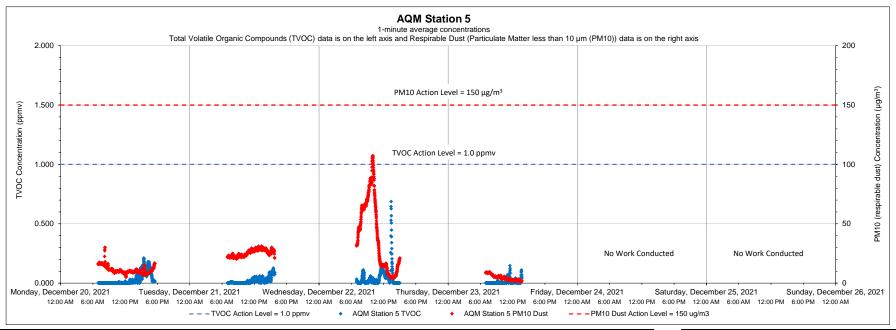


Date	Time	Constituent	Observed Range of Sustained Readings	Response Actions Performed					
None									
Equipmen	Equipment Notes								
None	one								

Data Summary Statistics							
TVOCs average concentration	0.04	ppm					
TVOCs maximum concentration	0.57	ppm					
TVOCs action level	1	ppm					
PM10 average concentration	15.17	μg/m³					
PM10 maximum concentration		μg/m³					
PM10 action level	150	μg/m³					

- 1) Transient readings were conducted over a one minute time period. A reading is sustained if it is held for over a five minute time period.
- 2) The location of each AQM Station is presented on the attached summary figure.
- 3) Air quality monitoring performed in accordance with the May 12, 2017 Short Term Response Action Plan (STRAP), the October 11, 2017 STRAP Addendum (including Attachment N Clarifications to the Proposed Air Monitoring Program for STRAP Activities) and the October 27, 2017 Short Term Response Action Approval Letter issued by RIDEM. Monitoring conducted during active STRAP activities.

Liquefaction Facility Project STRAP Perimeter Air Quality Monitoring (AQM)
121 Terminal Road / 642 Allens Avenue, Providence, Rhode Island

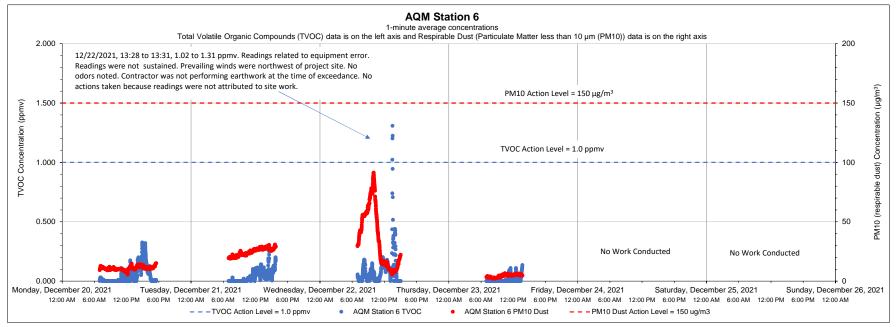


Date	Time	Constituent	Observed Range of Sustained Readings	Response Actions Performed				
None	None							
Equipment	Equipment Notes							
None	None							

Data Summary Statistics							
TVOCs average concentration	0.03	ppm					
TVOCs maximum concentration	0.69	ppm					
TVOCs action level	1	ppm					
PM10 average concentration	19.89	μg/m³					
PM10 maximum concentration	107.16	μg/m³					
PM10 action level	150	μg/m³					

- 1) Transient readings were conducted over a one minute time period. A reading is sustained if it is held for over a five minute time period.
- 2) The location of each AQM Station is presented on the attached summary figure.
- 3) Air quality monitoring performed in accordance with the May 12, 2017 Short Term Response Action Plan (STRAP), the October 11, 2017 STRAP Addendum (including Attachment N Clarifications to the Proposed Air Monitoring Program for STRAP Activities) and the October 27, 2017 Short Term Response Action Approval Letter issued by RIDEM. Monitoring conducted during active STRAP activities.

Liquefaction Facility Project STRAP Perimeter Air Quality Monitoring (AQM)
121 Terminal Road / 642 Allens Avenue, Providence, Rhode Island



Date	Time	Constituent	Observed Range of Sustained Readings	Response Actions Performed				
None	None							
Equipment N	Equipment Notes							
None	√one							

Data Summary Statistics								
TVOCs average concentration	0.05	ppm						
TVOCs maximum concentration	1.31	ppm						
TVOCs action level	1	ppm						
PM10 average concentration	18.93	μg/m³						
PM10 maximum concentration		μg/m³						
PM10 action level	150	μg/m³						

- 1) Transient readings were conducted over a one minute time period. A reading is sustained if it is held for over a five minute time period.
- 2) The location of each AQM Station is presented on the attached summary figure.
- 3) Air quality monitoring performed in accordance with the May 12, 2017 Short Term Response Action Plan (STRAP), the October 11, 2017 STRAP Addendum (including Attachment N Clarifications to the Proposed Air Monitoring Program for STRAP Activities) and the October 27, 2017 Short Term Response Action Approval Letter issued by RIDEM. Monitoring conducted during active STRAP activities.



642 ALLENS AVENUE FORMER MGP SITE

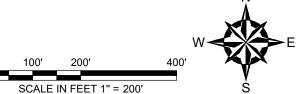
PROJECT WORK SITE

STRAP AREA (LIMITS OF GROUNDWATER AND SOIL DISTURBANCE)

AIR QUALITY MONITORING (AQM) STATION

REFERENCE NOTES:

- BASE MAP DEVELOPED FROM A GOOGLE
 PROFESSIONAL ELECTRONIC IMAGE FILE. DIGITAL
 AERIAL ORTHOPHOTOGRAPHY WAS PUBLISHED IN
 FEBRUARY 2018.
- 2. SITE BOUNDARIES ARE APPROXIMATE.
- 3. PERIMETER AIR MONITORING PROGRAM CONDUCTED AS DESCRIBED IN THE MAY 12, 2017 SHORT TERM RESPONSE ACTION PLAN (STRAP) AND OCTOBER 11, 2017 STRAP ADDENDUM, WHICH WERE APPROVED BY RIDEM WITH THE OCTOBER 27, 2017 STRAP APPROVAL.



NATIONAL GRID LIQUEFACTION FACILITY PERIMETER AIR MONITORING PROGRAM PROVIDENCE, RHODE ISLAND

> Summary Figure Week of 12-20-2021

	GZA GeoEnvironmental, Inc. Engineers and Scientists www.gza.com			PREPARED FOR:			
				national grid			
	PROJ MGR:	SDN	REVIEWED BY:	MSK	CHECKED BY:	MSK	FIGURE
	DESIGNED BY:	SDN	DRAWN BY:	LDT	SCALE: A	S NOTED	4
	DATE:	PROJECT NO.		REVISION NO.		1	
	W/O 12-20-2021		33554.04		0		SHEET NO.