

GZA GeoEnvironmental, Inc.

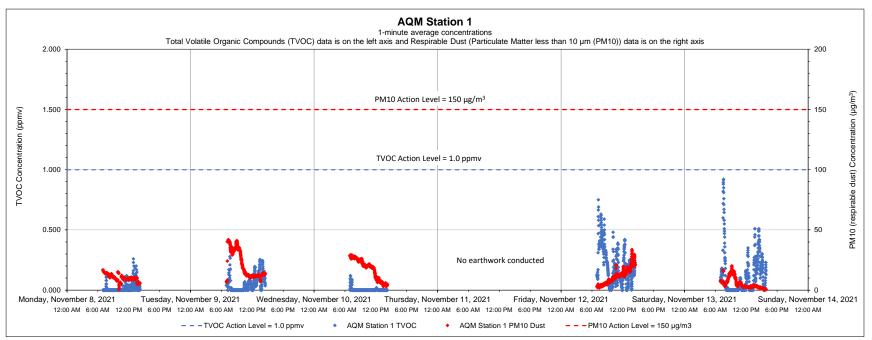
188 Valley Street, Suite 300

rovio	dence.	Rhode Island 02909			Date: 11	/15/2021	Job No.	03.0033554.04	
		0 (fax) 401.751.8613			Attention	n: Mr. Joseph Martel	la		
					_				
					_				
To:	Rhod	e Island Department of En	vironmental	Management	Re: Liquefaction Facility Project				
		e of Land Revitalization and		_	STRAP Perimeter Air Quality Monitoring (AQM)				
	Mana	agement		_	Terminal Road/ 642				
		Promenade Street		_	idence, Rhode Island				
	Provi	dence, Rhode Island 02908	}			Remediation File No)	
	-								
Ne ar	e send	ling you:							
		Shop Drawings	Х	Attached	Cha	nge Order	S	amples	
				1					
		Copy of Letter		Prints	Plan	ıs	S	pecifications	
					<u> </u>				
	ι	Jnder Separate Cover, the	following Ite	ems:	via:				
low S	hipped:								
	X Via	a Email		Courier	Regul	ar Mail	Har	nd Delivered/Picked Up	
	ription	Nonitoring (AQM) Results -							
Weel	AC AC	QM Station 2 Graph A QM Station 3 Graph A	09/2021, 11 QM Station QM Station QM Station	4 Graph 5 Graph	/2021, and 11/1	3/2021)			
	Su	mmary Figure							
LUESE	ADE TO	RANSMITTED as Checked B	alovu						
ПЕЗЕ		Approval		proved as Submit	ted	Resubmit Conie	s for Annroy	ادر	
Х	_	our Use		proved as Noted	iteu		Resubmit Copies for Approval		
٨	_			turned for Correc	tions		Submit Copies for Distribution		
	_	equested Review and Comment	, ne	turned for correc	LUUIS	Return Corrected Prints PRINTS RETURNED AFTER LOAN TO US		AN TO LIC	
	_					PRINTS RETURN	ED AFIER LO	JAN 10 03	
	FOR	BIDS DUE:							
٠									
Comm	ents:								
Сору	то:	Amy Willoughby - Natio	nal Grid LNG	G LLC	Signed:	Sara Haupt, P.E.			
		William Howard - Nation				Project Manage			

TRANSMITTAL

STRAP Perimeter Air Quality Monitoring (AQM)

121 Terminal Road / 642 Allens Avenue, Providence, Rhode Island



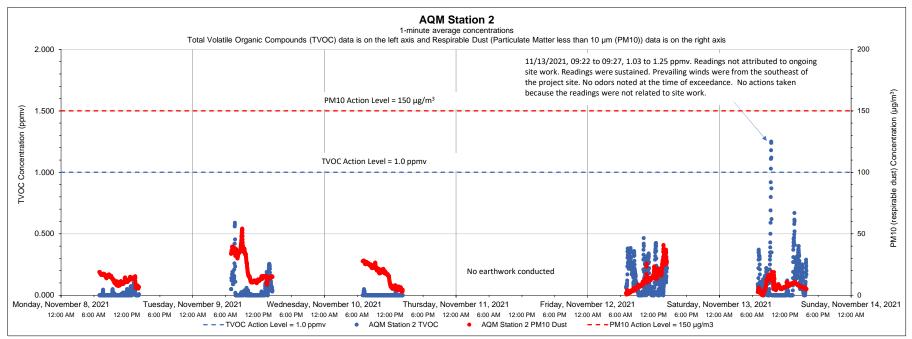
Date	Time	Constituent	Observed Range of Sustained Readings	Response Actions Performed				
None	None							
Equipment I	Equipment Notes							
None	None							

Data Summary Statistics							
TVOCs average concentration	0.08	ppm					
TVOCs maximum concentration	0.92	ppm					
TVOCs action level	1	ppm					
PM10 average concentration	12.83	μg/m³					
PM10 maximum concentration	41.69	μg/m²					
PM10 action level	150	μg/m³					

- 1) Transient readings were conducted over a one minute time period. A reading is sustained if it is held for over a five minute time period.
- 2) The location of each AQM Station is presented on the attached summary figure.
- 3) Air quality monitoring performed in accordance with the May 12, 2017 Short Term Response Action Plan (STRAP), the October 11, 2017 STRAP Addendum (including Attachment N Clarifications to the Proposed Air Monitoring Program for STRAP Activities) and the October 27, 2017 Short Term Response Action Approval Letter issued by RIDEM. Monitoring conducted during active STRAP activities.

STRAP Perimeter Air Quality Monitoring (AQM)

121 Terminal Road / 642 Allens Avenue, Providence, Rhode Island



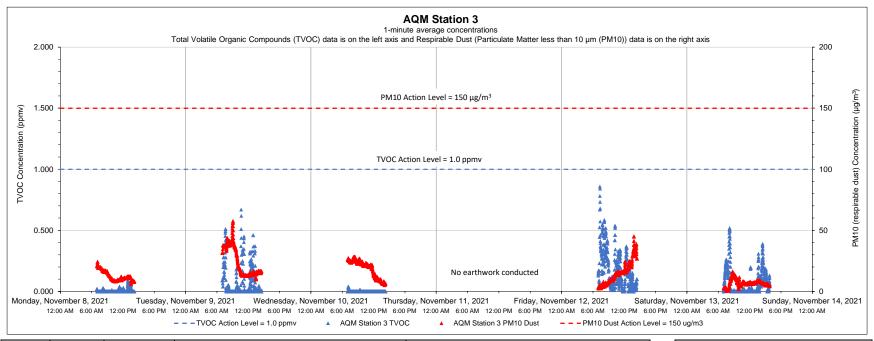
Date	Time	Constituent	Observed Range of Sustained Readings	Response Actions Performed		
11/13/2021	09:22 to 09:27	TVOC	1.03 to 1.25 ppmv	No actions taken because the readings were not related to site work		
Equipment N	quipment Notes					
None	one					

Data Summary Statistics						
TVOCs average concentration	0.06	ppm				
TVOCs maximum concentration	1.25	ppm				
TVOCs action level	1	ppm				
PM10 average concentration	14.22	μg/m³				
PM10 maximum concentration	54.25	μg/m³				
PM10 action level	150	μg/m³				

- 1) Transient readings were conducted over a one minute time period. A reading is sustained if it is held for over a five minute time period.
- 2) The location of each AQM Station is presented on the attached summary figure.
- 3) Air quality monitoring performed in accordance with the May 12, 2017 Short Term Response Action Plan (STRAP), the October 11, 2017 STRAP Addendum (including Attachment N Clarifications to the Proposed Air Monitoring Program for STRAP Activities) and the October 27, 2017 Short Term Response Action Approval Letter issued by RIDEM. Monitoring conducted during active STRAP activities.

Liquefaction Facility Project -STRAP Perimeter Air Quality Monitoring (AQM)

121 Terminal Road / 642 Allens Avenue, Providence, Rhode Island



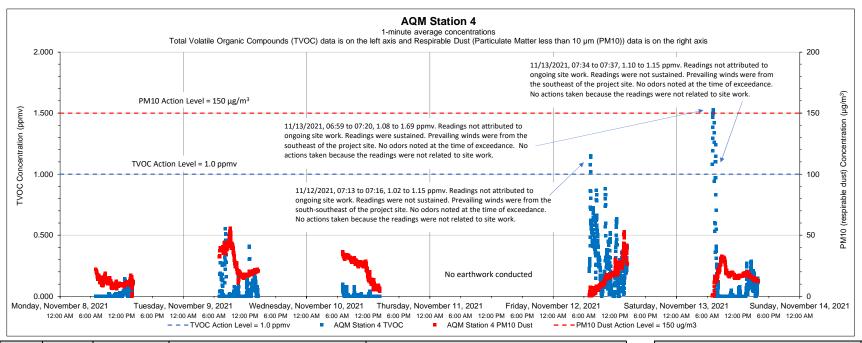
Date	Time	Constituent	Observed Range of Sustained Readings	Response Actions Performed				
None	None							
Equipment N	Equipment Notes							
None	None							

Data Summary Statistics						
TVOCs average concentration	0.06	ppm				
TVOCs maximum concentration	0.86	ppm				
TVOCs action level	1	ppm				
PM10 average concentration	15.12	μg/m³				
PM10 maximum concentration	57.66	μg/m³				
PM10 action level	150	μg/m³				

- 1) Transient readings were conducted over a one minute time period. A reading is sustained if it is held for over a five minute time period.
- 2) The location of each AQM Station is presented on the attached summary figure.
- 3) Air quality monitoring performed in accordance with the May 12, 2017 Short Term Response Action Plan (STRAP), the October 11, 2017 STRAP Addendum (including Attachment N Clarifications to the Proposed Air Monitoring Program for STRAP Activities) and the October 27, 2017 Short Term Response Action Approval Letter issued by RIDEM. Monitoring conducted during active STRAP activities.

STRAP Perimeter Air Quality Monitoring (AQM)

121 Terminal Road / 642 Allens Avenue, Providence, Rhode Island



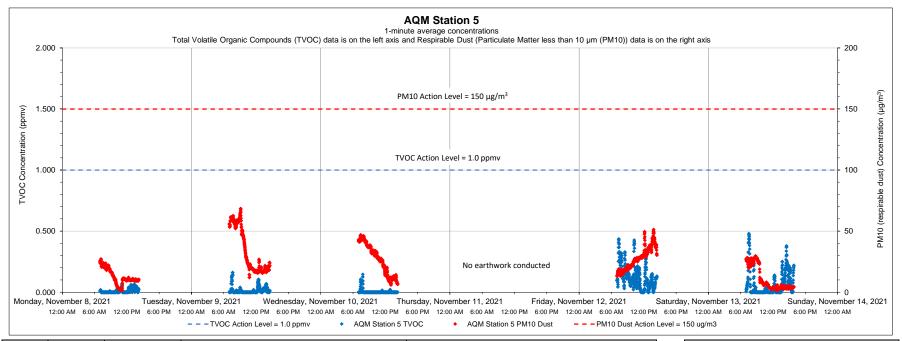
Date	Time	Constituent	Observed Range of Sustained Readings	Response Actions Performed		
11/13/2021	6:59 to 7:20	TVOC	1.08 to 1.69 ppmv	No actions taken because the readings were not related to site work		
Equipment	quipment Notes					
None	one					

Data Summary Statistics						
TVOCs average concentration	0.10	ppm				
TVOCs maximum concentration	1.69	ppm				
TVOCs action level	1	ppm				
PM10 average concentration	19.06	μg/m³				
PM10 maximum concentration		μg/m³				
PM10 action level	150	μg/m³				

- 1) Transient readings were conducted over a one minute time period. A reading is sustained if it is held for over a five minute time period.
- 2) The location of each AQM Station is presented on the attached summary figure.
- 3) Air quality monitoring performed in accordance with the May 12, 2017 Short Term Response Action Plan (STRAP), the October 11, 2017 STRAP Addendum (including Attachment N Clarifications to the Proposed Air Monitoring Program for STRAP Activities) and the October 27, 2017 Short Term Response Action Approval Letter issued by RIDEM. Monitoring conducted during active STRAP activities.

STRAP Perimeter Air Quality Monitoring (AQM)

121 Terminal Road / 642 Allens Avenue, Providence, Rhode Island



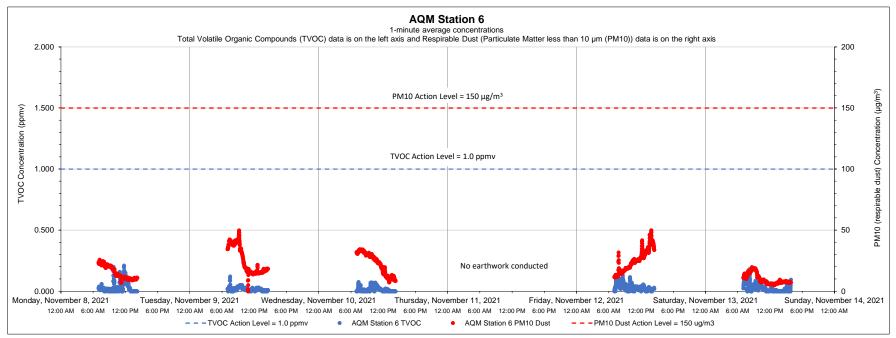
Date	Time	Constituent	Observed Range of Sustained Readings	Response Actions Performed				
None	None							
Equipment	Equipment Notes							
None	None							

Data Summary Statistics						
TVOCs average concentration	0.04	ppm				
TVOCs maximum concentration	0.48	ppm				
TVOCs action level	1	ppm				
PM10 average concentration	21.67	μg/m³				
PM10 maximum concentration	68.50	μg/m³				
PM10 action level	150	μg/m³				

- 1) Transient readings were conducted over a one minute time period. A reading is sustained if it is held for over a five minute time period.
- 2) The location of each AQM Station is presented on the attached summary figure.
- 3) Air quality monitoring performed in accordance with the May 12, 2017 Short Term Response Action Plan (STRAP), the October 11, 2017 STRAP Addendum (including Attachment N Clarifications to the Proposed Air Monitoring Program for STRAP Activities) and the October 27, 2017 Short Term Response Action Approval Letter issued by RIDEM. Monitoring conducted during active STRAP activities.

STRAP Perimeter Air Quality Monitoring (AQM)

121 Terminal Road / 642 Allens Avenue, Providence, Rhode Island

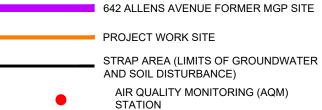


Date	Time	Constituent	Observed Range of Sustained Readings	Response Actions Performed			
None	one						
Equipment N	otes						
None	one						

Data Summary Statistics							
TVOCs average concentration		ppm					
TVOCs maximum concentration	0.21	ppm					
TVOCs action level	1	ppm					
PM10 average concentration	19.24	μg/m³					
PM10 maximum concentration		μg/m³					
PM10 action level	150	μg/m³					

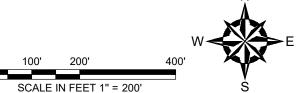
- 1) Transient readings were conducted over a one minute time period. A reading is sustained if it is held for over a five minute time period.
- 2) The location of each AQM Station is presented on the attached summary figure.
- 3) Air quality monitoring performed in accordance with the May 12, 2017 Short Term Response Action Plan (STRAP), the October 11, 2017 STRAP Addendum (including Attachment N Clarifications to the Proposed Air Monitoring Program for STRAP Activities) and the October 27, 2017 Short Term Response Action Approval Letter issued by RIDEM. Monitoring conducted during active STRAP activities.





REFERENCE NOTES:

- BASE MAP DEVELOPED FROM A GOOGLE
 PROFESSIONAL ELECTRONIC IMAGE FILE. DIGITAL
 AERIAL ORTHOPHOTOGRAPHY WAS PUBLISHED IN
 FEBRUARY 2018.
- 2. SITE BOUNDARIES ARE APPROXIMATE.
- PERIMETER AIR MONITORING PROGRAM CONDUCTED AS DESCRIBED IN THE MAY 12, 2017 SHORT TERM RESPONSE ACTION PLAN (STRAP) AND OCTOBER 11, 2017 STRAP ADDENDUM, WHICH WERE APPROVED BY RIDEM WITH THE OCTOBER 27, 2017 STRAP APPROVAL.



NATIONAL GRID LIQUEFACTION FACILITY PERIMETER AIR MONITORING PROGRAM PROVIDENCE, RHODE ISLAND

Summary Figure Week of 11-08-2021

PREPARED BY:			PREPARED FOR:			
GZA GeoEnvironmental, Inc. Engineers and Scientists www.gza.com			national grid			
PROJ MGR:	SDN	REVIEWED BY:	MSK	CHECKED E	BY: MSK	FIGURE
DESIGNED BY:	SDN	DRAWN BY:	LDT	SCALE:	AS NOTED	4
DATE:		PROJECT NO.		REVISION NO.		
W/O 11-08-2	021	33554.	04		0	SHEET NO.