

GZA GeoEnvironmental, Inc.

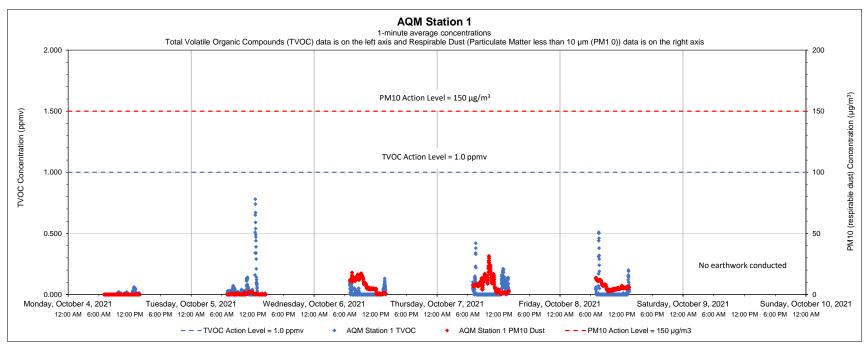
188 Valley Street, Suite 300

Provid	ovidence, Rhode Island 02909					te: 10/1	11/2021	Job N	o. 03.0033554.04	
		0 (fax) 401.751.8613			Att	ention:	Mr. Joseph Martella	3		
		(10.1.)								
To:	Rhode	e Island Department of Env	ironment	al Management	Re	Liquef	action Facility Projec	ct		
	Office of Land Revitalization and Sustainable Materials				1	STRAP Perimeter Air Quality Monitoring (AQM)				
	Management						erminal Road/ 642 A	-		
	235 Promenade Street				Providence, Rhode Island					
	Providence, Rhode Island 02908						emediation File No.	SR-28-	1152	
					T					
Ne ar	e send	ing you:								
	S	hop Drawings	>	Attached		Chan	ge Order		Samples	
				<u> </u>	<u>-</u>	_			_	
	C	Copy of Letter		Prints		Plans			Specifications	
					_					
	l	Inder Separate Cover, the f	ollowing	Items:		via:				
low S	hipped:			_						
	X Via	Email		Courier		Regula	r Mail		Hand Delivered/Picked Up	
_										
	ription	1onitoring (AQM) Results –								
		04/2021 (10/04/2021, 10/0	5/2021.	10/06/2021. 10/07/2	2021. an	d 10/08	/2021)			
****				on 4 Graph	, a	u 10,00	, 2021)			
	AQ			on 5 Graph						
			QM Statio	on 6 Graph						
	Sur	mmary Figure								
THESE	ARE TR	ANSMITTED as Checked Be	low:							
	For A	pproval		Approved as Submitt	:ed		Resubmit Copies	for App	proval	
Х	For Y	our Use		Approved as Noted			Submit Copies for Distribution		bution	
	As Re	equested		Returned for Correct	ions		Return Corrected Prints			
	_	eview and Comment					PRINTS RETURNED AFTER LOAN TO US			
	FOR BIDS DUE:									
Comm	ents:									
Ca	To:	Amay Milloughbur Matter	ما دينا يا	VIC LLC	C:-		Coro Herret D.F			
Сору	10:	Amy Willoughby - Nation William Howard - Nation			Sig	ned:	Sara Haupt, P.E. Project Manager			
		vviiiiaiii nowaru - Nation	aı GIIU LI	NG LLC			rioject ivialiager			

TRANSMITTAL

STRAP Perimeter Air Quality Monitoring (AQM)

121 Terminal Road / 642 Allens Avenue, Providence, Rhode Island



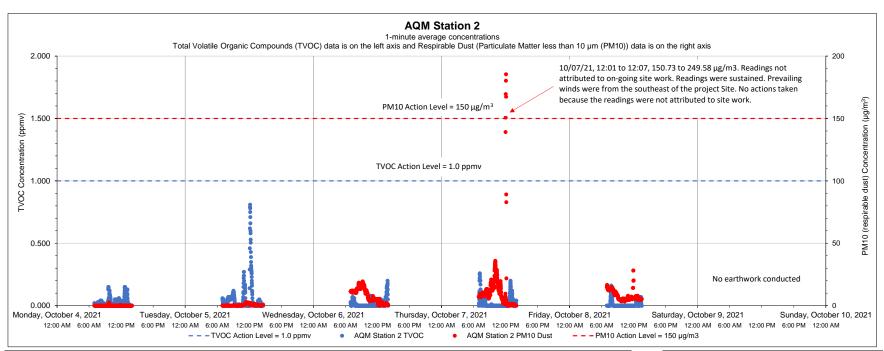
Date	Time	Constituent	Observed Range of Sustained Readings	Response Actions Performed				
None	None							
Equipme	Equipment Notes							
None	None							

Data Summary Statistics					
TVOCs average concentration	0.02	ppm			
TVOCs maximum concentration	0.78	ppm			
TVOCs action level	1	ppm			
PM10 average concentration		μg/m³			
PM10 maximum concentration	31.62	μg/m³			
PM10 action level	150	μg/m³			

- 1) Transient readings were conducted over a one minute time period. A reading is sustained if it is held for over a five minute time period.
- 2) The location of each AQM Station is presented on the attached summary figure.
- 3) Air quality monitoring performed in accordance with the May 12, 2017 Short Term Response Action Plan (STRAP), the October 11, 2017 STRAP Addendum (including Attachment N Clarifications to the Proposed Air Monitoring Program for STRAP Activities) and the October 27, 2017 Short Term Response Action Approval Letter issued by RIDEM. Monitoring conducted during active STRAP activities.

STRAP Perimeter Air Quality Monitoring (AQM)

121 Terminal Road / 642 Allens Avenue, Providence, Rhode Island



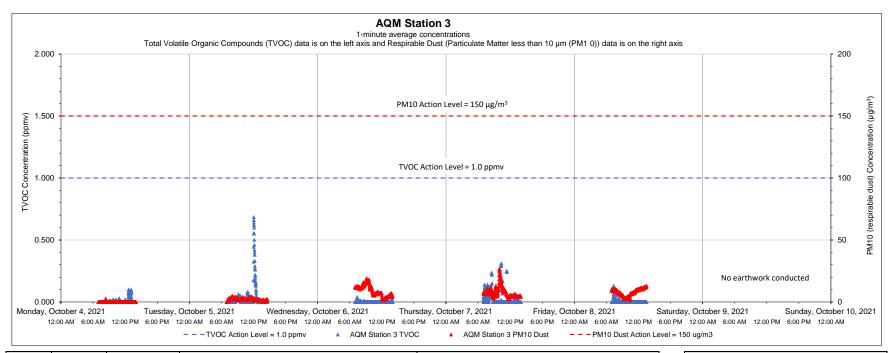
Date	Time	Constituent	Observed Range of Sustained Readings	Response Actions Performed		
10/7/2021 12:01-12:07 Du		Dust	150.73 to 249.58 μg/m3	No actions taken. Readings not attributed to Site work		
Equipment	Equipment Notes					
None	lone					

Data Summary Statistics						
TVOCs average concentration	0.02	ppm				
TVOCs maximum concentration	0.81	ppm				
TVOCs action level	1	ppm				
PM10 average concentration	5.65	μg/m³				
PM10 maximum concentration	249.58	μg/m³				
PM10 action level	150	μg/m³				

- 1) Transient readings were conducted over a one minute time period. A reading is sustained if it is held for over a five minute time period.
- 2) The location of each AQM Station is presented on the attached summary figure.
- 3) Air quality monitoring performed in accordance with the May 12, 2017 Short Term Response Action Plan (STRAP), the October 11, 2017 STRAP Addendum (including Attachment N Clarifications to the Proposed Air Monitoring Program for STRAP Activities) and the October 27, 2017 Short Term Response Action Approval Letter issued by RIDEM. Monitoring conducted during active STRAP activities.

STRAP Perimeter Air Quality Monitoring (AQM)

121 Terminal Road / 642 Allens Avenue, Providence, Rhode Island



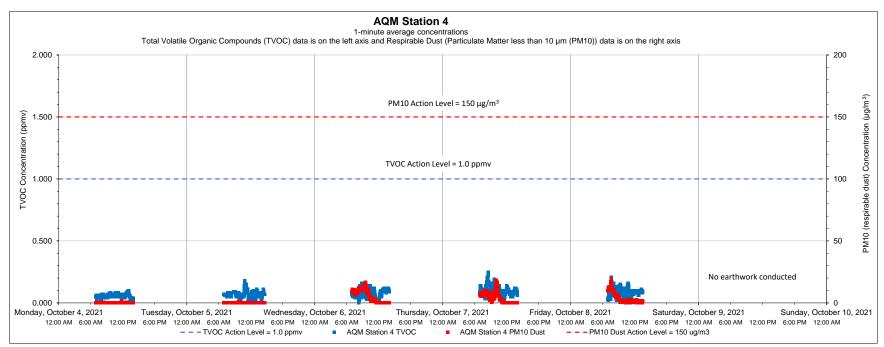
Date	Time	Constituent	Observed Range of Sustained Readings	Response Actions Performed				
None	None							
Equipment	Equipment Notes							
None	None							

Data Summary Statistics						
TVOCs average concentration	0.02	ppm				
TVOCs maximum concentration	0.69	ppm				
TVOCs action level	1	ppm				
PM10 average concentration	5.29	μg/m³				
PM10 maximum concentration	26.77	μg/m³				
PM10 action level	150	μg/m³				

- 1) Transient readings were conducted over a one minute time period. A reading is sustained if it is held for over a five minute time period.
- 2) The location of each AQM Station is presented on the attached summary figure.
- 3) Air quality monitoring performed in accordance with the May 12, 2017 Short Term Response Action Plan (STRAP), the October 11, 2017 STRAP Addendum (including Attachment N Clarifications to the Proposed Air Monitoring Program for STRAP Activities) and the October 27, 2017 Short Term Response Action Approval Letter issued by RIDEM. Monitoring conducted during active STRAP activities.

STRAP Perimeter Air Quality Monitoring (AQM)

121 Terminal Road / 642 Allens Avenue, Providence, Rhode Island



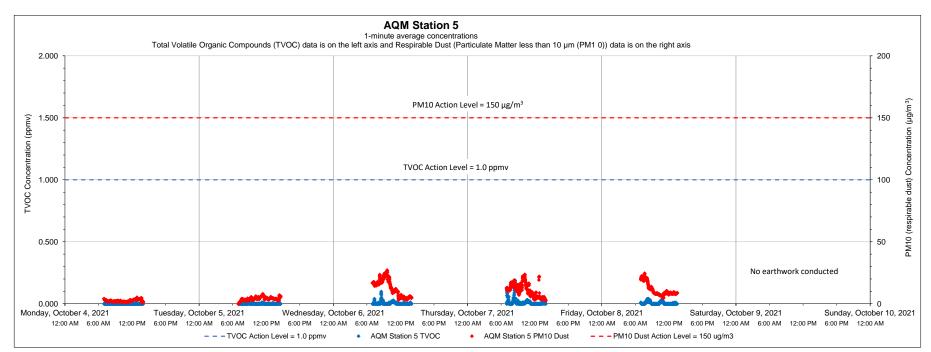
Date	Time	Constituent	Observed Range of Sustained Readings	Response Actions Performed				
None	None							
Equipmen	Equipment Notes							
None	None							

Data Summary Statistics						
TVOCs average concentration	0.08	ppm				
TVOCs maximum concentration	0.25	ppm				
TVOCs action level	1	ppm				
PM10 average concentration	2.57	μg/m³				
PM10 maximum concentration	19.37	μg/m³				
PM10 action level	150	μg/m³				

- 1) Transient readings were conducted over a one minute time period. A reading is sustained if it is held for over a five minute time period.
- 2) The location of each AQM Station is presented on the attached summary figure.
- 3) Air quality monitoring performed in accordance with the May 12, 2017 Short Term Response Action Plan (STRAP), the October 11, 2017 STRAP Addendum (including Attachment N Clarifications to the Proposed Air Monitoring Program for STRAP Activities) and the October 27, 2017 Short Term Response Action Approval Letter issued by RIDEM. Monitoring conducted during active STRAP activities.

STRAP Perimeter Air Quality Monitoring (AQM)

121 Terminal Road / 642 Allens Avenue, Providence, Rhode Island



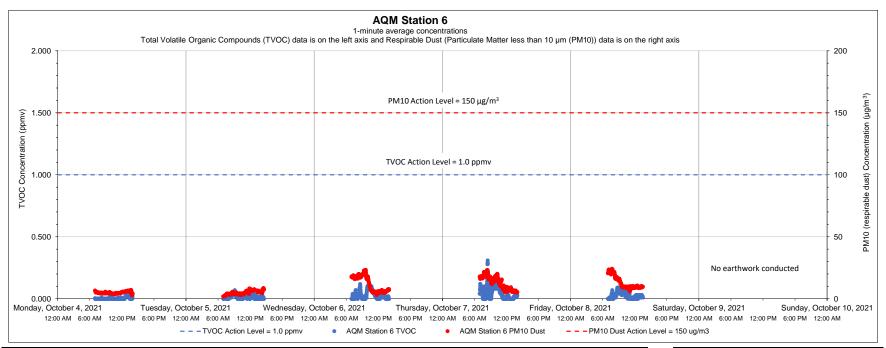
Date	Time	Constituent	Observed Range of Sustained Readings	Response Actions Performed				
None	None							
Equipment	Equipment Notes							
None	None							

Data Summary Statistics						
TVOCs average concentration	0.01	ppm				
TVOCs maximum concentration	0.19	ppm				
TVOCs action level	1	ppm				
PM10 average concentration	8.05	μg/m³				
PM10 maximum concentration	27.17	μg/m³				
PM10 action level	150	μg/m³				

- 1) Transient readings were conducted over a one minute time period. A reading is sustained if it is held for over a five minute time period.
- 2) The location of each AQM Station is presented on the attached summary figure.
- 3) Air quality monitoring performed in accordance with the May 12, 2017 Short Term Response Action Plan (STRAP), the October 11, 2017 STRAP Addendum (including Attachment N Clarifications to the Proposed Air Monitoring Program for STRAP Activities) and the October 27, 2017 Short Term Response Action Approval Letter issued by RIDEM. Monitoring conducted during active STRAP activities.

STRAP Perimeter Air Quality Monitoring (AQM)

121 Terminal Road / 642 Allens Avenue, Providence, Rhode Island

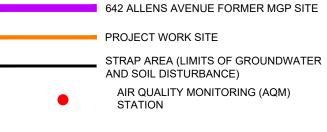


Date	Time	Constituent	Observed Range of Sustained Readings	Response Actions Performed			
None	None						
Equipmen	Equipment Notes						
None	None						

Data Summary Statistics							
TVOCs average concentration	0.03	ppm					
TVOCs maximum concentration	0.31	ppm					
TVOCs action level	1	ppm					
PM10 average concentration	9.37	μg/m³					
PM10 maximum concentration	24.21	μg/m³					
PM10 action level	150	μg/m³					

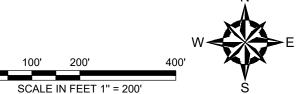
- 1) Transient readings were conducted over a one minute time period. A reading is sustained if it is held for over a five minute time period.
- 2) The location of each AQM Station is presented on the attached summary figure.
- 3) Air quality monitoring performed in accordance with the May 12, 2017 Short Term Response Action Plan (STRAP), the October 11, 2017 STRAP Addendum (including Attachment N Clarifications to the Proposed Air Monitoring Program for STRAP Activities) and the October 27, 2017 Short Term Response Action Approval Letter issued by RIDEM. Monitoring conducted during active STRAP activities.





REFERENCE NOTES:

- BASE MAP DEVELOPED FROM A GOOGLE
 PROFESSIONAL ELECTRONIC IMAGE FILE. DIGITAL
 AERIAL ORTHOPHOTOGRAPHY WAS PUBLISHED IN
 FEBRUARY 2018.
- 2. SITE BOUNDARIES ARE APPROXIMATE.
- 3. PERIMETER AIR MONITORING PROGRAM CONDUCTED AS DESCRIBED IN THE MAY 12, 2017 SHORT TERM RESPONSE ACTION PLAN (STRAP) AND OCTOBER 11, 2017 STRAP ADDENDUM, WHICH WERE APPROVED BY RIDEM WITH THE OCTOBER 27, 2017 STRAP APPROVAL.



NATIONAL GRID LIQUEFACTION FACILITY PERIMETER AIR MONITORING PROGRAM PROVIDENCE, RHODE ISLAND

Summary Figure Week of 10-04-2021

	PREPARED BY:				PREPARED FOR:		
	GZA GeoEnvironmental, Inc. Engineers and Scientists www.gza.com			national grid			
	PROJ MGR:	SDN	REVIEWED BY:	MSK	CHECKED B	Y: MSK	FIGURE
	DESIGNED BY:	SDN	DRAWN BY:	LDT	SCALE:	AS NOTED	4
	DATE: PROJECT NO. 33554.04		REVISION NO.		` I		
			33554.04		0		SHEET NO.