

## GZA GeoEnvironmental, Inc.

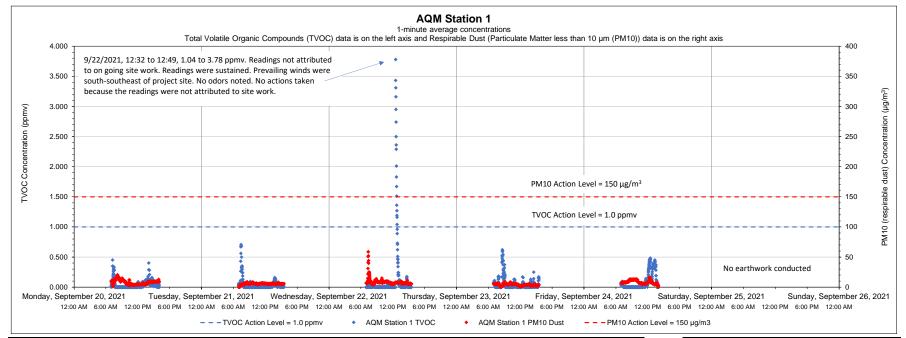
188 Valley Street, Suite 300

Provid	rovidence, Rhode Island 02909						27/2021	Job No	o. 03.0033554.04	
		0 (fax) 401.751.8613			Att	ention:	Mr. Joseph Martella	3		
		(1011)								
To:	Rhode	e Island Department of Env	ironment	al Management	Re: Liquefaction Facility Project					
		of Land Revitalization and		STRAP Perimeter Air Quality Monitoring (AQM)						
	Management						erminal Road/ 642 A			
	235 Promenade Street				1	Providence, Rhode Island				
	Provid	dence, Rhode Island 02908			Site Remediation File No. SR-28-1152					
					T					
Ne ar	e send	ing you:								
	S	hop Drawings	Х	Attached		Chan	ge Order		Samples	
				<u> </u>	<u>-</u>	_			_	
	C	Copy of Letter		Prints		Plans			Specifications	
					_					
	l	Inder Separate Cover, the f	ollowing	tems:		via:				
low S	hipped:									
	X Via	Email		Courier		Regula	r Mail		Hand Delivered/Picked Up	
_										
	ription	1onitoring (AQM) Results –								
		20/2021 (09/20/2021, 09/2	21/2021. (	09/22/2021, 09/23/2	2021. an	d 09/24	/2021)			
*****				on 4 Graph	, a	u 03/ E 1	, 2021)			
				on 5 Graph						
			QM Statio	on 6 Graph						
	Sur	nmary Figure								
THESE	ARE TR	ANSMITTED as Checked Be	elow:							
		pproval		Approved as Submitt	ed		Resubmit Copies	for App	proval	
Х	_	our Use		Approved as Noted			Submit Copies for Distribution			
	_	equested		Returned for Correct	ions		Return Corrected Prints			
	_	eview and Comment		- Neturned for corrections			PRINTS RETURNED AFTER LOAN TO US		R LOAN TO US	
	FOR BIDS DUE:					- ,	20/11/10/00			
	TOIL	DIDO DOL.								
Comm	ents:									
	_									
Сору	To:	Amy Willoughby - Nation			Sig	ned:	Sara Haupt, P.E.			
		William Howard - Nation	ai Grid LN	IG LLC	_		Project Manager			

**TRANSMITTAL** 

STRAP Perimeter Air Quality Monitoring (AQM)

121 Terminal Road / 642 Allens Avenue, Providence, Rhode Island



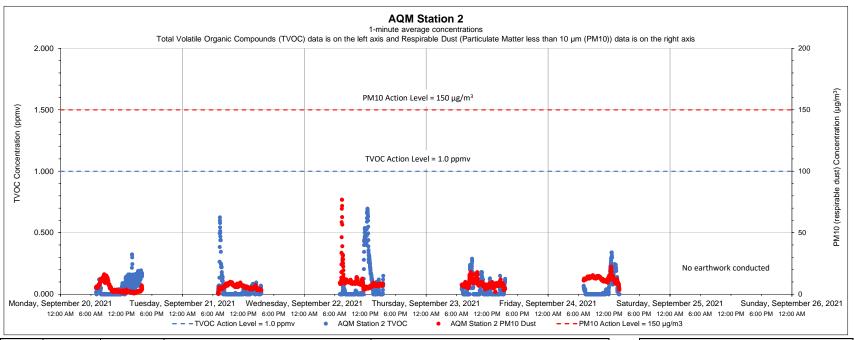
Date	Time	Constituent	Observed Range of Sustained Readings	Response Actions Performed		
9/22/2021	12:32 to 12:49	TVOC	1.04 to 3.78 ppmv	No actions taken because the readings were not attributed to site work		
Equipment	equipment Notes					
None	lone					

Data Summary Statistics				
TVOCs average concentration	0.06	ppm		
TVOCs maximum concentration	3.78	ppm		
TVOCs action level	1	ppm		
PM10 average concentration	6.80	μg/m³		
PM10 maximum concentration	58.76	μg/m³		
PM10 action level	150	μg/m³		

- 1) Transient readings were conducted over a one minute time period. A reading is sustained if it is held for over a five minute time period.
- 2) The location of each AQM Station is presented on the attached summary figure.
- 3) Air quality monitoring performed in accordance with the May 12, 2017 Short Term Response Action Plan (STRAP), the October 11, 2017 STRAP Addendum (including Attachment N Clarifications to the Proposed Air Monitoring Program for STRAP Activities) and the October 27, 2017 Short Term Response Action Approval Letter issued by RIDEM. Monitoring conducted during active STRAP activities.

Liquefaction Facility Project -STRAP Perimeter Air Quality Monitoring (AQM)

121 Terminal Road / 642 Allens Avenue, Providence, Rhode Island



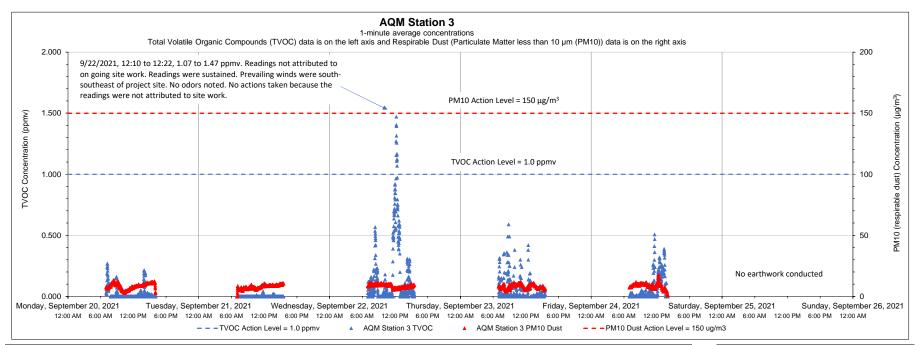
Date	Time	Constituent	Observed Range of Sustained Readings	Response Actions Performed		
None						
Equipment	Equipment Notes					
None						

Data Summary Statistics					
TVOCs average concentration		ppm			
TVOCs maximum concentration	0.69	ppm			
TVOCs action level	1	ppm			
PM10 average concentration	8.04	μg/m³			
PM10 maximum concentration	76.98	μg/m³			
PM10 action level	150	μg/m³			

- 1) Transient readings were conducted over a one minute time period. A reading is sustained if it is held for over a five minute time period.
- 2) The location of each AQM Station is presented on the attached summary figure.
- 3) Air quality monitoring performed in accordance with the May 12, 2017 Short Term Response Action Plan (STRAP), the October 11, 2017 STRAP Addendum (including Attachment N Clarifications to the Proposed Air Monitoring Program for STRAP Activities) and the October 27, 2017 Short Term Response Action Approval Letter issued by RIDEM. Monitoring conducted during active STRAP activities.

STRAP Perimeter Air Quality Monitoring (AQM)

121 Terminal Road / 642 Allens Avenue, Providence, Rhode Island



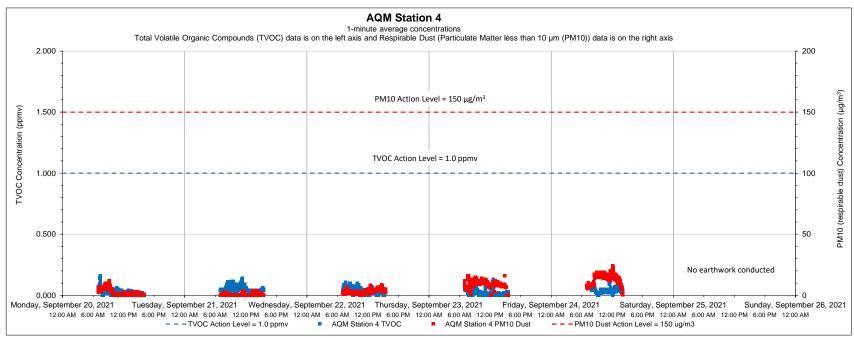
Date	Time	Constituent	Observed Range of Sustained Readings	Response Actions Performed		
9/22/2021	12:10 to 12:22	TVOC	1.07 to 1.47 ppmv	No actions taken because the readings were not attributed to site work		
Equipment	quipment Notes					
None	ione					

Data Summary Statistics						
TVOCs average concentration	0.06	ppm				
TVOCs maximum concentration	1.47	ppm				
TVOCs action level	1	ppm				
PM10 average concentration	8.36	μg/m³				
PM10 maximum concentration	17.49	μg/m³				
PM10 action level	150	μg/m³				

- 1) Transient readings were conducted over a one minute time period. A reading is sustained if it is held for over a five minute time period.
- 2) The location of each AQM Station is presented on the attached summary figure.
- 3) Air quality monitoring performed in accordance with the May 12, 2017 Short Term Response Action Plan (STRAP), the October 11, 2017 STRAP Addendum (including Attachment N Clarifications to the Proposed Air Monitoring Program for STRAP Activities) and the October 27, 2017 Short Term Response Action Approval Letter issued by RIDEM. Monitoring conducted during active STRAP activities.

STRAP Perimeter Air Quality Monitoring (AQM)

121 Terminal Road / 642 Allens Avenue, Providence, Rhode Island



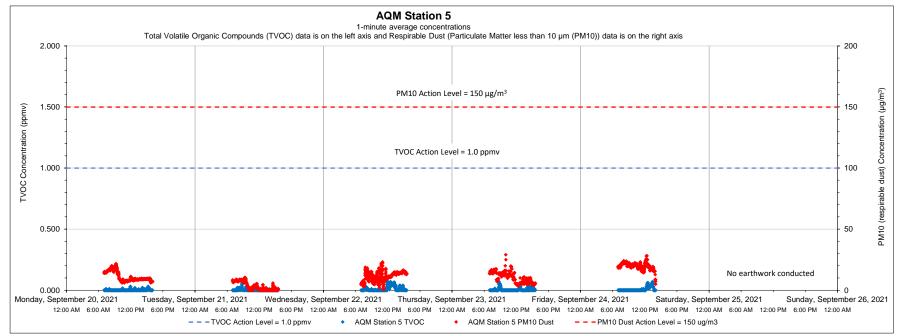
Date	Time	Constituent	Observed Range of Sustained Readings	Response Actions Performed				
None	lone							
Equipme	Equipment Notes							
None	one							

Data Summary Statistics					
TVOCs average concentration	0.03	ppm			
TVOCs maximum concentration	0.16	ppm			
TVOCs action level	1	ppm			
PM10 average concentration	5.27	μg/m³			
PM10 maximum concentration	24.00	μg/m³			
PM10 action level	150	ug/m³			

- 1) Transient readings were conducted over a one minute time period. A reading is sustained if it is held for over a five minute time period.
- 2) The location of each AQM Station is presented on the attached summary figure.
- 3) Air quality monitoring performed in accordance with the May 12, 2017 Short Term Response Action Plan (STRAP), the October 11, 2017 STRAP Addendum (including Attachment N Clarifications to the Proposed Air Monitoring Program for STRAP Activities) and the October 27, 2017 Short Term Response Action Approval Letter issued by RIDEM. Monitoring conducted during active STRAP activities.

STRAP Perimeter Air Quality Monitoring (AQM)

121 Terminal Road / 642 Allens Avenue, Providence, Rhode Island



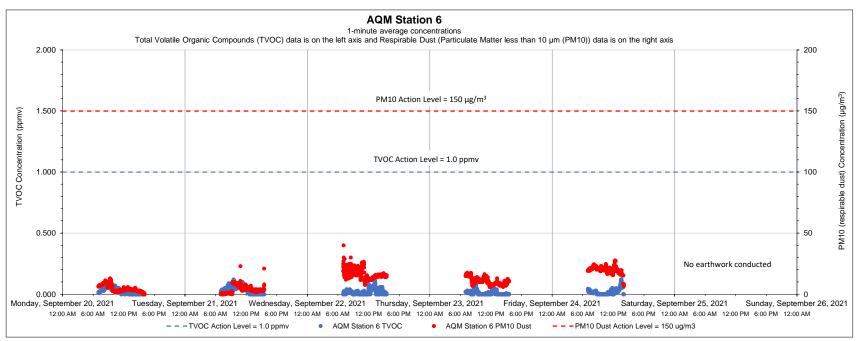
Date	Time	Constituent	Observed Range of Sustained Readings	Response Actions Performed			
None	None						
Equipmen	Equipment Notes						
None	lone						

Data Summary Statistics					
TVOCs average concentration	0.01	ppm			
TVOCs maximum concentration	0.07	ppm			
TVOCs action level	1	ppm			
PM10 average concentration	10.74	μg/m³			
PM10 maximum concentration	29.00	μg/m³			
PM10 action level	150	μg/m³			

- 1) Transient readings were conducted over a one minute time period. A reading is sustained if it is held for over a five minute time period.
- 2) The location of each AQM Station is presented on the attached summary figure.
- 3) Air quality monitoring performed in accordance with the May 12, 2017 Short Term Response Action Plan (STRAP), the October 11, 2017 STRAP Addendum (including Attachment N Clarifications to the Proposed Air Monitoring Program for STRAP Activities) and the October 27, 2017 Short Term Response Action Approval Letter issued by RIDEM. Monitoring conducted during active STRAP activities.

STRAP Perimeter Air Quality Monitoring (AQM)

121 Terminal Road / 642 Allens Avenue, Providence, Rhode Island



Date	Time	Constituent	Observed Range of Sustained Readings	Response Actions Performed			
None	None						
Equipme	quipment Notes						
None	lone						

Data Summary Statistics								
TVOCs average concentration		ppm						
TVOCs maximum concentration	0.13	ppm						
TVOCs action level	1	ppm						
PM10 average concentration	10.76	μg/m³						
PM10 maximum concentration		μg/m³						
PM10 action level	150	μg/m³						

- 1) Transient readings were conducted over a one minute time period. A reading is sustained if it is held for over a five minute time period.
- 2) The location of each AQM Station is presented on the attached summary figure.
- 3) Air quality monitoring performed in accordance with the May 12, 2017 Short Term Response Action Plan (STRAP), the October 11, 2017 STRAP Addendum (including Attachment N Clarifications to the Proposed Air Monitoring Program for STRAP Activities) and the October 27, 2017 Short Term Response Action Approval Letter issued by RIDEM. Monitoring conducted during active STRAP activities.



PROJECT WORK SITE

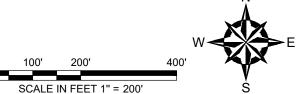
STRAP AREA (LIMITS OF GROUNDWATER AND SOIL DISTURBANCE)

AIR QUALITY MONITORING (AQM) STATION

642 ALLENS AVENUE FORMER MGP SITE

# REFERENCE NOTES:

- BASE MAP DEVELOPED FROM A GOOGLE
   PROFESSIONAL ELECTRONIC IMAGE FILE. DIGITAL
   AERIAL ORTHOPHOTOGRAPHY WAS PUBLISHED IN
   FEBRUARY 2018.
- 2. SITE BOUNDARIES ARE APPROXIMATE.
- 3. PERIMETER AIR MONITORING PROGRAM CONDUCTED AS DESCRIBED IN THE MAY 12, 2017 SHORT TERM RESPONSE ACTION PLAN (STRAP) AND OCTOBER 11, 2017 STRAP ADDENDUM, WHICH WERE APPROVED BY RIDEM WITH THE OCTOBER 27, 2017 STRAP APPROVAL.



NATIONAL GRID LIQUEFACTION FACILITY PERIMETER AIR MONITORING PROGRAM PROVIDENCE, RHODE ISLAND

Summary Figure Week of 09-20-2021

PREPARED BY:				PREPARED FOR:			
GZA GeoEnvironmental, Inc. Engineers and Scientists www.gza.com			national <b>grid</b>				
PROJ MGR:	SDN	REVIEWED BY:	MSK	CHECKED BY:	MSK	FIGURE	
DESIGNED BY:	SDN	DRAWN BY:	LDT	SCALE: A	S NOTED	4	
DATE:		PROJECT NO.		REVISION NO.			
W/O 09-20-2021		33554.04		0		SHEET NO.	