

GZA GeoEnvironmental, Inc.

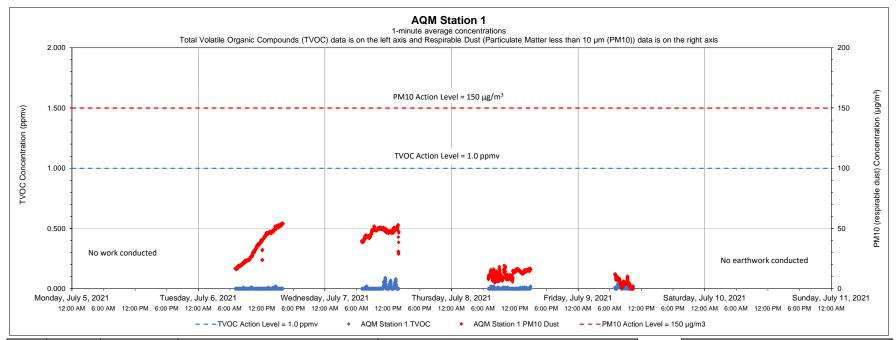
188 Valley Street, Suite 300

Providence, Rhode Island 02909						te: 07/2	12/2021	Job No	o. 03.0033554.04	
		0 (fax) 401.751.8613			Attention: Mr. Joseph Martella				_	
		()								
To:	Rhode	e Island Department of Envi	ronmenta	al Management	Re: Liquefaction Facility Project					
		of Land Revitalization and			STRAP Perimeter Air Quality Monitoring (AQM)					_
	Mana	gement		121 Terminal Road/ 642 Allens Avenue					_	
		romenade Street		Providence, Rhode Island						
	Provid	dence, Rhode Island 02908			<u> </u>		emediation File No.	SR-28-1	152	_
										_
					_					_
Ne ar	e send	ing you:								
	S	hop Drawings	Х	Attached		Chan	ge Order		Samples	
			·	_		_			_	
	C	opy of Letter		Prints		Plans			Specifications	
	l	Inder Separate Cover, the fo	ollowing It	ems:		via:				
low S	hipped:									
	X Via	Email		Courier		Regula	r Mail		Hand Delivered/Picked Up	
_										
	ription	1onitoring (AQM) Results –								
		05/2021 (07/06/2021, 07/0	7/2021. 0	7/08/2021, and 07/	(09/2021)				
*****				n 4 Graph	03, 2023	-,				
				n 5 Graph						
			QM Statio	n 6 Graph						
	Sur	mmary Figure								
THESE	ARE TR	ANSMITTED as Checked Be	low:							
		pproval		pproved as Submitt	ed		Resubmit Copies	for App	proval	
Х	_	our Use		pproved as Noted			Submit Copies for			
	_	equested		eturned for Correct	ions		Return Corrected			
	_	eview and Comment				PRINTS RETURNED AFTER LOAN TO US			R LOAN TO US	
	_	BIDS DUE:						- / ··· · - ·	20, 10 00	
	TOR	5155 502.								
Comm	ents:									
	_		10111							
Сору	То:	Amy Willoughby - Nation			Sig	ned:	Sara Haupt, P.E.			_
		William Howard - Nationa	ai Grid LN	J LLC			Project Manager			

TRANSMITTAL

STRAP Perimeter Air Quality Monitoring (AQM)

121 Terminal Road / 642 Allens Avenue, Providence, Rhode Island



Date	Time	Constituent	Observed Range of Sustained Readings	Response Actions Performed
None				

Equipment Notes	
None	

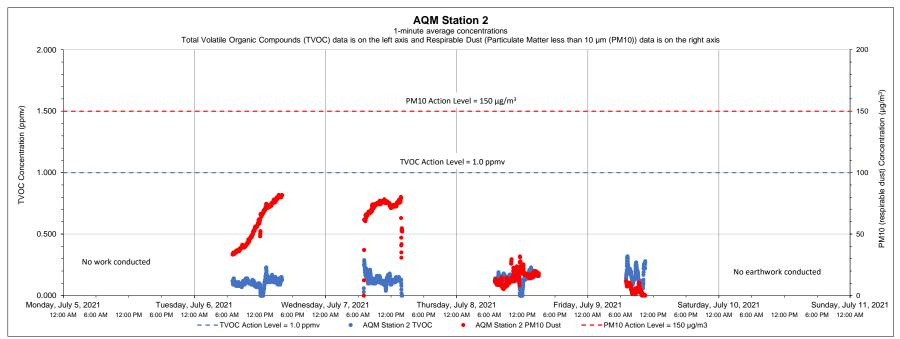
Data Summary Statistics						
TVOCs average concentration	0.00	ppm				
TVOCs maximum concentration	0.09	ppm				
TVOCs action level	1	ppm				
PM10 average concentration	27.76	μg/m³				
PM10 maximum concentration	54.26	μg/m³				
PM10 action level	150	μg/m³				

Notes

- 1) Transient readings were conducted over a one minute time period. A reading is sustained if it is held for over a five minute time period.
- 2) The location of each AQM Station is presented on the attached summary figure.
- 3) Air quality monitoring performed in accordance with the May 12, 2017 Short Term Response Action Plan (STRAP), the October 11, 2017 STRAP Addendum (including Attachment N Clarifications to the Proposed Air Monitoring Program for STRAP Activities) and the October 27, 2017 Short Term Response Action Approval Letter issued by RIDEM. Monitoring conducted during active STRAP activities.

STRAP Perimeter Air Quality Monitoring (AQM)

121 Terminal Road / 642 Allens Avenue, Providence, Rhode Island



Date	Time	Constituent	Observed Range of Sustained Readings	Response Actions Performed			
None	None						
Equipme	Equipment Notes						
None	lone						

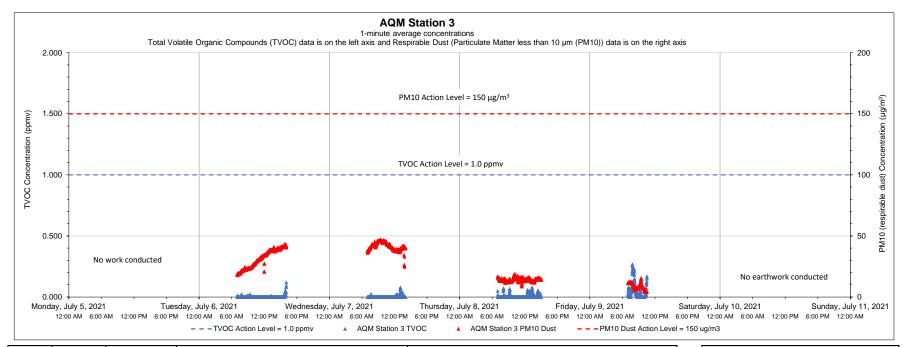
Data Summary Statistics							
TVOCs average concentration	0.13	ppm					
TVOCs maximum concentration	0.32	ppm					
TVOCs action level	1	ppm					
PM10 average concentration	42.01	μg/m³					
PM10 maximum concentration	81.82	μg/m³					
PM10 action level	150	μg/m³					

Notes:

- 1) Transient readings were conducted over a one minute time period. A reading is sustained if it is held for over a five minute time period.
- 2) The location of each AQM Station is presented on the attached summary figure.
- 3) Air quality monitoring performed in accordance with the May 12, 2017 Short Term Response Action Plan (STRAP), the October 11, 2017 STRAP Addendum (including Attachment N Clarifications to the Proposed Air Monitoring Program for STRAP Activities) and the October 27, 2017 Short Term Response Action Approval Letter issued by RIDEM. Monitoring conducted during active STRAP activities.

Liquefaction Facility Project - STRAP Perimeter Air Quality Monitoring (AQM)

121 Terminal Road / 642 Allens Avenue, Providence, Rhode Island



Date	Time	Constituent Observed Range of Sustained Readings		Response Actions Performed	
None					

Equipment Notes
None

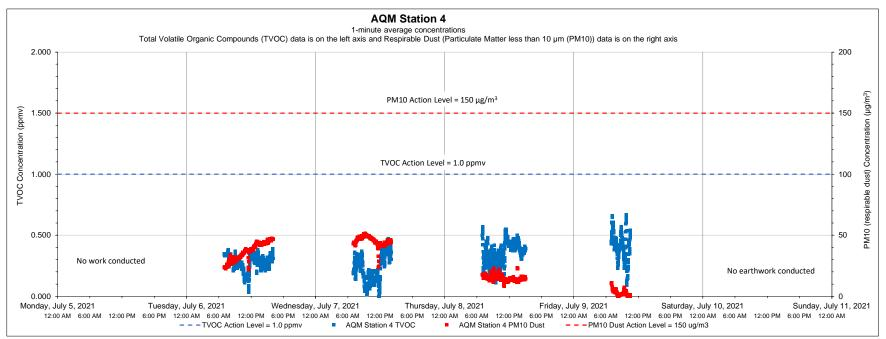
Data Summary Statistics							
TVOCs average concentration	0.01	ppm					
TVOCs maximum concentration	0.27	ppm					
TVOCs action level	1	ppm					
PM10 average concentration	26.08	μg/m³					
PM10 maximum concentration	47.14	μg/m³					
PM10 action level	150	μg/m³					

Notes:

- 1) Transient readings were conducted over a one minute time period. A reading is sustained if it is held for over a five minute time period.
- 2) The location of each AQM Station is presented on the attached summary figure.
- 3) Air quality monitoring performed in accordance with the May 12, 2017 Short Term Response Action Plan (STRAP), the October 11, 2017 STRAP Addendum (including Attachment N Clarifications to the Proposed Air Monitoring Program for STRAP Activities) and the October 27, 2017 Short Term Response Action Approval Letter issued by RIDEM. Monitoring conducted during active STRAP activities.

STRAP Perimeter Air Quality Monitoring (AQM)

121 Terminal Road / 642 Allens Avenue, Providence, Rhode Island



Date	Time	Constituent	Observed Range of Sustained Readings	Response Actions Performed				
None	None							
Equipme	Equipment Notes							
None	lone							

Data Summary Statistics							
TVOCs average concentration	0.30	ppm					
TVOCs maximum concentration	0.67	ppm					
TVOCs action level	1	ppm					
PM10 average concentration	28.21	μg/m³					
PM10 maximum concentration	51.41	μg/m³					
PM10 action level	150	μg/m³					

Notes

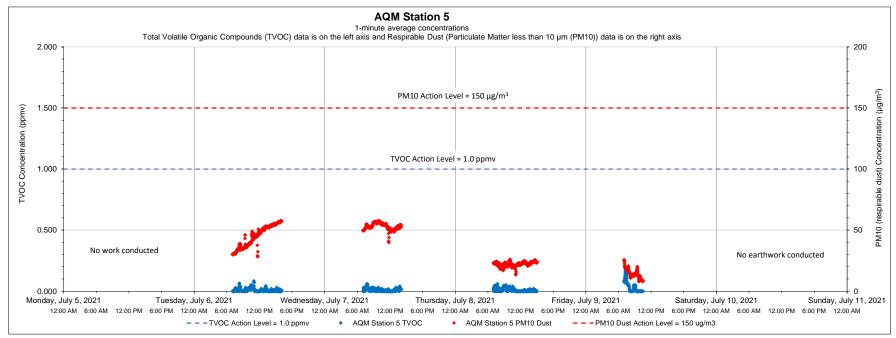
¹⁾ Transient readings were conducted over a one minute time period. A reading is sustained if it is held for over a five minute time period.

²⁾ The location of each AQM Station is presented on the attached summary figure.

³⁾ Air quality monitoring performed in accordance with the May 12, 2017 Short Term Response Action Plan (STRAP), the October 11, 2017 STRAP Addendum (including Attachment N - Clarifications to the Proposed Air Monitoring Program for STRAP Activities) and the October 27, 2017 Short Term Response Action Approval Letter issued by RIDEM. Monitoring conducted during active STRAP activities.

STRAP Perimeter Air Quality Monitoring (AQM)

121 Terminal Road / 642 Allens Avenue, Providence, Rhode Island



Date	Time	Constituent	Observed Range of Sustained Readings	Response Actions Performed
None				

Equipment Notes	
None	

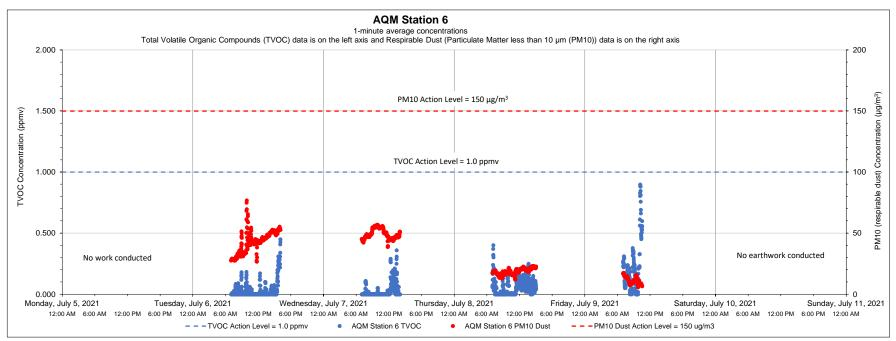
Data Summary Statistics				
TVOCs average concentration		ppm		
TVOCs maximum concentration	0.18	ppm		
TVOCs action level	1	ppm		
PM10 average concentration	36.38	μg/m³		
PM10 maximum concentration	57.88	μg/m³		
PM10 action level	150	μg/m³		

Notes

- 1) Transient readings were conducted over a one minute time period. A reading is sustained if it is held for over a five minute time period.
- 2) The location of each AQM Station is presented on the attached summary figure.
- 3) Air quality monitoring performed in accordance with the May 12, 2017 Short Term Response Action Plan (STRAP), the October 11, 2017 STRAP Addendum (including Attachment N Clarifications to the Proposed Air Monitoring Program for STRAP Activities) and the October 27, 2017 Short Term Response Action Approval Letter issued by RIDEM. Monitoring conducted during active STRAP activities.

STRAP Perimeter Air Quality Monitoring (AQM)

121 Terminal Road / 642 Allens Avenue, Providence, Rhode Island



Date	Time	Constituent	Observed Range of Sustained Readings	Response Actions Performed		
None						

Equipment Notes
None

Data Summary Statis	Data Summary Statistics					
TVOCs average concentration	0.06	ppm				
TVOCs maximum concentration	0.90	ppm				
TVOCs action level	1	ppm				
PM10 average concentration	33.31	μg/m³				
PM10 maximum concentration	76.77	μg/m³				
PM10 action level	150	μg/m³				

Notes:

- 1) Transient readings were conducted over a one minute time period. A reading is sustained if it is held for over a five minute time period.
- 2) The location of each AQM Station is presented on the attached summary figure.
- 3) Air quality monitoring performed in accordance with the May 12, 2017 Short Term Response Action Plan (STRAP), the October 11, 2017 STRAP Addendum (including Attachment N Clarifications to the Proposed Air Monitoring Program for STRAP Activities) and the October 27, 2017 Short Term Response Action Approval Letter issued by RIDEM. Monitoring conducted during active STRAP activities.



STRAP AREA (LIMITS OF GROUNDWATER AND SOIL DISTURBANCE)

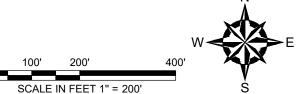
AIR QUALITY MONITORING (AQM)
STATION

PROJECT WORK SITE

642 ALLENS AVENUE FORMER MGP SITE

REFERENCE NOTES:

- BASE MAP DEVELOPED FROM A GOOGLE
 PROFESSIONAL ELECTRONIC IMAGE FILE. DIGITAL
 AERIAL ORTHOPHOTOGRAPHY WAS PUBLISHED IN
 FEBRUARY 2018.
- 2. SITE BOUNDARIES ARE APPROXIMATE.
- 3. PERIMETER AIR MONITORING PROGRAM
 CONDUCTED AS DESCRIBED IN THE MAY 12, 2017
 SHORT TERM RESPONSE ACTION PLAN (STRAP) AND
 OCTOBER 11, 2017 STRAP ADDENDUM, WHICH WERE
 APPROVED BY RIDEM WITH THE OCTOBER 27, 2017
 STRAP APPROVAL.



THE INFORMATION SHOWN ON THE DRAWING IS SOLELY FOR USE BY NATIONAL GRID OR THE NATIONAL GRID'S DESIGNATED REPRESENTATIVE FOR THE SPECIFIC PROJECT AND LOCATION IDENTIFIED ON THE DRAWING. THE DRAWING SHALL NOT BE TRANSFERRED, REUSED, COPIED, OR ALTERED IN ANY MANNER FOR SEA TANY OTHER LOCATION OR FOR ANY OTHER PURPOSE WITHOUT THE PRIOR WRITTEN CONSENT OF GZA AND NATIONAL GRID, WILL BE DRAWING BY OTHERS, WITHOUT THE PRIOR WRITTEN EXPRESS CONSENT OF GZA AND NATIONAL GRID, WILL BE AT THE USER'S SOLE RISK AND WITHOUT ANY PART OF THE PRIOR WRITTEN EXPRESS CONSENT OF GZA AND NATIONAL GRID, WILL BE AT THE USER'S SOLE RISK AND WITHOUT ANY PART OF THE PRIOR OF THE PRIOR

NATIONAL GRID LIQUEFACTION FACILITY PERIMETER AIR MONITORING PROGRAM PROVIDENCE, RHODE ISLAND

Summary Figure Week of 07-05-2021

	GZA GeoEnvironmental, Inc. Engineers and Scientists www.gza.com			national grid			
	PROJ MGR:	SDN	REVIEWED BY:	MSK	CHECKED BY	MSK	FIGURE
	DESIGNED BY:	SDN	DRAWN BY:	LDT	SCALE: A	S NOTED	1
	DATE: PROJECT NO.			REVISION NO.]	
	W/O 07-05-2021		33554.0	04	0		SHEET NO.