

## GZA GeoEnvironmental, Inc.

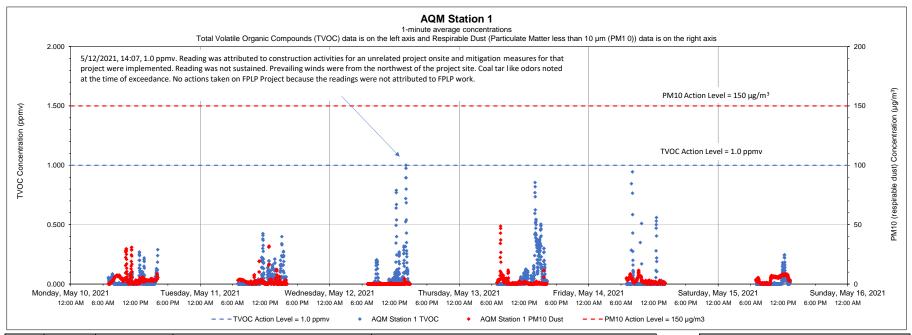
188 Valley Street, Suite 300

Provid	ovidence, Rhode Island 02909					te: 05/1	.7/2021	Job No	. 03.0033554.04		
		0 (fax) 401.751.8613			Att	ention:	Mr. Joseph Martella	3			
		(10)									
To:	Rhode	e Island Department of Env	ironmenta	al Management	Re: Liquefaction Facility Project						
		of Land Revitalization and			STRAP Perimeter Air Quality Monitoring (AQM)						
	Management				1		erminal Road/ 642 A				
		romenade Street			Providence, Rhode Island						
	Providence, Rhode Island 02908				Site Remediation File No. SR-28-1152						
					T						
Ne ar	e send	ing you:									
	S	hop Drawings	Х	Attached		Chang	ge Order		Samples		
			·		<u>-</u>	_		<u> </u>			
	C	opy of Letter		Prints		Plans			Specifications		
					_						
	l	Inder Separate Cover, the f	ollowing It	tems:		via:					
low S	hipped:										
	X Via	Email		Courier		Regular	Mail	ŀ	Hand Delivered/Picked Up		
_											
	ription	1onitoring (AQM) Results –									
		10/2021 (05/10/2021, 05/1	1/2021.0	5/12/2021.05/13/2	2021. 05	/14/202	1. and 05/15/2021)				
*****				n 4 Graph	2021, 05	, 1 1, 202	1, 4114 03, 13, 2021,				
	AQ			n 5 Graph							
			QM Statio	n 6 Graph							
	Sur	nmary Figure									
THESE	ARE TR	ANSMITTED as Checked Be	low:								
		pproval		pproved as Submitt	ed		Resubmit Copies	for Appr	roval		
Х	_	our Use		pproved as Noted			Submit Copies for				
	_	equested		eturned for Correct	ions		Return Corrected				
	_	eview and Comment					PRINTS RETURNE		R LOAN TO US		
	_	BIDS DUE:							. 20/ 1 0 00		
	TOR	5155 502.									
Comm	ents:										
	_		10								
Сору	То:	Amy Willoughby - Nation			Sig	ned:	Sara Haupt, P.E.	N/aur			
		William Howard - Nation	ai Grid LN	G LLC	_		Assistant Project	ivianage	<u>.</u>		

**TRANSMITTAL** 

STRAP Perimeter Air Quality Monitoring (AQM)

121 Terminal Road / 642 Allens Avenue, Providence, Rhode Island



Date	Time	Constituent	Observed Range of Sustained Readings	Response Actions Performed
None				

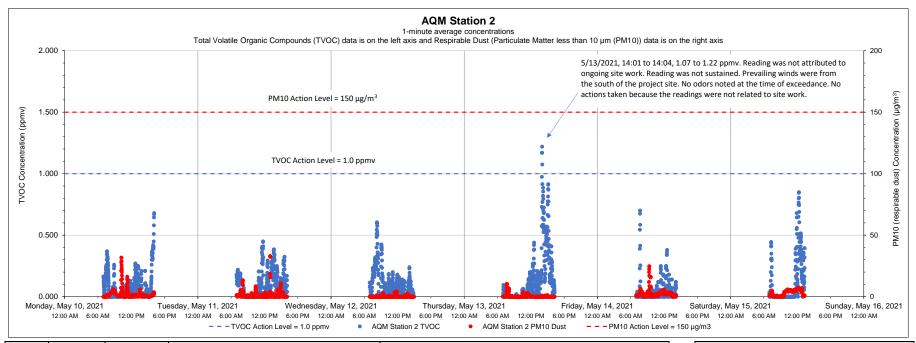
Equipment Notes	
None	

Data Summary Statistics						
TVOCs average concentration	0.04	ppm				
TVOCs maximum concentration	1.00	ppm				
TVOCs action level	1	ppm				
PM10 average concentration	2.40	μg/m³				
PM10 maximum concentration	48.80	μg/m³				
PM10 action level	150	μg/m³				

- 1) Transient readings were conducted over a one minute time period. A reading is sustained if it is held for over a five minute time period.
- 2) The location of each AQM Station is presented on the attached summary figure.
- 3) Air quality monitoring performed in accordance with the May 12, 2017 Short Term Response Action Plan (STRAP), the October 11, 2017 STRAP Addendum (including Attachment N Clarifications to the Proposed Air Monitoring Program for STRAP Activities) and the October 27, 2017 Short Term Response Action Approval Letter issued by RIDEM. Monitoring conducted during active STRAP activities.

STRAP Perimeter Air Quality Monitoring (AQM)

121 Terminal Road / 642 Allens Avenue, Providence, Rhode Island



Date	Time	Constituent	Observed Range of Sustained Readings	Response Actions Performed
None				

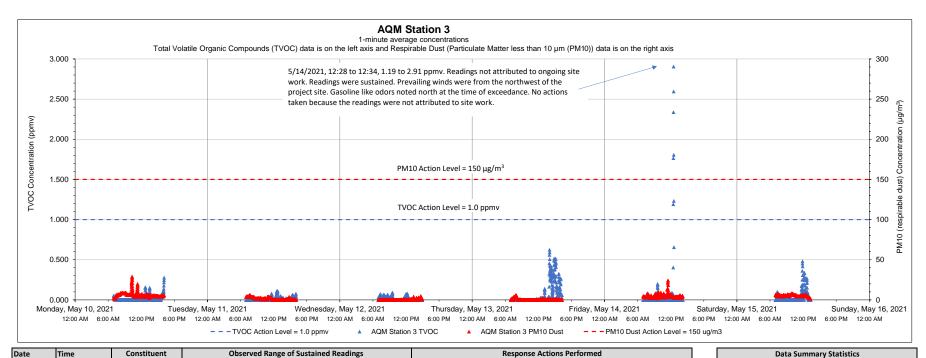
Equipment Notes	
None	

Data Summary Statistics				
TVOCs average concentration	0.09	ppm		
TVOCs maximum concentration	1.22	ppm		
TVOCs action level	1	ppm		
PM10 average concentration	1.44	μg/m³		
PM10 maximum concentration	33.02	μg/m³		
PM10 action level	150	μg/m³		

- 1) Transient readings were conducted over a one minute time period. A reading is sustained if it is held for over a five minute time period.
- 2) The location of each AQM Station is presented on the attached summary figure.
- 3) Air quality monitoring performed in accordance with the May 12, 2017 Short Term Response Action Plan (STRAP), the October 11, 2017 STRAP Addendum (including Attachment N Clarifications to the Proposed Air Monitoring Program for STRAP Activities) and the October 27, 2017 Short Term Response Action Approval Letter issued by RIDEM. Monitoring conducted during active STRAP activities.

STRAP Perimeter Air Quality Monitoring (AQM)

121 Terminal Road / 642 Allens Avenue, Providence, Rhode Island



Date	rime	Constituent	Observed Range of Sustai	illeu keauliigs		Response Action	nis Feriorineu		
5/14/2021	12:28 to 12:34	TVOC	1.19 to 2.91 pp	1.19 to 2.91 ppmv No actions taken because the readings were not attributed to					te work
Equipment Notes									

	TVOCs maximum concentration
	TVOCs action level
	PM10 average concentration
	PM10 maximum concentration
	PM10 action level

TVOCs average concentration

0.03 ppm

2.91 ppm

1 ppm

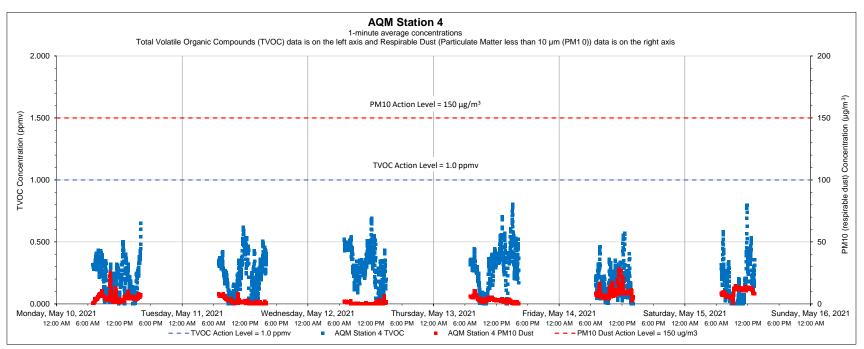
3.01 μg/m<sup>3</sup> 29.20 μg/m<sup>3</sup>

150 μg/m

- 1) Transient readings were conducted over a one minute time period. A reading is sustained if it is held for over a five minute time period.
- 2) The location of each AQM Station is presented on the attached summary figure.
- 3) Air quality monitoring performed in accordance with the May 12, 2017 Short Term Response Action Plan (STRAP), the October 11, 2017 STRAP Addendum (including Attachment N Clarifications to the Proposed Air Monitoring Program for STRAP Activities) and the October 27, 2017 Short Term Response Action Approval Letter issued by RIDEM. Monitoring conducted during active STRAP activities.

STRAP Perimeter Air Quality Monitoring (AQM)

121 Terminal Road / 642 Allens Avenue, Providence, Rhode Island



Date	Time	Constituent	Observed Range of Sustained Readings	Response Actions Performed
None				

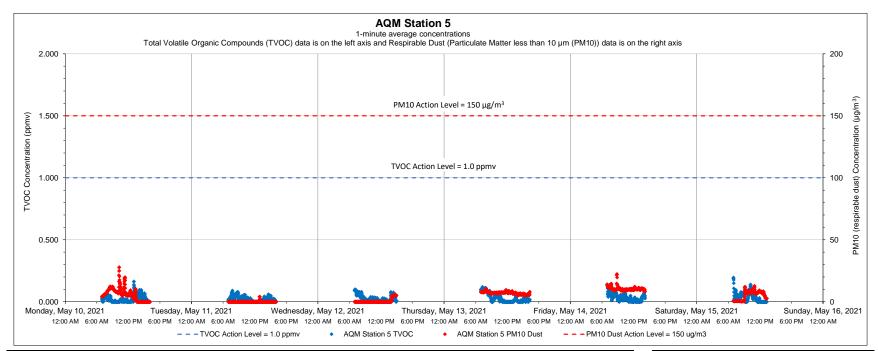
Equipment Notes
None

Data Summary Stat	istics	
TVOCs average concentration	0.23	ppm
TVOCs maximum concentration	0.81	ppm
TVOCs action level	1	ppm
PM10 average concentration	4.59	μg/m³
PM10 maximum concentration	27.81	μg/m³
PM10 action level	150	μg/m³

- 1) Transient readings were conducted over a one minute time period. A reading is sustained if it is held for over a five minute time period.
- 2) The location of each AQM Station is presented on the attached summary figure.
- 3) Air quality monitoring performed in accordance with the May 12, 2017 Short Term Response Action Plan (STRAP), the October 11, 2017 STRAP Addendum (including Attachment N Clarifications to the Proposed Air Monitoring Program for STRAP Activities) and the October 27, 2017 Short Term Response Action Approval Letter issued by RIDEM. Monitoring conducted during active STRAP activities.

STRAP Perimeter Air Quality Monitoring (AQM)

121 Terminal Road / 642 Allens Avenue, Providence, Rhode Island



Date	Time	Constituent	Observed Range of Sustained Readings	Response Actions Performed	
None					

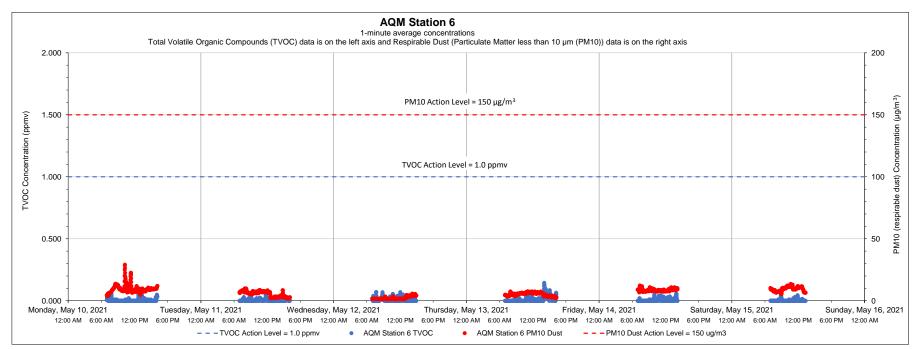
Equipment Notes					
None					

Data Summary Statistics				
TVOCs average concentration	0.03	ppm		
TVOCs maximum concentration	0.20	ppm		
TVOCs action level	1	ppm		
PM10 average concentration	4.72	μg/m³		
PM10 maximum concentration	27.94	μg/m³		
PM10 action level	150	μg/m³		

- 1) Transient readings were conducted over a one minute time period. A reading is sustained if it is held for over a five minute time period.
- 2) The location of each AQM Station is presented on the attached summary figure.
- 3) Air quality monitoring performed in accordance with the May 12, 2017 Short Term Response Action Plan (STRAP), the October 11, 2017 STRAP Addendum (including Attachment N Clarifications to the Proposed Air Monitoring Program for STRAP Activities) and the October 27, 2017 Short Term Response Action Approval Letter issued by RIDEM. Monitoring conducted during active STRAP activities.

STRAP Perimeter Air Quality Monitoring (AQM)

121 Terminal Road / 642 Allens Avenue, Providence, Rhode Island



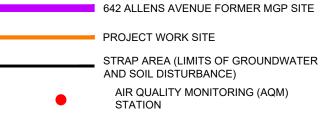
Date Time Constituent		Constituent	Observed Range of Sustained Readings	Response Actions Performed		
None						

Equipment Notes	
None	

Data Summary Statistics						
TVOCs average concentration	0.01	ppm				
TVOCs maximum concentration	0.15	ppm				
TVOCs action level	1	ppm				
PM10 average concentration	6.63	μg/m³				
PM10 maximum concentration	29.13	μg/m³				
PM10 action level	150	μg/m³				

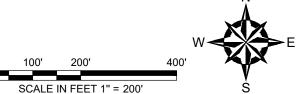
- 1) Transient readings were conducted over a one minute time period. A reading is sustained if it is held for over a five minute time period.
- 2) The location of each AQM Station is presented on the attached summary figure.
- 3) Air quality monitoring performed in accordance with the May 12, 2017 Short Term Response Action Plan (STRAP), the October 11, 2017 STRAP Addendum (including Attachment N Clarifications to the Proposed Air Monitoring Program for STRAP Activities) and the October 27, 2017 Short Term Response Action Approval Letter issued by RIDEM. Monitoring conducted during active STRAP activities.





# REFERENCE NOTES:

- BASE MAP DEVELOPED FROM A GOOGLE
   PROFESSIONAL ELECTRONIC IMAGE FILE. DIGITAL
   AERIAL ORTHOPHOTOGRAPHY WAS PUBLISHED IN
   FEBRUARY 2018.
- 2. SITE BOUNDARIES ARE APPROXIMATE.
- 3. PERIMETER AIR MONITORING PROGRAM
  CONDUCTED AS DESCRIBED IN THE MAY 12, 2017
  SHORT TERM RESPONSE ACTION PLAN (STRAP) AND
  OCTOBER 11, 2017 STRAP ADDENDUM, WHICH WERE
  APPROVED BY RIDEM WITH THE OCTOBER 27, 2017
  STRAP APPROVAL.



THE INFORMATION SHOWN ON THE DRAWING IS SOLELY FOR USE BY NATIONAL GRID OR THE NATIONAL GRID'S DESIGNATED REPRESENTATIVE FOR THE SPECIFIC PROJECT AND LOCATION IDENTIFIED ON THE DRAWING. THE PROPERTY OF THE

NATIONAL GRID LIQUEFACTION FACILITY PERIMETER AIR MONITORING PROGRAM PROVIDENCE, RHODE ISLAND

Summary Figure Week of 05-10-2021

	PREPARED BY:		PREPARED FOR:				
		Environmenta s and Scientis w.gza.com	national <b>grid</b>				
	PROJ MGR:	SDN	REVIEWED BY:	MSK	CHECKED BY:	MSK	FIGURE
T.	DESIGNED BY:	SDN	DRAWN BY:	LDT	SCALE: A	S NOTED	1
	DATE:		PROJECT NO.		REVISION NO.		] [
	W/O 05-10-2	2021	33554.04		0		SHEET NO.