

GZA GeoEnvironmental, Inc.

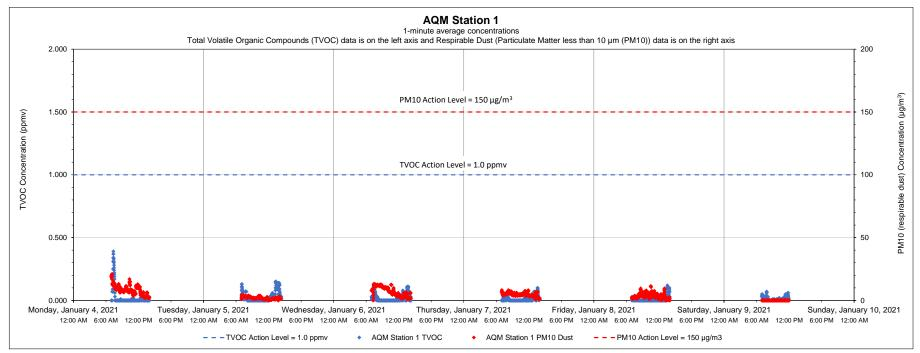
188 Valley Street, Suite 300

Provid	rovidence, Rhode Island 02909				/11/2021	Job No.	03.0033554.04	
	21.4140 (fax) 401.751			Attention	: Mr. Joseph Martel	la		
	- (- ,							
To:	Rhode Island Departm	ent of Environmen	tal Management	Re: Lique	efaction Facility Proje	ect		
	Office of Land Revitaliz			STRA	AP Perimeter Air Qua	lity Monito	oring (AQM)	
	Management			_	Terminal Road/ 642			
	235 Promenade Street			Prov	idence, Rhode Island	t		
	Providence, Rhode Isla	nd 02908		Site Remediation File No. SR-28-1152				
				_				
Ne ar	e sending you:							
	Shop Drawings)	(Attached	Cha	nge Order		Samples	
	Copy of Letter		Prints	Plan	S		Specifications	
			<u> </u>					
	Under Separate Co	over, the following	Items:	via:				
low S	hipped:		_					
	X Via Email		Courier	Regul	ar Mail	На	and Delivered/Picked U	p
								_
Description Air Quality Monitoring (AQM) Results — Week of 01/04/2021 (01/04/2021, 01/05/2021, 01/06/2021, 01								_
			04 /06 /2024 04 /07 /	2024 04/00/20	224 4 04 /00 /2024			
wee	AQM Station/ 1 Gra			2021, 01/08/20	121, and 01/09/2021	.)		
	AQM Station 2 Grap							
	AQM Station 3 Grap							
	Summary Figure		·					
THESE	ARE TRANSMITTED as C				5 1 10 1			
	For Approval		Approved as Submit	ted	Resubmit Copies			
Χ	For Your Use		Approved as Noted		Submit Copies fo		cion	
	As Requested		Returned for Correct	tions	Return Correcte		Prints	
	For Review and Comm	nent			PRINTS RETURN	ED AFTER L	OAN TO US	
	FOR BIDS DUE:							
Comm	ents:							
Сору	To: Amy Willoughh	y - National Grid L	NGIIC	Signed:	Sara Haupt, P.E.			
СОРУ		d - National Grid Li		Jigiica.	Assistant Project			
				_				

TRANSMITTAL

STRAP Perimeter Air Quality Monitoring (AQM)

121 Terminal Road / 642 Allens Avenue, Providence, Rhode Island



Date	Time	Constituent	Observed Range of Sustained Readings	Response Actions Performed
None				

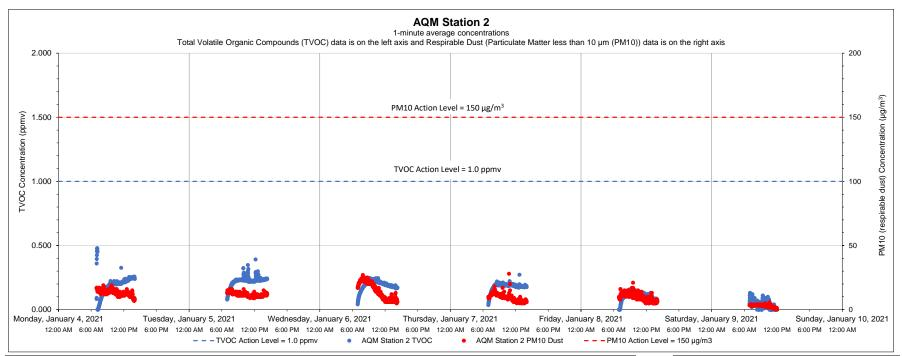
Equipment Notes	
None	

Data Summary Statistics					
TVOCs average concentration	0.01	ppm			
TVOCs maximum concentration	0.39	ppm			
TVOCs action level	1	ppm			
PM10 average concentration	4.40	μg/m³			
PM10 maximum concentration	21.00	μg/m³			
PM10 action level	150	μg/m³			

- 1) Transient readings were conducted over a one minute time period. A reading is sustained if it is held for over a five minute time period.
- 2) The location of each AQM Station is presented on the attached summary figure.
- 3) Air quality monitoring performed in accordance with the May 12, 2017 Short Term Response Action Plan (STRAP), the October 11, 2017 STRAP Addendum (including Attachment N Clarifications to the Proposed Air Monitoring Program for STRAP Activities) and the October 27, 2017 Short Term Response Action Approval Letter issued by RIDEM. Monitoring conducted during active STRAP activities.

STRAP Perimeter Air Quality Monitoring (AQM)

121 Terminal Road / 642 Allens Avenue, Providence, Rhode Island



Date	Time	Constituent	Observed Range of Sustained Readings	Response Actions Performed
None				

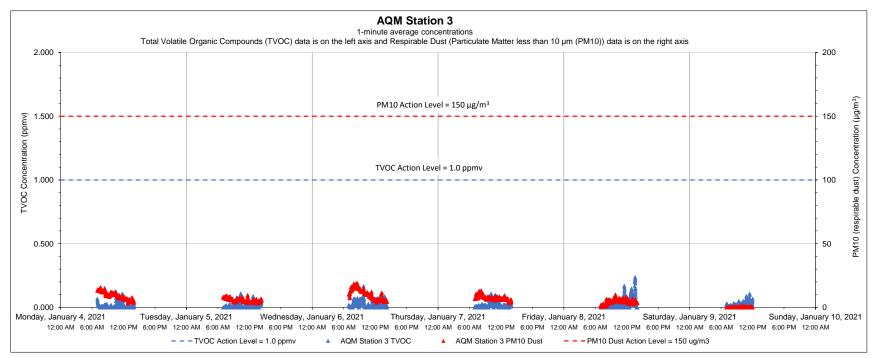
Equipment Notes	
None	

Data Summary Stati	Data Summary Statistics					
TVOCs average concentration	0.16	ppm				
TVOCs maximum concentration	0.48	ppm				
TVOCs action level	1	ppm				
PM10 average concentration	10.56	μg/m³				
PM10 maximum concentration	28.00	μg/m³				
PM10 action level	150	μg/m³				

- 1) Transient readings were conducted over a one minute time period. A reading is sustained if it is held for over a five minute time period.
- 2) The location of each AQM Station is presented on the attached summary figure.
- 3) Air quality monitoring performed in accordance with the May 12, 2017 Short Term Response Action Plan (STRAP), the October 11, 2017 STRAP Addendum (including Attachment N Clarifications to the Proposed Air Monitoring Program for STRAP Activities) and the October 27, 2017 Short Term Response Action Approval Letter issued by RIDEM. Monitoring conducted during active STRAP activities.

STRAP Perimeter Air Quality Monitoring (AQM)

121 Terminal Road / 642 Allens Avenue, Providence, Rhode Island



Date	Time	Constituent	Observed Range of Sustained Readings	Response Actions Performed
None				

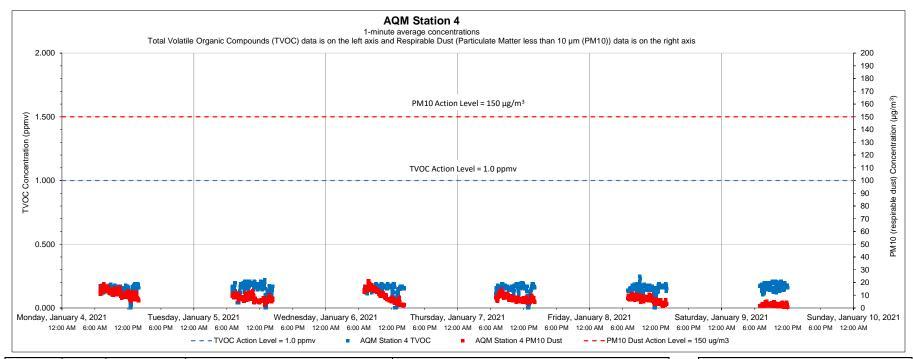
Equipment Notes	
None	

Data Summary Statist	Data Summary Statistics					
TVOCs average concentration	0.02	ppm				
TVOCs maximum concentration	0.24	ppm				
TVOCs action level	1	ppm				
PM10 average concentration	6.54	μg/m³				
PM10 maximum concentration	19.38	μg/m³				
PM10 action level	150	μg/m³				

- 1) Transient readings were conducted over a one minute time period. A reading is sustained if it is held for over a five minute time period.
- 2) The location of each AQM Station is presented on the attached summary figure.
- 3) Air quality monitoring performed in accordance with the May 12, 2017 Short Term Response Action Plan (STRAP), the October 11, 2017 STRAP Addendum (including Attachment N Clarifications to the Proposed Air Monitoring Program for STRAP Activities) and the October 27, 2017 Short Term Response Action Approval Letter issued by RIDEM. Monitoring conducted during active STRAP activities.

STRAP Perimeter Air Quality Monitoring (AQM)

121 Terminal Road / 642 Allens Avenue, Providence, Rhode Island



Date	Time	Constituent	Observed Range of Sustained Readings	Response Actions Performed
None				

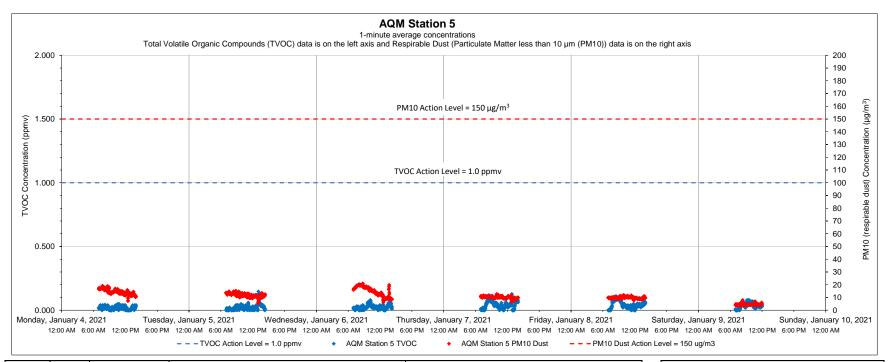
Equipment Notes	
None	

Data Summary Statis	tics	
TVOCs average concentration	0.15	ppm
TVOCs maximum concentration	0.25	ppm
TVOCs action level	1	ppm
PM10 average concentration	7.76	μg/m³
PM10 maximum concentration	21.51	μg/m³
PM10 action level	150	μg/m³

- 1) Transient readings were conducted over a one minute time period. A reading is sustained if it is held for over a five minute time period.
- 2) The location of each AQM Station is presented on the attached summary figure.
- 3) Air quality monitoring performed in accordance with the May 12, 2017 Short Term Response Action Plan (STRAP), the October 11, 2017 STRAP Addendum (including Attachment N Clarifications to the Proposed Air Monitoring Program for STRAP Activities) and the October 27, 2017 Short Term Response Action Approval Letter issued by RIDEM. Monitoring conducted during active STRAP activities.

STRAP Perimeter Air Quality Monitoring (AQM)

121 Terminal Road / 642 Allens Avenue, Providence, Rhode Island



Date	Date Time Constituent Observed F		Observed Range of Sustained Readings	Response Actions Performed
None				

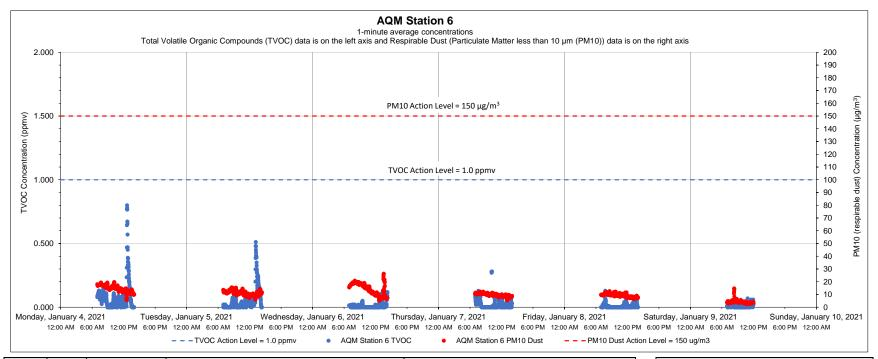
Equipment Notes	
None	

Data Summary Statistics						
TVOCs average concentration	0.03	ppm				
TVOCs maximum concentration	0.15	ppm				
TVOCs action level	1	ppm				
PM10 average concentration	11.23	μg/m³				
PM10 maximum concentration	21.05	μg/m³				
PM10 action level	150	μg/m³				

- 1) Transient readings were conducted over a one minute time period. A reading is sustained if it is held for over a five minute time period.
- 2) The location of each AQM Station is presented on the attached summary figure.
- 3) Air quality monitoring performed in accordance with the May 12, 2017 Short Term Response Action Plan (STRAP), the October 11, 2017 STRAP Addendum (including Attachment N Clarifications to the Proposed Air Monitoring Program for STRAP Activities) and the October 27, 2017 Short Term Response Action Approval Letter issued by RIDEM. Monitoring conducted during active STRAP activities.

STRAP Perimeter Air Quality Monitoring (AQM)

121 Terminal Road / 642 Allens Avenue, Providence, Rhode Island



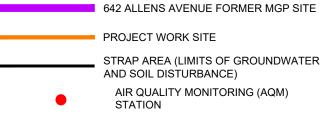
Date	Time Constituent Observed Range of Sustained Readings		Observed Range of Sustained Readings	Response Actions Performed		
None						

Equipment Notes	
None	

Stics	.ics		
0.03	ppm		
0.80	ppm		
1	ppm		
10.85	μg/m³		
26.27	μg/m³		
150	μg/m³		
	0.80 1 10.85 26.27		

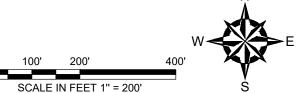
- 1) Transient readings were conducted over a one minute time period. A reading is sustained if it is held for over a five minute time period.
- 2) The location of each AQM Station is presented on the attached summary figure.
- 3) Air quality monitoring performed in accordance with the May 12, 2017 Short Term Response Action Plan (STRAP), the October 11, 2017 STRAP Addendum (including Attachment N Clarifications to the Proposed Air Monitoring Program for STRAP Activities) and the October 27, 2017 Short Term Response Action Approval Letter issued by RIDEM. Monitoring conducted during active STRAP activities.





REFERENCE NOTES:

- BASE MAP DEVELOPED FROM A GOOGLE
 PROFESSIONAL ELECTRONIC IMAGE FILE. DIGITAL
 AERIAL ORTHOPHOTOGRAPHY WAS PUBLISHED IN
 FEBRUARY 2018.
- 2. SITE BOUNDARIES ARE APPROXIMATE.
- 3. PERIMETER AIR MONITORING PROGRAM CONDUCTED AS DESCRIBED IN THE MAY 12, 2017 SHORT TERM RESPONSE ACTION PLAN (STRAP) AND OCTOBER 11, 2017 STRAP ADDENDUM, WHICH WERE APPROVED BY RIDEM WITH THE OCTOBER 27, 2017 STRAP APPROVAL.



NATIONAL GRID LIQUEFACTION FACILITY PERIMETER AIR MONITORING PROGRAM PROVIDENCE, RHODE ISLAND

Summary Figure Week of 01-04-2021

	PREPARED BY:				PREPARED FOR:		
	GZA GeoEnvironmental, Inc. Engineers and Scientists www.gza.com			national grid			
	PROJ MGR: SDN REVIEWED BY: MSK		MSK	CHECKED B	Y: MSK	FIGURE	
	DESIGNED BY:	SDN	DRAWN BY:	LDT	SCALE:	AS NOTED	1 1
	DATE: PF W/O 01-04-2021		PROJECT NO	ROJECT NO.		NO.	` I
			33554.0)4		0	SHEET NO.