

GZA GeoEnvironmental, Inc.

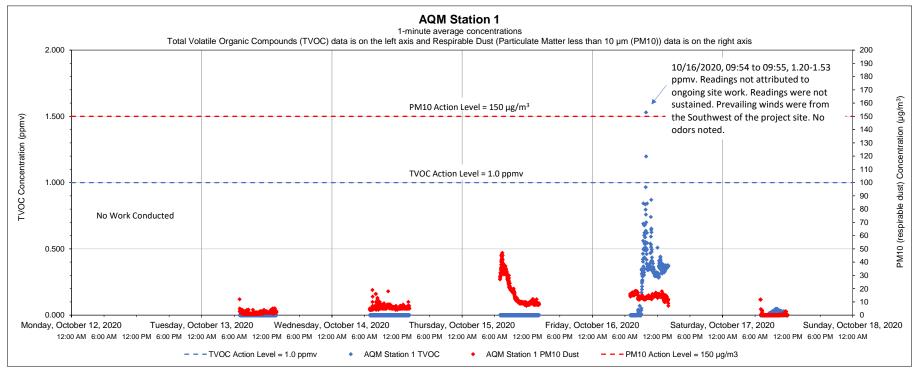
188 Valley Street, Suite 300

Provid	lence. I	Rhode Island 02909			Dat	te: 10/1	19/2020	Job No	o. 03.0033554.04	
		0 (fax) 401.751.8613			Att	ention:	Mr. Joseph Martella	3		
		(10.1.)								
To:	Rhode	e Island Department of Env	vironmen	tal Management	Re: Liquefaction Facility Project					
		e of Land Revitalization and			1		Perimeter Air Qual		nitoring (AQM)	
	Mana	gement			121 Terminal Road/ 642 Allens Avenue					
		romenade Street			Providence, Rhode Island					
	Providence, Rhode Island 02908			1		emediation File No.	SR-28-1	1152		
					T					
					_					
Ne ar	e send	ing you:								
	S	hop Drawings)	Attached		Chan	ge Order		Samples	
				<u> </u>		_			_	
	C	Copy of Letter		Prints		Plans			Specifications	
	l	Inder Separate Cover, the f	ollowing	Items:		via:				
low S	hipped:									
	X Via	a Email		Courier		Regular	r Mail		Hand Delivered/Picked Up	
_										
	ription	1onitoring (AQM) Results –								
		12/2020 (10/13/2020, 10/:		10/15/2020, 10/16/2	2020. an	d 10/17	/2020)			
*****				on 4 Graph	2020, 411	u 10/1/	, 2020 ,			
				on 5 Graph						
			QM Stati	on 6 Graph						
	Sur	mmary Figure								
THESE	ARE TR	ANSMITTED as Checked B	elow:							
		approval		Approved as Submitt	ted		Resubmit Copies	for App	oroval	
Х	_	our Use		Approved as Noted			Submit Copies for			
	_	equested		Returned for Correct	ions	-	Return Corrected			
	_	Review and Comment					PRINTS RETURNE		R LOAN TO US	
		BIDS DUE:							207.117.70 00	
	TOIL	DID3 DOE.								
Comm	ents:									
	_	A LARIE LE SECTION	10.11	NO.110			6 11 : 5 =			
Сору	10:	Amy Willoughby - Nation			Sigi	ned:	Sara Haupt, P.E.	N 4 = · · · ·		
		William Howard - Nation	iai Gria Li	NG LLC			Assistant Project	ivianag	ger	

TRANSMITTAL

STRAP Perimeter Air Quality Monitoring (AQM)

121 Terminal Road / 642 Allens Avenue, Providence, Rhode Island



Date	Time	Constituent	Observed Range of Sustained Readings	Response Actions Performed
None				

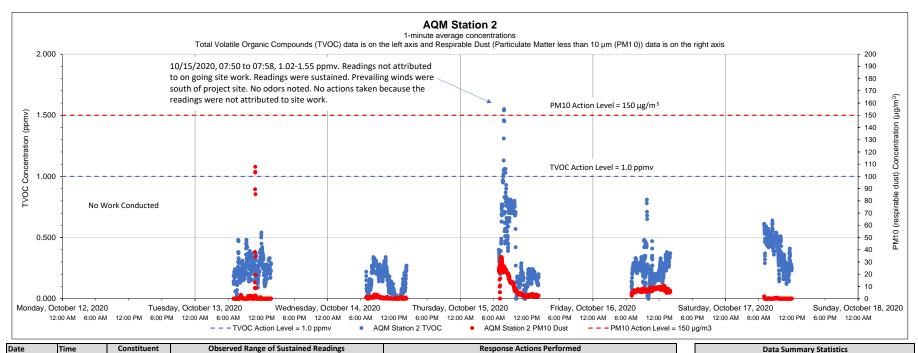
Equipment Notes	
None	

Data Summary Statistics							
TVOCs average concentration	0.06	ppm					
TVOCs maximum concentration	1.53	ppm					
TVOCs action level	1	ppm					
PM10 average concentration	8.20	μg/m³					
PM10 maximum concentration	47.00	μg/m³					
PM10 action level	150	μg/m³					

- 1) Transient readings were conducted over a one minute time period. A reading is sustained if it is held for over a five minute time period.
- 2) The location of each AQM Station is presented on the attached summary figure.
- 3) Air quality monitoring performed in accordance with the May 12, 2017 Short Term Response Action Plan (STRAP), the October 11, 2017 STRAP Addendum (including Attachment N Clarifications to the Proposed Air Monitoring Program for STRAP Activities) and the October 27, 2017 Short Term Response Action Approval Letter issued by RIDEM. Monitoring conducted during active STRAP activities.

STRAP Perimeter Air Quality Monitoring (AQM)

121 Terminal Road / 642 Allens Avenue, Providence, Rhode Island



Date	Time	Constituent	Observed Range of Sustained Readings	Response Actions Performed	
10/15/2020	07:50-07:58	TVOC	1.02-1.55 ppmv	No actions taken because the readings were not attributed to site work.	

TVOCs average concentration	0.27	ppm
TVOCs maximum concentration	1.55	ppm
TVOCs action level	1	ppm
PM10 average concentration	4.04	μg/m³
PM10 maximum concentration	107.85	μg/m³
PM10 action level	150	ug/m³

None

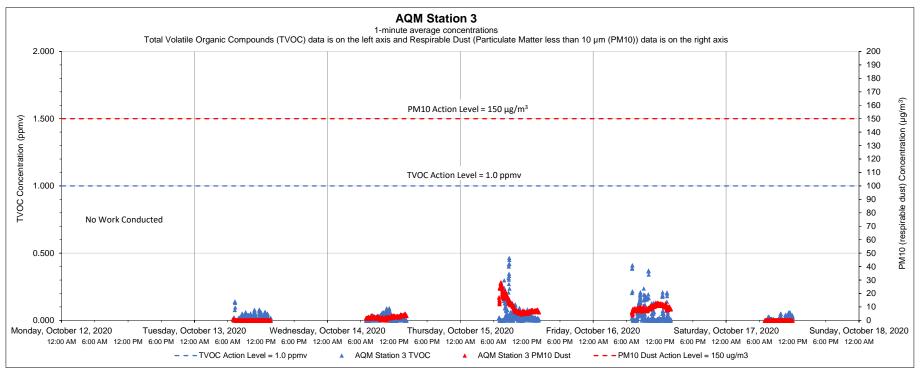
Equipment Notes

- 1) Transient readings were conducted over a one minute time period. A reading is sustained if it is held for over a five minute time period.
- 2) The location of each AQM Station is presented on the attached summary figure.

3) Air quality monitoring performed in accordance with the May 12, 2017 Short Term Response Action Plan (STRAP), the October 11, 2017 STRAP Addendum (including Attachment N - Clarifications to the Proposed Air Monitoring Program for STRAP Activities) and the October 27, 2017 Short Term Response Action Approval Letter issued by RIDEM. Monitoring conducted during active STRAP activities.

STRAP Perimeter Air Quality Monitoring (AQM)

121 Terminal Road / 642 Allens Avenue, Providence, Rhode Island



Date	Time	Constituent	Observed Range of Sustained Readings	Response Actions Performed
None				

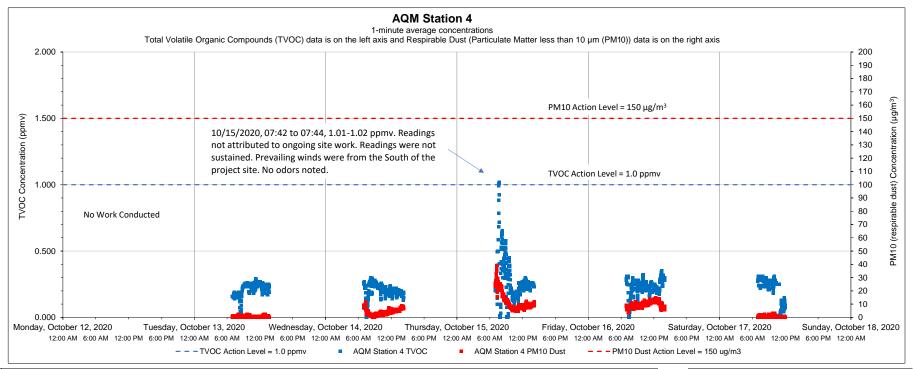
Equipment Notes	
None	

:S	
0.03	ppm
0.47	ppm
1	ppm
4.77	μg/m³
28.47	μg/m³
150	μg/m³
	0.03 0.47 1 4.77 28.47

- 1) Transient readings were conducted over a one minute time period. A reading is sustained if it is held for over a five minute time period.
- 2) The location of each AQM Station is presented on the attached summary figure.
- 3) Air quality monitoring performed in accordance with the May 12, 2017 Short Term Response Action Plan (STRAP), the October 11, 2017 STRAP Addendum (including Attachment N Clarifications to the Proposed Air Monitoring Program for STRAP Activities) and the October 27, 2017 Short Term Response Action Approval Letter issued by RIDEM. Monitoring conducted during active STRAP activities.

STRAP Perimeter Air Quality Monitoring (AQM)

121 Terminal Road / 642 Allens Avenue, Providence, Rhode Island



Date	Time	Constituent	Observed Range of Sustained Readings	Response Actions Performed
None				

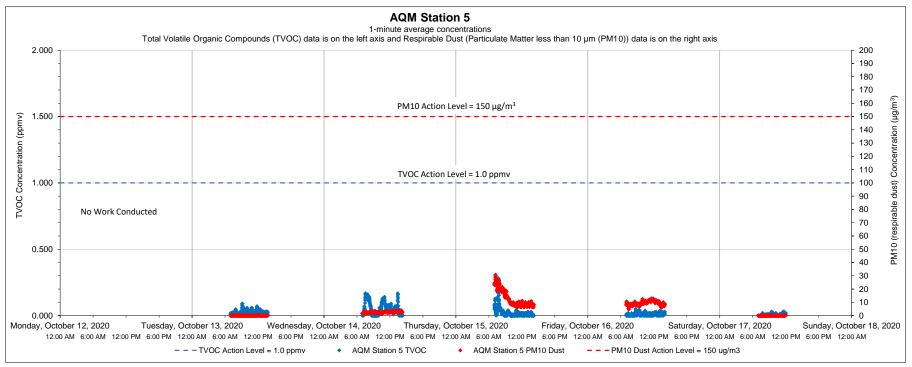
Equi	pment Notes
None	

Data Summary Statistics							
TVOCs average concentration	0.23	ppm					
TVOCs maximum concentration	1.02	ppm					
TVOCs action level	1	ppm					
PM10 average concentration	5.61	μg/m³					
PM10 maximum concentration	38.88	μg/m³					
PM10 action level	150	μg/m³					

- 1) Transient readings were conducted over a one minute time period. A reading is sustained if it is held for over a five minute time period.
- 2) The location of each AQM Station is presented on the attached summary figure.
- 3) Air quality monitoring performed in accordance with the May 12, 2017 Short Term Response Action Plan (STRAP), the October 11, 2017 STRAP Addendum (including Attachment N Clarifications to the Proposed Air Monitoring Program for STRAP Activities) and the October 27, 2017 Short Term Response Action Approval Letter issued by RIDEM. Monitoring conducted during active STRAP activities.

STRAP Perimeter Air Quality Monitoring (AQM)

121 Terminal Road / 642 Allens Avenue, Providence, Rhode Island



Date	Time	Constituent	Observed Range of Sustained Readings	Response Actions Performed
None				

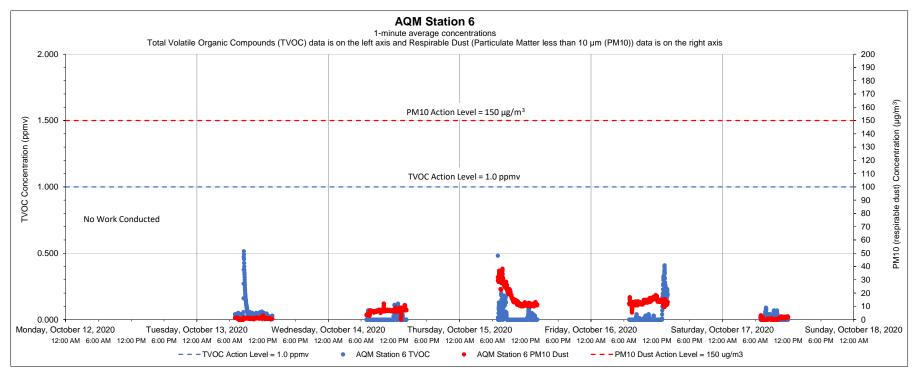
Equipment Notes
None

Data Summary Statistics					
TVOCs average concentration	0.02	ppm			
TVOCs maximum concentration	0.28	ppm			
TVOCs action level	1	ppm			
PM10 average concentration	5.23	μg/m³			
PM10 maximum concentration	30.85	μg/m³			
PM10 action level	150	μg/m³			

- 1) Transient readings were conducted over a one minute time period. A reading is sustained if it is held for over a five minute time period.
- 2) The location of each AQM Station is presented on the attached summary figure.
- 3) Air quality monitoring performed in accordance with the May 12, 2017 Short Term Response Action Plan (STRAP), the October 11, 2017 STRAP Addendum (including Attachment N Clarifications to the Proposed Air Monitoring Program for STRAP Activities) and the October 27, 2017 Short Term Response Action Approval Letter issued by RIDEM. Monitoring conducted during active STRAP activities.

STRAP Perimeter Air Quality Monitoring (AQM)

121 Terminal Road / 642 Allens Avenue, Providence, Rhode Island



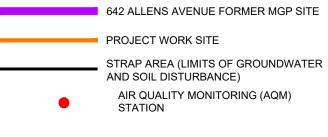
Date	Time	Constituent	Observed Range of Sustained Readings	Response Actions Performed
None				

Equipment Notes	
None	

Data Summary Statistics					
TVOCs average concentration	0.03	ppm			
TVOCs maximum concentration	0.52	ppm			
TVOCs action level	1	ppm			
PM10 average concentration	8.21	μg/m³			
PM10 maximum concentration	38.43	μg/m³			
PM10 action level	150	μg/m³			

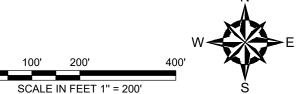
- 1) Transient readings were conducted over a one minute time period. A reading is sustained if it is held for over a five minute time period.
- 2) The location of each AQM Station is presented on the attached summary figure.
- 3) Air quality monitoring performed in accordance with the May 12, 2017 Short Term Response Action Plan (STRAP), the October 11, 2017 STRAP Addendum (including Attachment N Clarifications to the Proposed Air Monitoring Program for STRAP Activities) and the October 27, 2017 Short Term Response Action Approval Letter issued by RIDEM. Monitoring conducted during active STRAP activities.





REFERENCE NOTES:

- BASE MAP DEVELOPED FROM A GOOGLE
 PROFESSIONAL ELECTRONIC IMAGE FILE. DIGITAL
 AERIAL ORTHOPHOTOGRAPHY WAS PUBLISHED IN
 FEBRUARY 2018.
- 2. SITE BOUNDARIES ARE APPROXIMATE.
- 3. PERIMETER AIR MONITORING PROGRAM CONDUCTED AS DESCRIBED IN THE MAY 12, 2017 SHORT TERM RESPONSE ACTION PLAN (STRAP) AND OCTOBER 11, 2017 STRAP ADDENDUM, WHICH WERE APPROVED BY RIDEM WITH THE OCTOBER 27, 2017 STRAP APPROVAL.



NATIONAL GRID LIQUEFACTION FACILITY PERIMETER AIR MONITORING PROGRAM PROVIDENCE, RHODE ISLAND

Summary Figure Week of 10-12-2020

PREPARED BY:				PREPARED FOR:		
GZA GeoEnvironmental, Inc. Engineers and Scientists www.gza.com				national grid		
PROJ MGR:	SDN	REVIEWED BY:	MSK	CHECKED	BY: MSK	FIGURE
DESIGNED BY:	SDN	DRAWN BY:	LDT	SCALE:	AS NOTED	1
DATE:		PROJECT NO		REVISIO	N NO.]
W/O 10 12 2020		33554.04		0		SHEET NO