

GZA GeoEnvironmental, Inc.

188 Valley Street, Suite 300

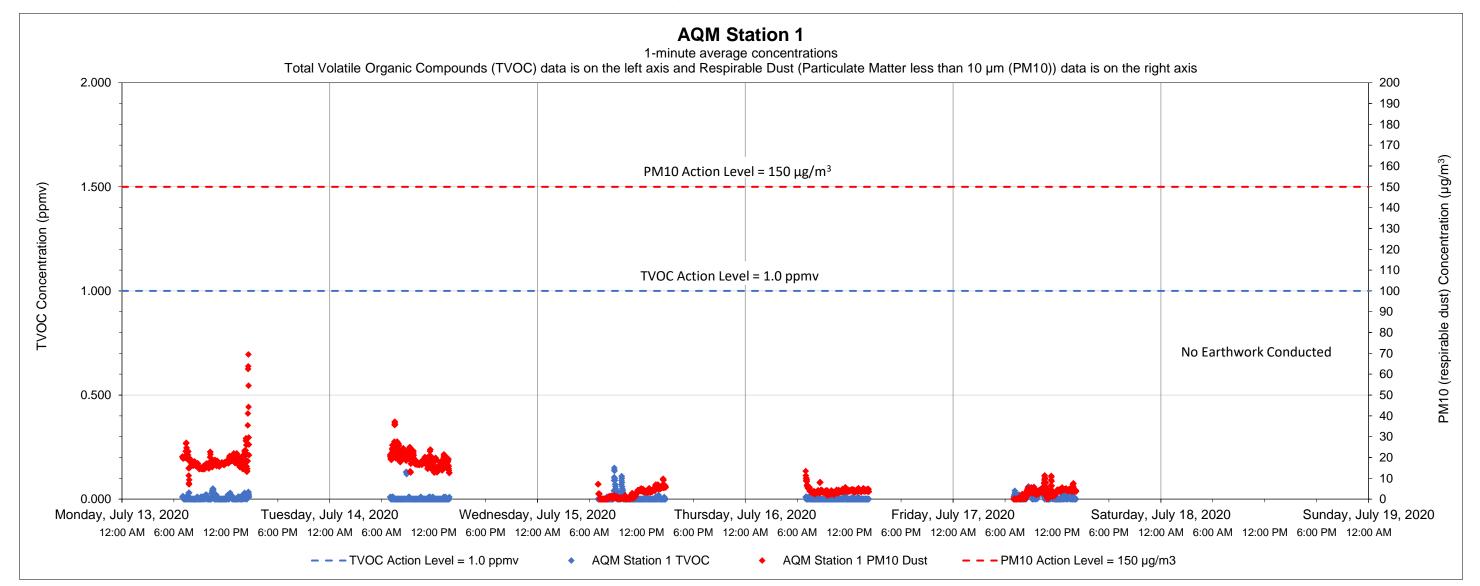
Provid	rovidence, Rhode Island 02909					20/2020	Job No	. 03.0033554.04	
		0 (fax) 401.751.8613			Attention: Mr. Joseph Martella				
		(1011)							
To:	Rhod	e Island Department of Envi	ronmenta	l Management	Re: Liquefaction Facility Project				
		e of Land Revitalization and		-	P Perimeter Air Qua		itoring (AQM)		
	Mana	ngement		-	Terminal Road/ 642				
		romenade Street			-	dence, Rhode Island			
	Provi	dence, Rhode Island 02908			1	Remediation File No.		152	
					0.00				
We ar	e send	ling you:							
	S	Shop Drawings	Х	Attached	Chan	nge Order		Samples	
			<u></u>	_				'	
	C	Copy of Letter		Prints	Plans	S		Specifications	
	l	Jnder Separate Cover, the fo	ollowing It	ems:	via:				
How S	hipped:	:							
	X Via	a Email		Courier	Regula	ır Mail	I	Hand Delivered/Picked Up	
	ription								
		10nitoring (AQM) Results – 3/2020 (7/13/2020, 7/14/20	020, 7/15,	/2020, 7/16/2020 a	nd 7/17/2020)				
			M Station		,,,				
			QM Statio	n 5 Graph					
			QM Statio						
		mmary Figure (Note, AQM S					-		
comr	nunicat	ion performance. The radio	communi	cation performance	e did not impac	t data collection or i	reporting	3)	
ГНЕЅЕ	ARE TR	ANSMITTED as Checked Be	low:						
	For A	Approval	Α	pproved as Submitt	ed	Resubmit Copies for Approval			
Χ	For Y	our Use	A	pproved as Noted		Submit Copies for	Submit Copies for Distribution		
	As Re	equested		eturned for Correct	ions	Return Correcte	d Prints		
	_	Review and Comment				PRINTS RETURN	ED AFTER	R LOAN TO US	
	_	BIDS DUE:				_			
Comm	ents:								
Сору	To:	Amy Willoughby - Nationa			Signed:	Sara Haupt, P.E.			
		William Howard - Nationa	ai Grid LN	J LLC		Assistant Project	t Manage	er	

TRANSMITTAL

Liquefaction Facility Project -

STRAP Perimeter Air Quality Monitoring (AQM)

121 Terminal Road / 642 Allens Avenue, Providence, Rhode Island



Date	Time	Constituent	Observed Range of Sustained Readings	Response Actions Performed
None				

Data Summary Statistics								
TVOCs average concentration	0.01	ppm						
TVOCs maximum concentration	0.15	ppm						
TVOCs action level	1	ppm						
PM10 average concentration	9.24	μg/m³						
PM10 maximum concentration	69.46	μg/m³						
PM10 action level	150	μg/m³						

Equipment Notes

AQM Station 1 was relocated approximately 75 feet southwest of its original location to improve radio communication performance.

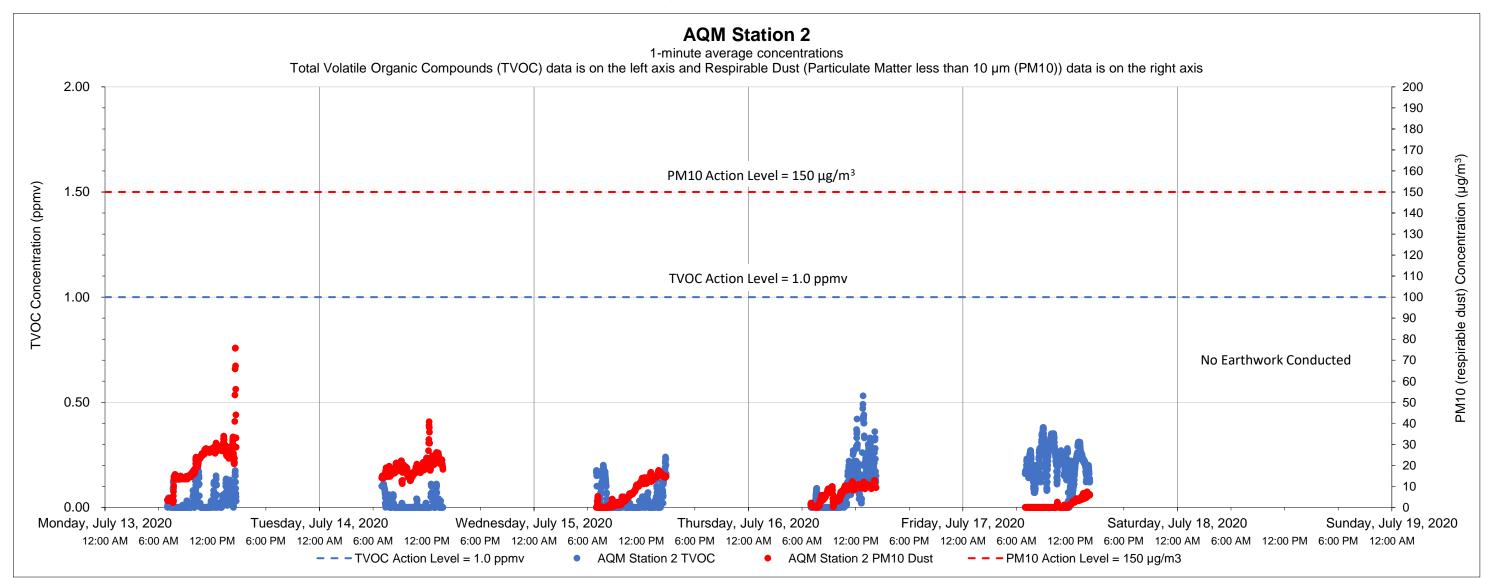
The radio communication performance did not impact data collection or reporting.

- 1) Transient readings were conducted over a one minute time period. A reading is sustained if it is held for over a five minute time period.
- 2) The location of each AQM Station is presented on the attached summary figure.
- 3) Air quality monitoring performed in accordance with the May 12, 2017 Short Term Response Action Plan (STRAP), the October 11, 2017 STRAP Addendum (including Attachment N Clarifications to the Proposed Air Monitoring Program for STRAP Activities) and the October 27, 2017 Short Term Response Action Approval Letter issued by RIDEM. Monitoring conducted during active STRAP activities.

Liquefaction Facility Project -

STRAP Perimeter Air Quality Monitoring (AQM)

121 Terminal Road / 642 Allens Avenue, Providence, Rhode Island



Date	Time	Constituent	Observed Range of Sustained Readings	Response Actions Performed
None				

Data Summary Statistics							
TVOCs average concentration	0.08	ppm					
TVOCs maximum concentration	0.53	ppm					
TVOCs action level	1	ppm					
PM10 average concentration	11.06	μg/m³					
PM10 maximum concentration	75.81	μg/m³					
PM10 action level	150	μg/m³					

Equipment Notes

AQM Station 1 was relocated approximately 75 feet southwest of its original location to improve radio communication performance.

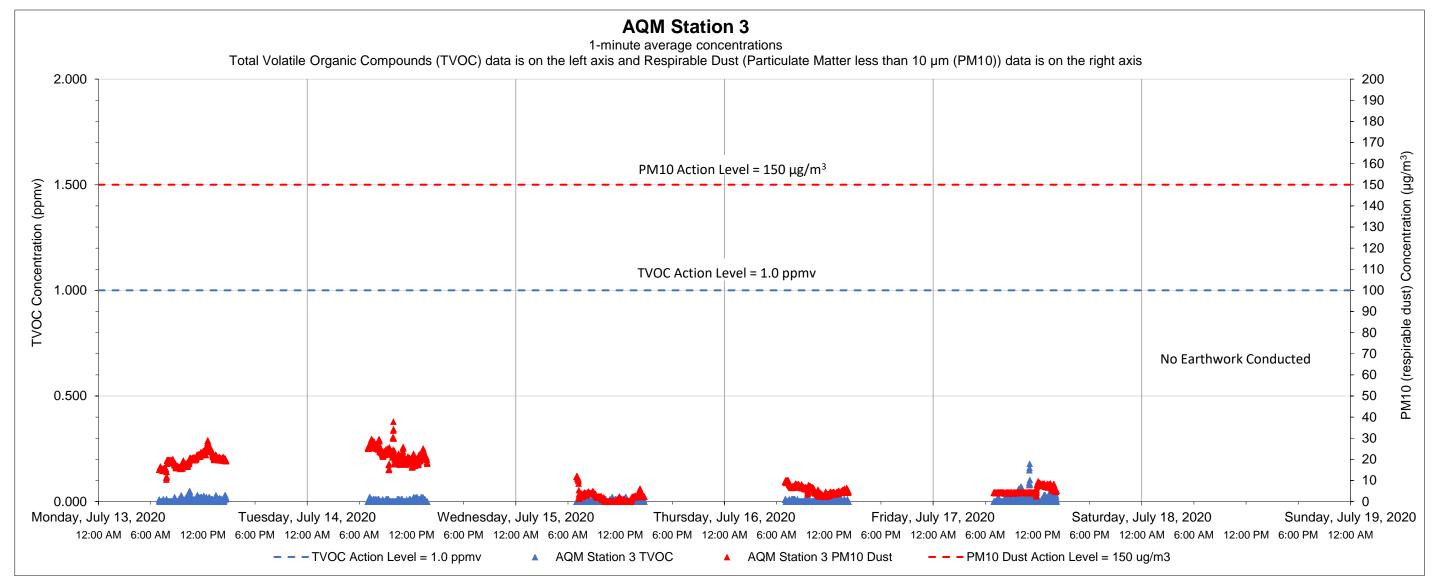
The radio communication performance did not impact data collection or reporting.

- 1) Transient readings were conducted over a one minute time period. A reading is sustained if it is held for over a five minute time period.
- 2) The location of each AQM Station is presented on the attached summary figure.
- 3) Air quality monitoring performed in accordance with the May 12, 2017 Short Term Response Action Plan (STRAP), the October 11, 2017 STRAP Addendum (including Attachment N Clarifications to the Proposed Air Monitoring Program for STRAP Activities) and the October 27, 2017 Short Term Response Action Approval Letter issued by RIDEM. Monitoring conducted during active STRAP activities.

Liquefaction Facility Project -

STRAP Perimeter Air Quality Monitoring (AQM)

121 Terminal Road / 642 Allens Avenue, Providence, Rhode Island



Da	ate	Time	Constituent	Observed Range of Sustained Readings	Response Actions Performed
No	one				

Data Summary Statistics	5	
TVOCs average concentration	0.01	ppm
TVOCs maximum concentration	0.18	ppm
TVOCs action level	1	ppm
PM10 average concentration	10.77	μg/m³
PM10 maximum concentration	37.84	μg/m³
PM10 action level	150	μg/m³

Equipment Notes

AQM Station 1 was relocated approximately 75 feet southwest of its original location to improve radio communication performance.

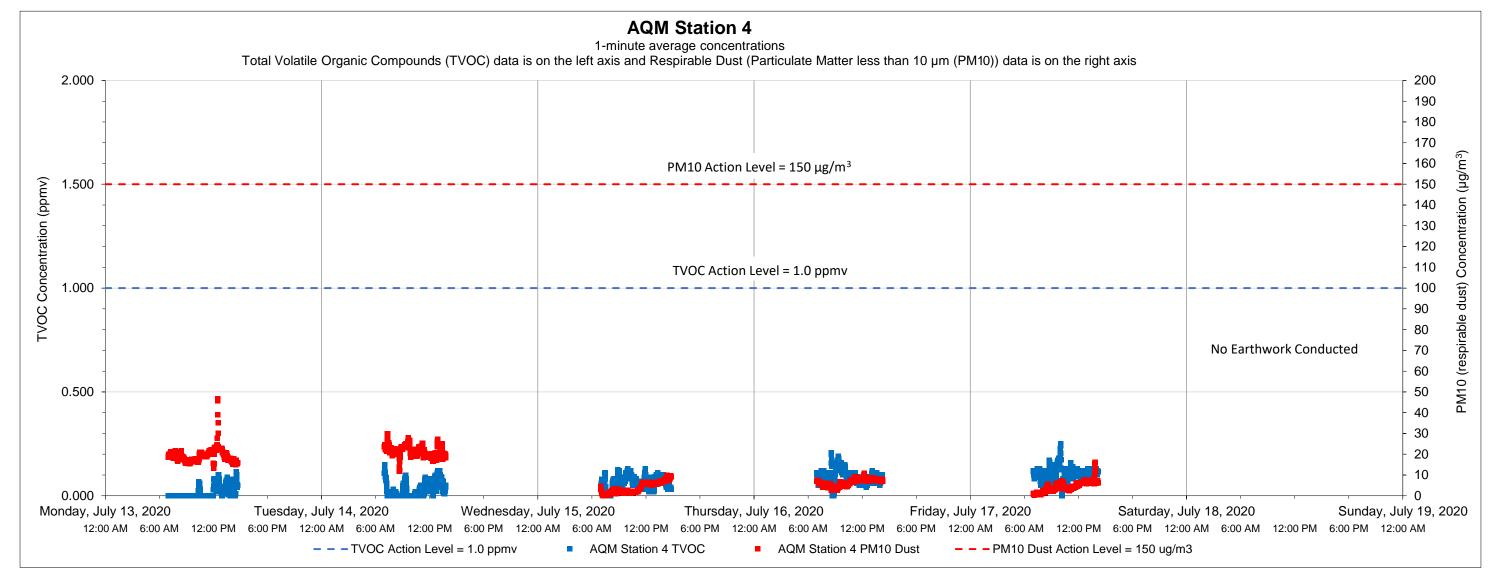
The radio communication performance did not impact data collection or reporting.

- 1) Transient readings were conducted over a one minute time period. A reading is sustained if it is held for over a five minute time period.
- 2) The location of each AQM Station is presented on the attached summary figure.
- 3) Air quality monitoring performed in accordance with the May 12, 2017 Short Term Response Action Plan (STRAP), the October 11, 2017 STRAP Addendum (including Attachment N Clarifications to the Proposed Air Monitoring Program for STRAP Activities) and the October 27, 2017 Short Term Response Action Approval Letter issued by RIDEM. Monitoring conducted during active STRAP activities.

Liquefaction Facility Project -

STRAP Perimeter Air Quality Monitoring (AQM)

121 Terminal Road / 642 Allens Avenue, Providence, Rhode Island



Date	Time	Constituent	Observed Range of Sustained Readings	Response Actions Performed
None				

Equipment Notes
AQM Station 1 was relocated approximately 75 feet southwest of its original location to improve radio communication performance.
The radio communication performance did not impact data collection or reporting.

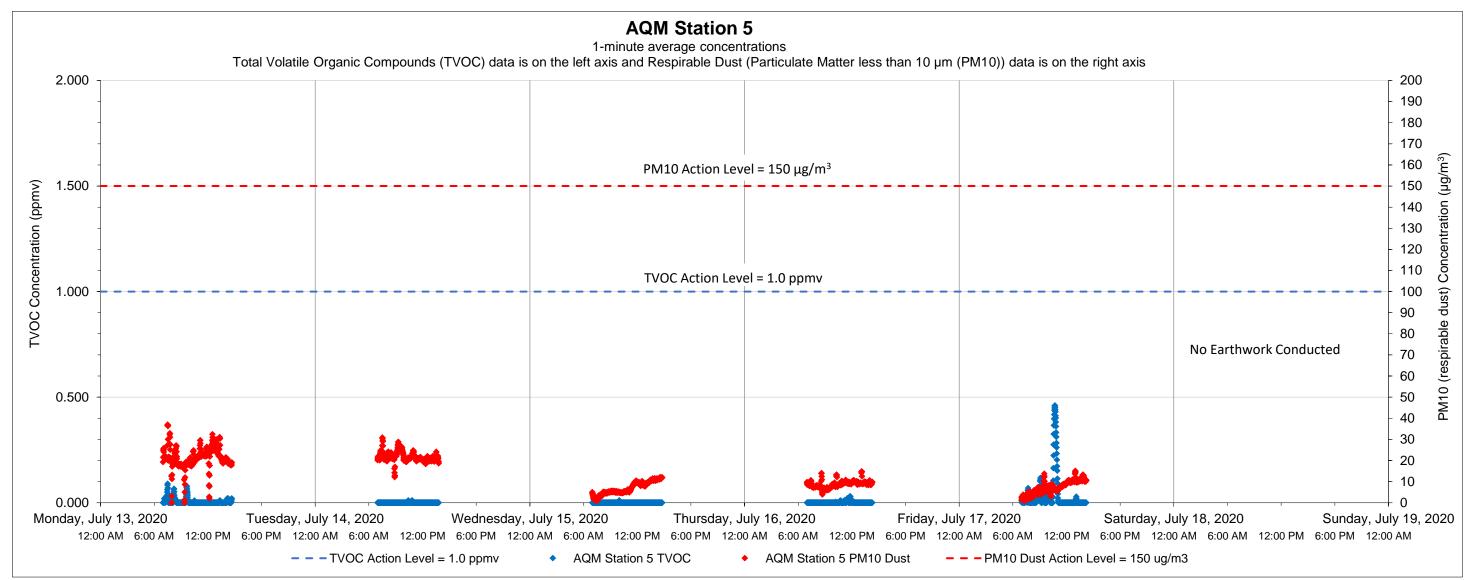
Data Summary Statistics							
TVOCs average concentration	0.06	ppm					
TVOCs maximum concentration	0.25	ppm					
TVOCs action level	1	ppm					
PM10 average concentration	10.80	μg/m ³					
PM10 maximum concentration		$\mu g/m^3$					
PM10 action level	150	μg/m³					

- 1) Transient readings were conducted over a one minute time period. A reading is sustained if it is held for over a five minute time period.
- 2) The location of each AQM Station is presented on the attached summary figure.
- 3) Air quality monitoring performed in accordance with the May 12, 2017 Short Term Response Action Plan (STRAP), the October 11, 2017 STRAP Addendum (including Attachment N Clarifications to the Proposed Air Monitoring Program for STRAP Activities) and the October 27, 2017 Short Term Response Action Approval Letter issued by RIDEM. Monitoring conducted during active STRAP activities.

Liquefaction Facility Project -

STRAP Perimeter Air Quality Monitoring (AQM)

121 Terminal Road / 642 Allens Avenue, Providence, Rhode Island



Date	Time	Constituent	Observed Range of Sustained Readings	Response Actions Performed
None				

Data Summary Statistics							
TVOCs average concentration	0.01	ppm					
TVOCs maximum concentration	0.46	ppm					
TVOCs action level	1	ppm					
PM10 average concentration	12.99	μg/m³					
PM10 maximum concentration		$\mu g/m^3$					
PM10 action level	150	μg/m³					

Equipment Notes

AQM Station 1 was relocated approximately 75 feet southwest of its original location to improve radio communication performance.

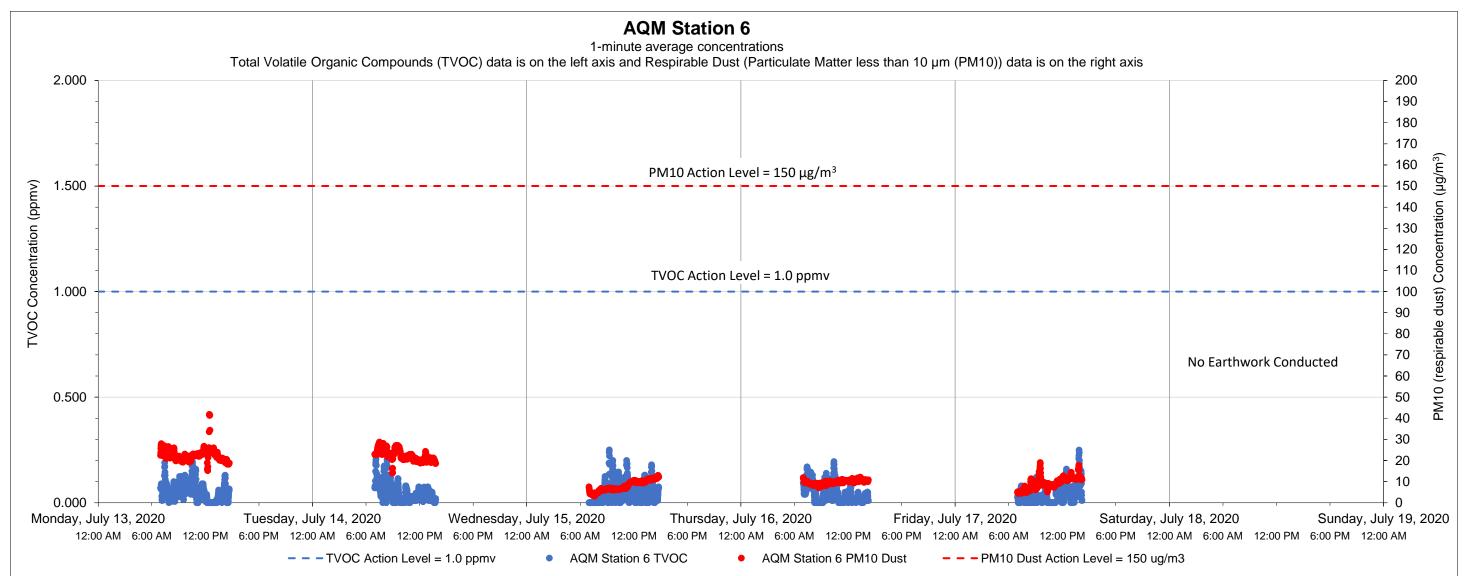
The radio communication performance did not impact data collection or reporting.

- 1) Transient readings were conducted over a one minute time period. A reading is sustained if it is held for over a five minute time period.
- 2) The location of each AQM Station is presented on the attached summary figure.
- 3) Air quality monitoring performed in accordance with the May 12, 2017 Short Term Response Action Plan (STRAP), the October 11, 2017 STRAP Addendum (including Attachment N Clarifications to the Proposed Air Monitoring Program for STRAP Activities) and the October 27, 2017 Short Term Response Action Approval Letter issued by RIDEM. Monitoring conducted during active STRAP activities.

Liquefaction Facility Project -

STRAP Perimeter Air Quality Monitoring (AQM)

121 Terminal Road / 642 Allens Avenue, Providence, Rhode Island



Date	Time	Constituent	Observed Range of Sustained Readings	Response Actions Performed
None				

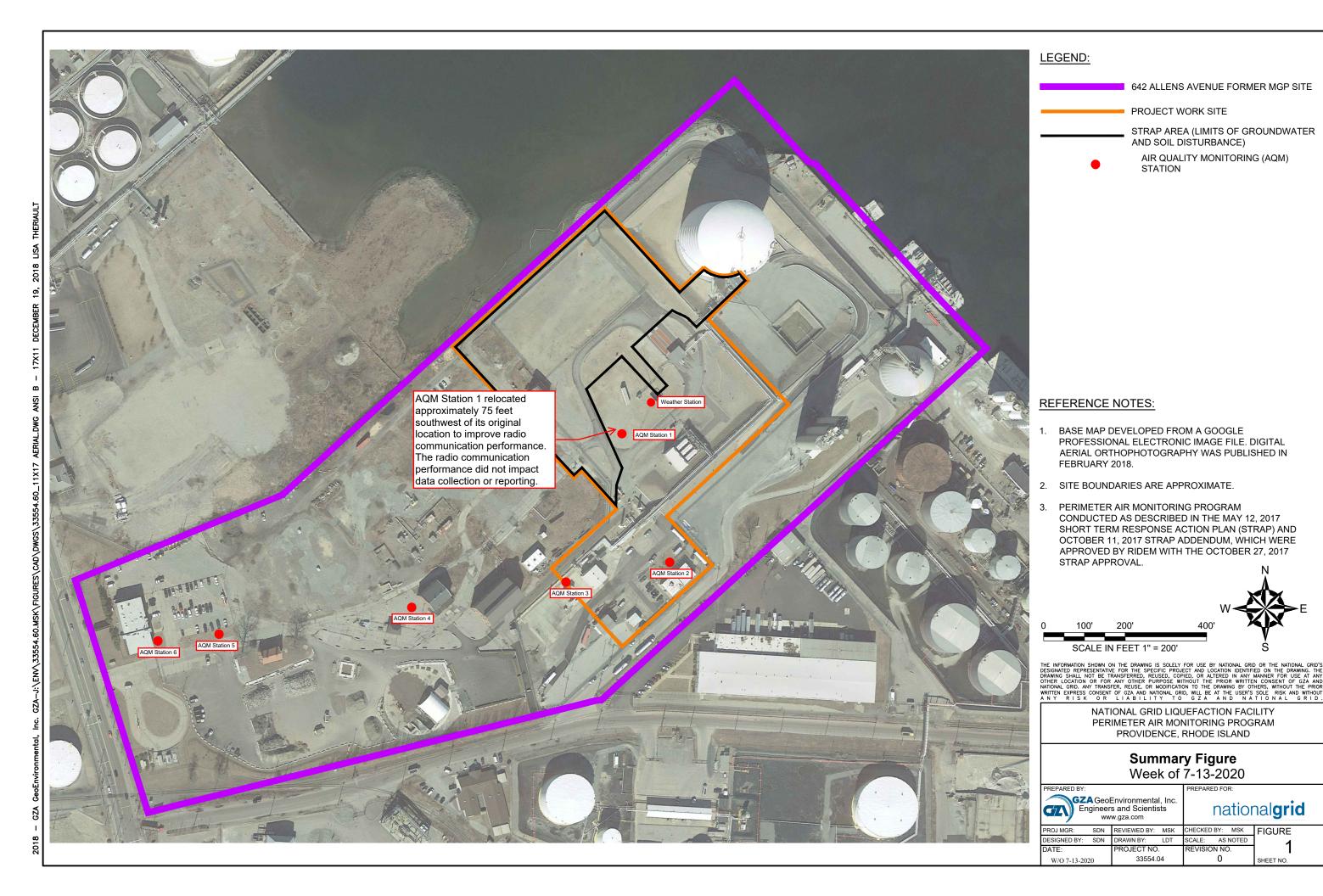
Data Summary Statistics				
TVOCs average concentration	0.04	ppm		
TVOCs maximum concentration	0.25	ppm		
TVOCs action level	1	ppm		
PM10 average concentration	14.22	μg/m³		
PM10 maximum concentration		μg/m³		
PM10 action level	150	μg/m³		

Equipment Notes

AQM Station 1 was relocated approximately 75 feet southwest of its original location to improve radio communication performance.

The radio communication performance did not impact data collection or reporting.

- 1) Transient readings were conducted over a one minute time period. A reading is sustained if it is held for over a five minute time period.
- 2) The location of each AQM Station is presented on the attached summary figure.
- 3) Air quality monitoring performed in accordance with the May 12, 2017 Short Term Response Action Plan (STRAP), the October 11, 2017 STRAP Addendum (including Attachment N Clarifications to the Proposed Air Monitoring Program for STRAP Activities) and the October 27, 2017 Short Term Response Action Approval Letter issued by RIDEM. Monitoring conducted during active STRAP activities.



nationalgrid

CHECKED BY: MSK FIGURE