
Freshwater Aquatic Invasive Species in Rhode Island

Species-specific Statewide Distributions

November 2024











Rhode Island Department of Environmental Management Office of Water Resources 235 Promenade Street – Room 200 Providence, RI 02908

Acknowledgements

The Rhode Island Department of Environmental Management's aquatic invasive species (AIS) monitoring activities are supported in part with funding from the State of RI as authorized under R.I. Gen. Laws § 46-33-2, as well as federal funding in coordination with the Rhode Island Coastal Resources Management Council, provided by the United States Fish and Wildlife Service under The Aquatic Nuisance Species Task Force as authorized under Section 1204 of the Aquatic Nuisance Species Prevention and Control Act. Many thanks to over thirty Seasonal Technical Support Interns, and other staff in the RIDEM Office of Water Resources who have contributed (in fieldwork or office capacities) to documenting these invasives each year since 2007. For specific questions about this document, please contact Katie DeGoosh-DiMarzio at (401) 222-4700 x 7211 or email katie.degoosh@dem.ri.gov.

Photo Documentation*

Cover photos by RIDEM: Water Chestnut in Central Pond, East Providence (2022); Asian Clam in Lake Mishnock, Coventry (2015); Sacred Lotus in Meshanticut Pond, Cranston (2018); Hydrilla in Worden Pond, South Kingstown (2023)

Photo of variable milfoil (pages 1-7) by RIDEM, taken at Locustville Pond, Hopkinton, 2015

Photo of fanwort (pages 8-14) by RIDEM, taken from Johnson's Pond (Flat Riv. Res.), Coventry, 2008

Photo of water chestnut (pages 15-17) by RIDEM, taken at Chapman Pond, Westerly, 2009

Photo of Curly-leaf pondweed (pages 18-20) by RIDEM, taken from Pawtuxet River (mainstem), 2009

Photo of mudmat (pages 21 &22) by RIDEM, taken from Yawgoo Pond, South Kingstown, 2010

Photo of Eurasian milfoil (pages 23-25) by RIDEM, taken from Blackstone River, 2009

Photo of spiny naiad (pages 26 & 27) by RIDEM, taken at Chapman Pond, Westerly, 2010

Photo of inflated bladderwort (pages 28 & 29) by RIDEM, taken from Spring Lake, Burrillville, 2010

Photo of water hyacinth (page 30 & 31) by RIDEM, taken at Pawcatuck River, White Rock Dam, 2012

Photo of Brazilian elodea (page 32 & 33) by RIDEM, taken from Arnold Pond, Coventry, 2009

Photo of yellow floating heart (page 34 & 35) by RIDEM, taken at Dexter Pond, Scituate, 2010

Photo of Hydrilla (page 36 & 37) by RIDEM, taken from Indian Lake, South Kingstown, 2023

Photo of American lotus (page 38 & 39) by RIDEM, taken at Chapman Pond, Westerly, 2010

Photo of parrot feather (page 40 & 41) by RIDEM, at Pocasset Pond (Memorial Park Pond), Johnston, 2014

Photo of sacred lotus (page 42 & 43) by RIDEM, taken at Meshanticut Pond, Cranston, 2018

Photo of Chinese mystery snail (page 44) by RIDEM, taken at Oak Swamp Reservoir, Johnston, 2009

Photo of Chinese mystery snail (pages 45 & 46) by RIDEM, taken at Turner Reservoir, E. Providence, 2011

Photo of Asian clam (pages 47-49) by RIDEM, taken from Lake Mishnock, West Greenwich, 2009

Overview and Contents

Between 2007 and 2024 the Rhode Island Department of Environmental Management, Office of Water Resources (OWR) has been documenting the presence of aquatic invasive species (AIS) in lakes, ponds and rivers, statewide. RIDEM OWR monitors approximately 20 lakes or ponds during the summer by visually surveying for invasives, and as resources allow, may visit additional ponds in response to public concerns. To date, RIDEM has visited 172 lakes or ponds, and visited hundreds of sites on streams and in rivers.

As of November 2024, at least one invasive species was documented by RIDEM staff at 114 lakes or ponds (66% of the visited locations) in addition to invasives found at sites along 30 distinct rivers. A map of this data and list of each location by town, with the invasives species that were identified can be downloaded here: http://www.dem.ri.gov/programs/benviron/water/wetlands/pdfs/invasive.pdf. Provided herein are maps showing the species-specific statewide distribution of 16 different invasive species (see page number below) accompanied by a list of locations where the species was documented (plants in order below from most common to least common invasive plant in RI).

Number of Documented Freshwaters with Invasive Species (as of November 14, 2024) (listed most common to least common)

| Invasive Species | Scientific Name | Rivers | Lakes/Ponds | Total | Page Number |
|------------------------------|--|--------|-------------|------------------|---|
| 1. Variable milfoil | Myriophyllum heterophyllum | 19 | 73 | 92 | (4) |
| 2. Fanwort | Cabomba caroliniana | 16 | 63 | 79 | (11) |
| 3. Water chestnut | Trapa natans | 4 | 23 | 27 | (18) |
| 4. Curly-leaf pondweed | Potamogeton crispus | 7 | 14 | 21 | (22) |
| 5. Mudmat | Glossostigma cleistanthum | 0 | 13 | 13 | (25) |
| 6. Eurasian milfoil | Myriophyllum spicatum | 2 | 11 | 13 | (27) |
| 7. Spiny naiad | Najas minor | 0 | 11 | 11 | (30) |
| 8. Inflated bladderwort | Utricularia inflata | 0 | 11 | 11 | (32) |
| 9. Water hyacinth | Eichhornia crassipes | 1 | 4 | 5 | (34) |
| 10. Brazilian elodea | Egeria densa | 0 | 5 | 5 | (36) |
| 11. Yellow floating heart | Nymphoides peltata | 0 | 3 | 3 | (38) |
| 12. Hydrilla | Hydrilla verticillatta | 0 | 3 | 3 | (40) |
| 13. American lotus | Nelumbo lutea | 0 | 2 | 2 | (42) |
| 14. Parrot feather | Myriophyllum aquaticum | 0 | 1 | 1 | (44) |
| 15. Sacred lotus | Nelumbo nucifera | 0 | 1 | 1 | (46) |
| 16. Chinese mystery snail | Cipangopadula chinensis | 3 | 29 | 32 | (48) |
| 17. Asian clam | Corbicula fluminea | 8 | 20 | 28 | (52) |
| wi | Total waterbodies th at least one invasive* | 30 | 114 | more t specie | waterbodies have han one invasive s; therefore, total listinct waterbodies |

Fact Sheets

For more information on the specific invasive species, fact sheets are also available on the RIDEM website:

American Lotus

http://www.dem.ri.gov/programs/benviron/water/quality/surfwq/aisfs/lotus-fs.pdf

Asian Clam

http://www.dem.ri.gov/programs/benviron/water/quality/surfwq/aisfs/corflu-fs.pdf

Brazilian Elodea

http://www.dem.ri.gov/programs/benviron/water/quality/surfwq/aisfs/egeden-fs.pdf

Chinese Mystery Snail

http://www.dem.ri.gov/programs/benviron/water/quality/surfwq/aisfs/cipchi-fs.pdf

Curly-leaf Pondweed

http://www.dem.ri.gov/programs/benviron/water/quality/surfwq/aisfs/potcri-fs.pdf

Eurasian milfoil

http://www.dem.ri.gov/programs/benviron/water/quality/surfwq/aisfs/myrspi-fs.pdf

Fanwort

http://www.dem.ri.gov/programs/benviron/water/quality/surfwq/aisfs/cabcar-fanwort-fs.pdf

Inflated Bladderwort

http://www.dem.ri.gov/programs/benviron/water/quality/surfwq/aisfs/bladderwort-fs.pdf

Mudmat

http://www.dem.ri.gov/programs/benviron/water/quality/surfwq/aisfs/glocle-fs.pdf

Parrot Feather

http://www.dem.ri.gov/programs/benviron/water/quality/surfwq/aisfs/myraqu-fs.pdf

Spiny Naiad

http://www.dem.ri.gov/programs/benviron/water/quality/surfwq/aisfs/najmin-fs.pdf

Variable Milfoil

http://www.dem.ri.gov/programs/benviron/water/quality/surfwq/aisfs/variable-milfoil-fs.pdf

Water Chestnut

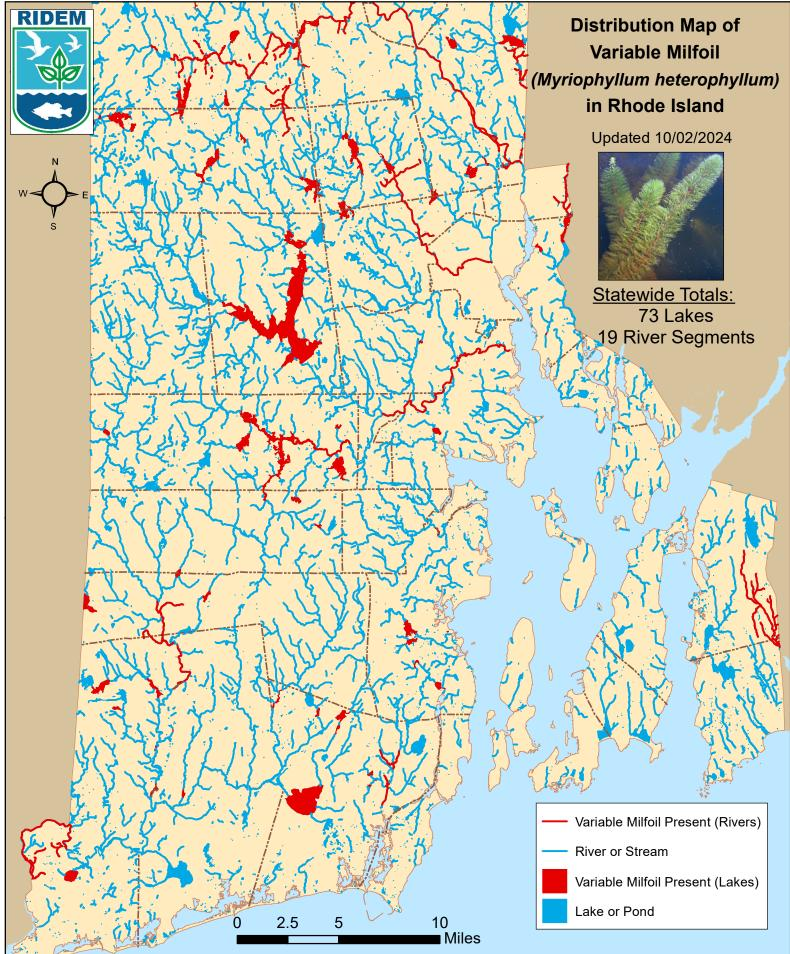
http://www.dem.ri.gov/programs/benviron/water/quality/surfwq/aisfs/tranat-fs.pdf

Water Hyacinth

http://www.dem.ri.gov/programs/benviron/water/quality/surfwq/aisfs/eiccra-fs.pdf

Yellow Floating Heart

http://www.dem.ri.gov/programs/benviron/water/quality/surfwq/aisfs/nympel-fs.pdf



Note: Documentation based on surveys performed 2007-2024 by Rhode Island Department of Environmental Management (RIDEM) Office of Water Resources. AIS refers only to those plant species present in the floating and submergent plant communities. More informationally online: http://www.dem.ri.gov/programs/water/quality/surface-water/aisplant.php



| wn Waterbody Name | First documented | Last Surveye |
|---|------------------|--------------|
| /ERS | | |
| Abbott Run Brook North & Tribs | 7/7/2009 | 6/22/2022 |
| 2 Adamsville Brook & Tribs | 9/7/2012 | 9/7/2012 |
| 3 Blackstone River (Seg A) | 7/22/2009 | 6/20/2023 |
| 4 Branch River & Tribs (Seg A) | 7/15/2009 | 7/20/200 |
| 5 Branch River & Tribs (Seg B) | 7/15/2009 | 7/15/200 |
| 6 Clear River & Tribs (Seg C) | 8/1/2007 | 10/12/202 |
| 7 Clear River (Seg D) | 8/1/2007 | 8/1/200 |
| 8 Pawcatuck River & Tribs | 8/6/2009 | 9/8/2020 |
| 9 Pawtuxet River (Main Stem) | 6/28/2010 | 9/9/202 |
| 10 Pawtuxet River (South Branch Seg A) | 6/27/2018 | 6/27/201 |
| 11 Saugatucket River & Tribs | 7/20/2010 | 7/20/201 |
| 12 Tarkiln Brook & Tribs (Seg A) | 7/20/2009 | 7/20/200 |
| 13 Tarkiln Brook & Tribs (Seg B) | 5/20/2009 | 7/20/200 |
| 14 Ten Mile River & Tribs (Seg A) | 8/10/2007 | 8/1/202 |
| 15 Wood River & Tribs (Seg A) | 7/9/2009 | 7/10/200 |
| 16 Wood River (Seg B) | 9/30/2008 | 8/16/201 |
| 17 Woonasquatucket River & Tribs (Seg B) | 6/1/2009 | 6/28/201 |
| 18 Woonasquatucket River & Tribs (Seg C) | 6/1/2009 | 6/4/201 |
| 19 Woonasquatucket River (Seg D) | 6/17/2009 | 6/28/201 |

RI lakes and river segments with variable milfoil as of 10/30/2024



| own Waterbody Name | First documented | Last Surveyed |
|---|--|---------------|
| urrillville | | |
| 20 Echo Lake (Pascoag Reservoir) | 9/12/2008 | 9/13/2012 |
| 21 Round Top State Pond | 6/11/2010 | 6/26/2019 |
| 22 Spring Lake (Herring Pond) | 6/3/2010 | 8/24/2023 |
| 23 | and the second s | |
| Sucker Pond | 8/20/2018 | 8/20/2018 |
| entral Falls 24 | | |
| Valley Falls Pond | 8/9/2017 | 9/16/2022 |
| oventry | | |
| 25 Carbuncle Pond | 6/15/2009 | 8/31/2020 |
| 26 Coventry Reservoir (Stump Pond) | 9/4/2008 | 9/27/2023 |
| 27 Flat River Reservoir (Johnson Pond) | 8/22/2008 | 10/13/2023 |
| 28 Tiogue Lake | 9/5/2007 | 8/19/2024 |
| 29 Upper Dam Pond | 8/28/2020 | 8/28/2020 |
| 30 | | 1960 |
| Meshanticut Pond | 8/6/2018 | 7/10/2024 |
| umberland | | |
| 31 Arnold Mills Reservoir (Pawtucket Reservoir |) 6/24/2011 | 6/24/2011 |
| 32 Carls Pond | 9/1/2020 | 8/17/2023 |
| 33 Happy Hollow Pond | 8/18/2010 | 8/18/2010 |
| 34 Robin Hollow Pond | 8/18/2010 | 8/18/2010 |
| 35 Sneech Pond | 6/3/2010 | 9/24/2018 |
| 36 | 0,0/2010 | 5/24/2010 |
| Sylvn's Pond (Sylvn's Brook Pond) | 8/7/2014 | 10/4/2017 |



| Town Waterbody Name | First documented | Last Surveyed |
|--|------------------|---------------|
| East Providence | | |
| 37 Central Pond | 9/30/2009 | 8/13/2020 |
| 38 | - Alto | |
| Omega Pond 39 | 6/17/2022 | 7/5/2023 |
| Willet Pond | 9/11/2012 | 8/1/2022 |
| Exeter | | |
| 40 Beach Pond | 6/19/2019 | 6/19/2019 |
| 41 Boone Lake | 8/25/2011 | 8/25/2011 |
| 42 Breakheart Pond | 9/5/2007 | 8/19/2020 |
| Foster | | |
| 43 Shippee Saw Mill Pond Glocester | 9/26/2007 | 9/17/2024 |
| <u>44</u> | | 1 |
| Bowdish Reservoir | 9/25/2007 | 6/15/2018 |
| 45 Clarksville Pond | 6/30/2010 | 8/24/2018 |
| 46 Hawkins Pond (Glocester) | 9/28/2016 | 9/28/2016 |
| 47 Keech Pond | 9/26/2007 | 9/10/2024 |
| 48 Lake Washington | 8/2/2007 | 6/10/2019 |
| 49 Sawmill Pond | 6/30/2010 | 9/5/2018 |
| 50 Smith & Sayles Reservoir | 9/26/2007 | 8/30/2021 |
| 51 Spring Grove Pond | 10/5/2009 | 9/13/2024 |
| 52 Waterman Reservoir | 7/17/2009 | 7/27/2016 |
| Hopkinton | | |
| 53 Alton Pond | 9/5/2007 | 9/28/2023 |
| 54 | 01012001 | 0.20/2020 |

RI lakes and river segments with variable milfoil as of 10/30/2024



| Town Waterbody Name | First documented | Last Surveyed |
|--------------------------------------|------------------|---------------|
| Hopkinton | | |
| 54 Ashville Pond | 9/5/2007 | 7/5/2019 |
| 55 | 5/5/2001 | |
| Locustville Pond | 9/3/2008 | 9/14/2023 |
| 56 Wincheck Pond | 6/2/2011 | 6/2/2011 |
| 57 | 0/20/2000 | 0/4/2024 |
| Wyoming Pond Johnston, Smithfield | 9/30/2008 | 9/4/2024 |
| 58 | | |
| Slack's Reservoir | 7/13/2009 | 11/7/2023 |
| Lincoln | | |
| 59 Barney Pond | 6/29/2022 | 7/1/2024 |
| 60 Olney Pond | 5/27/2010 | 6/27/2024 |
| North Kingstown | | |
| 61 | 0/40/2007 | 0/0/2024 |
| Belleville Ponds | 9/10/2007 | 8/8/2024 |
| Carr Pond (N. Kingstown) | 9/28/2009 | 6/16/2016 |
| 63 Mill Pond (NK) | 8/2/2018 | 8/2/2018 |
| 64 Potowomut Pond | 8/29/2008 | 8/17/2021 |
| 65 Secret Lake | 7/3/2009 | 6/18/2010 |
| 66 | | |
| Silver Spring Lake | 8/27/2009 | 9/21/2023 |
| North Providence 67 | Maria | |
| Wenscott Reservoir (Twin Rivers) | 6/10/2009 | 8/3/2022 |
| North Smithfield | | |
| 68 Slatersville Reservoir | 9/25/2007 | 8/22/2024 |
| 69 Tarkiln Pond | 6/25/2009 | 9/24/2024 |
| Richmond | 0/20/2000 | 512412024 |

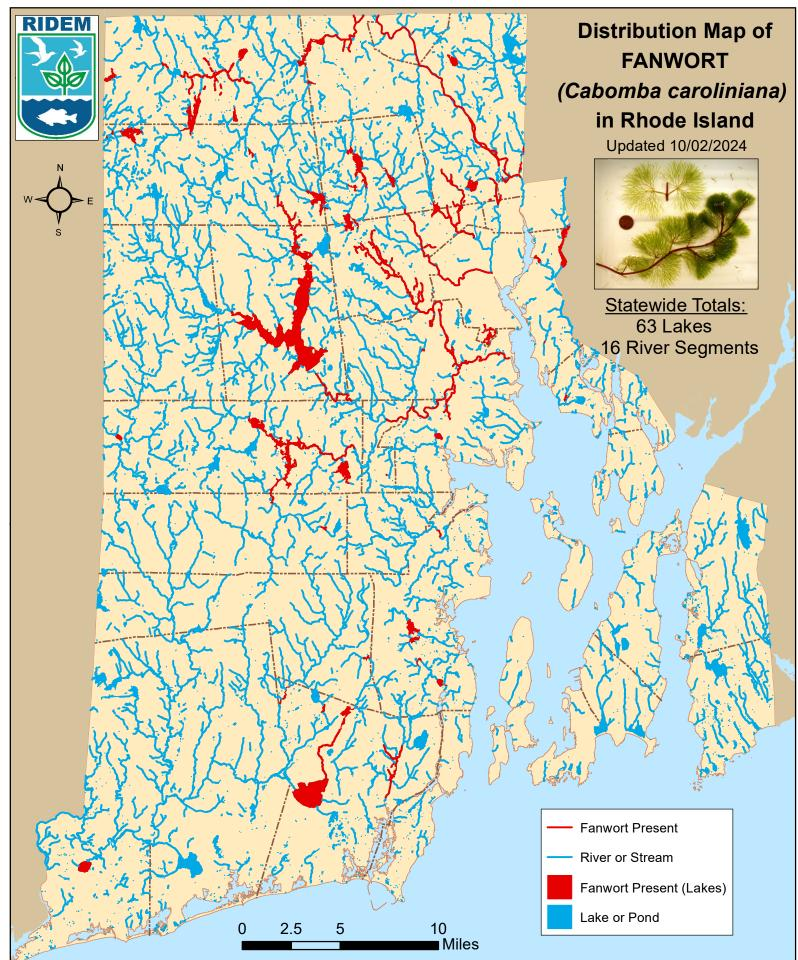


| Town Waterbody Name | First documented | Last Surveyed |
|---|-----------------------|---------------|
| Richmond | | |
| 70 Carolina Trout Pond | 7/9/2009 | 8/28/2017 |
| 71 | | |
| Meadowbrook Pond (Sandy Pond) Scituate | 10/6/2009 | 9/4/2024 |
| 72 | | |
| Peeptoad Pond | 8/23/2012 | 8/23/2012 |
| 73 Regulating Reservoir | 6/17/2010 | 7/11/2012 |
| 74 Scituate Reservoir | 8/2/2011 | 8/3/2011 |
| Smithfield | and the second second | |
| 75 Georgiaville Pond | 8/7/2007 | 6/28/2019 |
| 76 | | |
| Hawkins Pond | 6/23/2015 | 9/14/2018 |
| 77 Woonasquatucket Reservoir (Stump Pone | d) 7/13/2009 | 8/14/2024 |
| South Kingstown | | |
| 78 Asa Pond | 7/2/2019 | 9/5/2024 |
| 79 Barber Pond | 8/29/2007 | 9/16/2024 |
| 80 Glen Rock Reservoir | 7/1/2010 | 9/6/2018 |
| 81 | | |
| Hundred Acre Pond | 9/3/2009 | 9/3/2009 |
| 82 Peace Dale Reservoir | 7/12/2012 | 9/6/2024 |
| 83 Rocky Brook Reservoir | 6/14/2010 | 8/2/2018 |
| 84 Thirty Acre Pond | 9/3/2009 | 9/3/2009 |
| 85 | 51512005 | 9/5/2009 |
| Worden Pond | 10/2/2009 | 9/21/2024 |
| <u>Narwick</u> | | |
| 86 Gorton Pond | 8/2/2022 | 8/19/2024 |

9 of 54



| Town | Waterbody Name | First documented | Last Surveyed |
|----------------|----------------|------------------|---------------|
| West Gr | eenwich | | |
| | ishnock Lake | 9/4/2008 | 9/27/2023 |
| | eynolds Pond | 9/5/2007 | 8/5/2024 |
| | arbox Pond | 9/5/2007 | 5/22/2021 |
| Westerly 90 | 2 | | |
| | hapman Pond | 7/14/2020 | 8/10/2022 |
| Woonso | <u>cket</u> | | |
| 91 Sy | vivestre Pond | 5/27/2015 | 7/12/2024 |



Note: Documentation based on surveys performed 2007-2024 by Rhode Island Department of Environmental Management (RIDEM) Office of Water Resources. AIS refers only to those plant species present in the floating and submergent plant communities. More information available online: http://www.dem.ri.gov/programs/water/quality/surface-water/aisplant.php



| Town Waterbody Name | First documented | Last Surveyed |
|--|------------------|---------------|
| RIVERS | | |
| Blackstone River (Seg A) | 7/29/2008 | 6/20/2023 |
| Branch River & Tribs (Seg B) | 7/15/2009 | 7/15/2009 |
| Chipuxet River (Seg C) | 10/2/2009 | 10/2/2009 |
| Clear River & Tribs (Seg C) | 6/25/2009 | 10/12/2023 |
| Moshassuck River & Tribs (Seg B) | 8/17/2009 | 8/17/2009 |
| Pawtuxet River (Main Stem) | 7/30/2008 | 9/9/2020 |
| Pawtuxet River (North Branch Seg B) | 6/17/2019 | 6/17/2019 |
| Pawtuxet River (South Branch Seg A) | 6/27/2018 | 6/27/2018 |
| Peeptoad Brook & Tribs | 7/1/2008 | 7/1/2008 |
| Pocasset River & Tribs (Seg A) | 7/1/2019 | 7/1/2019 |
| Pocasset River & Tribs (Seg B) | 8/8/2018 | 9/5/2018 |
| Saugatucket River & Tribs | 7/20/2010 | 7/20/2010 |
| 13 Three Pond Brook 14 | 6/19/2012 | 6/19/2012 |
| West River & Tribs (Seg B) | 7/14/2009 | 7/14/2009 |
| 15 Woonasquatucket River & Tribs (Seg C) | 8/25/2009 | 6/4/2019 |
| 16 Woonasquatucket River (Seg D) | 6/17/2009 | 6/28/2019 |
| Barrington 17 | | |
| Echo Lake | 9/11/2012 | 9/17/2020 |
| Di lakas and river as maanta with famurant as of 40% | 20004 | 10 - 5 - 1 |



| Town Waterbody Name | First documented | Last Surveyed |
|-------------------------------------|------------------|---------------|
| Burrillville | | 2 / |
| 18 | | |
| Echo Lake (Pascoag Reservoir) | 9/25/2007 | 9/13/2012 |
| 19 | | - |
| Spring Lake (Herring Pond) | 9/25/2007 | 8/24/2023 |
| 20 | 10/9/2009 | 8/20/2018 |
| 21 | 10/5/2005 | 0/20/2010 |
| Wakefield Pond | 9/10/2007 | 9/11/2024 |
| Central Falls | | |
| 22 | (A III) | |
| Valley Falls Pond | 8/9/2017 | 9/16/2022 |
| Coventry | | |
| 23 | 0/5/0007 | 0/24/2020 |
| Carbuncle Pond | 9/5/2007 | 8/31/2020 |
| Flat River Reservoir (Johnson Pond) | 9/5/2007 | 10/13/2023 |
| 25 | | |
| Map <mark>le Root Pond</mark> | 7/27/2016 | 7/27/2016 |
| 26 | | |
| Tiogue Lake | 9/5/2007 | |
| | 9/5/2007 | 8/19/2024 |
| Cranston | | |
| 27 Meshanticut Pond | 8/6/2018 | 7/10/2024 |
| 28 | 0/0/2010 | 1110/2024 |
| Print Works Pond | 8/7/2009 | 8/7/2009 |
| 29 | | |
| Randall Pond | 7/13/2011 | 7/19/2017 |
| Cumberland | | |
| 30 | 0/40/0040 | 0400040 |
| Happy Hollow Pond 31 | 8/18/2010 | 8/18/2010 |
| 31 Robin Hollow Pond | 8/18/2010 | 8/18/2010 |
| 32 | 0/10/2010 | 0,10/2010 |



| Town Waterbody Name | First documented | Last Surveyed |
|--------------------------------------|------------------|---------------|
| Sneech Pond | 6/3/2010 | 9/24/2018 |
| 33 | | |
| Sylvn's Pond (Sylvn's Brook Pond) | 8/7/2014 | 10/4/2017 |
| East Providence | | |
| 34 Central Pond | 9/30/2009 | 8/13/2020 |
| 35 | 5/50/2005 | 0/13/2020 |
| Omega Pond | 6/17/2022 | 7/5/2023 |
| 36 | | |
| Turner Reservoir | 8/12/2020 | 7/26/2024 |
| 37 | Colonation of | |
| Willet Pond | 9/11/2012 | 8/1/2022 |
| Exeter | | |
| 38 The Reservoir | 7/29/2009 | 7/29/2009 |
| 39 | 112912009 | 1/29/2009 |
| Warwick Sportsman's Association Pond | 10/14/2016 | 9/24/2018 |
| Glocester | | |
| 40 | | |
| Bowdish Reservoir | 9/20/2010 | 6/15/2018 |
| 41 | | |
| Clarksville Pond | 6/30/2010 | 8/24/2018 |
| 42 | 0/00/004 0 | 0/00/0040 |
| Hawkins Pond (Glocester) 43 | 9/28/2016 | 9/28/2016 |
| 43 Sawmill Pond | 6/30/2010 | 9/5/2018 |
| 44 | | |
| Spring Grove Pond | 10/5/2009 | 9/13/2024 |
| 45 | | |
| Waterman Reservoir | 7/17/2009 | 7/27/2016 |
| Johnston, Smithfield | | |
| 46 | | |
| Slack Reservoir | 7/13/2009 | 11/7/2023 |
| Lincoln | | |
| 47 | | |



| THE REAL PROPERTY AND A DESCRIPTION OF A | 1311 / 1997 | |
|--|---------------------------|---------------|
| Town Waterbody Name | First documented | Last Surveyed |
| Olney Pond | 9/6/2007 | 6/27/2024 |
| 48 | | |
| Spectacle Pond (Lincoln) | 6/23/2022 | 7/3/2024 |
| North Kingstown | | |
| 49 | | |
| Belleville Ponds | 9/10/2007 | 8/8/2024 |
| 50 | 0/00/0000 | 0/10/0010 |
| Carr Pond (N. Kingstown) | 9/28/2009 | 6/16/2016 |
| Potowomut Pond | 8/29/2008 | 8/17/2021 |
| 52 | 0/23/2000 | 0/11/2021 |
| Secret Lake | 7/3/2009 | 6/18/2010 |
| 53 | | |
| Silver Spring Lake | 9/10/2007 | 9/21/2023 |
| North Providence | | |
| 54 | | |
| Geneva Pond | 7/17/2009 | 5/27/2010 |
| 55 | 10, 111 / All 10 / All 10 | |
| Wenscott Reservoir (Twin Rivers) | 6/10/2009 | 8/3/2022 |
| North Smithfield | | |
| 56 | | |
| Slatersville Reservoir | 10/9/2009 | 8/22/2024 |
| 57 | 0/05/0000 | 0/0//0001 |
| Tarkiln Pond | 6/25/2009 | 9/24/2024 |
| Providence 58 | | |
| | 9/14/2009 | 7/21/2023 |
| Roger Williams Park Ponds | 9/14/2009 | 1121/2023 |
| Scituate 59 | | |
| Peeptoad Pond | 8/23/2012 | 8/23/2012 |
| 60 | 0,20,20,12 | 0,20,20,12 |
| Regulating Reservoir | 6/17/2010 | 7/11/2012 |
| 61 | | |
| Scituate Reservoir | 8/2/2011 | 8/3/2011 |
| Smithfield | | |
| | | |



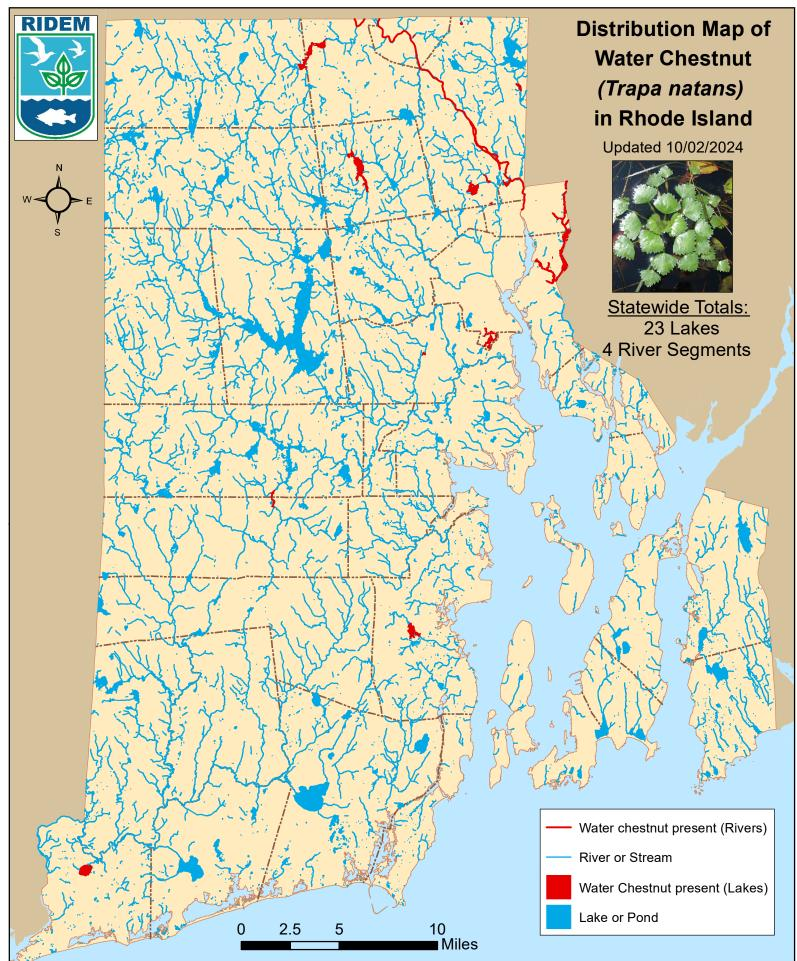
Distribution of fanwort (Cabomba caroliniana) in RI river segments listed first alphabetically; then lakes listed by city or town

| | Waterbody Name | First documented | Last Surveyed |
|---------|--|---------------------|---------------|
| 62- | | Electron and | 2 |
| | Georgiaville Pond | 9/15/2007 | 6/28/2019 |
| 63- | | ARK | |
| | Hawkins Pond | 6/20/2011 | 9/14/2018 |
| 64- | | N NILLON | |
| | Lower Sprague Reservoir | 8/13/2020 | 8/3/2021 |
| 65- | TA A NOTAN | UV ALLON | |
| | Woonasquatucket Reservoir (Stump Pond) | 9/26/2007 | 8/14/2024 |
| South | Kingstown | | |
| | | | |
| | Barber Pond | 8/29/2007 | 9/16/2024 |
| 67- | | A SAME AND A SAME | |
| | Glen Rock Reservoir | 9/6/2018 | 9/6/2018 |
| 68- | and the second | | |
| | Hundred Acre Pond | 9/3/2009 | 9/3/2009 |
| 69- | | | |
| | Saugatucket Pond | 6/22/2016 | 6/22/2016 |
| 70- | | | |
| | Thirty Acre Pond | 9/3/2009 | 9/3/2009 |
| 71- | | and a second second | |
| | Worden Pond | 10/2/2009 | 9/21/2024 |
| Warwi | ick | | |
| | | The second second | |
| | Gorton Pond | 6/15/2010 | 8/19/2024 |
| 73 | | 0,10,2010 | 0,10,2021 |
| 10 | Three Ponds | 9/4/2008 | 9/4/2008 |
| 74 | | 0/4/2000 | 0/4/2000 |
| | Three Ponds (northern basin) | 10/4/2017 | 10/4/2017 |
| Wost | Greenwich | 10/4/2011 | 10/4/2011 |
| | Greenwich | | |
| 75- | Reynolds Pond | 9/5/2007 | 8/5/2024 |
| 76 | | 5/5/2007 | 0/3/2024 |
| 70- | Tarbox Pond | 9/5/2007 | 5/22/2021 |
| Meet | | 31512001 | JILLILULI |
| | Warwick | | |
| 11- | kunings Drive Bond | 0/04/0000 | 0/24/2020 |
| | Juniper Drive Pond | 9/24/2020 | 9/24/2020 |
| RI lake | es and river segments with fanwort as of 10/ | /2/2024 | 16 of 54 |
| | | | |



Distribution of fanwort (Cabomba caroliniana) in RI river segments listed first alphabetically; then lakes listed by city or town

| Town Waterbody Name | First documented Last Surveyed | |
|---------------------|--------------------------------|--|
| Westerly | | |
| 78 | | |
| Chapman Pond | 6/23/2016 8/10/2022 | |
| Woonsocket | | |
| 79 | | |
| Sylvestre Pond | 10/4/2012 7/12/2024 | |



Note: Documentation based on surveys performed 2007-2024 by Rhode Island Department of Environmental Management (RIDEM) Office of Water Resources. AIS refers only to those plant species present in the floating and submergent plant communities. More information available online: http://www.dem.ri.gov/programs/water/quality/surface-water/aisplant.php



Distribution of water chestnut (Trapa natans) in RI

river segments listed first alphabetically; then lakes listed by city or town

| Town Waterbody Name | First documented | Last Surveye |
|---|------------------|-----------------|
| 1 Blackstone River (Seg A) | 8/11/2020 | 6/20/2023 |
| 2 Blackstone River (Seg B) | 6/14/2022 | 6/14/2022 |
| 3 Ten Mile River & Tribs (Seg A) | 6/5/2021 | <u>8/1/2023</u> |
| 4 Ten Mile River & Tribs (Seg B) <u>Central Falls</u> | 6/30/2021 | 6/30/2021 |
| 5 Valley Falls Pond Cranston | 8/9/2017 | 9/16/2022 |
| 6 Meshanticut Pond Cumberland | 7/10/2024 | 7/10/2024 |
| 7 Carls Pond | 9/1/2020 | 8/17/2023 |
| 8 Rawson Pond East Providence | 7/29/2022 | 7/29/2022 |
| 9 Central Pond | 9/30/2009 | 8/13/2020 |
| 10 Lakeside Cemetery Pond | 7/3/2020 | 7/3/2020 |
| 11 Omega Pond | 6/10/2021 | 7/5/2023 |
| 12 Turner Reservoir Foster | 7/30/2009 | 7/26/2024 |
| 13 Green Acres Recreation Pond | 9/19/2023 | 9/19/2023 |
| 14 Porters Pond Hopkinton | 10/1/2008 | 10/1/2008 |
| 15 | | |

RI lakes and river segments with water chestnut as of 10/2/2024



Distribution of water chestnut (Trapa natans) in RI

river segments listed first alphabetically; then lakes listed by city or town

| Town Waterbody Name | First documented | Last Surveye |
|--|-------------------|--------------|
| Hopkinton | | |
| 15 Solitude Springs Farm Ponds | 6/11/2016 | 7/10/2017 |
| Lincoln | | |
| 16 | 1300 | |
| Barney Pond | 6/12/2019 | 7/1/2024 |
| 17 Butterfly Pond | 6/5/2024 | 6/26/2024 |
| 18 Olney Pond | 6/27/2019 | 6/27/2024 |
| 19 Spectacle Pond (Lincoln) | 7/29/2021 | 7/3/2024 |
| North Kingstown | | |
| 20 Belleville Ponds | 7/25/2008 | 8/8/2024 |
| North Smithfield | | |
| 21 | | |
| Slatersville Reservoir | 8/16/2024 | 8/22/2024 |
| Pawtucket | | |
| 22 Slater Park Pond | 8/1/2022 | 7/12/2024 |
| Providence | | |
| 23 | | |
| Roger Williams Park Ponds | 7/27/2018 | 7/21/2023 |
| Smithfield | | |
| 24 Woonasquatucket Reservoir (Stump Pon | d) 7/22/2024 | 8/14/2024 |
| Nest Greenwich | | |
| 25 | The second second | |
| Reynolds Pond | 8/25/2021 | 8/5/2024 |
| <u>Nesterly</u> | | |
| 26 Chapman Pond | 7/10/2009 | 8/10/2022 |
| <u>Noonsocket</u> | 1/10/2009 | 0/10/2022 |

RI lakes and river segments with water chestnut as of 10/2/2024

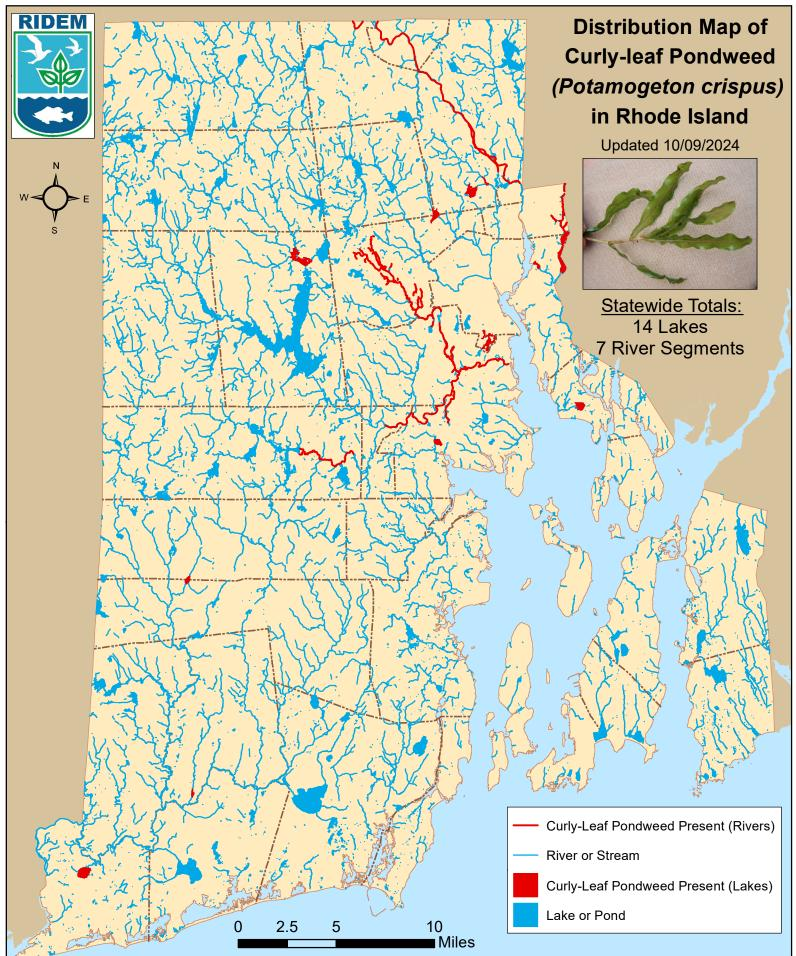


Distribution of water chestnut (Trapa natans) in RI

river segments listed first alphabetically; then lakes listed by city or town

Town Waterbody Name First documented Last Surveyed Woonsocket 27-**Sylvestre Pond** 10/4/2012 7/12/2024

RI lakes and river segments with water chestnut as of 10/2/2024



Note: Documentation based on surveys performed 2007-2024 by Rhode Island Department of Environmental Management (RIDEM) Office of Water Resources. AIS refers only to those plant species present in the floating and submergent plant communities. More information available online: http://www.dem.ri.gov/programs/water/quality/surface-water/aisplant.php



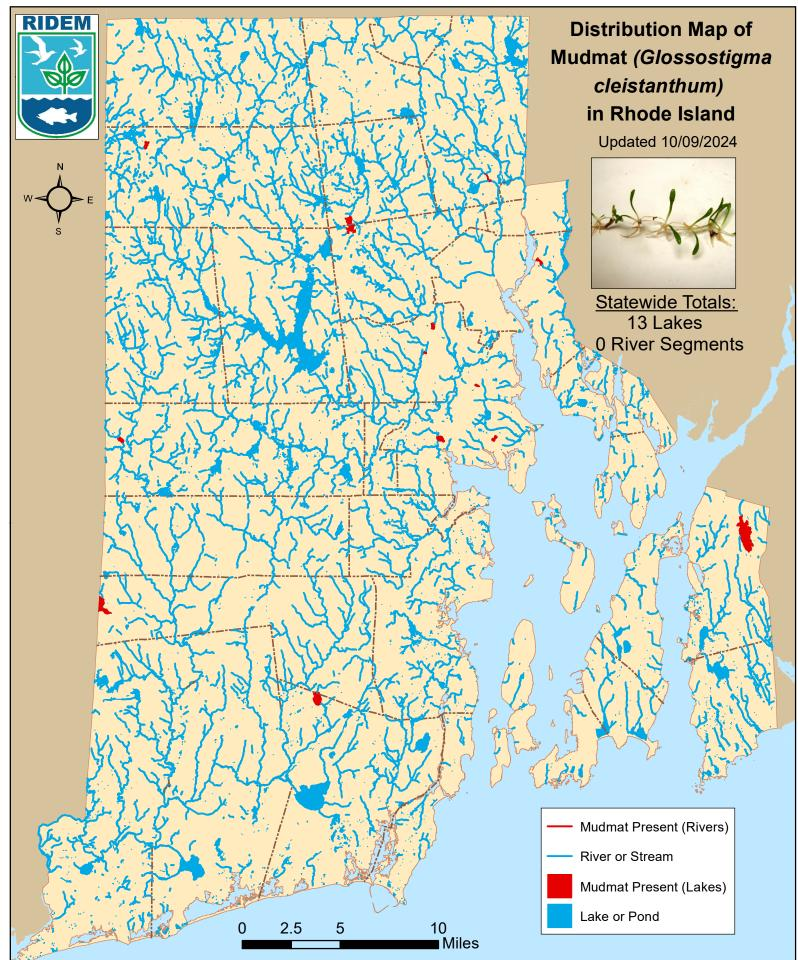
Distribution of curly-leaf pondweed (P. crispus) in RI

| TownWaterbody NameRIVERS | First documented | Last Surveyed |
|--|------------------|---------------|
| 1 | | 123 P 1 |
| Blackstone River (Seg A) | 8/13/2010 | 6/20/2023 |
| 2 Pawtuxet River (Main Stem) | 8/11/2009 | 9/9/2020 |
| 3 Pawtuxet River (South Branch Seg A) | 7/30/2012 | 6/27/2018 |
| 4 Pocasset River & Tribs (Seg A) | 7/1/2019 | 7/1/2019 |
| 5 | | |
| Pocasset River & Tribs (Seg B) | 9/5/2018 | 9/5/2018 |
| Ten Mile River & Tribs (Seg A) | 7/3/2009 | 8/1/2023 |
| Three Pond Brook | 6/19/2012 | 6/19/2012 |
| Barrington | | |
| 8 Brickyard Pond | 9/10/2007 | 9/14/2020 |
| Cranston | | |
| 9 Blackamore Pond | 7/25/2017 | 7/25/2017 |
| East Providence | | |
| 10 | - / / | |
| Central Pond 11 | 9/30/2009 | 8/13/2020 |
| Omega Pond | 6/10/2021 | 7/5/2023 |
| 12 Turner Reservoir | 6/9/2010 | 7/26/2024 |
| Exeter | | |
| 13 Breakheart Pond | 8/19/2020 | 8/19/2020 |
| Lincoln | 0,10,2020 | 0,10,2020 |
| 14 Barney Pond | 9/30/2009 | 7/1/2024 |
| 15 Olney Pond | 5/27/2010 | 6/27/2024 |
| North Providence | 5/2//2010 | 0/21/2024 |
| 16 | | |
| Wenscott Reservoir (Twin Rivers) | 6/10/2009 | 8/3/2022 |
| RI lakes and river segments with curly-leaf pondweed as of 10/9/2024 | | 23 of 54 |



Distribution of curly-leaf pondweed (P. crispus) in RI

| Town Waterbody Name | First documented | Last Surveyed |
|---|------------------|---------------|
| Providence | | |
| 17 Roger Williams Park Ponds Richmond | 4/26/2010 | 7/21/2023 |
| 18 Meadowbrook Pond (Sandy Pond) | 8/21/2017 | 9/4/2024 |
| Scituate 19 | | |
| Regulating Reservoir | 7/11/2012 | 7/11/2012 |
| Warwick | | |
| 20 Gorton Pond | 6/5/2015 | 8/19/2024 |
| Westerly | | |
| 21 Chapman Pond | 7/9/2012 | 8/10/2022 |

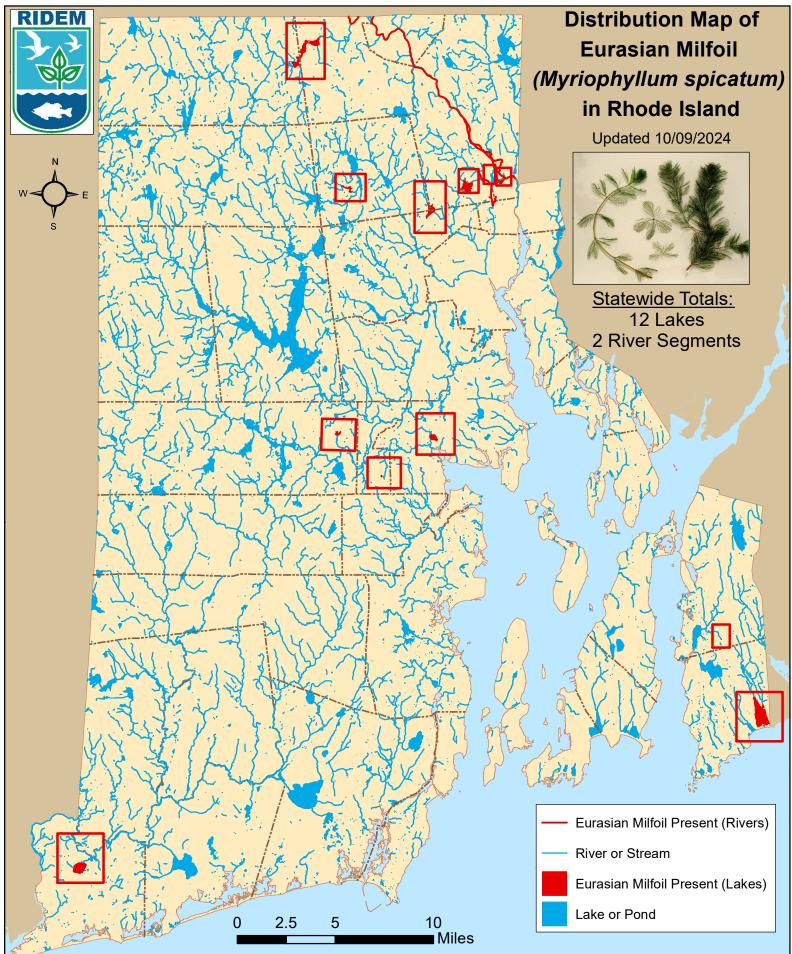


Note: Documentation based on surveys performed 2007-2024 by Rhode Island Department of Environmental Management (RIDEM) Office of Water Resources. AIS refers only to those plant species present in the floating and submergent plant communities. More information available online: http://www.dem.ri.gov/programs/water/quality/surface-water/aisplant.php



Distribution of mudmat (G. cleistanthum) in RI

| Town Waterbody Name | First documented | Last Surveyed |
|--|------------------|---------------|
| Coventry | | |
| 1 Carbuncle Pond | 10/11/2011 | 8/31/2020 |
| Cranston | | |
| 2 Meshanticut Pond | 9/11/2020 | 7/10/2024 |
| 3 Randall Pond | 10/13/2011 | 7/19/2017 |
| East Providence 4 | | |
| Omega Pond | 8/12/2022 | 7/5/2023 |
| Exeter 5 | | |
| Beach Pond Glocester | 6/19/2019 | 6/19/2019 |
| 6 <u>6</u> | | |
| Lake Washington | 8/19/2010 | 6/10/2019 |
| Johnston, Smithfield 7 | | 000 |
| Slack Reservoir | 10/19/2011 | 11/7/2023 |
| Lincoln | | |
| 8 Barney Pond | 6/12/2019 | 7/1/2024 |
| South Kingstown | | |
| 9 Yawgoo Pond | 7/1/2010 | 7/1/2010 |
| Tiverton | | |
| 10 Stafford Pond | 9/9/2010 | 9/9/2010 |
| Warwick | | |
| 11 Gorton Pond | 6/15/2010 | 8/19/2024 |
| 12 Sand Pond (N. of Airport) | 6/22/2011 | 9/2/2023 |
| 13 Sandy Pond (S. of Airport) (Little Pond) | 7/23/2010 | 8/7/2018 |



Note: Documentation based on surveys performed 2007-2024 by Rhode Island Department of Environmental Management (RIDEM) Office of Water Resources. AIS refers only to those plant species present in the floating and submergent plant communities. More information available online: http://www.dem.ri.gov/programs/water/quality/surface-water/aisplant.php



Distribution of Eurasian milfoil (M. spicatum) in RI river segments listed first alphabetically; then lakes listed by city or town

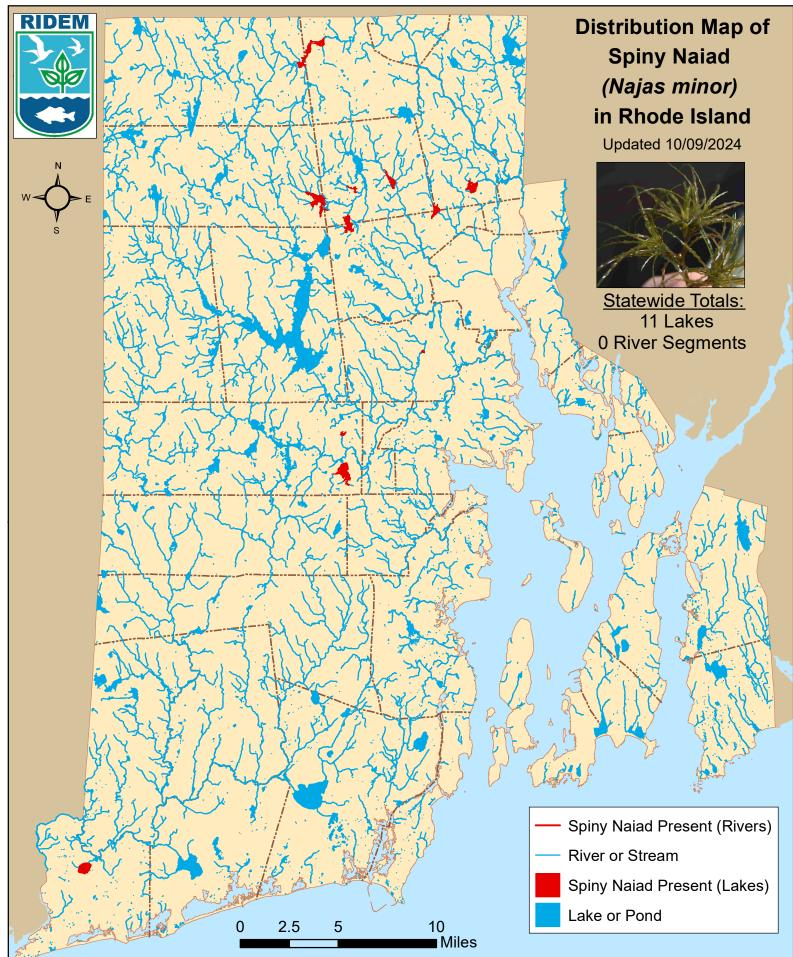
| Town RIVERS | Waterbody Name | First documented | Last Surveyed |
|----------------------|--|------------------|---------------|
| | ackstone River (Seg A) | 7/22/2009 | 6/20/2023 |
| 2 Mo Central F | oshassuck River & Tribs (Seg B) Falls | 8/17/2009 | 8/17/2009 |
| 3 Va Coventry | alley Falls Pond | 8/9/2017 | 9/16/2022 |
| 4 Ur Lincoln | oper Dam Pond | 8/28/2020 | 8/28/2020 |
| 5 Ba | arney Pond | 9/30/2009 | 7/1/2024 |
| 6 Ol Little Co | ney Pond mpton | 9/6/2007 | 6/27/2024 |
| North Pr | uicksand Pond ovidence | 9/11/2020 | 9/11/2020 |
| North Sn | enscott Reservoir (Twin Rivers) nithfield | 7/28/2016 | 8/3/2022 |
| Smithfie | atersville Reservoir Id | 6/17/2012 | 8/22/2024 |
| <u>Tiverton</u> | ower Sprague Reservoir | 8/3/2021 | 8/3/2021 |
| 11 Ei Warwick | ght Rod Farm Pond | 9/7/2012 | 9/25/2020 |
| 12 Go West Wa | orton Pond arwick | 6/15/2010 | 8/19/2024 |
| 13 Ju Westerly | niper Drive Pond | 8/15/2012 | 9/24/2020 |
| | | | |

RI lakes and river segments with Eurasian milfoil as of 10/8/2024



Distribution of Eurasian milfoil (M. spicatum) in RI river segments listed first alphabetically; then lakes listed by city or town



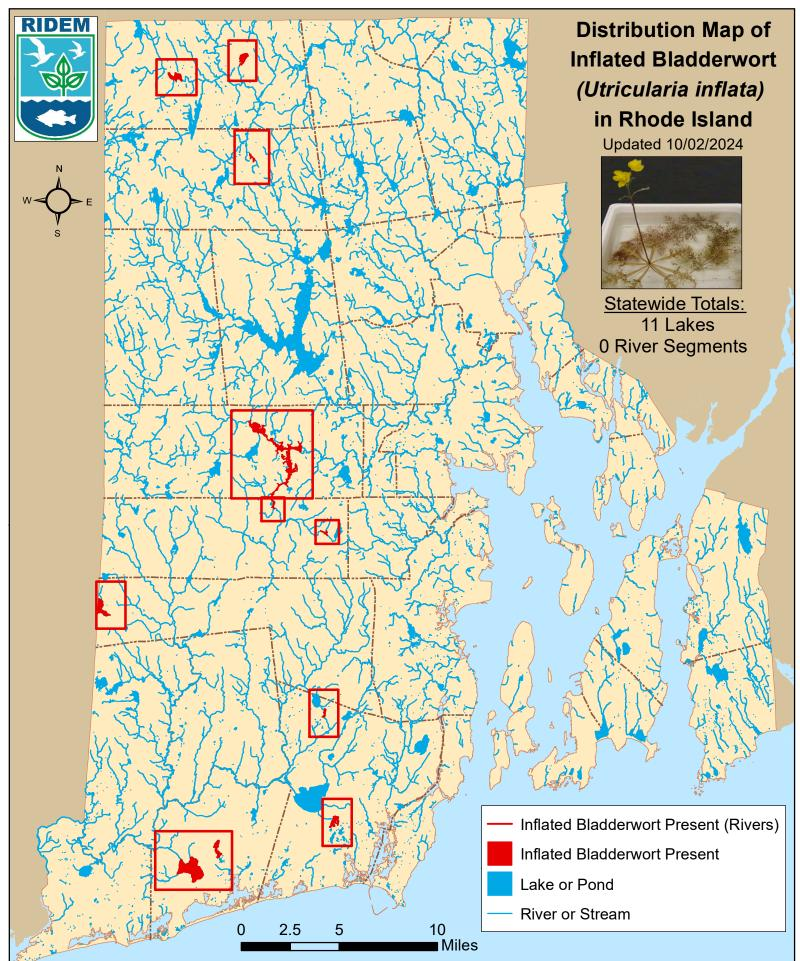


Note: Documentation based on surveys performed 2007-2024 by Rhode Island Department of Environmental Management (RIDEM) Office of Water Resources. AIS refers only to those plant species present in the floating and submergent plant communities. More information available online: http://www.dem.ri.gov/programs/water/quality/surface-water/aisplant.php



Distribution of spiny naiad (Najas minor) in RI

| Town Waterbody Name | First documented | Last Surveyed |
|---------------------------------------|------------------|---------------|
| Coventry | | |
| 1 Tiogue Lake | 8/10/2016 | 8/19/2024 |
| 2 Upper Dam Pond | 7/23/2010 | 8/28/2020 |
| Cranston | | |
| 3 Meshanticut Pond | 8/20/2021 | 7/10/2024 |
| Glocester | | |
| 4 Waterman Reservoir | 6/21/2011 | 7/27/2016 |
| Johnston, Smithfield | | |
| 5 Slack Reservoir | 7/13/2009 | 11/7/2023 |
| Lincoln | | |
| 6 Olney Pond | 7/14/2011 | 6/27/2024 |
| North Providence | | |
| 7 Wenscott Reservoir (Twin Rivers) | 7/1/2014 | 8/3/2022 |
| North Smithfield | | |
| 8 Slatersville Reservoir | 6/17/2012 | 8/22/2024 |
| Smithfield | | |
| 9 Georgiaville Pond | 6/21/2011 | 6/28/2019 |
| 10 | | |
| Lower Sprague Reservoir | 8/3/2021 | 8/3/2021 |
| Westerly | | |
| 11 Chapman Pond | 8/10/2010 | 8/10/2022 |

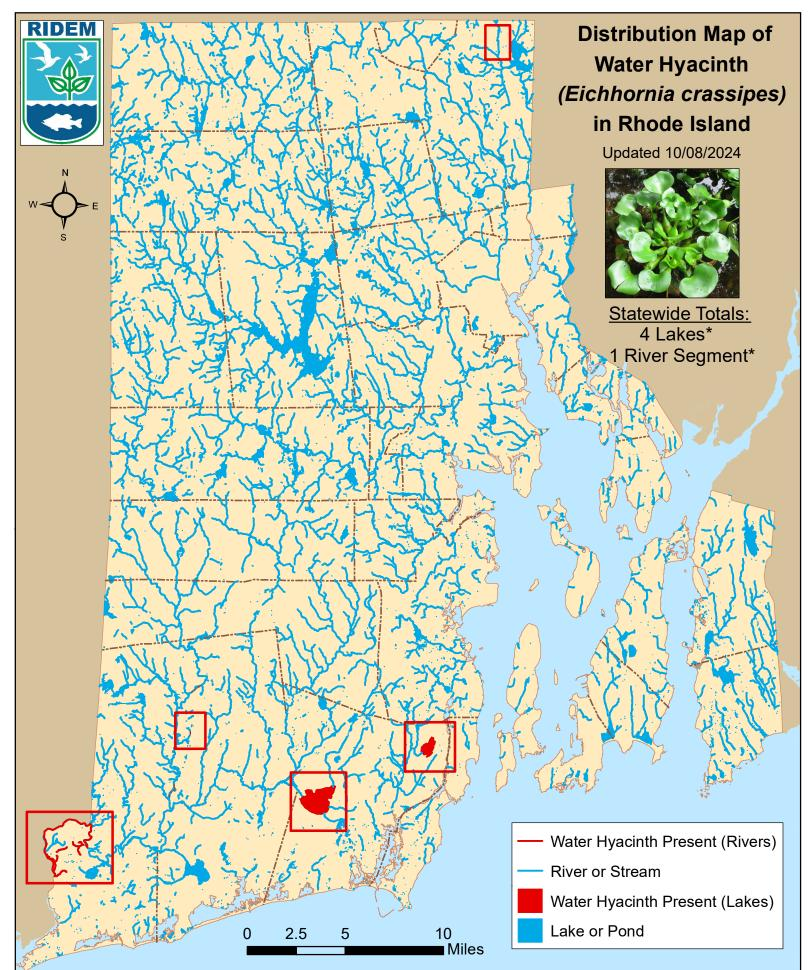


Note: Documentation based on surveys performed 2007-2024 by Rhode Island Department of Environmental Management (RIDEM) Office of Water Resources. AIS refers only to those plant species present in the floating and submergent plant communities. More information available online: http://www.dem.ri.gov/programs/water/quality/surface-water/aisplant.php



Distribution of inflated bladderwort (U. inflata) in RI

| Town Waterbody Name | First documented | Last Surveyed |
|--|----------------------|---------------|
| Burrillville | and the state of the | 33. A. Maria |
| 1 Spring Lake (Herring Pond) | 6/3/2010 | 8/24/2023 |
| 2 Wilson Reservoir | 6/15/2012 | 8/26/2020 |
| Charlestown | Alter St | William State |
| 3 Schoolhouse Pond | 5/24/2024 | 5/24/2024 |
| 4 Watchaug Pond Coventry | 8/31/2012 | 6/2/2016 |
| 5 Flat River Reservoir (Johnson Pond) Exeter | 7/18/2012 | 10/13/2023 |
| 6 | | |
| Beach Pond | 6/19/2019 | 6/19/2019 |
| Glocester | A CONTRACTOR | |
| 7 Spring Grove Pond | 6/1/2016 | 9/13/2024 |
| South Kingstown | Mr. Marx | 12000 |
| 8 Barber Pond | 6/2/2016 | 9/16/2024 |
| 9 Tucker Pond | 6/2/2021 | 8/31/2023 |
| West Greenwich | 250 1011 | |
| 10 Reynolds Pond | 8/25/2021 | 8/5/2024 |
| 11 Tarbox Pond | 5/22/2021 | 5/22/2021 |



Note: Documentation based on surveys performed 2007-2024 by Rhode Island Department of Environmental Management (RIDEM) Office of Water Resources.

*Water hyacinth was observed only once during a RIDEM survey, and has not yet shown to overwinter in RI. More information available online: http://www.dem.ri.gov/programs/water/quality/surface-water/aisplant.php



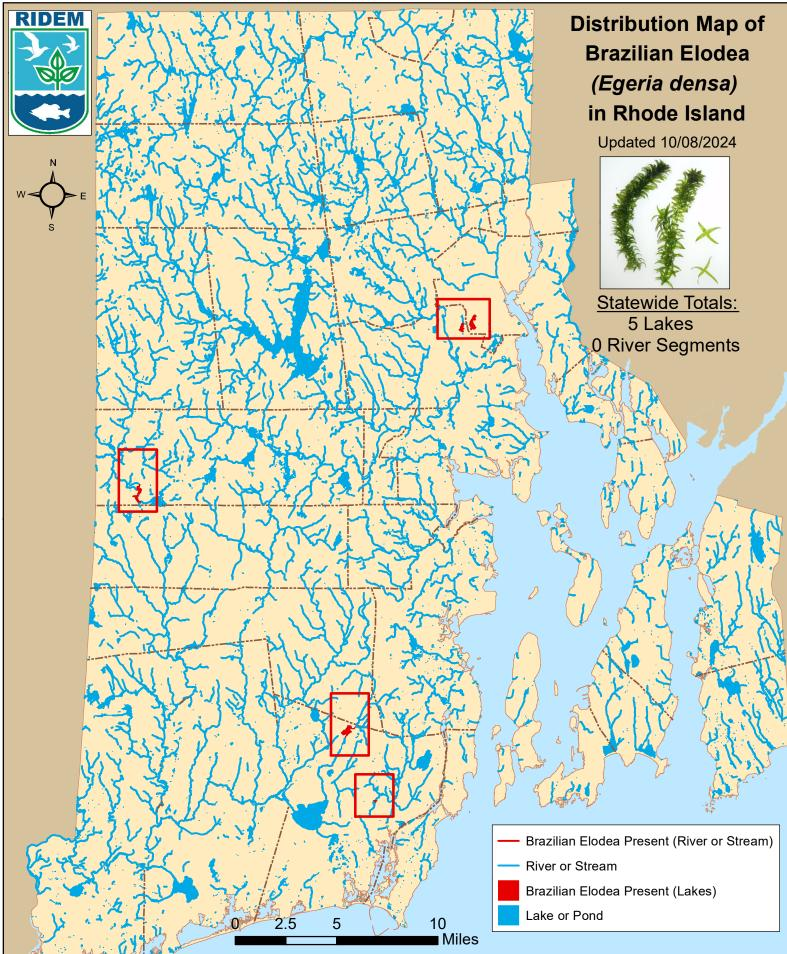
Distribution of water hyacinth (E. crassipes) in RI

river segments listed first alphabetically; then lakes listed by city or town

| Town Waterbody Name RIVERS | First documented Last Surveyed | |
|--|--------------------------------|-----------|
| 1 Pawcatuck River & Tribs Cumberland | 9/6/2012 | 9/8/2020 |
| 2 Sylvn's Pond (Sylvn's Brook Pond) Richmond | 8/7/2014 | 10/4/2017 |
| 3 Carolina Trout Pond South Kingstown | 10/7/2008 | 8/28/2017 |
| 4 Indian Lake | 7/29/2009 | 10/3/2024 |
| 5 Worden Pond | 9/4/2009 | 9/21/2024 |

Note: water hyacinth was found only on date first documented, and has not been found to overwinter yet in Rhode Island

RI lakes and river segments with water hyacinth as of 10/8/2024



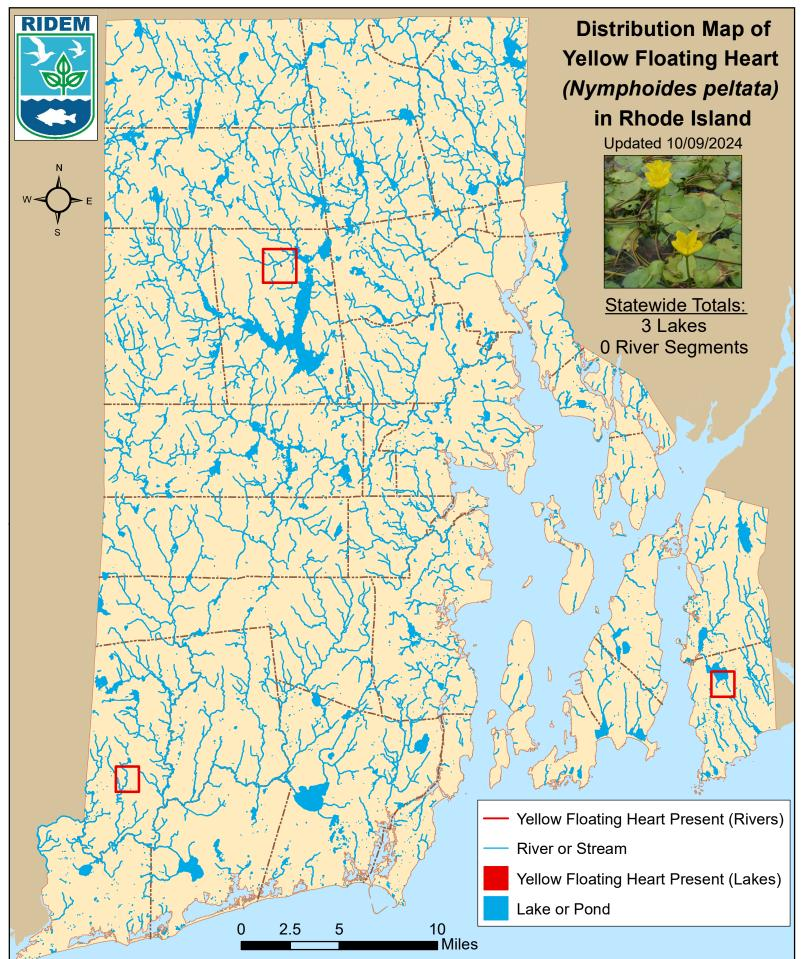


Distribution of Brazilian elodea (Egeria densa) in RI

river segments listed first alphabetically; then lakes listed by city or town

| <u>Town</u> Coventry | Waterbody Name | First documented La | st Surveyed |
|-------------------------|---------------------------|---------------------|-------------|
| 1 | mold Pond | 9/2/2009 | 9/2/2009 |
| 2— | pectacle Pond | 9/26/2012 | 9/26/2012 |
| | ashapaug Pond ingstown | 8/8/2019 | 8/8/2019 |
| | undred Acre Pond | 9/3/2009 | 9/3/2009 |
| 5 Pe | eace Dale Reservoir | 7/6/2017 | 9/6/2024 |
| | | | |
| | | | |
| | | | |

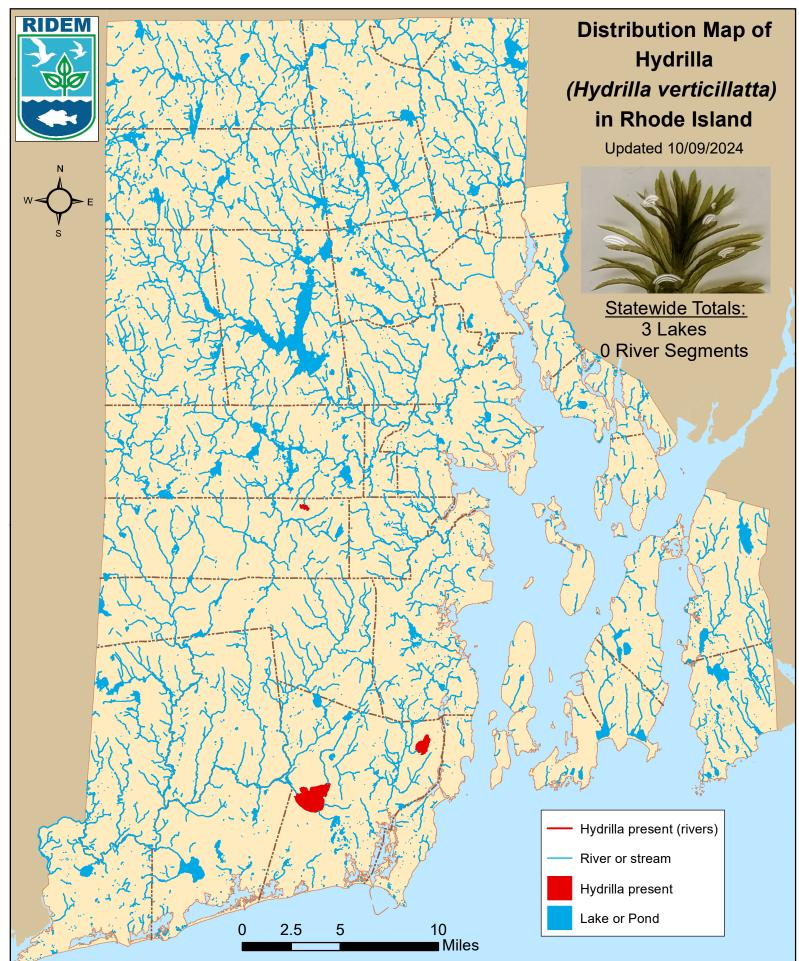
RI lakes and river segments with Brazilian elodea as of 10/8/2024





Distribution of yellow floating heart (N. peltata) in RI

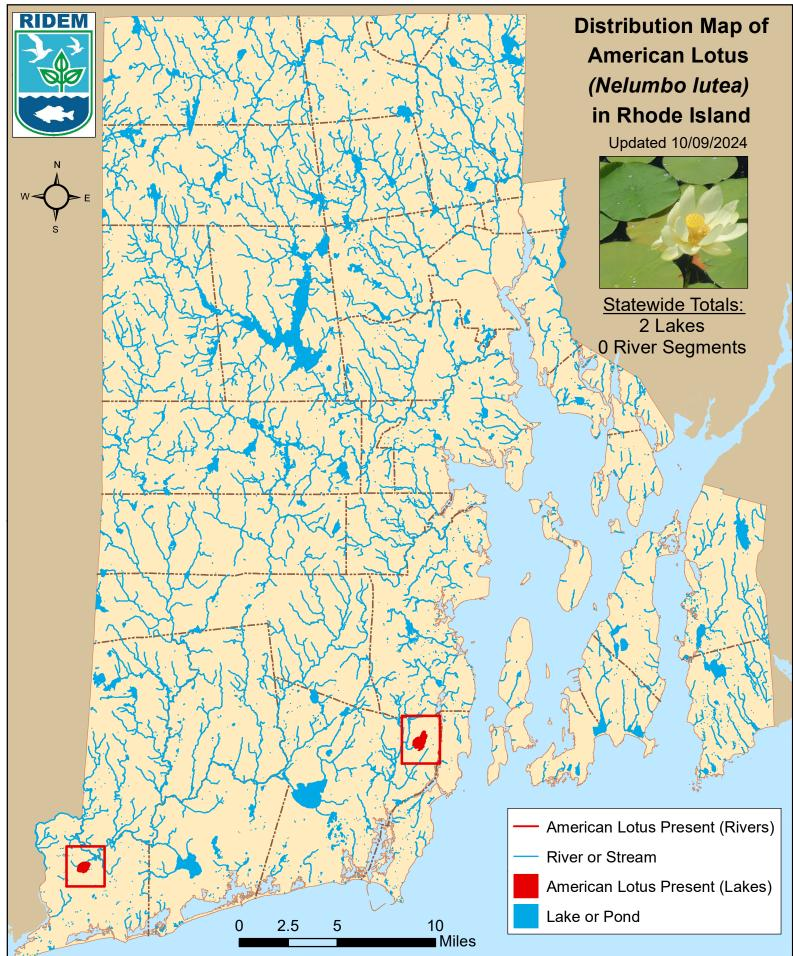
| Town <u>Waterbody Name</u> | First documented | Last Surveyed |
|--|------------------|---------------|
| Hopkinton | | |
| 1 Solitude Springs Farm Ponds Little Compton | 7/10/2017 | 7/10/2017 |
| 2 Peckham Rd. Pond Scituate | 7/23/2010 | 7/30/2021 |
| 3 Dexter Road Pond | 7/14/2010 | 8/4/2022 |





Distribution of Hydrilla (Hydrilla verticillata) in RI

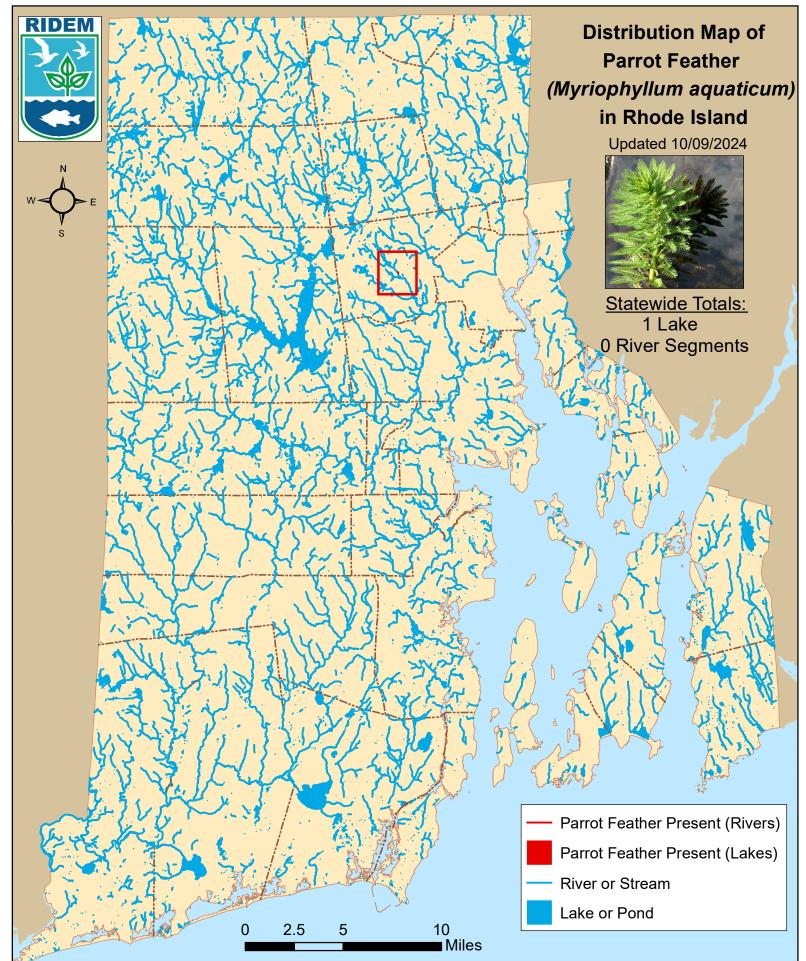
| <u>Town</u> | Waterbody Name | First documented | Last Surveyed |
|-------------|----------------|------------------|---------------|
| | ingstown | | |
| | dian Lake | 8/9/2023 | 10/3/2024 |
| 2 W | orden Pond | 11/7/2023 | 9/21/2024 |
| West Gre | eenwich | | |
| 3 Mi | shnock Lake | 9/27/2023 | 9/27/2023 |
| | | | |
| | | | |
| | | | |
| | 1000 1 B 18 | | |
| | - mig. 1 | 2/ 1000 | |
| | | 0 | |
| | | | |
| | | | |
| | | | |
| | (2)/ V | | |
| | | | |
| | | | |
| | | | |
| | | | |
| | | | |
| | | | |





Distribution of American lotus (Nelumbo lutea) in RI

| Town Waterbody Name | First documented | Last Surveyed |
|---------------------|------------------|---------------|
| South Kingstown | | |
| 1 Indian Lake | 7/24/2009 | 10/3/2024 |
| Westerly | | |
| Chapman Pond | 8/10/2010 | 8/10/2022 |





1-

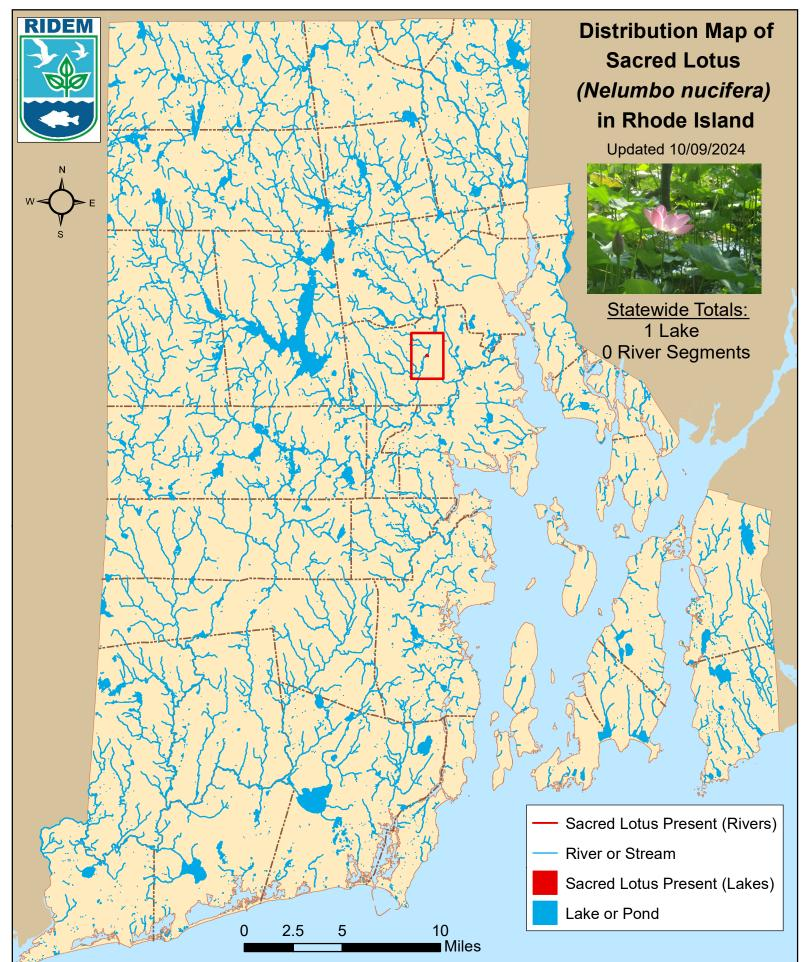
Distribution of parrot feather (M. aquaticum) in RI

river segments listed first alphabetically; then lakes listed by city or town

Pocasset Pond (Johnson Mem Park Pond)

8/20/2009

6/26/2019

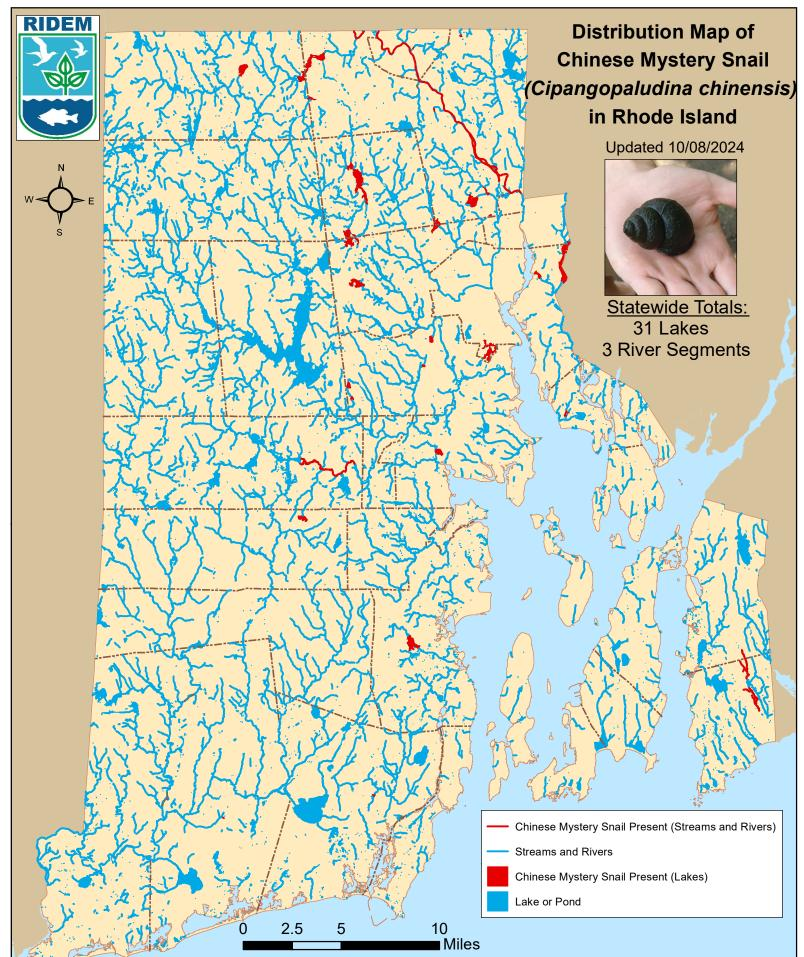




Distribution of sacred lotus (Nelumbo nucifera) in RI river segments listed first alphabetically; then lakes listed by city or town

| Town Waterbody Name | First documented | Last Surveyed |
|---------------------|------------------|---------------|
| Cranston 1 | | |
| Meshanticut Pond | 7/27/2018 | 7/10/2024 |

RI lakes and river segments with sacred lotus as of 10/9/2024





Distribution of mystery snail (C. chinensis) in RI

| Town Waterbody Name | First documented | Last Surveyed |
|--|------------------|---------------|
| RIVERS | | |
| 1 Blackstone River (Seg A) | 8/2/2017 | 6/20/2023 |
| 2 Cold (Cole) Brook & Tribs | 8/14/2019 | 8/14/2019 |
| 3 Pawtuxet River (South Branch Seg A) | 6/27/2018 | 6/27/2018 |
| Barrington | | |
| 4 Echo Lake Burrillville | 9/17/2020 | 9/17/2020 |
| 5 Spring Lake (Herring Pond) Charlestown | 6/8/2018 | 8/24/2023 |
| 6 Saw Mill Pond <u>Cranston</u> | 7/28/2020 | 7/28/2020 |
| 7 J.L. Curran Reservoir (Fiskeville Reservoir | r) 6/15/2010 | 8/19/2022 |
| 8 Meshanticut Pond | 7/24/2019 | 7/10/2024 |
| 9 Randall Pond Cumberland | 7/19/2017 | 7/19/2017 |
| 10 Carls Pond | 9/29/2015 | 8/17/2023 |
| 11 Sylvn's Pond (Sylvn's Brook Pond) East Providence | 10/4/2017 | 10/4/2017 |
| 12 Central Pond | 6/17/2016 | 8/13/2020 |
| 13 Omega Pond | 6/10/2021 | 7/5/2023 |
| 14 Turner Reservoir Johnston | 6/16/2022 | 7/26/2024 |
| 15 Oak Swamp Reservoir | 7/13/2009 | 9/27/2012 |
| 16 Pocasset Pond (Johnson Mem Park Pond |) 7/10/2014 | 6/26/2019 |



Distribution of mystery snail (C. chinensis) in RI

river segments listed first alphabetically; then lakes listed by city or town

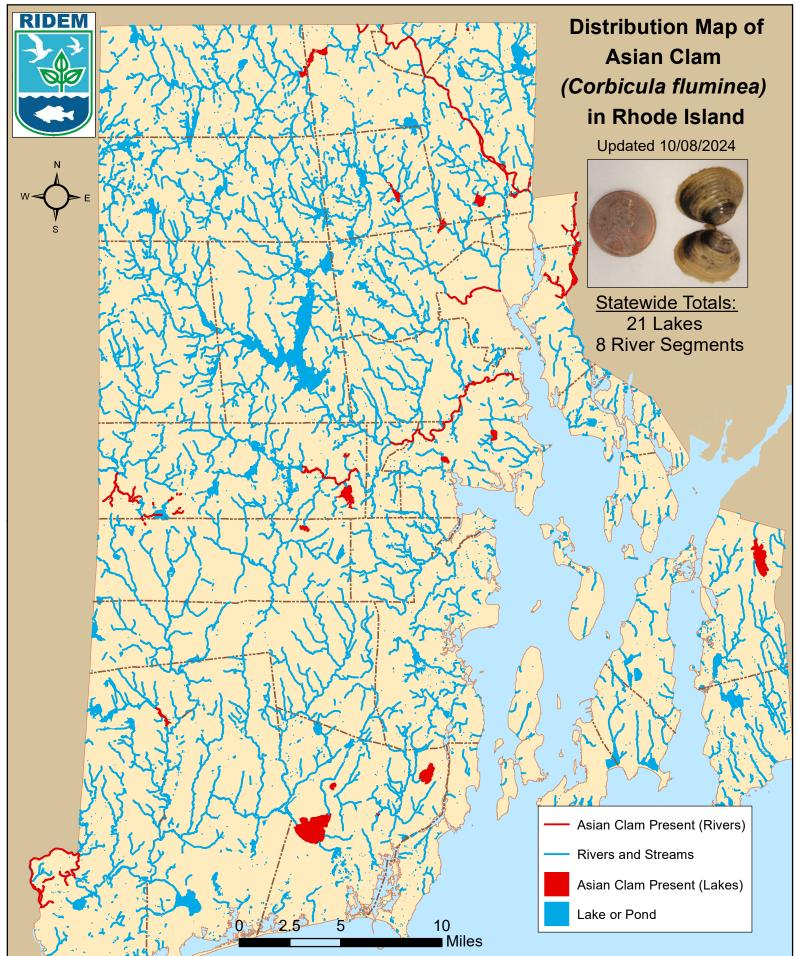
| Town Waterbody Name | First documented | Last Surveyed |
|---|--------------------------|---------------|
| Johnston, Smithfield | | |
| 17 Clockie Decement | 44/7/0000 | 44 (7/2022 |
| Slack's Reservoir Lincoln | 11/7/2023 | 11/7/2023 |
| 18 | | |
| Barney Pond | 6/12/2019 | 7/1/2024 |
| 19 Butterfly Pond | 7/25/2019 | 6/26/2024 |
| 20 Handy Pond (Upper Rochambeau Pond) |) 9/1/2020 | 9/1/2020 |
| 21 Olney Pond | 6/27/2024 | 6/27/2024 |
| 22 Spectacle Pond (Lincoln) North Kingstown | 6/23/2022 | 7/3/2024 |
| 23 Belleville Ponds | 6/8/2016 | 8/8/2024 |
| North Providence | | |
| 24 Wenscott Reservoir (Twin Rivers) North Smithfield | 7/1/2014 | 8/3/2022 |
| 25 Slatersville Reservoir | 7/20/2017 | 8/22/2024 |
| 26 Tarkiln Pond Providence | 9/24 <mark>/202</mark> 4 | 9/24/2024 |
| 27 Roger Williams Park Ponds Smithfield | 6/22/2023 | 7/21/2023 |
| 28 Hawkins Pond | 6/23/2015 | 9/14/2018 |
| 29 Woonasquatucket Reservoir (Stump Por South Kingstown | nd) 7/27/2016 | 8/14/2024 |
| 30 Peace Dale Reservoir <u>Warwick</u> | 8/10/2017 | 9/6/2024 |
| 31 Gorton Pond | 6/5/2015 | 8/19/2024 |
| <u>West Greenwich</u> | | |

RI lakes and river segments with mystery snail as of 10/8/2024



Distribution of mystery snail (C. chinensis) in RI

| <u>Town</u> | Waterbody Name | First documented | Last Surveyed |
|---------------------------|-----------------------------|------------------|---------------|
| 32 Mi <u>Woonso</u> | ishnock Lake <u>cket</u> | 9/17/2015 | 9/27/2023 |
| | ass Pond | 9/1/2020 | 9/1/2020 |
| 34 Sy | /lvestre Pond | 5/27/2015 | 7/12/2024 |





river segments listed first alphabetically; then lakes listed by city or town

| own Waterbody Name | First documented | Last Surveyed |
|---------------------------------------|------------------|---------------------------------------|
| RIVERS | | |
| 1 Blackstone River (Seg A) | 8/2/2017 | 6/20/2023 |
| 2 Pawcatuck River & Tribs (Seg E) | 8/3/2020 | 9/8/2020 |
| 3 Pawtuxet River (Main Stem) | 9/18/2015 | 9/9/2020 |
| 4 Pawtuxet River (South Branch Seg A) | 7/30/2012 | 6/27/2018 |
| 5 Roaring Brook & Tribs | 8/25/2016 | 8/25/2016 |
| 6 Ten Mile River & Tribs (Seg A) | 6/5/2019 | 8/1/2023 |
| 7 Ten Mile River & Tribs (Seg B) | 6/5/2019 | 6/30/2021 |
| 8 Woonasquatucket River (Seg D) | 6/28/2019 | 6/28/2019 |
| Central Falls | | |
| 9 Valley Falls Pond | 9/16/2022 | 9/16/2022 |
| coventry | | |
| 10 Tiogue Lake | 9/5/2007 | 8/19/2024 |
| 11 Upper Dam Pond | 7/23/2010 | 8/28/2020 |
| Sumberland | | 000 |
| 12 Carls Pond | 6/21/2022 | 8/17/2023 |
| 13 | 0/40/2040 | 8/18/2010 |
| Happy Hollow Pond | 8/18/2010 | 8/18/2010 |
| 14 | 10 million | |
| Central Pond | 6/9/2010 | 8/13/2020 |
| 15 Omega Pond | 6/10/2021 | 7/5/2023 |
| 16 Turner Reserv <mark>oir</mark> | 8/12/2020 | 7/26/2024 |
| lopkinton | Non all | · · · · · · · · · · · · · · · · · · · |
| 17 | / | |

..

RI lakes and river segments with Asian clam as of 10/8/2024



Distribution of Asian clam (C. fluminea) in RI

| Town Waterbody Name | First documented | Last Surveyed |
|----------------------------------|------------------|---------------|
| Locustville Pond | 9/9/2020 | 9/14/2023 |
| Lincoln | | |
| 18 Olympic Daniel | 0/40/0040 | C/07/0004 |
| Olney Pond | 6/12/2019 | 6/27/2024 |
| North Providence | SN 1 | |
| Wenscott Reservoir (Twin Rivers) | 7/1/2014 | 8/3/2022 |
| North Smithfield | | |
| 20 | | |
| Slatersville Reservoir | 8/23/2023 | 8/22/2024 |
| Smithfield 21 | | |
| Georgiaville Pond | 6/28/2019 | 6/28/2019 |
| South Kingstown | | |
| 22 | | |
| Indian Lake | 8/9/2023 | 10/3/2024 |
| 23 Larkin Pond | 8/21/2019 | 8/21/2019 |
| 24 | 0.2.1.2010 | |
| Peace Dale Reservoir | 7/12/2012 | 9/6/2024 |
| 25 Worden Pond | 9/21/2007 | 9/21/2024 |
| Tiverton | 5/21/2007 | 9/21/2024 |
| 26 | | |
| Stafford Pond | 9/9/2010 | 9/9/2010 |
| Warwick | | |
| 27 | 01510045 | 0/40/0004 |
| Gorton Pond 28 | 6/5/2015 | 8/19/2024 |
| Warwick Pond | 7/2/2014 | 7/2/2014 |
| West Greenwich | | |
| 29 | | |
| Mishnock Lake | 7/30/2009 | 9/27/2023 |
| | | |